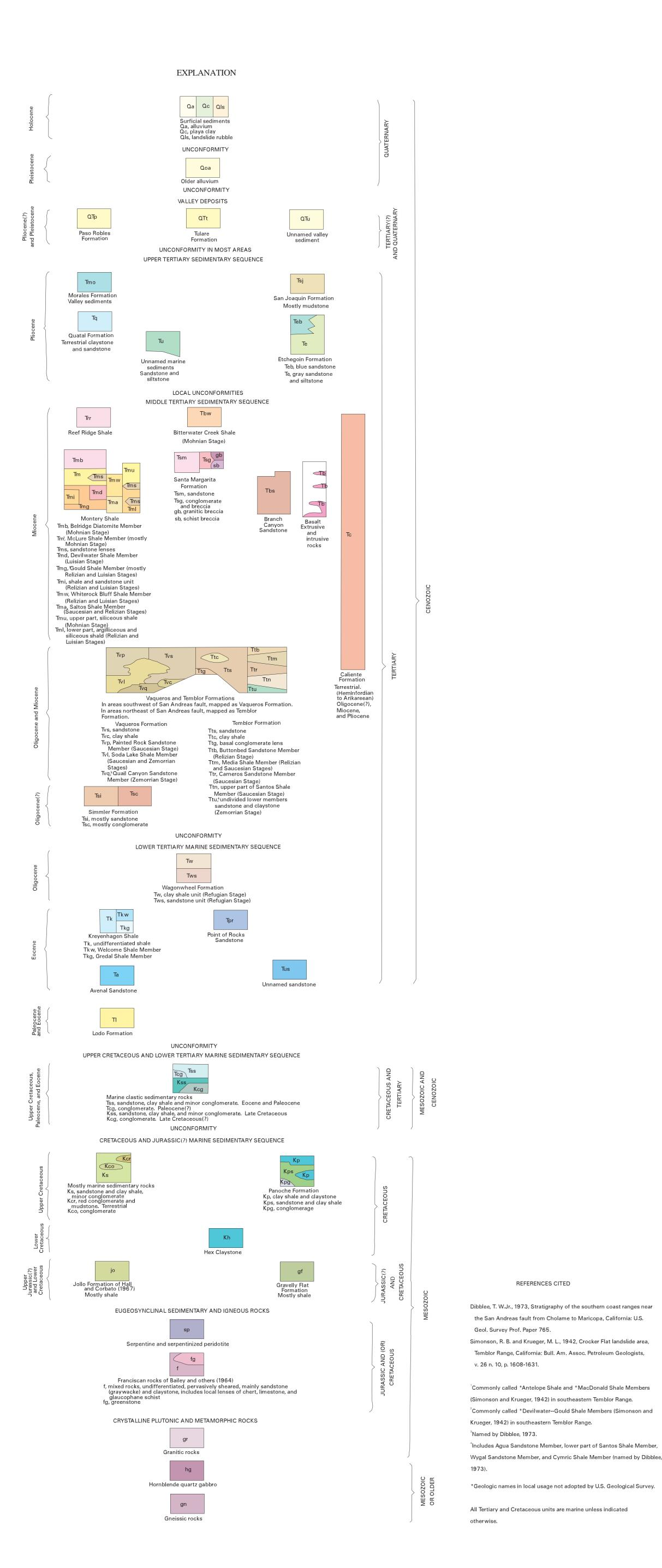
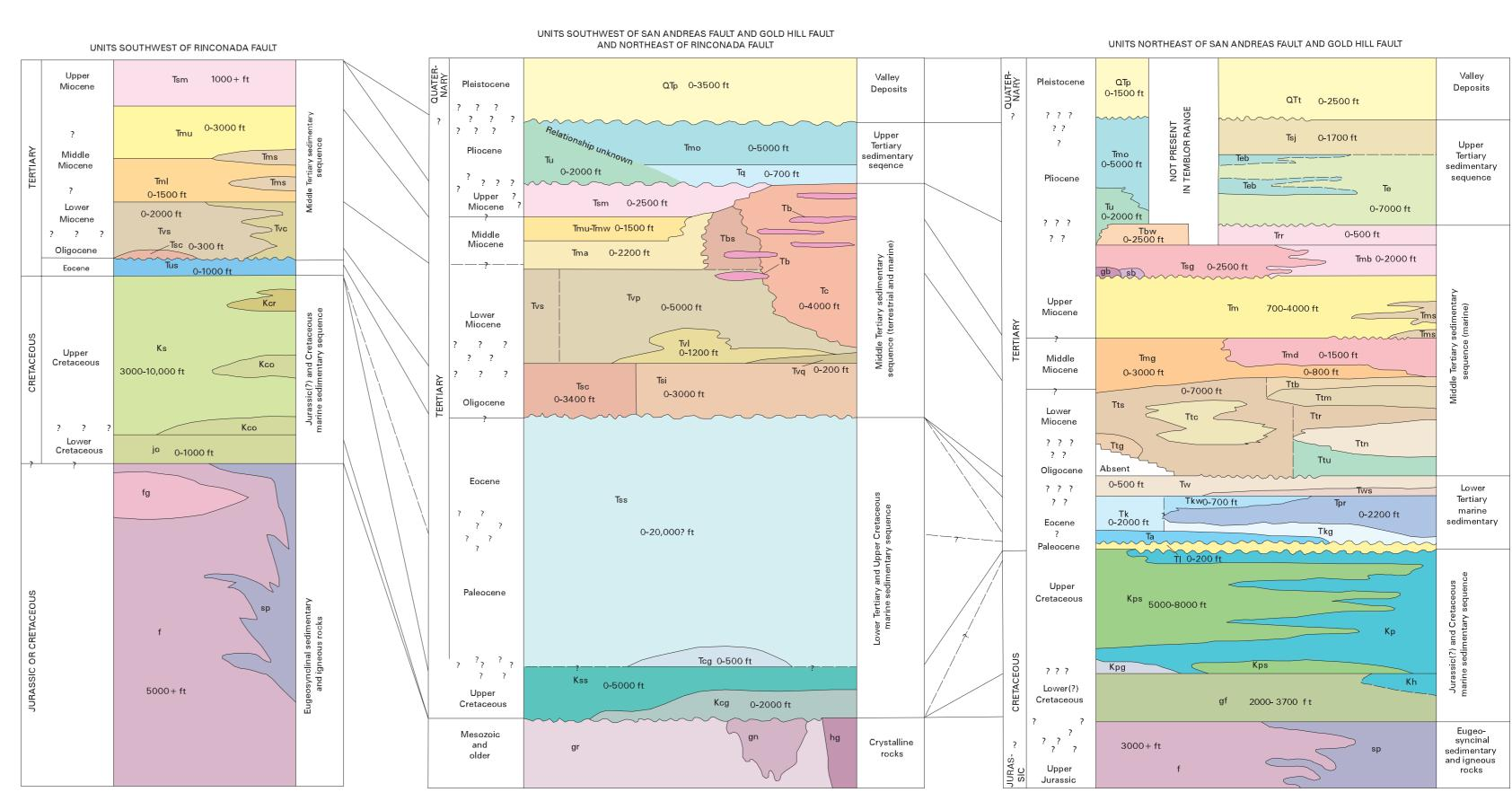
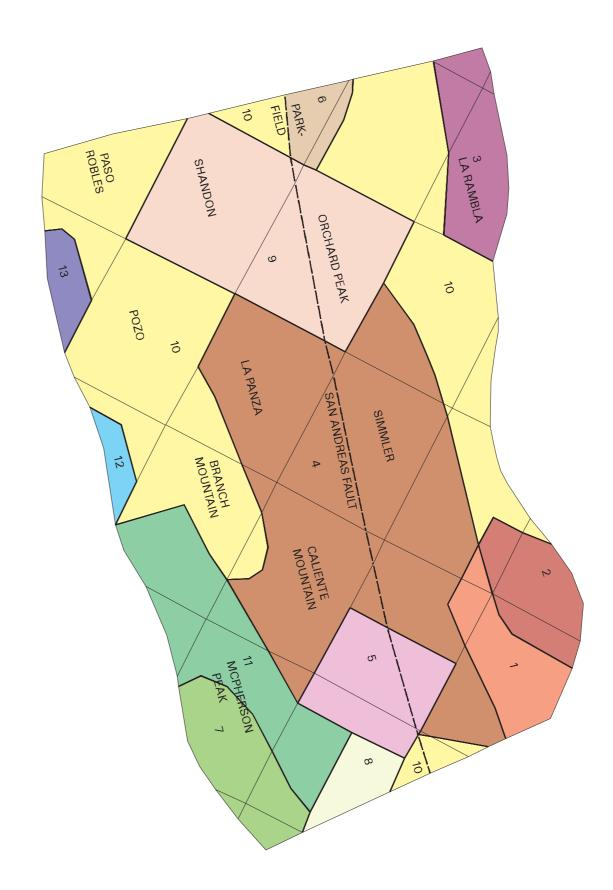
DEPARTMENT OF THE INTERIOR PLOT DERIVED FROM U.S. GEOLOGICAL SURVEY OPEN-FILE REPORT 99-14 SHEET 2 OF 2





GENERALIZED COLUMNAR SECTIONS



INDEX TO 15 MINUTE QUADRANGLE BASEMAPS AND SOURCE OF GEOLOGY

- 1. \*Pack, R. W., 1920, The Midway-Sunset oil field, pt. 1, Geology and oil resources: U.S.G.S. Prof. Paper 116.
- 2. Woodring, W. P., Roundy, P. V., Farnsworth. H. R., 1932, Geology and oil
- resources of the Elk Hills, California; U.S.G.S. Bull. 835. 3. Woodring, W. P., Stewart, R., Richards, R. W., 1940, Geology of the Kettleman Hills oil field, California, stratigraphy, paleontology and
- structure: U.S.G.S. Prof. Paper 195. 4. \*Dibblee, T. W. Jr., 1962, Geologic map of the Caliente and Temblor Ranges, California, in San Joaquin Geol. Soc. and Pac. Sec. AAPG-SEPM Guidebook to

Geology of Carrizo Plain and San Andreas fault.

Inv. Map I-585.

- 5. \*Vedder, J. G., and Repenning, C. A., 1965, Geologic map of the southeastern Caliente Range, California: U.S.G.S. Oil and Gas Inv. Map OM-217; and Vedder, J. G., 1970 Geologic map of the Wells Ranch and Elkhorn Hills quadrangles, San Luis Obispo and Kern Counties, California, showing juxtaposed Cenozoic rocks along the San Andreas fault: U.S.G.S. Misc. Geol.
- 6. \*Dickinson, W. R., 1966, Table Mountain extrusion in California coast ranges: Geol. Soc. Am. Bull. v. 77; and Dickinson, W. R., 1966, Structural relationships of San Andreas fault system, Cholame Valley and Castle Mountain Range, California: Geol. Soc. Am. Bull. v. 77.
- 7. Vedder, J. G., Gower, H. D., Clifton, H. E., and Durham, D. L., 1967, Reconnaissance geologic map of the central San Rafael Mountains and vicinity Santa Barbara County, California: U.S.G.S. Misc. Geol. Inv. Map
- 8. Vedder, J. G., 1968, Geologic map of Fox Mountain quadrangle, Santa Barbara County, California: U.S.G.S. Misc. Geol. Inv. Map I-547. 9. Dibblee, T. W. Jr., 1974, Geologic map of the Shandon and Orchard Peak quadrangles, San Luis Obispo and Kern Counties, California, showing Mesozoic and Cenozoic rock units juxtaposed along the San Andreas fault: U.S.G.S. Misc. Geol. Inv. Map I-788.
- 10. Dibblee, T. W. Jr. assisted by Brown, R. D., Hope, R. A., Ross, D. C.. U.S.G.S. unpublished mapping done for this project and map. 11. Vedder, J. G., Dibblee, T. W. Jr., Brown, R. D., and Hope, R. A., U.S.G.S.
- 12. \*Hall, C. A., and Corbat, C. E., 1967, Stratigraphy and structure of Mesozoic and Cenozoic rocks, Nipomo quadrangle, southern coast ranges, California: Geol. Soc. Am. Bull. v. 78.
- 13. \*Hart, E. H., unpublished mapping, Calif. Div. Mines and Geol.

unpublished mapping done for this project and map.

\*Modified slightly. Geology compiled from above sources by T. W. Dibblee, Jr., 1967.

## REGIONAL GEOLOGIC MAP OF SAN ANDREAS AND RELATED FAULTS IN CARRIZO PLAIN, TEMBLOR, CALIENTE, AND LA PANZA RANGES AND VICINITY, CALIFORNIA: A DIGITAL DATABASE

Geology by T. W. Dibblee

REFERENCES CITED

Geol. Survey Prof. Paper 765.

v. 26 n. 10, p. 1608-1631.

the San Andreas fault from Cholame to Maricopa, California: U.S.

Temblor Range, California: Bull. Am. Assoc. Petroleum Geologists,

<sup>2</sup>Commonly called \*Devilwater--Gould Shale Members (Simonson and

<sup>4</sup>Includes Agua Sandstone Member, lower part of Santos Shale Member,