

Constraints on the Formation of the
Bitterroot Lobe of the Idaho Batholith,
Idaho and Montana, from U-Pb Zircon
Geochronology and Feldspar Pb Isotopic Data

U.S. GEOLOGICAL SURVEY BULLETIN 2008



AVAILABILITY OF BOOKS AND MAPS OF THE U.S. GEOLOGICAL SURVEY

Instructions on ordering publications of the U.S. Geological Survey, along with the last offerings, are given in the current-year issues of the monthly catalog "New Publications of the U.S. Geological Survey." Prices of available U.S. Geological Survey publications released prior to the current year are listed in the most recent annual "Price and Availability List." Publications that are listed in various U.S. Geological Survey catalogs (see back inside cover) but not listed in the most recent annual "Price and Availability List" are no longer available.

Prices of reports released to the open files are given in the listing "U.S. Geological Survey Open-File Reports," updated monthly, which is for sale in microfiche from the U.S. Geological Survey Books and Open-File Reports Sales, Box 25425, Denver, CO 80225.

Order U.S. Geological Survey publications by mail or over the counter from the offices given below.

BY MAIL

Books

Professional Papers, Bulletins, Water-Supply Papers, Techniques of Water-Resources Investigations, Circulars, publications of general interest (such as leaflets, pamphlets, booklets), single copies of periodicals (Earthquakes & Volcanoes, Preliminary Determination of Epicenters), and some miscellaneous reports, including some of the foregoing series that have gone out of print at the Superintendent of Documents, are obtainable by mail from

U.S. Geological Survey, Books and Open-File Report Sales
Box 25425
Denver, CO 80225

Subscriptions to periodicals (Earthquakes & Volcanoes and Preliminary Determination of Epicenters) can be obtained ONLY from

Superintendent of Documents
U.S. Government Printing Office
Washington, DC 20402

(Check or money order must be payable to Superintendent of Documents.)

Maps

For maps, address mail order to

U.S. Geological Survey, Map Sales
Box 25286
Denver, CO 80225

Residents of Alaska may order maps from

U.S. Geological Survey, Map Sales
101 Twelfth Ave., Box 12
Fairbanks, AK 99701

OVER THE COUNTER

Books

Books of the U.S. Geological Survey are available over the counter at the following U.S. Geological Survey offices, all of which are authorized agents of the Superintendent of Documents.

- **ANCHORAGE, Alaska**—4230 University Dr., Rm. 101
- **ANCHORAGE, Alaska**—605 West 4th Ave., Rm G-84
- **DENVER, Colorado**—Federal Bldg., Rm. 169, 1961 Stout St.
- **LAKEWOOD, Colorado**—Federal Center, Bldg. 810
- **MENLO PARK, California**—Bldg. 3, Rm. 3128, 345 Middlefield Rd.
- **RESTON, Virginia**—National Center, Rm. 1C402, 12201 Sunrise Valley Dr.
- **SALT LAKE CITY, Utah**—Federal Bldg., Rm. 8105, 125 South State St.
- **SAN FRANCISCO, California**—Customhouse, Rm. 504, 555 Battery St.
- **SPOKANE, Washington**—U.S. Courthouse, Rm. 678, West 920 Riverside Ave.
- **WASHINGTON, D.C.**—U.S. Department of the Interior Bldg., Rm. 2650, 1849 C St., NW.

Maps

Maps may be purchased over the counter at the U.S. Geological Survey offices where books are sold (all addresses in above list) and at the following Geological Survey offices:

- **ROLLA, Missouri**—1400 Independence Rd.
- **FAIRBANKS, Alaska**—New Federal Building, 101 Twelfth Ave.

Constraints on the Formation of the Bitterroot Lobe of the Idaho Batholith, Idaho and Montana, from U-Pb Zircon Geochronology and Feldspar Pb Isotopic Data

By MARGO I. TOTH and JOHN S. STACEY

U.S. GEOLOGICAL SURVEY BULLETIN 2008

U.S. DEPARTMENT OF THE INTERIOR
MANUEL LUJAN, JR., Secretary



U.S. GEOLOGICAL SURVEY
Dallas L. Peck, Director

Any use of trade, product, or firm names in this publication is for descriptive purposes only and does not imply endorsement by the U.S. Government

UNITED STATES GOVERNMENT PRINTING OFFICE: 1992

For sale by the
Books and Open-File Reports Section
U.S. Geological Survey
Federal Center
Box 25425
Denver, CO 80225

Library of Congress Cataloging-in-Publication Data

Toth, Margo I.

Constraints on the formation of the Bitterroot lobe of the Idaho Batholith, Idaho and Montana, from U-Pb zircon geochronology and feldspar Pb isotopic data / by Margo I. Toth and John S. Stacey.

p. cm. — (U.S. Geological Survey bulletin ; 2008)

Includes bibliographical references.

1. Idaho Batholith (Idaho and Mont.) 2. Uranium-lead dating. 3. Zircon—Idaho Batholith (Idaho and Mont.) 4. Feldspar—Idaho Batholith (Idaho and Mont.) 5. Geology, Stratigraphic—Proterozoic. I. Stacey, J. S. II. Title. III. Series.

QE75.B9 no. 2008

[QE611.5.U6]

557.3 s—dc20

[552'.3'09796]

91-37569

CIP

CONTENTS

Abstract	1
Introduction	1
Geologic setting	2
Geochronology	4
Sample selection	4
Analytical methods	4
U-Pb zircon data	6
Proterozoic samples	6
Jurassic samples	7
Cretaceous samples	7
Tertiary samples	7
Feldspar Pb data	8
Discussion	10
Acknowledgments	12
References cited	12

FIGURES

1. Geologic map of the Bitterroot lobe of the Idaho batholith showing sample locations and sample numbers 3
2. Concordia plots for zircon data that have Cretaceous lower intercepts 8
3. Concordia plots for zircon data that have Tertiary lower intercepts 9
4. Pb isotope data for feldspars from most of the samples in this study 11

TABLES

1. U-Pb analytical data for zircons and monazite from the Bitterroot lobe 5
2. Summary of U-Pb zircon ages, U-Pb model ages, and sample descriptions from the Bitterroot lobe 6
3. Feldspar Pb isotope data, arranged by descending $^{206}\text{Pb}/^{204}\text{Pb}$ values 10

Constraints on the Formation of the Bitterroot Lobe of the Idaho Batholith, Idaho and Montana, from U-Pb Zircon Geochronology and Feldspar Pb Isotopic Data

By Margo I. Toth and John S. Stacey

Abstract

Zircons from Cretaceous and Tertiary plutonic rocks of the west-central portion of the Bitterroot lobe of the Idaho batholith contain abundant inherited cores that make precise U-Pb age determination difficult. Zircons from a tonalite emplaced along the western periphery of the batholith yield an almost concordant age of 94 ± 1.4 Ma. Monzogranite and granodiorite plutons were intruded along the northern edge of the lobe from 75 to 71 Ma. Subsequently, the volumetrically more dominant plutons in the central and western parts of the lobe were emplaced between 59 and 54 Ma; most of the intrusive activity in this area probably occurred at about 55 Ma.

The most accurately determined upper-intercept age for the Cretaceous plutons is $1,779 \pm 20$ Ma. This is similar to the $1,751 \pm 63$ Ma age that was obtained for a gneissic muscovite-biotite monzogranite of probable Proterozoic age. For Tertiary rocks, upper-intercept ages are more variable, ranging from $1,812 \pm 21$ Ma to $1,625 \pm 46$ Ma. These results, combined with Pb isotopic data from feldspars, confirm that the magmas of the Bitterroot lobe were derived mainly from an Early Proterozoic lower continental crust. Our findings are consistent with studies in the northern and northeastern parts of the Bitterroot lobe by other workers.

INTRODUCTION

The Bitterroot lobe of the Idaho batholith has a complex geologic history that has made interpretation of geochronologic and isotopic data quite difficult. Important aspects of this geologic history include: diverse ages and

compositions of source rocks, variable assimilation of country rock, presence of restite minerals (specifically xenocrystic zircon), intrusive activity over a period of at least 40 m.y., widespread hydrothermal aureoles generated by Eocene plutons, rapid uplift, and mylonitization of the central and eastern parts of the lobe.

Many workers have attempted different methods to resolve the geochronology of the Bitterroot lobe. Fleck (1990), Criss and Fleck (1987), Fleck and Criss (1985a, 1985b), Chase and others (1978), Armstrong and others (1977), Tripp (1976), and McDowell and Kulp (1969) have attempted to solve the problems through the use of Rb-Sr, K-Ar, and oxygen isotopic studies; Ferguson (1975) used fission-track dating. These studies indicated that the plutons of the Bitterroot lobe are mostly Paleocene in age. The studies also document a younger thermal event, about 45–40 Ma, that disturbed the isotopic systems in many of the older rocks concurrent with the formation of a mylonitic zone at about 48–42 Ma along the eastern border of the Bitterroot lobe.

To understand the generation of the mylonitic rocks, Garnezy (1983) and Garnezy and Sutter (1983) relied on Ar-Ar dating and detailed petrographic study. Further work on the mylonitic rocks was done by Chase and others (1983) and Arruda (1981) using U-Pb methods.

U-Pb studies of the Bitterroot lobe include those by Shuster and Bickford (1985), Chase and others (1983, 1978), Bickford and others (1981), Nelson (1981), Tripp (1976), and Grauert and Hoffman (1973). These studies have dealt mostly with the more accessible northeastern border of the Bitterroot lobe and the eastern zone of mylonites. Although Grauert and Hoffman (1973) were the first workers to recognize the presence of a component of old zircon in the granitic rocks, the work of Bickford and others (1981) is the most detailed study of the Proterozoic zircon components.

The objective of our work is to study the evolution of the plutonic rocks of the Bitterroot lobe by using U-Pb data from zircon and monazite; we also present new data from interior, less accessible parts of the lobe. Common-Pb data from feldspars in the same samples provide additional information on source-rock characteristics. We compare our results with those of other workers and summarize the constraints on the ages and origins of the plutons of the Bitterroot lobe.

Granitic rocks are classified in this paper according to Streckeisen (1973). Structure, petrology, and petrogenesis of the Bitterroot lobe is described in detail by Hyndman (1984), Hyndman and Foster (1987), Foster and Hyndman (1990), Garmezy (1983), Reid (1987), and Toth (1987, 1983a, 1983b).

GEOLOGIC SETTING

The Idaho batholith is one in a series of subduction-related, Mesozoic, granitoid batholiths extending from Alaska to Mexico along the Cordillera of western North America. The Idaho batholith is similar to the other batholiths in age and petrology, but it was emplaced into mostly Proterozoic miogeoclinal metasedimentary rocks instead of Phanerozoic eugeoclinal rocks. The batholith is 390 km long and 80 to 160 km wide and extends from north-central Idaho and western Montana to southern Idaho, where it is covered by basalts of the Snake River Plain. An apparent arch of Proterozoic metasedimentary rocks divides the batholith into two parts: the Atlanta lobe in the south and the smaller and younger Bitterroot lobe in the north.

The Bitterroot lobe comprises a plutonic complex of diverse ages and compositions that crops out over about 14,000 km² (fig. 1). The lobe forms a northwest-trending tabular body that intrudes Proterozoic metasedimentary rocks to the north, south, and east and that intrudes allochthonous metavolcanic and metasedimentary rocks to the west. Small, isolated Proterozoic bodies of augen gneiss occur along and to the north of the Lochsa River (not shown in fig. 1); these bodies have not been mapped in any detail. Three compositionally different plutonic phases are contained within the Bitterroot lobe. From oldest to youngest these are: hornblende-biotite tonalite and quartz diorite plutons (unit Kt, fig. 1); muscovite-biotite granodiorite and monzogranite plutons (unit TKg, fig. 1); and hornblende-biotite syenogranite, quartz syenite, and monzogranite plutons (unit Tg, fig. 1).

Cretaceous mesozonal hornblende-biotite tonalite and quartz diorite plutons form the western border of the Bitterroot lobe (fig. 1); similar rocks also occur along the northeastern border as small, isolated plutons (one of these is shown in fig. 1). In hand specimen, the rocks are gneissic to well foliated, equigranular, medium grained, and contain accessory sphene, epidote, apatite, zircon, allanite,

magnetite, and thorite. Major- and trace-element geochemistry (Toth, 1987) suggests that the plutons have assimilated some metasedimentary material; this conclusion is supported by field evidence.

Paleocene mesozonal plutons of muscovite-biotite granodiorite and monzogranite form the major part of the Bitterroot lobe. These plutons intrude tonalite and quartz diorite on the western, southwestern, and northern borders of the lobe (fig. 1). Complex migmatitic terranes sometimes separate different plutons and involve septa of Middle(?) Proterozoic, and possibly older, metasedimentary rocks. Inclusions of metasedimentary rock are also common along margins of plutons and consist of calc-silicates, quartzite, schist, and augen gneiss. The appearance, chemistry, and mineralogy of the granitic rocks are fairly homogeneous, but the work of Williams (1977), Toth (1983b, 1987), and Hyndman (1984) have outlined at least ten large plutons with different textural or chemical variations; more bodies may be present but are, as yet, unidentified.

The plutonic rocks are typically white to light gray and slightly porphyritic with subhedral to euhedral feldspar phenocrysts 6–8 mm long in a groundmass of medium-grained feldspar, quartz, biotite, and muscovite; medium-grained equigranular rocks are less abundant. Accessory minerals consist of magnetite, ilmenite, zircon (some with anhedral cores and euhedral overgrowths), monazite, apatite, and rare epidote. Major- and trace-element geochemistry suggests that the plutons may belong to a single comagmatic suite (Toth, 1987). The plutons were most likely derived from a homogeneous source rock (probably Proterozoic metasedimentary rocks) and underwent very little differentiation or assimilation before emplacement (Toth, 1983b; Hyndman, 1984).

Large, Eocene, epizonal bodies of subalkalic syenogranite, quartz syenite, and monzogranite intrude both country rock and all earlier igneous phases of the Bitterroot lobe along the northern, southwestern, and southern sides of the lobe (fig. 1). Rhyolitic to andesitic tuff and lava flows are preserved in two places in down-dropped fault blocks and locally overlie parts of the epizonal plutons on the south side of the Bitterroot lobe (Lund and others, 1983). The epizonal plutons are unfoliated, medium to coarse grained, and contain miarolitic cavities that commonly contain crystals of fluorite, smoky quartz, and microcline. Major minerals of the epizonal plutons are perthite, plagioclase, quartz, biotite, and hornblende; allanite, apatite, baddeleyite, cassiterite, fluorite, monazite, sphene, thorite, zircon, and iron-titanium oxide minerals are accessories. Major- and trace-element geochemistry (Toth, 1987) suggests that the plutons were probably derived from partial melting of a depleted upper-mantle source and assimilated some crustal material during emplacement.

A 200- to 500-m-thick mylonite zone, which dips shallowly to the east, borders the eastern and southeastern sides of the Bitterroot lobe, adjacent to the Bitterroot

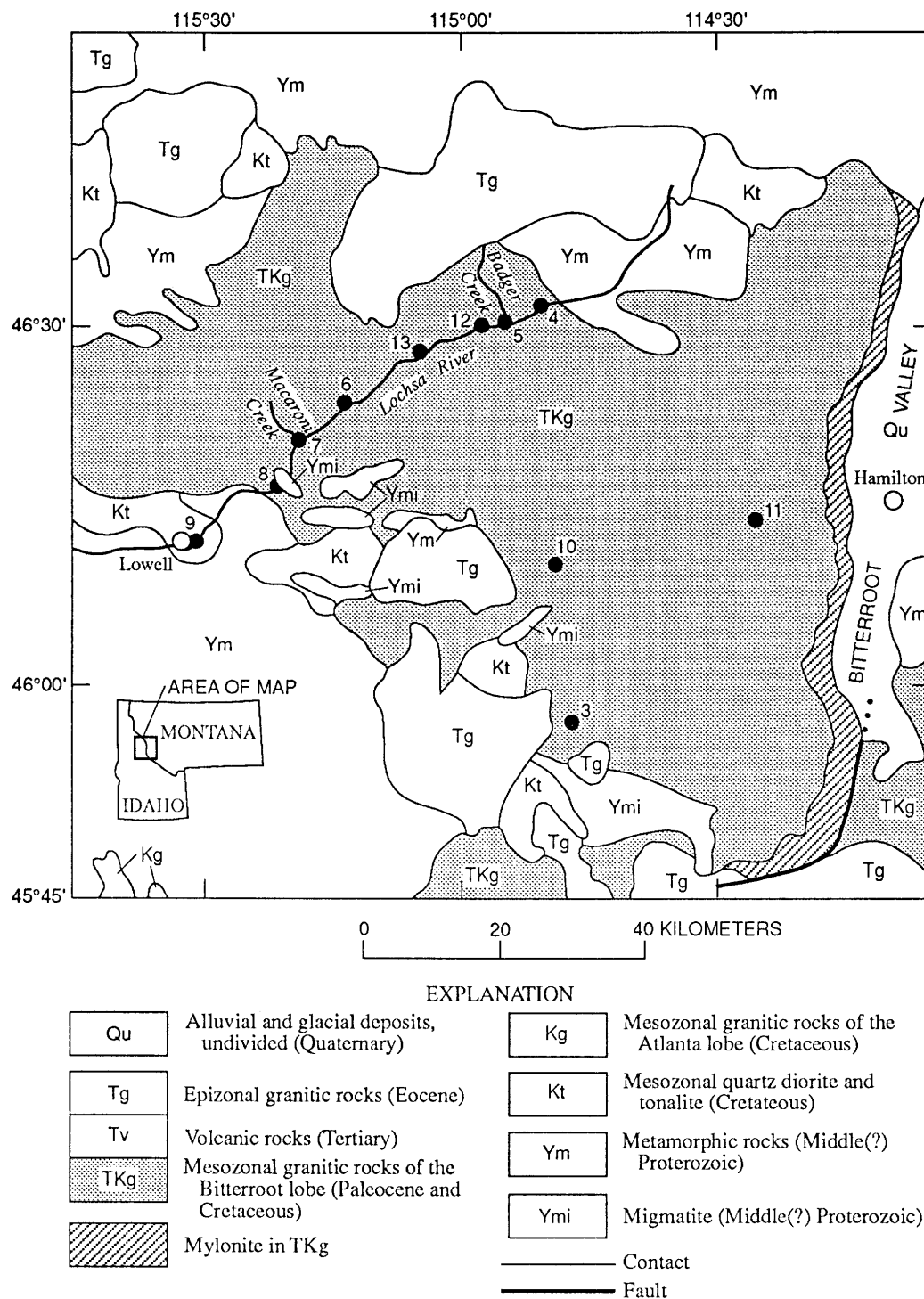


Figure 1. Geologic map of the Bitterroot lobe of the Idaho batholith showing sample locations and BRM sample numbers (from table 1). Geology from Bond (1978), Toth (1983a), Lund and others (1983), and Nold (1968).

Valley, Montana (fig. 1). The mylonite zone is younger than all other rock units except the Eocene epizonal plutons, although its formation may have been contemporaneous with the intrusion of the younger of the Eocene plutons. The

formation of the mylonite zone has been attributed to gravity sliding of an overlying block (Hyndman, 1977) and to emplacement-related phenomena combined with extensional tectonism or crustal thinning (Garmezy, 1983;

Garnezy and Sutter, 1983; Chase and others, 1983). Mylonitic textures in the granodiorite and monzogranite plutons extend into the center of the lobe.

GEOCHRONOLOGY

Sample Selection

State Highway 12, which roughly parallels the Lochsa River (fig. 1), transects the northern end of the Bitterroot lobe of the Idaho batholith (the highway is not shown on fig. 1), and a cross section of the lobe is conveniently exposed along the highway. Relationships between the rocks exposed along Highway 12 are described in Reid and others (1979). Eight samples were collected from this area and included a tonalitic gneiss from the western periphery, six granodiorites or monzogranites from the mesozonal plutons, and one sample of Proterozoic augen gneiss that caps many of the plutons exposed along the highway. Farther south, in the central and western parts of the Bitterroot lobe, three samples of monzogranite or granodiorite were also collected. One of these samples was collected close to a younger epizonal pluton, but unaltered, unshaped rocks were otherwise chosen. Sample locations are shown in figure 1; analytical data are shown in table 1; and brief sample descriptions are given in table 2. Samples of Eocene epizonal plutons were not collected.

Analytical Methods

Methods for chemical separation and mass spectrometry of Pb and U in zircons were slightly modified from Krogh (1973). Pb blank levels were 0.3 to 1.0 nanograms.

Feldspar concentrates were washed with hot 7N HNO₃ and 6N HCl and then leached for 20 minutes in warm 5 percent HF to minimize any radiogenic Pb derived from in situ U and Th decay (Ludwig and Silver, 1977). Leaching was followed by microwave dissolution in a closed Teflon capsule using a solution of 48 percent HF, 15N HNO₃, and 50 percent HClO₄ (Fischer, 1986). Pb was extracted using a chloride-form anion-exchange column.

Isotope ratios were measured with a 30-cm radius, 90° sector, computer-controlled mass spectrometer. Uranium analyses utilized a triple filament assembly, and Pb was run with silica gel on a single rhenium filament. Corrections for Pb isotopic fractionation were determined from replicate analyses of a standard sample (NBS

SRM-981) to be 0.12 ± 0.025 percent per mass unit. For feldspar Pb, reproducibility of isotope ratios with respect to ²⁰⁴Pb is within 0.10 percent as determined from duplicate filament loadings of feldspar Pb separates. All errors are quoted at the 95 percent level of confidence.

Table 1 shows that most of the ²⁰⁶Pb/²⁰⁴Pb ratios in the zircons were greater than 1,000; the effects of common-Pb corrections on our concordia-intercept ages are, therefore, generally small. Common-Pb corrections were made by using the composition of the appropriate feldspar Pb or by using model ratios of Stacey and Kramers (1975) corresponding to the intrusion age of the sample. Analytical precision is within approximately 1.0 percent for ²⁰⁶Pb/²³⁸U and ²⁰⁷Pb/²³⁵U (at the 95 percent confidence level) as determined from replicate analyses of a standard concordant zircon sample.

Regression lines for the data on concordia plots are calculated using the procedure of York (1969). Concordia-intercept errors are computed from error envelopes generated around the regression lines at the 95 percent confidence level. For almost all samples in this study, scatter in the data around the regression lines exceeds that expected from analytical errors alone. Unlike analytical error, this extra "geologic" scatter may vary between samples, and, therefore, a Student's T factor must be used to estimate errors for the slopes of the regression lines and their intercepts on concordia (Ludwig, 1980). This statistical limitation was not applied in some earlier zircon studies of the Idaho batholith (e.g., Bickford and others, 1981; Chase and others, 1983). For example, a Student's T factor for four fractions is 4.3, and such a factor would significantly increase the errors claimed for a number of the intercept-model ages in those studies. Nevertheless, although different methods have been adopted for error estimation, ages obtained here are in good agreement with previous studies.

Krogh (1982) demonstrated that abrasion could be used to remove the more metamict outer portions from Archean zircon crystals, thereby yielding more concordant U-Pb data. Most samples in our study contain zircons with Early Proterozoic cores and younger Mesozoic-Cenozoic overgrowths; these zircons are similar to those from farther east in the Idaho batholith that were described in detail by Bickford and others (1981). For a number of cases in our study, abrasion of such composite zircons has removed a portion of the younger material surrounding older cores and has resulted in data with older U-Pb model ages. Consequently, when data from all zircon fractions of a sample are combined, longer chords are obtained that usually yield more precisely determined concordia-intercept ages. For our work, abrasion was carried out in an air-driven cell developed by J.N. Aleinikoff and reported by Goldich and Fischer (1986).

Table 1. U-Pb analytical data for zircons and monazite from the Bitterroot lobe of the Idaho batholith

[Atomic ratios are corrected for common Pb as described in the text. Abbreviations following mesh-size designations are: M, magnetic; NM, nonmagnetic; A, abraded; no abbreviation indicates that the sample was not split magnetically and was not abraded]

Sample no. (mesh size)	Sample weight (milligrams)	U (ppm)	Pb (ppm)	Atomic ratios			Apparent ages (Ma)			Measured ²⁰⁶ Pb/ ²⁰⁴ Pb
				²⁰⁶ Pb/ ²³⁸ U	²⁰⁷ Pb/ ²³⁵ U	²⁰⁷ Pb/ ²⁰⁶ Pb	²⁰⁶ Pb/ ²³⁸ U	²⁰⁷ Pb/ ²³⁵ U	²⁰⁷ Pb/ ²⁰⁶ Pb	
BRM-3										
(+100)	12.01	724	17.6	.02370	.2878	.08807	151	257	1384	2467
(-400)	15.15	834	8.68	.01021	.0783	.05558	66	77	4372	183
BRM-4										
(+150)NM	11.04	853	63.6	.07224	.9902	.09941	450	699	161	12476
(-150+250)M	7.78	994	65.4	.06259	.8130	.09420	391	604	1512	4334
(-325+400)M	10.97	971	60.2	.05982	.7715	.09354	375	581	1499	16042
(-400)	12.36	931	57.9	.06019	.7824	.09428	377	587	1513	6050
BRM-5										
(+100)	7.43	1386	59.5	.04224	.4956	.08509	267	409	1318	3458
(-400)NM	8.66	1554	68.8	.04421	.5215	.08556	279	426	1328	5444
BRM-6										
(+200)NM	14.3	997	30.9	.02940	.3650	.09002	187	316	1426	2035
(+200)NM,A	17.06	922	32.3	.03314	.4186	.09159	210	355	1459	3500
(-400)M	12.06	1391	28.3	.01958	.2190	.08109	125	201	1224	4380
BRM-7										
(+100)	32.59	485	52.4	.10019	1.4431	.10447	616	907	1705	1118
(+100)NM,A	1.29	557	87.9	.15291	2.2420	.10634	917	194	1737	4683
(-150+200)	9.36	602	53.5	.08468	1.1956	.10239	524	799	1668	7126
(-400)	36.28	687	35.1	.04816	.6440	.09698	303	505	1567	12520
(-400)NM	4.23	633	41.8	.06202	.8497	.09937	388	624	1612	5540
(-400)M	8.10	684	39.3	.05386	.7250	.09764	338	554	1580	4668
BRM-8										
(+100)NM	11.25	1116	133.6	.13921	2.0530	.10696	840	1133	1748	23970
(+100)A	10.57	636	159.0	.24210	3.5900	.10750	1398	1547	1758	17140
(-250)NM	19.96	972	190.0	.19010	2.7872	.10630	1122	1352	1737	54640
(-325)M	5.96	1062	183.6	.16641	2.4170	.10534	992	1248	1720	10280
(-400)NM	6.57	956	137.6	.16720	2.4515	.10634	997	1258	1737	6650
BRM-9										
(+100)NM	31.74	219	3.6	.01467	.0972	.04806	94	94	102	531
(-100+150)NM	33.25	246	3.6	.01403	.0958	.04955	90	93	174	1284
(-150+200)	31.54	269	4.4	.01495	.1017	.04934	95	98	164	630
(-325+400)	32.59	339	5.4	.01481	.0995	.04871	95	96	134	876
BRM-10										
(-100+150)	8.53	840	29.1	.03311	.4307	.09433	210	364	1515	1806
(-150+200)	14.58	882	24.3	.02653	.3256	.08900	169	286	1404	2574
(-325+400)	32.59	849	14.0	.01394	.1427	.07428	89	135	1049	334
(-400)	31.27	1062	11.0	.00980	.0862	.08900	70	84	734	2994
BRM-11										
(+150)NM	22.17	646	16.2	.02477	.2918	.08543	158	260	1325	4340
(-400)NM	11.62	734	10.2	.01326	.1201	.06569	85	115	796	855
BRM-12										
(+150)	7.98	1282	28.7	.02226	.2474	.08060	142	224	1212	4149
(-250+325)M	8.05	1258	36.2	.02773	.3244	.08485	176	285	1312	4077
(-400)	18.27	1443	39.4	.02689	.3117	.08408	171	276	1295	8528
BRM-13										
(+200)NM	17.94	762	39.0	.04964	.6646	.09710	312	517	569	8260
(-250)M	5.99	1005	33.7	.03182	.3882	.08849	202	333	1353	7973
Monazite	5.11	670	102.4	.00951	.0605	.04613	61	61	60	222

Table 2. Summary of U-Pb zircon ages, U-Pb model ages, and sample descriptions from the Bitterroot lobe

[Errors are at the 95 percent level of confidence. MSWD, mean standard weighted deviates of Brooks and others (1972)]

Sample no.	Coordinates	Zircon fractions regressed	Intercept-model ages		MSWD	Sample description
	(lat) (long)		Lower (Ma)	Upper (Ma)		
Proterozoic						
BRM-5	46°28'30"N. 114°54'40"W.	2	*	*	*	Proterozoic augen gneiss at Badger Creek, approx 90% Pb loss at approx 55 Ma.
BRM-8	46°13'42"N. 115°28'49"W.	3	24 ± 140	1,751 ± 63	53.2	Gneissic muscovite-biotite monzogranite, Pb loss effectively at approx 115 Ma.
Jurassic						
BRM-4	46°29'06"N. 114°52'15"W.	4	170 ± 52	2,000 ± 200	2.5	Medium-grained, muscovite-biotite granodiorite from near roof of pluton.
Cretaceous						
BRM-7	46°17'06"N. 115°23'06"W.	6	71 ± 9	1,779 ± 20	6.2	Medium-grained, muscovite-biotite monzogranite.
BRM-9	46°08'24"N. 115°36'06"W.	3	94 ± 1.4	Concordant	0.003	Medium-grained, gneissic biotite tonalite; some (primary?) muscovite.
BRM-13	46°27'06"N. 115°05'30"W.	2	75 ± 5	1,801 ± 23	0	Medium-grained biotite granodiorite; slightly mylonitized.
Tertiary						
BRM-3	45°56'53"N. 114°46'23"W.	2	57 ± 1.3	1,812 ± 21	0	Medium-grained biotite monzogranite.
BRM-6	46°21'30"N. 115°17'12"W.	3	54 ± 2.5	1,722 ± 20	1.6	Medium-grained, foliated, muscovite-biotite monzogranite.
BRM-10	46°09'42"N. 114°47'12"W.	4	47 ± 11	1,720 ± 130	89.4	Medium-grained, weakly foliated, biotite granodiorite.
BRM-11	46°13'12"N. 114°27'06"W.	2	59 ± 1.7	1,738 ± 25	0	Foliated, muscovite-biotite granodiorite porphyritic gneiss.
BRM-12	46°28'30"N. 114°56'06"W.	3	55 ± 5.4	1,625 ± 46	0.67	Slightly foliated, medium-grained, muscovite- biotite granodiorite; capped by Proterozoic augen gneiss.

* Almost coincident data; no regression possible

U-Pb Zircon Data

Sample locations are shown on figure 1 and are described in table 2. Analytical data are presented in table 1, and the results of age computations are shown in table 2. The samples are discussed below in order from Proterozoic to Tertiary.

Proterozoic Samples

BRM-5: Some of the Cretaceous and Paleocene plutons clearly intrude a Proterozoic augen gneiss unit that

is well exposed at several points along Highway 12 (Reid and others, 1979). Xenoliths of petrologically similar augen gneiss occur along pluton margins in the center of the lobe. The augen gneiss was sampled near the northeastern edge of the lobe at Badger Creek (BRM-5, fig. 1). Unfortunately, the two data points are very discordant and almost coincident because the zircons in both fractions have lost almost 90 percent of their Pb. An attempt was made to abrade the remainder of these highly metamict zircons, but they completely disintegrated in the process. The proximity of this sample to the younger intrusive rocks of the batholith probably accounts for this discordant data. A concordia plot

is not presented for BRM-5, and the data are useless for geochronology. However, similar augen gneisses have been dated elsewhere in central and northern Idaho at $1,370 \pm 10$ Ma and $1,576 \pm 13$ Ma by Evans and Fischer (1986) and Evans and Zartman (1990).

BRM-8: This sample is a muscovite-biotite monzogranite from a pluton along the northwestern edge of the batholith and was collected between Proterozoic metamorphic country rock and a Proterozoic migmatite unit. Although the rock has some similarity to some other phases of the Bitterroot lobe in hand specimen, it is strongly gneissic. In thin section, the rock shows several features that contrast to the main plutons of the Bitterroot lobe. The sample is strongly foliated; contains large, euhedral grains of muscovite; and has a higher concentration of euhedral, accessory zircon and monazite, most of which form large radioactive haloes in the biotite and muscovite. Our data show that Early Proterozoic zircons in this sample are the least discordant of any we have analyzed and have an upper-intercept age of $1,751 \pm 63$ Ma (fig. 2A, table 2). The MSWD (mean standard weighted deviates of Brooks and others (1972)), equal to 53, indicates that the zircons of this pluton must have had a complex Phanerozoic history (the lower-intercept model age of 24 ± 140 Ma is meaningless). BRM-8 is most likely a Proterozoic remnant of either wallrock or source rock for the Bitterroot lobe and was severely affected during emplacement of the batholith.

Jurassic Samples

BRM-4: This sample is from a muscovite-biotite granodiorite pluton from the northeastern edge of the batholith. Four zircon fractions yield a significant scatter in the concordia diagram and a very poorly defined "age" of 170 ± 52 Ma (fig. 2B, table 2). This sample is within several miles of Proterozoic metamorphic wallrocks. The sample apparently assimilated material of different ages from the source region or wallrocks, resulting in the scatter in the zircon data. The U-Pb systems in the zircons may also have been disturbed by later events in the batholith. These data demonstrate the difficulty of zircon dating for many of the rocks of the batholith.

Cretaceous Samples

BRM-7: This muscovite-biotite monzogranite was collected near the northwestern edge of the batholith at Macaroni Creek where it enters the Lochsa River. Five data points from BRM-7 form a chord with intercept-model ages of 72 ± 16 and $1,782 \pm 39$ Ma. Data from abrasion of the plus-100-mesh fraction extends the chord and improves the precision of the intercept ages to 71 ± 9 and $1,779 \pm 20$ Ma (fig. 2C, table 2).

BRM-9: This sample is from one of the older biotite tonalite gneisses at the western edge of the Bitterroot lobe

(Toth, 1987). Three zircon fractions, each having small inherited components, yield a lower-intercept age of 94 ± 1.4 Ma (fig. 2D, table 2).

BRM-13: This biotite granodiorite is from the northern part of the Bitterroot lobe. A chord for two fractions gives concordia intercepts of 75 Ma and 1,801 Ma with analytical errors of 5 and 23 Ma, respectively—these errors are surely underestimated (fig. 2C, table 2). These data plot close to the chord for BRM-7 and are nearer to the concordia lower intercept. It seems likely that BRM-13 was intruded during the same event as BRM-7, approximately 72–71 Ma.

Tertiary Samples

Four widely spaced Tertiary samples have lower-intercept ages that are almost identical, in the range 59 to 54 Ma; a fifth sample may be somewhat younger: 47 ± 11 Ma.

BRM-3: This biotite monzogranite is in the southern part of the Bitterroot lobe, close to several Eocene plutons. Only two zircon fractions have been analyzed from this sample; these fractions yielded concordia-intercept ages of 57 ± 1.3 and $1,812 \pm 21$ Ma (fig. 3A, table 2). For two fractions, the computed uncertainties are for analytical errors only and are probably underestimates. Data for the minus-400-mesh fraction lie very close to concordia, and any geologic scatter in the data from analysis of additional fractions could have only a minimal effect on the precision of the lower-intercept age. Therefore, in the absence of further data, we estimate the emplacement age of this pluton to be about 57 Ma.

BRM-6: This sample is from one of the monzogranite plutons in the north-central part of the Bitterroot lobe. The data for three zircon fractions that were analyzed from this monzogranite plot farther from the concordia than the other samples and give intercept ages of 54 ± 2.5 and $1,722 \pm 20$ Ma with an MSWD of 1.6 (fig. 3B, table 2).

BRM-10: This is a sample of a biotite granodiorite from the central part of the lobe, a few km from the epizonal Whistling Pig pluton of Lund (1980). Four zircon fractions from this weakly foliated granodiorite exhibit scattered data about a chord on the concordia with an MSWD of 89.4 (fig. 3C, table 2). The intercept ages are 47 ± 11 and $1,720 \pm 130$ Ma. The Whistling Pig pluton was dated by K-Ar methods on hornblende at 51.3 ± 1.0 Ma (Toth, 1983b) and clearly intrudes the pluton from which BRM-10 was collected. Significant hydrothermal alteration effects extend into the country rocks for several km around the Whistling Pig pluton, and it is quite likely that Pb loss occurred in sample BRM-10; this yielded the scatter in the data and the anomalously young age.

BRM-11: This muscovite-biotite granodiorite is in the eastern part of the Bitterroot lobe, close to the mylonite front, and shows mylonitic textures. Two zircon fractions give concordia-intercept-model ages with unrealistic errors

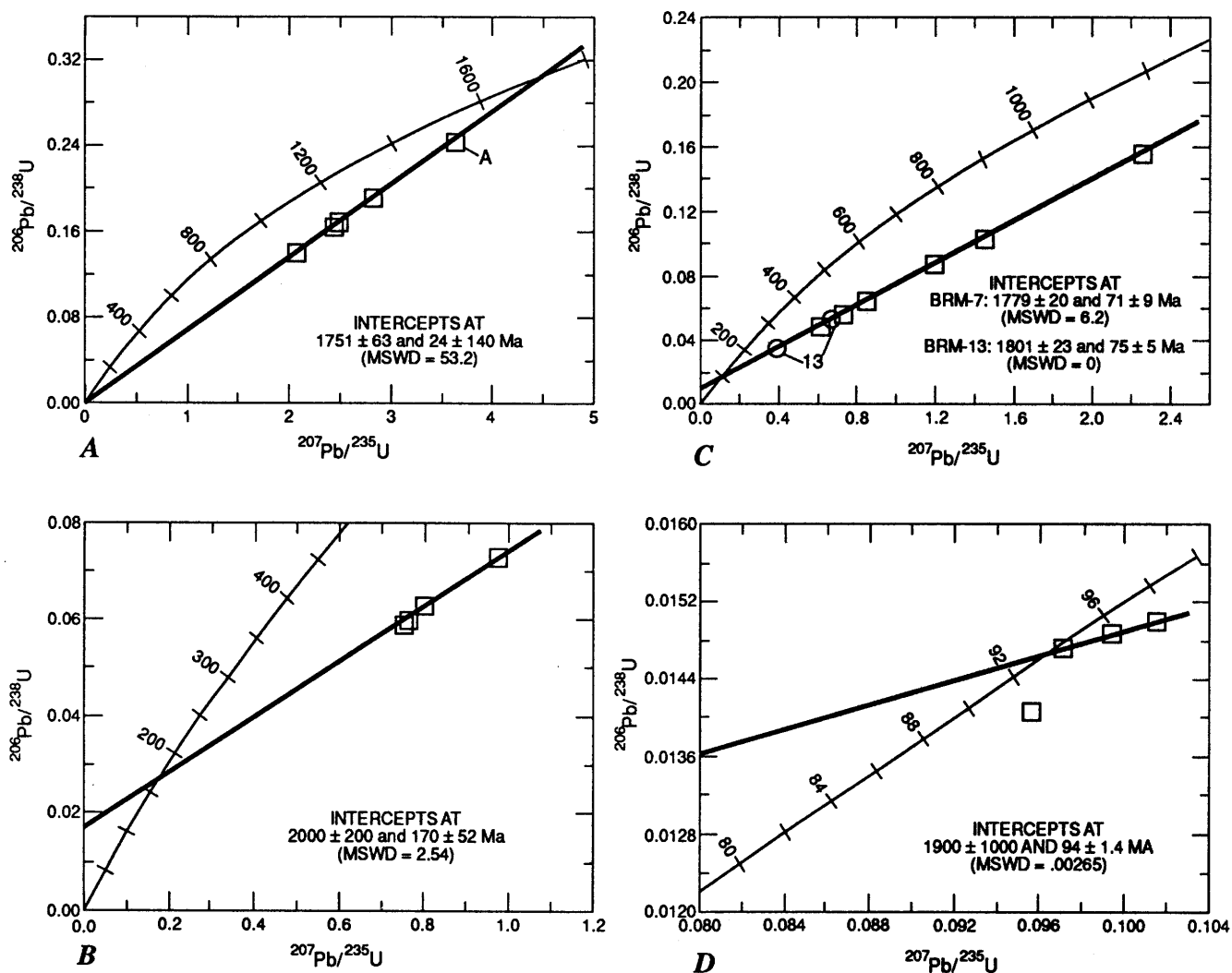


Figure 2. Concordia plots for zircon data that have Cretaceous lower intercepts. Data points labeled "A" indicate abraded zircon fractions. A, Concordia plot for sample BRM-8; B, Concordia plot for sample BRM-4; C, Concordia plots for samples BRM-7 and BRM-13 (open squares indicate data points for sample BRM-7; open circles indicate data points for sample BRM-13); D, Concordia plot for sample BRM-9.

of 59 ± 1.7 and $1,738 \pm 25$ Ma (fig. 3A, table 2). The point for the smallest sized fraction also plots fairly close to concordia, and, in the absence of further data, we conclude that the age is approximately 59 Ma.

BRM-12: This sample is from one of the muscovite-biotite plutons in the northeastern part of the Bitterroot lobe and is capped by Proterozoic augen gneiss. Data from three zircon fractions form a linear array (MSWD=0.67) with intercept ages of 55 ± 4 Ma and $1,625 \pm 46$ Ma (fig. 3D, table 2).

BRM-12 is from one of the plutons that intrudes the Proterozoic augen gneiss of BRM-5, and the sample was taken about 10 m below the roof of the pluton. The upper-intercept age of $1,625 \pm 46$ Ma is the youngest that we have found in this part of the Bitterroot lobe; most of the other upper-intercept ages are in the range from 1,780 to

1,720 Ma (table 2). It is possible that zircons that were assimilated from the approximately 1,500-Ma augen gneiss are responsible for the younger upper-intercept age of this sample.

Feldspar Pb Data

Pb isotopic data for feldspars are presented in table 3 and are plotted in figure 4.

In the previous section, we concluded that monzogranite BRM-8 is probably a remnant of one of the Early Proterozoic source rocks that was significantly affected by emplacement of the batholith. The Pb isotopes are considerably more radiogenic in this sample than in any of

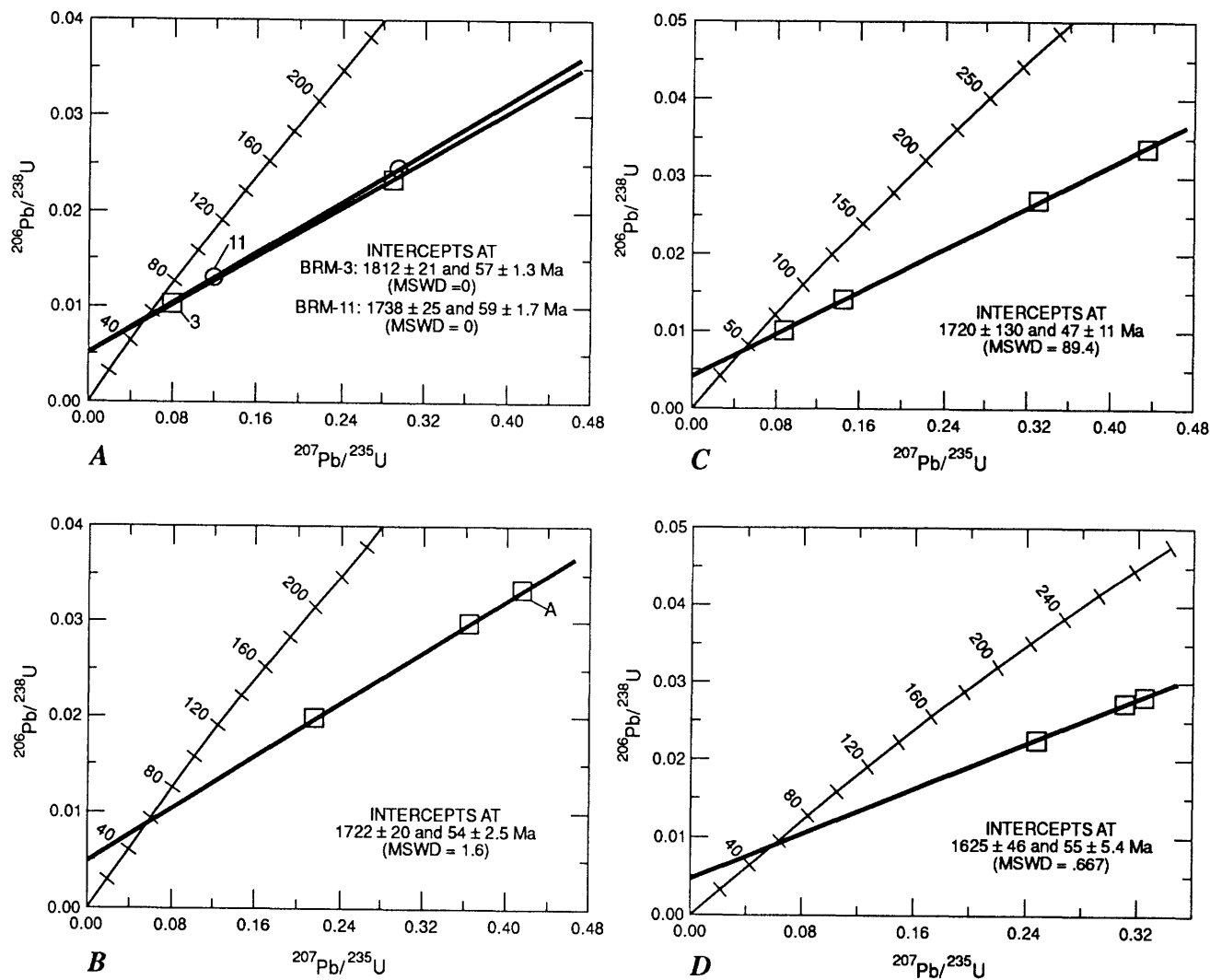


Figure 3. Concordia plots for zircon data that have Tertiary lower intercepts. Data points labeled "A" indicate abraded zircon fractions. A, Concordia plots for samples BRM-3 and BRM-11 (open squares indicate data points for sample BRM-3; open circles indicate data points for sample BRM-11); B, Concordia plot for sample BRM-6; C, Concordia plot for sample BRM-10; D, Concordia plot for sample BRM-12.

the other samples. The data are consistent with this being a Proterozoic crustal rock in which the feldspar Pb was equilibrated with the whole rock at the time of batholith emplacement during the Cretaceous. The isotopic resetting of Pb in feldspars is a common phenomenon and occurs at relatively low temperatures, as demonstrated in the study of the Eldora stock in Colorado by Doe and Hart (1963). For Proterozoic augen gneiss BRM-5, the feldspar Pb was also probably reset at the time of batholith intrusion. Although BRM-5 may well have been derived from the same crust (approximately 1,780 Ma) as the younger plutons, the feldspar Pb isotopic data indicate a different history: perhaps there was an additional U-Pb fractionation at about 1,500 Ma when the augen gneiss was metamorphosed. From the zircon data, we have postulated some contamination of

BRM-12 by BRM-5; the similar Pb isotopic compositions in both graphs of figure 4 may be evidence for this.

If closed system conditions are assumed for Pb evolution in BRM-8 between 1,780 and approximately 100 Ma, then the $^{238}\text{U}/^{204}\text{Pb}$ (μ) value was 15.8 (average crustal $\mu \approx 9.7$). During the same period, for evolution of Pb in the source rock of the least radiogenic sample (BRM-10), μ is computed to be 8.4—this is consistent with Pb evolution at a deep level in the Proterozoic crust (Zartman, 1965). Intermediate μ values were computed for the other samples, and all are shown in table 3. If the linear trend evident in the $^{207}\text{Pb}/^{204}\text{Pb}$ versus $^{206}\text{Pb}/^{204}\text{Pb}$ plot of figure 4 is given an age interpretation and if closed system evolution from a common isotopic source is assumed, then for a common crystallization age of 60 Ma, the average age of the source

Table 3. Feldspar Pb isotope data, arranged by descending $^{206}\text{Pb}/^{204}\text{Pb}$ values

[$^{238}\text{U}/^{204}\text{Pb}$ (μ) values are values in source rocks that are calculated assuming a closed system between 1,760 Ma and time of crystallization]

Sample no.	$^{206}\text{Pb}/^{204}\text{Pb}$	$^{207}\text{Pb}/^{204}\text{Pb}$	$^{208}\text{Pb}/^{204}\text{Pb}$	Zircon age (Ma)	$^{238}\text{U}/^{204}\text{Pb}$
BRM-8	20.552	15.808	41.100	$\approx 1,750$	15.8
BRM-9	19.330	15.677	39.042	94	11.9
BRM-5	19.307	15.637	39.051	$\approx 1,500$	11.8
BRM-12	19.247	15.644	38.976	55	11.6
BRM-7	19.063	15.651	38.984	71	11
BRM-6	18.805	15.629	38.667	54	10.2
BRM-11	18.478	15.597	38.343	59	9.1
BRM-13	18.294	15.574	38.144	75	8.5
BRM-10	18.270	15.562	38.335	47	8.4

is computed to be $1,650 \pm 120$ Ma. This encompasses the entire age spectrum of basement rocks that we have found in this part of the batholith. The trend in figure 4 is consistent with derivation of Phanerozoic rocks by remobilization of the Proterozoic basement rocks that they intrude.

Because of their relatively low values of $^{207}\text{Pb}/^{204}\text{Pb}$ with respect to $^{206}\text{Pb}/^{204}\text{Pb}$, the least radiogenic data plot just below the average growth curve of Stacey and Kramers (1975) for continental crust (fig. 4). Thus, the Early Proterozoic crust from which the batholithic rocks were derived was formed from comparatively unevolved material, probably in an island arc setting. Because Archean upper crustal rocks of the Wyoming craton have very high $^{207}\text{Pb}/^{204}\text{Pb}$ ratios (Wooden and Mueller, 1988; Stacey and Hedlund, 1983), little contribution to this Early Proterozoic crust could have been made from evolved continental crust of significantly older age—otherwise the data would plot above the growth curve in figure 4B. Our data, therefore, indicate that, during formation of the Proterozoic source rocks of this part of the lobe, there was little recycling of material from the Archean craton that is presently located no more than 100 km to the southeast. Shuster and Bickford (1985) presented some Pb isotope data from batholithic and Proterozoic host rocks in the vicinity of the northeastern boundary of the Bitterroot lobe. Feldspar data from granites show significant variation in $^{207}\text{Pb}/^{204}\text{Pb}$ (Shuster and Bickford, 1985), and several points form a parallel trend that plots above our data. This situation indicates that the continental crust along the eastern edge of the lobe incorporated a component of more radiogenic, and perhaps older, crustal material when it was formed 1,700–1,800 Ma.

Among the regions bordering the Wyoming Archean province for which Pb isotope data are available, data for the Bitterroot lobe are most similar to those from the rocks and ores of southwestern Colorado, southern New Mexico, and Arizona (Doe and others, 1979; Stacey and Hedlund, 1983; Wooden and others, 1988). Galena data from Pre-

cambrian and Mesozoic-Cenozoic ore deposits in the Belt Supergroup, to the north of the Idaho batholith, show similarly unevolved Pb isotope characteristics for underlying basement rocks (Zartman and Stacey, 1971). These observations are evidence that, during the period 1,800–1,600 Ma, considerable additions of new crust were made by accretion of extensive island arc systems to the North American continent (Wooden and others, 1988; Nelson and DePaolo, 1985; Stacey and Hedlund, 1983).

DISCUSSION

The oldest rocks of the Bitterroot lobe are tonalite and quartz diorite plutons that were intruded along the western and northeastern margins of the lobe. A tonalite on the northwestern periphery of the batholith is dated at 94 Ma in this study, and four samples from the northeastern border zone of the batholith have been dated by other workers at: 73 Ma, using U-Pb methods (Bickford and others, 1981); 73 Ma, using U-Pb methods (Chase and others, 1978); 81 Ma, using fission-track methods (Ferguson, 1975); and 87 Ma, using U-Pb methods (Tripp, 1976). Ages of the tonalite and quartz diorite plutons thus span the period from 94 to 73 Ma; younger phases were emplaced near the eastern edge of the lobe.

Very few data exist concerning sources for the tonalitic and quartz dioritic rocks in this region. However, zircon U-Pb and feldspar Pb isotopic data indicate that the tonalite and quartz diorite magmas ingested some Proterozoic crustal material during emplacement (Toth, 1987).

Two granodiorite and monzogranite plutons from this study were intruded during the period from 75 to 71 Ma along the northern edge of the lobe, and we have dated four plutons in the central and western parts of the lobe between 59 and 54 Ma. In the eastern part of the lobe, Shuster and

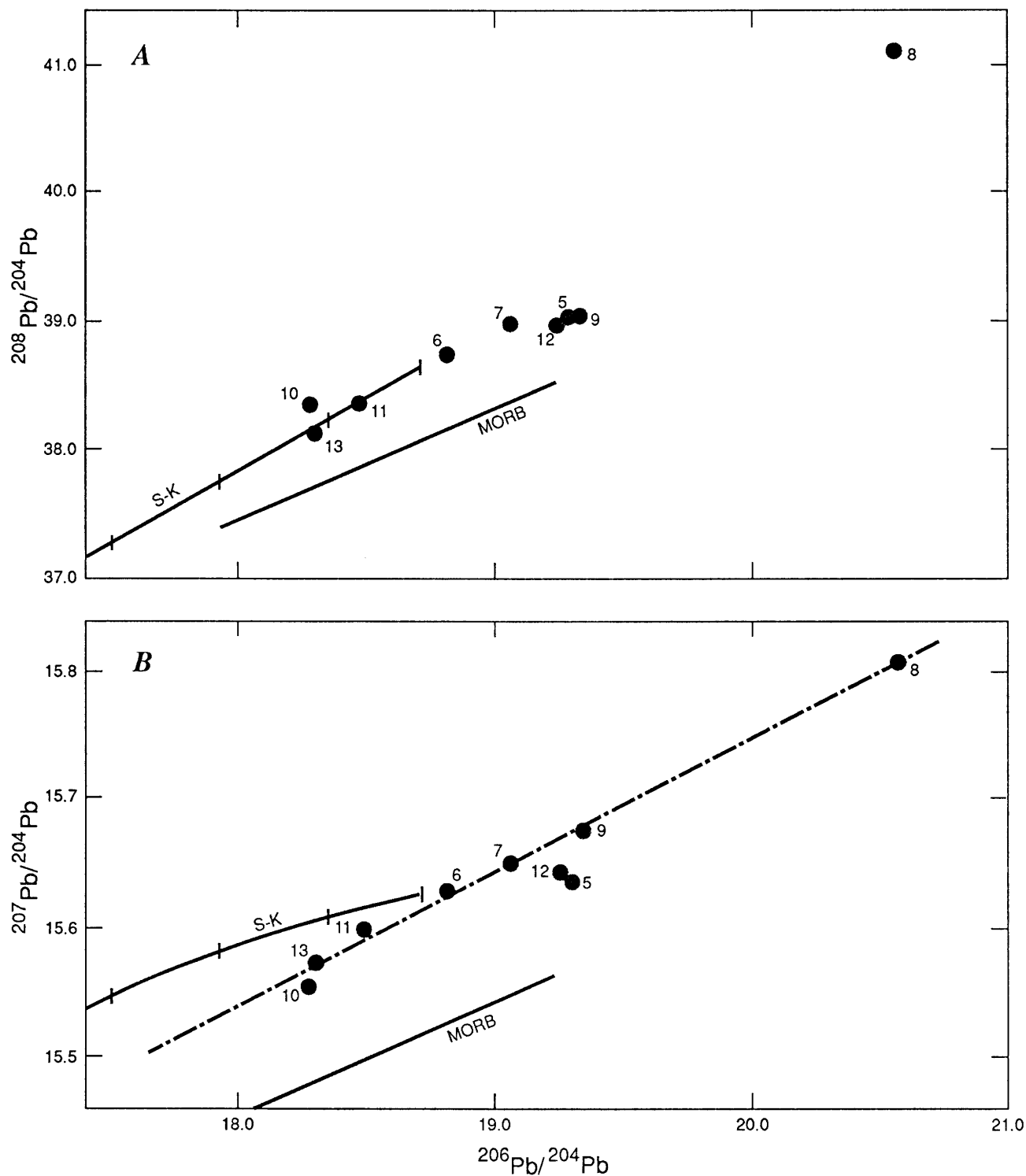


Figure 4. Pb isotope data for feldspars from most of the samples in this study. Data are labeled with BRM sample numbers (from table 1). Model growth curves (labeled "S-K") are for average crust (Stacey and Kramers, 1975). MORB trend lines are from Tatsumoto (1978). A, Plot of $^{208}\text{Pb}/^{204}\text{Pb}$ versus $^{206}\text{Pb}/^{204}\text{Pb}$; B, Plot of $^{207}\text{Pb}/^{204}\text{Pb}$ versus $^{206}\text{Pb}/^{204}\text{Pb}$.

Bickford (1985) give a crystallization age for one sample of 60 Ma; Bickford and others (1981) cite ages of 55 to 51 Ma for crystallization of the nonfoliated granites; Chase and others (1978) cite 66 ± 10 Ma as the age of emplacement of

the granites in their study; Nelson (1981) gives crystallization ages of 56 to 46 Ma; and Tripp (1976) reports a crystallization age of 67 Ma. In summary, U-Pb dating by many workers indicates that the granitic rocks of the

Bitterroot lobe were first emplaced along the northern edge of the lobe at 72 Ma; the volumetrically more important granitic rocks in the central and western parts of the lobe were emplaced between 60 and 51 Ma. In addition, Chase and others (1983), Arruda (1981), and Garnezy and Sutter (1983) indicate that, during the period from 48 to 42 Ma, mylonitization that was approximately contemporaneous with emplacement of epizonal plutons in the Bitterroot lobe occurred along the eastern border of the lobe.

The presence of older, xenocrystic zircons in all of the studied plutonic units indicates that the magmas were derived, at least in part, by partial melting and remobilization of older continental crust. Fleck (1990), Criss and Fleck (1987), Fleck and Criss (1985b), and Shuster and Bickford (1985) demonstrate from their Rb-Sr, Pb-Pb, and rare-earth-element (REE) data that the main source for granitic rocks in the lobe is not the exposed country rock, but is instead depleted lower crust. However, in the western and central parts of the lobe that we have studied, the data indicate that Pb is more radiogenic than in areas along the eastern border of the lobe investigated by Shuster and Bickford (1985). It is also possible that we have identified one of the Early Proterozoic (approximately 1,750 Ma) source rocks on the western edge of the batholith.

Upper-intercept ages for the Cretaceous rocks in table 2 are consistent with a common age of $1,780 \pm 20$ Ma for the Proterozoic basement in this northern part of the Bitterroot lobe. Upper-intercept ages for the Tertiary plutons are more variable, but most lie in the range from 1,812 to 1,720 Ma. Assimilation of small components of country rock during emplacement may have further reduced some upper-intercept model ages (as discussed for BRM-12). Our results are similar to those of Bickford and others (1981), who found a range of 1,780 to 1,720 Ma in upper-intercept model ages for most of their zircon samples. However, the presence of older material along the eastern edge of the lobe is indicated by a few upper-intercept-model ages in the range of 2,340 to 2,000 Ma. The presence of older material is also evident in some of the Pb isotope data from the same region (Shuster and Bickford, 1985).

ACKNOWLEDGMENTS

Preparation of this manuscript was helped by discussions with M.E. Bickford, R.J. Fleck, and J.L. Wooden. The analytical work was carried out by L.B. Fischer, and we are grateful for the efforts of R. Ogg and D. Plume who made most of the mineral separations.

REFERENCES CITED

- Armstrong, R.L., Taubeneck, W.H., and Hales, P.O., 1977, Rb-Sr and K-Ar geochronometry of Mesozoic granitic rocks and their Sr isotopic composition, Oregon, Washington, and Idaho: *Geological Society of America Bulletin*, v. 88, p. 397-411.
- Arruda, E.C., 1981, U-Pb systematics and ages of rocks from the zone of cataclasis, Bitterroot dome, southwestern Montana: Kalamazoo, Western Michigan University, unpub. M.S. thesis, 91 p.
- Bickford, M.E., Chase, R.B., Nelson, R.D., Shuster, R.D. and Arruda, C.E., 1981, U-Pb studies of zircon cores and overgrowths, and monazite: implications for age and petrogenesis of the northeastern Idaho batholith: *Journal of Geology*, v. 89, p. 433-457.
- Bond, J.G., 1978, Geologic map of Idaho: Idaho Bureau of Mines and Geology, scale 1:500,000.
- Brooks, C., Hart, S.R., and Wendt, I., 1972, Realistic use of two-error regression treatments as applied to rubidium-strontium data: *Reviews of Geophysics and Space Physics*, v. 10, no. 2, p. 551-577.
- Chase, R.B., Bickford, M.E., and Arruda, E.C., 1983, Tectonic implications of Tertiary intrusion and shearing within the Bitterroot dome, northeastern Idaho batholith: *Journal of Geology*, v. 91, p. 462-470.
- Chase, R.B., Bickford, M.E., and Tripp, S.E., 1978, Rb-Sr and U-Pb isotopic studies of the northeastern Idaho batholith and border zone: *Geological Society of America Bulletin*, v. 89, p. 1,125-1,334.
- Criss, R.E., and Fleck, R.J., 1987, Petrogenesis, geochronology, and hydrothermal systems of the northern Idaho batholith and adjacent areas based on $^{18}\text{O}/^{16}\text{O}$, D/H, $^{87}\text{Sr}/^{86}\text{Sr}$, K-Ar, and $^{40}\text{Ar}/^{39}\text{Ar}$ Studies: U.S. Geological Survey Professional Paper 1436, p. 95-137.
- Doe, B.R., and Hart, S.R., 1963, The effects of contact metamorphism on lead in potassium feldspars near the Eldora stock, Colorado: *Journal of Geophysical Research*, v. 68, p. 3,521-3,530.
- Doe, B.R., Steven, T.A., Delevaux, M.H., Stacey, J.S., Lipman, P.W., and Fisher, F.S., 1979, Genesis of ore deposits in the San Juan volcanic field, southwestern Colorado—lead isotope evidence: *Economic Geology*, v. 74, p. 1-26.
- Evans, K.V., and Fischer, L.B., 1986, U-Pb geochronology of two augen gneiss terranes, Idaho: new data and tectonic implications: *Canadian Journal of Earth Sciences*, v. 23, p. 1,919-1,927.
- Evans, K.V., and Zartman, R.E., 1990, U-Th-Pb and Rb-Sr geochronology of Middle Proterozoic granite and augen gneiss, Salmon River Mountains, east-central Idaho: *Geological Society of America Bulletin*, v. 102, p. 63-73.
- Ferguson, J.A., 1975, Tectonic implications of some geochronometric data from the northeastern border zone of the Idaho batholith: *Northwest Geology*, v. 4, p. 53-58.
- Fischer, L.B., 1986, Microwave dissolution of geologic materials: application to isotope dilution analysis: *Analytic Chemistry*, v. 58, p. 261-263.
- Fleck, R.J., 1990, Neodymium, strontium, and trace-element evidence of crustal anatexis and magma mixing in the Idaho batholith: *Geological Society of America Memoir* 174, p. 359-373.
- Fleck, R.J., and Criss, R.E., 1985a, Geochronometry of two-mica granitic rocks of the Idaho batholith: *Geological Society of America Abstracts with Programs*, v. 17, p. 218.

- Fleck, R.J., and Criss, R.E., 1985b, Strontium and oxygen isotopic variations in Mesozoic and Tertiary plutons of central Idaho: *Contributions to Mineralogy and Petrology*, v. 90, p. 291–308.
- Foster, D.A., and Hyndman, D.W., 1990, Magma mixing and mingling between synplutonic mafic dikes and granite in the Idaho-Bitterroot batholith: *Geological Society of America Memoir* 174, p. 347–358.
- Garnezy, L.G., 1983, Geology and geochronology of the southeast zone of the Bitterroot dome: implications for the structural evolution of the mylonitic carapace: State College, Pennsylvania State University, Ph.D. dissertation, 218 p.
- Garnezy, L.G., and Sutter, J.F., 1983, Mylonitization coincident with uplift in an extensional setting, Bitterroot Range, Montana-Idaho: *Geological Society of America Abstracts with Programs*, v. 15, no. 6, p. 578.
- Goldich, S.S., and Fischer, L.B., 1986, Air abrasion experiments in U-Pb dating of zircon: *Chemical Geology (Isotope Geo-science Section)*, v. 58, p. 195–215.
- Grauert, B., and Hofmann, A., 1973, Old radiogenic lead components in zircons from the Idaho batholith and its metasedimentary aureole: *Carnegie Institute of Washington, Year Book* 72, p. 297–299.
- Hyndman, D.W., 1977, Mylonitic detachment zone and the Sapphire tectonic block, in *Geological Society America Field Guide* No. 1, Rocky Mountain Section meeting, Missoula, Montana, p. 25–31.
- Hyndman, D.W., 1984, A petrographic and chemical section through the northern Idaho batholith: *Journal of Geology*, v. 92, p. 83–102.
- Hyndman, D.W., and Foster, D.A., 1987, The role of tonalites and mafic dikes in the generation of the Idaho batholith: *Journal of Geology*, v. 96, p. 31–46.
- Krogh, T.E., 1973, A low-contamination method for hydrothermal decomposition of zircon and extraction of U and Pb for isotopic age determinations: *Geochimica et Cosmochimica Acta*, v. 37, p. 485–491.
- Krogh, T.E., 1982, Improved accuracy of uranium-lead zircon ages by the creation of a more concordant system using an air abrasion technique: *Geochimica et Cosmochimica Acta*, v. 46, p. 637–649.
- Ludwig, K.R., 1980, Calculation of uncertainties of U-Pb data: *Earth and Planetary Science Letters*, v. 46, p. 212–220.
- Ludwig, K.R., and Silver, L. T., 1977, Lead isotope inhomogeneity in Precambrian igneous K-feldspars: *Geochimica et Cosmochimica Acta*, v. 41, p. 1,457–1,471.
- Lund, K.I., 1980, Geology of the Whistling Pig pluton, Selway-Bitterroot Wilderness, Idaho: Boulder, University of Colorado, unpub. M.S. thesis, 115 p.
- Lund, K.I., Rehn, W.M., and Holloway, C.D., 1983, Geologic map of the Blue Joint Wilderness Study Area, Ravalli County, Montana, and the Blue Joint Roadless Area, Lemhi County, Idaho: U.S. Geological Survey Miscellaneous Field Studies Map MF 1557–B, scale 1:50,000.
- McDowell, F.W., and Kulp, J.L., 1969, Potassium-argon dating of the Idaho batholith: *Geological Society of America Bulletin*, v. 80, p. 2,379–2,382.
- Nelson, B.K., 1981, U-Pb isotopic systematics in the northeast border zone of the Idaho batholith, Bitterroot Range, Montana: Lawrence, University of Kansas, unpub. M.S. thesis, 82 p.
- Nelson, B.K., and DePaolo, D.J., 1985, Rapid production of continental crust 1.7 to 1.9 b.y. ago. Nd isotopic evidence from the basement of the North American mid-continent: *Geological Society of America Bulletin*, v. 96, p. 746–754.
- Nold, J.L., 1968, Geology of the northeastern border zone of the Idaho batholith, Montana and Idaho: Missoula, University of Montana, unpub. Ph.D. dissertation, 159 p.
- Reid, R. R., 1987, Structural geology and petrology of a part of the Bitterroot lobe of the Idaho batholith: U.S. Geological Survey Professional Paper 1436, p. 37–58.
- Reid, R.R., Bittner, E., Greenwood, W.R., Ludington, S., Lund, K., Motzer, W. E., and Toth, M., 1979, Geologic section and road log across the Idaho batholith: Moscow, Idaho, Idaho Bureau of Mines and Geology, Information Circular 34, 20 p.
- Shuster, R.D., and Bickford, M.E., 1985, Chemical and isotopic evidence for the petrogenesis of the northeastern Idaho batholith: *Journal of Geology*, v. 93, p. 727–742.
- Stacey, J.S., and Hedlund, D.C., 1983, Lead isotopic compositions of diverse igneous rocks and ore deposits from southwestern New Mexico and their implications for Early Proterozoic crustal evolution in the western United States: *Geological Society of America Bulletin*, v. 94, p. 43–57.
- Stacey, J.S., and Kramers, J.D., 1975, Approximation of terrestrial lead evolution by a two-stage model: *Earth and Planetary Science Letters*, v. 26, p. 207–221.
- Streckeisen, A.L., chairman, 1973, Plutonic rocks-classification and nomenclature recommended by the IUGS subcommission on the systematics of igneous rocks: *Geotimes*, v. 18, p. 26–30.
- Tatsumoto, Mitsunobu, 1978, Isotopic composition of lead in oceanic basalt and its implication to mantle evolution: *Earth and Planetary Science Letters*, v. 38, p. 63–87.
- Toth, M.I., 1983a, Reconnaissance geologic map of the Selway-Bitterroot Wilderness, Idaho County, Idaho, and Missoula and Ravalli Counties, Montana: U.S. Geological Survey Miscellaneous Field Studies Map MF-1495–B, scale 1:125,000.
- Toth, M.I., 1983b, Structure, petrochemistry, and origin of the Bear Creek and Paradise plutons, Bitterroot lobe of the Idaho batholith: Boulder, University of Colorado unpub. Ph.D. dissertation, 337 p.
- Toth, M.I., 1987, Petrology and origin of the Bitterroot lobe of the Idaho batholith: U.S. Geological Survey Professional Paper 1436, p. 9–33.
- Tripp, S.E., 1976, Rubidium-strontium and uranium-lead geochronology of the northeastern border zone of the Idaho batholith, Bitterroot Range, Montana: Kalamazoo, Western Michigan University, unpub. M.S. thesis, 73 p.
- Williams, L.D., 1977, Petrology of a section across the Bitterroot lobe of the Idaho batholith: Moscow, Idaho, University of Idaho, unpub. Ph.D. dissertation, 212 p.

- Wooden, J.L., and Mueller, P.A., 1988, Pb, Sr, and Nd isotopic compositions of a suite of Late Archean igneous rocks, eastern Beartooth Mountains: implications for crust-mantle evolution: *Earth and Planetary Science Letters*, v. 87, p. 59-72.
- Wooden, J.L., Stacey, J.S., Doe, B.R., Howard, K.A., and Miller, D.M., 1988, Pb isotopic evidence for the formation of Proterozoic crust in the southwestern U.S., *in*, Ernst, W.G., ed., *Metamorphism and Crustal Evolution of the western U.S. [Rubey Volume VII]*: New Jersey, Prentice-Hall, p. 68-86.
- York, D., 1969, Least squares fitting of a straight line with correlated errors: *Earth and Planetary Science Letters*, v. 5, p. 320-324.
- Zartman, R.E., and Stacey, J.S., 1971, Lead isotopes and mineralization ages in Belt Supergroup rocks, northwestern Montana and Northern Idaho: *Economic Geology*, v. 66, p. 849-860.
- Zartman, R.E., 1965, The isotopic composition of lead in microclines from the Llano uplift, Texas: *Journal of Petrology*, v. 5, p. 359-408.

SELECTED SERIES OF U.S. GEOLOGICAL SURVEY PUBLICATIONS

Periodicals

Earthquakes & Volcanoes (issued bimonthly).

Preliminary Determination of Epicenters (issued monthly).

Technical Books and Reports

Professional Papers are mainly comprehensive scientific reports of wide and lasting interest and importance to professional scientists and engineers. Included are reports on the results of resource studies and of topographic, hydrologic, and geologic investigations. They also include collections of related papers addressing different aspects of a single scientific topic.

Bulletins contain significant data and interpretations that are of lasting scientific interest but are generally more limited in scope or geographic coverage than Professional Papers. They include the results of resource studies and of geologic and topographic investigations; as well as collections of short papers related to a specific topic.

Water-Supply Papers are comprehensive reports that present significant interpretive results of hydrologic investigations of wide interest to professional geologists, hydrologists, and engineers. The series covers investigations in all phases of hydrology, including hydrology, availability of water, quality of water, and use of water.

Circulars present administrative information or important scientific information of wide popular interest in a format designed for distribution at no cost to the public. Information is usually of short-term interest.

Water-Resources Investigations Reports are papers of an interpretive nature made available to the public outside the formal USGS publications series. Copies are reproduced on request unlike formal USGS publications, and they are also available for public inspection at depositories indicated in USGS catalogs.

Open-File Reports include unpublished manuscript reports, maps, and other material that are made available for public consultation at depositories. They are a nonpermanent form of publication that maybe cited in other publications as sources of information.

Maps

Geologic Quadrangle Maps are multicolor geologic maps on topographic bases in 7 1/2- or 15-minute quadrangle formats (scales mainly 1:24,000 or 1:62,500) showing bedrock, surficial, or engineering geology. Maps generally include brief texts; some maps include structure and columnar sections only.

Geophysical Investigations Maps are on topographic or planimetric bases at various scales, they show results of surveys using geophysical techniques, such as gravity, magnetic, seismic, or radioactivity, which reflect subsurface structures that are of economic or geologic significance. Many maps include correlations with the geology.

Miscellaneous Investigations Series Maps are on planimetric or topographic bases of regular and irregular areas at various scales; they present a wide variety of format and subject matter. The series also includes 7 1/2-minute quadrangle photogeologic maps on planimetric bases which show geology as interpreted from aerial photographs. The series also includes maps of Mars and the Moon.

Coal Investigations Maps are geologic maps on topographic or planimetric bases at various scales showing bedrock or surficial geology, stratigraphy, and structural relations in certain coal-resource areas.

Oil and Gas Investigations Charts show stratigraphic information for certain oil and gas fields and other areas having petroleum potential.

Miscellaneous Field Studies Maps are multicolor or black-and-white maps on topographic or planimetric bases on quadrangle or irregular areas at various scales. Pre-1971 maps show bedrock geology in relation to specific mining or mineral-deposit problems; post-1971 maps are primarily black-and-white maps on various subjects such as environmental studies or wilderness mineral investigations.

Hydrologic Investigations Atlases are multicolored or black-and-white maps on topographic or planimetric bases presenting a wide range of geohydrologic data of both regular and irregular areas; the principal scale is 1:24,000, and regional studies are at 1:250,000 scale or smaller.

Catalogs

Permanent catalogs, as well as some others, giving comprehensive listings of U.S. Geological Survey publications are available under the conditions indicated below from the U.S. Geological Survey, Books and Open-File Reports Sales, Box 25425, Denver, CO 80225. (See latest Price and Availability List.)

"Publications of the Geological Survey, 1879-1961" may be purchased by mail and over the counter in paperback book form and as a set microfiche.

"Publications of the Geological Survey, 1962-1970" may be purchased by mail and over the counter in paperback book form and as a set of microfiche.

"Publications of the U.S. Geological Survey, 1971-1981" may be purchased by mail and over the counter in paperback book form (two volumes, publications listing and index) and as a set of microfiche.

Supplements for 1982, 1983, 1984, 1985, 1986, and for subsequent years since the last permanent catalog may be purchased by mail and over the counter in paperback book form.

State catalogs, "List of U.S. Geological Survey Geologic and Water-Supply Reports and Maps For (State)," may be purchased by mail and over the counter in paperback booklet form only.

"Price and Availability List of U.S. Geological Survey Publications," issued annually, is available free of charge in paperback booklet form only.

Selected copies of a monthly catalog "New Publications of the U.S. Geological Survey" is available free of charge by mail or may be obtained over the counter in paperback booklet form only. Those wishing a free subscription to the monthly catalog "New Publications of the U.S. Geological Survey" should write to the U.S. Geological Survey, 582 National Center, Reston, VA 22092.

Note.—Prices of Government publications listed in older catalogs, announcements, and publications may be incorrect. Therefore, the prices charged may differ from the prices in catalogs, announcements, and publications.

