

DEPARTMENT OF THE INTERIOR
UNITED STATES GEOLOGICAL SURVEY

**GEOLOGIC MAP OF THE THREE PEAKS QUADRANGLE,
IRON COUNTY, UTAH**


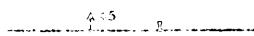




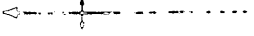





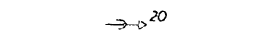



By J. Hoover Mackin and Peter D. Rowley

GEOLOGIC QUADRANGLE MAP
Published by the U.S. Geological Survey, 1976
Reston, Va. 22092





GEOLOGIC MAP SYMBOLS

COMMONLY USED ON MAPS OF THE UNITED STATES GEOLOGICAL SURVEY




(Special symbols are shown in explanation)

	Contact	Dashed where approximately located; short dashed where inferred; dotted where concealed
	Contact	Showing dip; well exposed at triangle
	Fault	Dashed where approximately located; short dashed where inferred; dotted where concealed
	Fault, showing dip	Ball and bar on downthrown side
	Normal fault	Hachured on downthrown side
	Fault	Showing relative horizontal movement
	Thrust fault	Sawteeth on upper plate
	Anticline	Showing direction of plunge; dashed where approximately located; dotted where concealed
	Asymmetric anticline	Short arrow indicates steeper limb
	Overturned anticline	Showing direction of dip of limbs
	Syncline	Showing direction of plunge; dashed where approximately located; dotted where concealed
	Asymmetric syncline	Short arrow indicates steeper limb
	Overturned syncline	Showing direction of dip of limbs
	Monocline	Showing direction of plunge of axis
	Minor anticline	Showing plunge of axis
	Minor syncline	Showing plunge of axis




Strike and dip of beds - Ball indicates top of beds known from sedimentary structures

	Inclined		Horizontal
	Vertical		Overturned




Strike and dip of foliation

	Inclined		Vertical		Horizontal
---	----------	---	----------	---	------------




Strike and dip of cleavage

	Inclined		Vertical		Horizontal
---	----------	---	----------	---	------------

Bearing and plunge of lineation



	Inclined		Vertical		Horizontal
---	----------	---	----------	---	------------

Strike and dip of joints



	Inclined		Vertical		Horizontal
---	----------	---	----------	---	------------

Note: planar symbols (strike and dip of beds, foliation or schistosity, and cleavage) may be combined with linear symbols to record data observed at same locality by superimposed symbols at point of observation. Coexisting planar symbols are shown intersecting at point of observation.

Shafts



	Vertical		Inclined
---	----------	---	----------

Adit, tunnel, or slope



	Accessible		Inaccessible
---	------------	---	--------------

x Prospect








Quarry

	Active		Abandoned
---	--------	---	-----------

Gravel pit

	Active		Abandoned
---	--------	---	-----------

Oil well

	Drilling		Shut-in		Dry hole abandoned
	Gas		Show of gas		
	Oil		Show of oil		