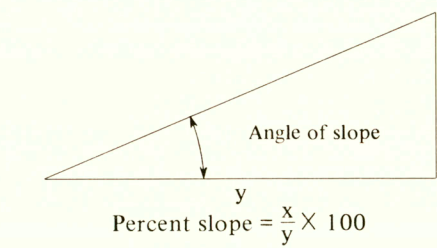
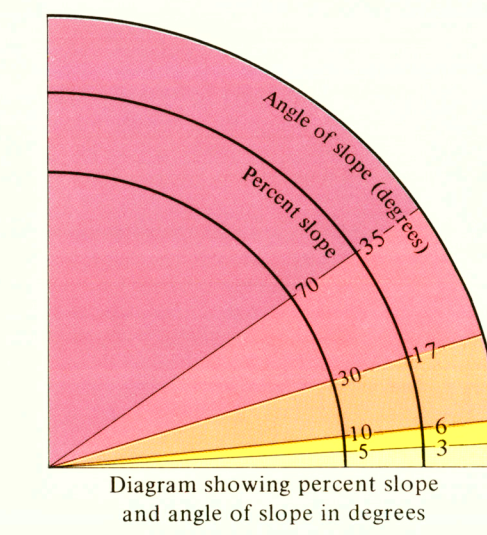


EXPLANATION  
PERCENT SLOPE


Less than 5
5 to 10
10 to 30
30 to 70
Greater than 70



Scale showing contour spacing on various percentage slopes  
for maps at 1:24,000 scale and contour interval of 40 feet

SLOPE MAP OF THE ASPEN QUADRANGLE, PITKIN COUNTY, COLORADO

By  
Bruce Bryant  
1972



Colorado (Aspen quad). Geol. 1:24,000. 1972  
sheet E,  
cop 2.

M(200)  
I-785-E  
C2

M(271)24  
ASG38  
SHEET E  
C.2