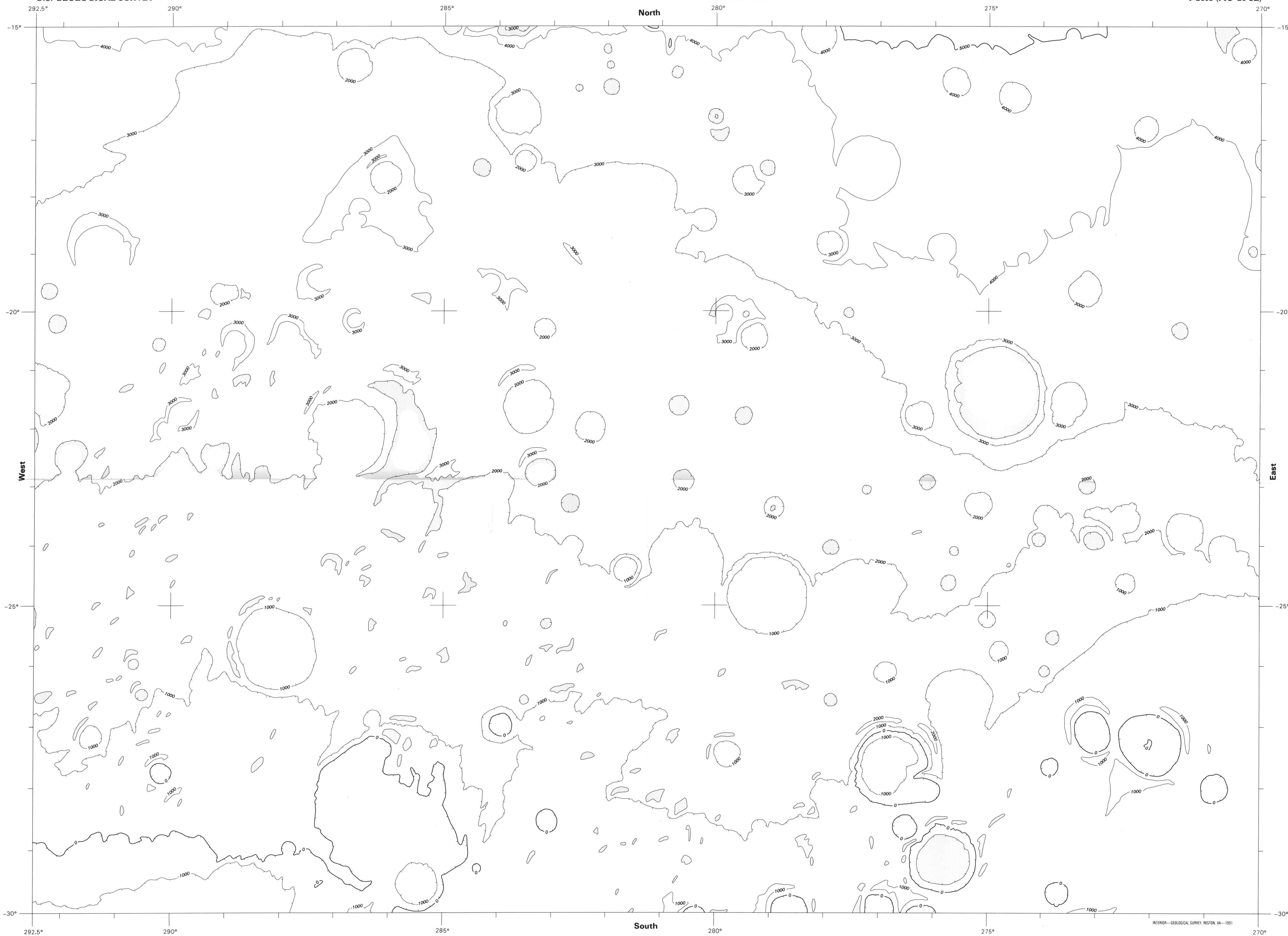


U.S. DEPARTMENT OF THE INTERIOR  
U.S. GEOLOGICAL SURVEY

Prepared for the  
NATIONAL AERONAUTICS AND SPACE ADMINISTRATION



#### NOTES ON BASE

This quadrangle is part of a series of topographic maps made from stereoscopic Viking Orbiter images.

#### ADOPTED FIGURE

The figure of Mars used for computation of the map projection is an oblate spheroid (flattening of 1/192) with an equatorial radius of 3,393.4 km and a polar radius of 3,375.7 km.

#### PROJECTION

Mercator, Lambert Conformal Conic, and Polar Stereographic projections are used for this map series. The scale of the series is 1:2,000,000 at lat  $\pm 27.476^\circ$  (Mercator), lat  $\pm 35.83^\circ$  and  $\pm 59.17^\circ$  (Lambert), and lat  $\pm 75.008^\circ$  (Polar Stereographic). The projections have common scales of 1:1,952,947 at lat  $\pm 30^\circ$  and 1:1,939,394 at lat  $\pm 65^\circ$ .

#### CONTOURS

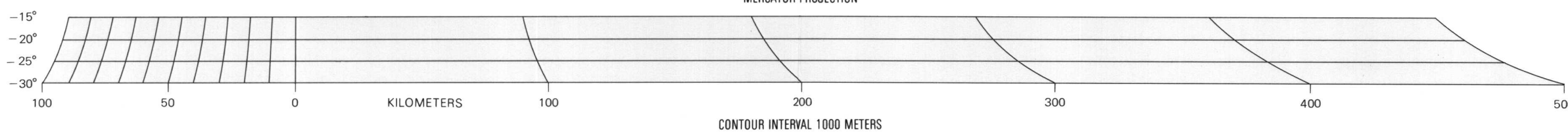
Contours were compiled on analytical stereoplotters that use stereoscopic Viking Orbiter pictures. The parameters for stereo models were computed analytically, based on the adjusted positions and orientations of the spacecraft cameras (Wu and others, 1980). Horizontal and vertical controls were established by analytical photogrammetric aerotriangulation (Wu and Schafer, 1984), using the General Integral Analytical Triangulation (GIANT) program of the U.S. Geological Survey. Primary controls used in the control network include the Viking Orbiter Secondary Experiment Data Record, radio occultation measurements from Mariner 9 and Viking Missions (Klore and others, 1973; Lindal and others, 1979), Earth-based radar observations (Downs and others, 1973), and the Mars primary control network of the Rand Corporation (Davies and others, 1978). Elevation values (expressed in meters) are given with respect to the adopted Mars topographic datum. This datum is defined by a gravity field described in terms of fourth-order and fourth-degree spherical harmonics combined with a 6.1-millibar atmospheric pressure surface derived from Mariner 9 radio-occultation data (Lorell and others, 1972; Klore and others, 1973; Wu, 1978, 1981).

Local mismatches between contour lines shown here and images on controlled photomosaics are the result of improvements in control nets during the course of compilation. Estimated elevation accuracy is approximately 1 km (one contour interval).

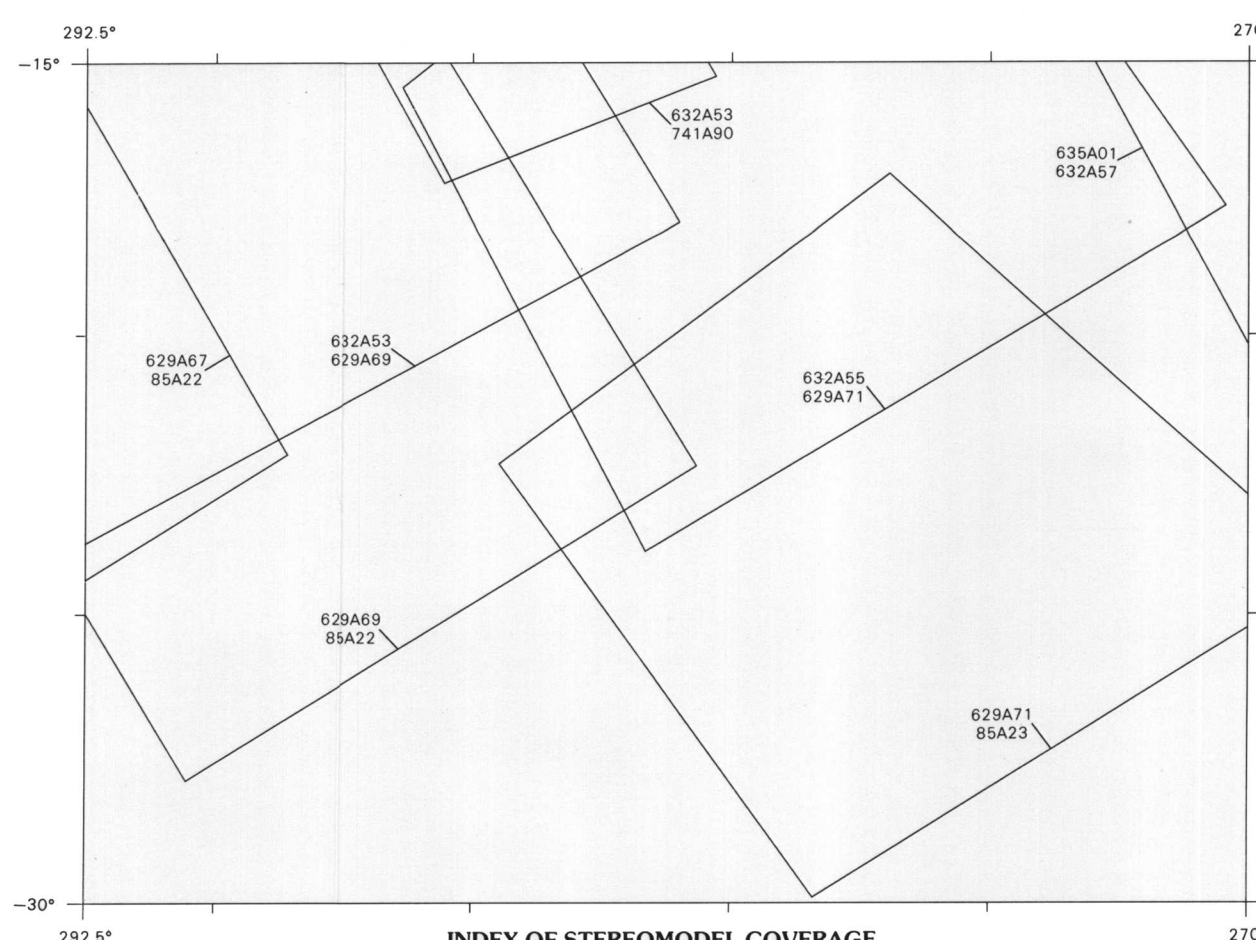
#### REFERENCES

- Davies, M.E., Katayama, F.Y., and Roth, J.A., 1978, Control net of Mars: February 1978: The Rand Corporation, R-2309-NASA, 91 p.
- Downs, G.S., Reichley, P.E., and Green, R.R., 1975, Radar measurements of Martian topography and surface properties: *Icarus*, v. 26, no. 3, p. 273-312.
- Klore, A.J., Fieldbo, Gunnar, Seidel, B.L., Sykes, M.J., and Woiceshyn, P.M., 1973, S-band radio occultation measurements of the atmosphere and topography of Mars with Mariner 9: Extended mission coverage of polar and intermediate latitudes: *Journal of Geophysical Research*, v. 78, no. 20, p. 4331-4351.
- Lindal, G.F., Hatz, H.B., Sweetnam, D.N., Shippov, Z., Brenkle, J.P., Hartsell, G.V., and Spear, R.T., 1979, Viking radio occultation measurements of the atmosphere and topography of Mars: *Journal of Geophysical Research*, v. 84, no. B14, p. 8443-8456.
- Lorell, Jack, Born, G.H., Jordan, J.F., Laing, P.A., Martin, W.L., Sjogren, W.J., Shapiro, I.I., Reasenberg, R.D., and Slater, G.L., 1972, Mariner 9 celestial mechanics experiment: Gravity field and pole direction of Mars: *Science*, v. 175, no. 4019, p. 317-320.
- Wu, S.S.C., 1978, Mars synthetic topographic mapping: *Icarus*, v. 33, no. 3, p. 417-440.
- , 1981, A method of defining topographic datums of planetary bodies: *Annales de Géophysique*, AGEPA 7, tome 37, fascicule 1, p. 147-160.
- Wu, S.S.C., Elsas, A.A., Jordan, Raymond, and Schafer, F.J., 1982, Photogrammetric applications of Viking orbital photography: *Planetary and Space Science*, v. 30, no. 1, p. 45-55.
- Wu, S.S.C., and Schafer, F.J., 1984, Mars control network, in *Technical papers of the 50th annual meeting of the American Society of Photogrammetry*, v. 2, Washington, D.C., March 11-16, 1984, p. 456-463.

SCALE 1:2,000,000 (1 mm = 2 km) AT  $\pm 27.476^\circ$  LATITUDE  
(SCALE 1:2,261,800 (1 mm = 2.25 km) AT  $0^\circ$  LATITUDE)  
MERCATOR PROJECTION

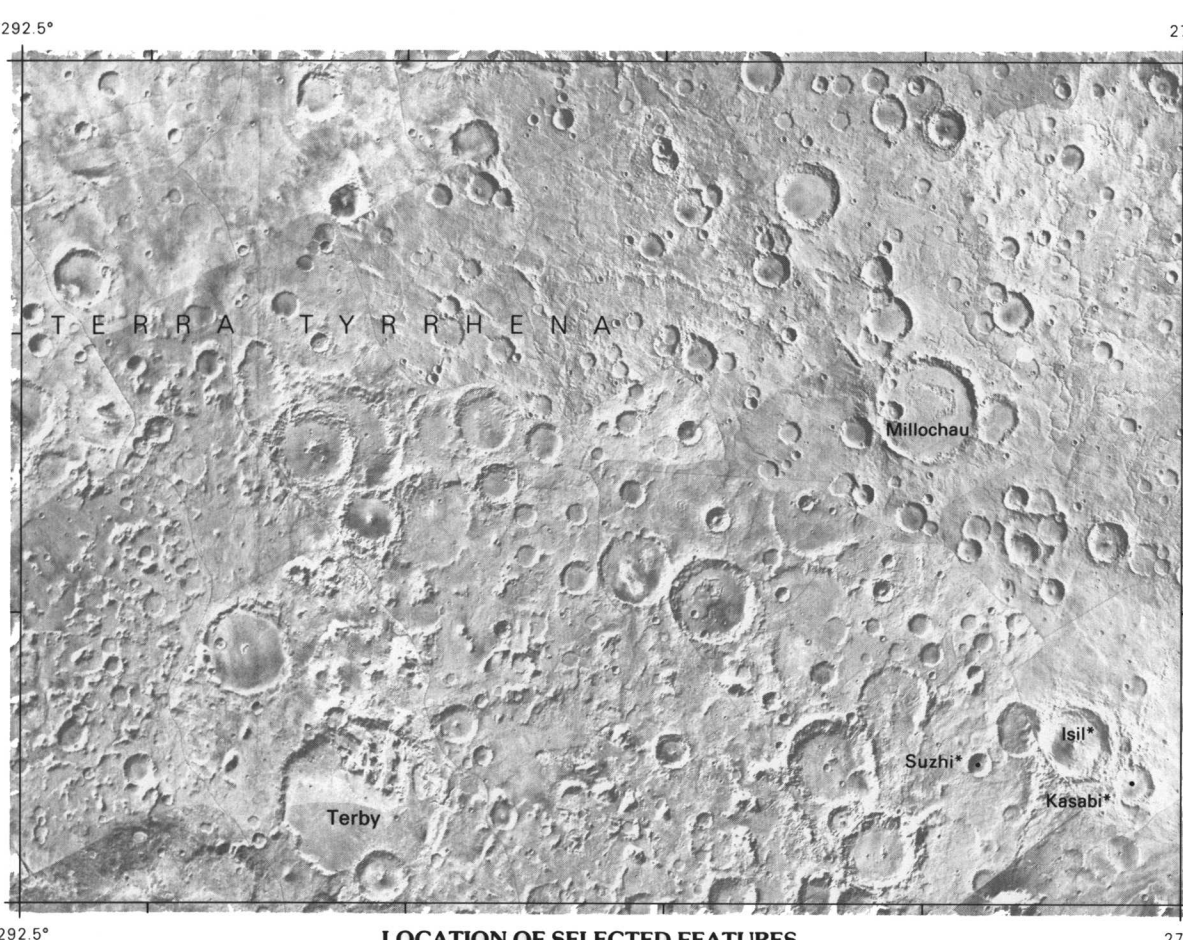


Prepared on behalf of the Planetary Geology Program, Solar System Exploration Division,  
Office of Space Science, National Aeronautics and Space Administration, under contract  
W-15,814  
Manuscript approved for publication, October 5, 1989



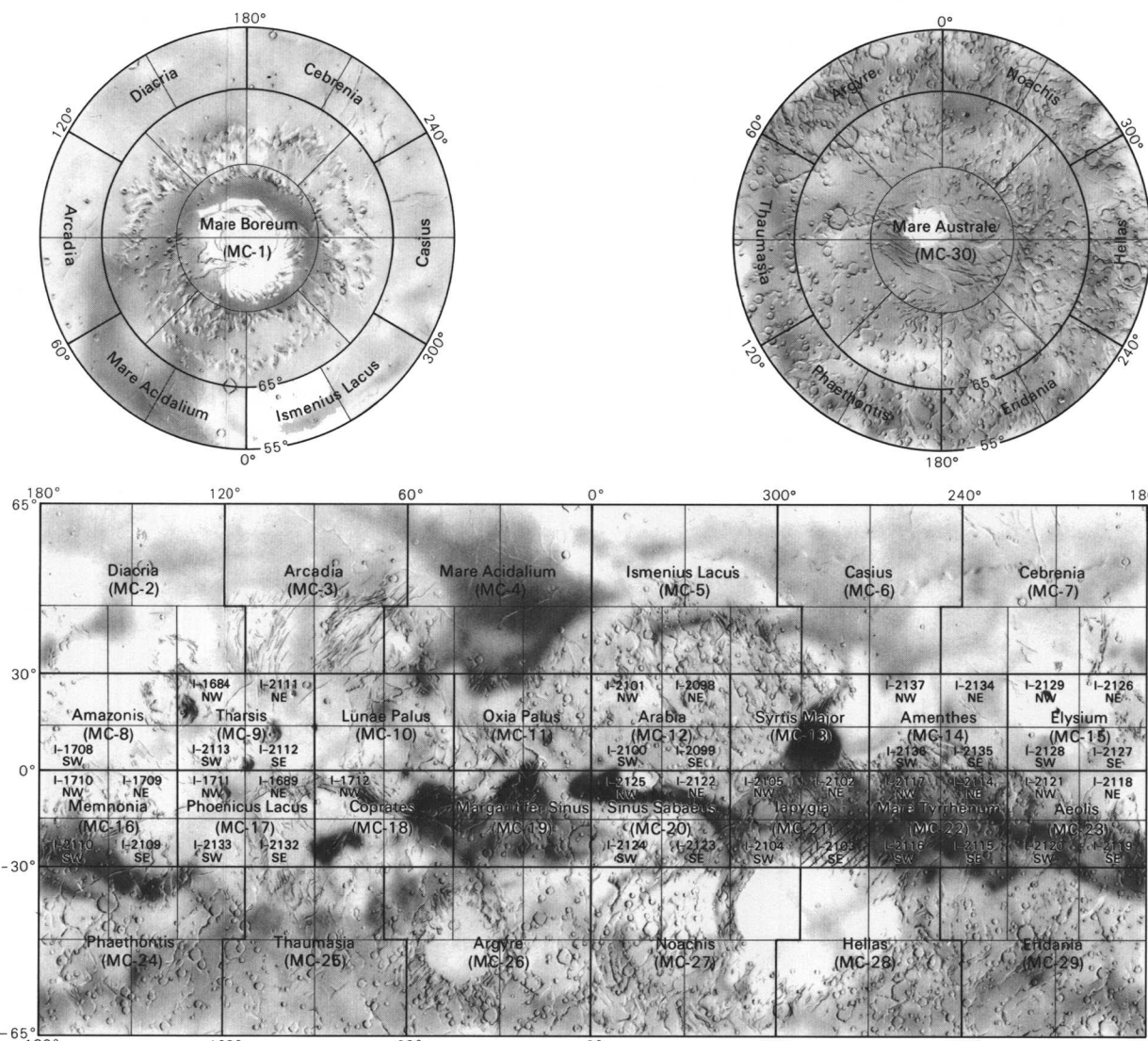
#### INDEX OF STEREOIMAGE COVERAGE

This topographic map was made from the pairs of Viking pictures outlined above. Copies of various enhancements of these pictures are available from National Space Science Data Center, Code 601, Goddard Space Flight Center, Greenbelt, MD 20771.



#### LOCATION OF SELECTED FEATURES

In order to emphasize the names, contrast was purposely suppressed in this reduced copy of the controlled photomosaic (E-1440) of this quadrangle. All names are approved by the International Astronomical Union, except for the provisional names indicated by an asterisk.



#### INDEX OF PUBLISHED TOPOGRAPHIC MAPS

Quadrangle availability is indicated by an "I" series number

## TOPOGRAPHIC MAP OF THE IAPYGIA SOUTHEAST QUADRANGLE (MC-21 SE) OF MARS

NOTE TO USERS  
Users noting errors or omissions are urged to indicate them on the map and to forward it to U.S. Geological Survey, Building 4, Room 412, 2285 North Gemini Drive, Flagstaff, AZ 86001. A replacement copy will be returned.

For sale by U.S. Geological Survey, Map Distribution,  
Box 25286, Federal Center, Denver, CO 80225