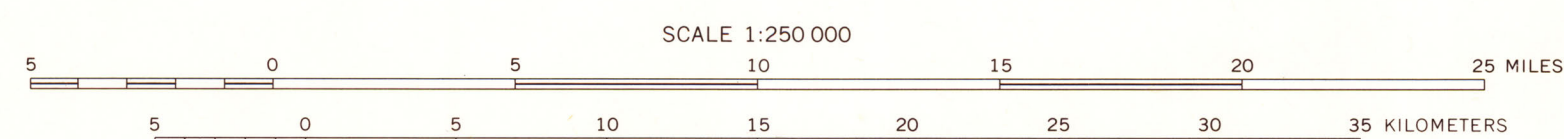



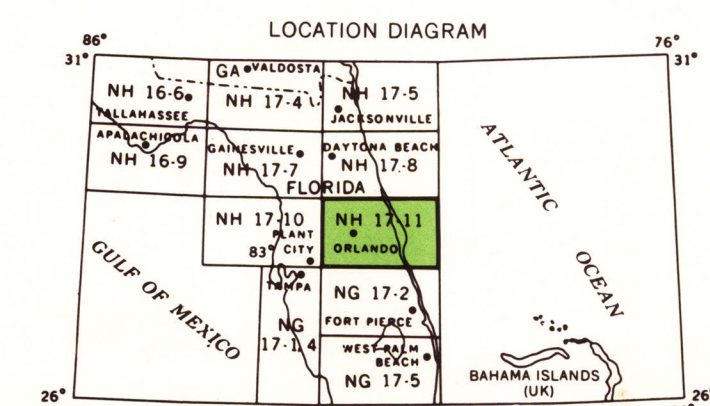
The development of a geographic information system incorporating digital land use data is described in U.S. Geological Survey Professional Paper 1059, *GIRAS: A geographic information retrieval and analysis system for handling land use and land cover data*, 1977, by W. B. Mitchell, S. C. Guptaill, K. E. Anderson, R. G. Fegeas, and C. A. Hallam.

Minimum mapping units are: 4 hectares (10 acres) for Level II categories 11–17, 23–24, 51–54, 75, and urban occurrences of 76; and 16 hectares (40 acres) for all other Level II categories.

Compilation verified by field check.



## LAND USE AND LAND COVER, 1972 ORLANDO, FLORIDA



M(200)58s  
250  
Or 5u  
1979  
copy 1

