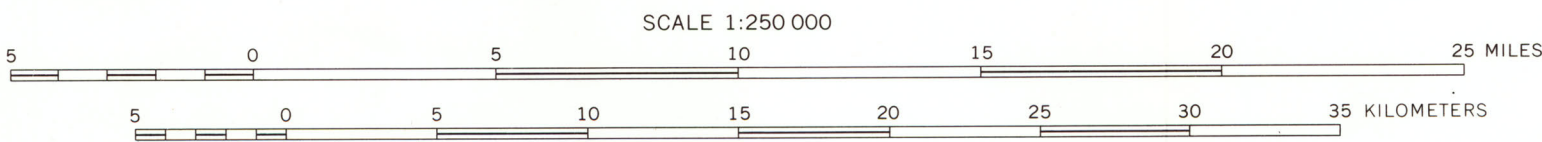
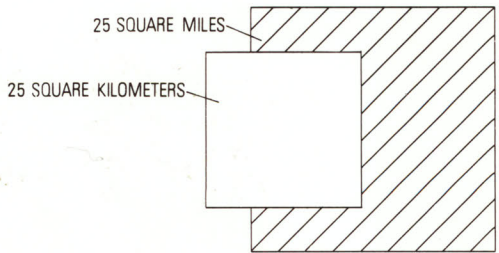

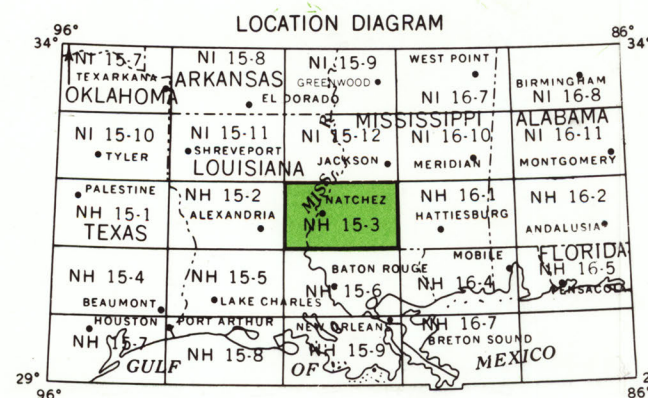


Base from U.S. Geological Survey, 1953-73



LAND USE AND LAND COVER, 1973  
NATCHEZ, MISSISSIPPI; LOUISIANA



M(200)585  
250  
N1924  
1979  
C.2



For sale by Branch of Distribution, U.S. Geological Survey,  
1201 South East Street, Arlington, VA 22202

