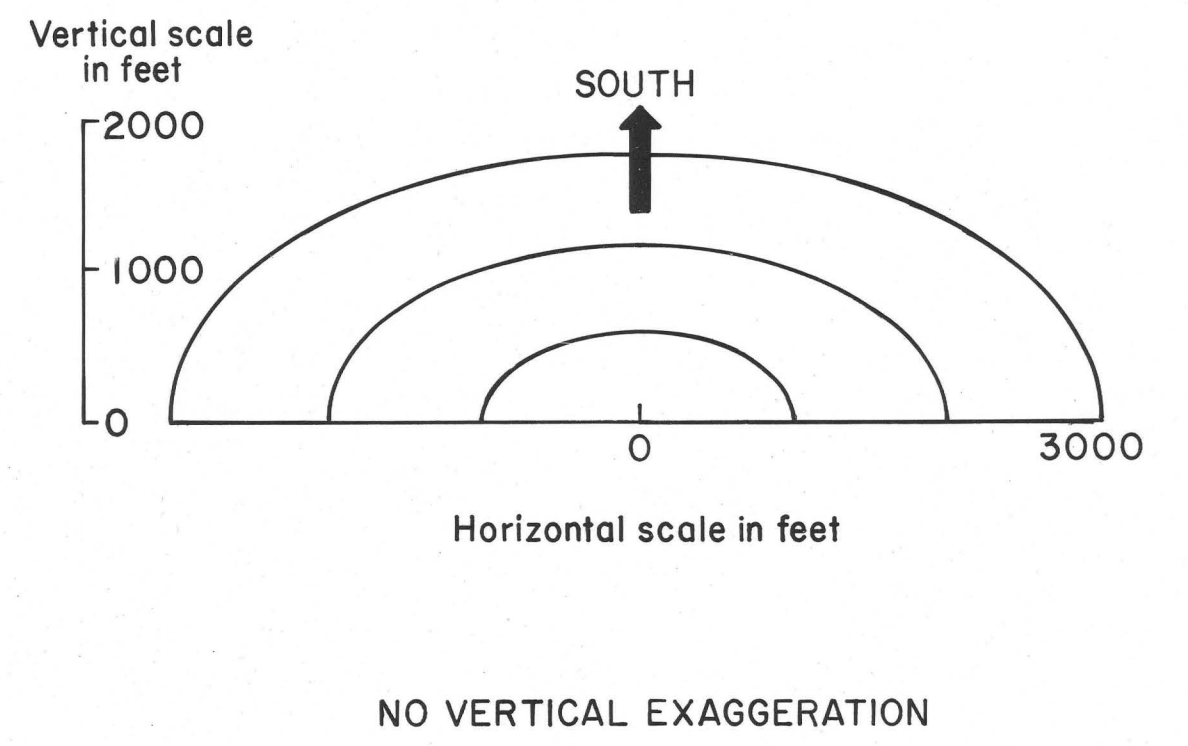
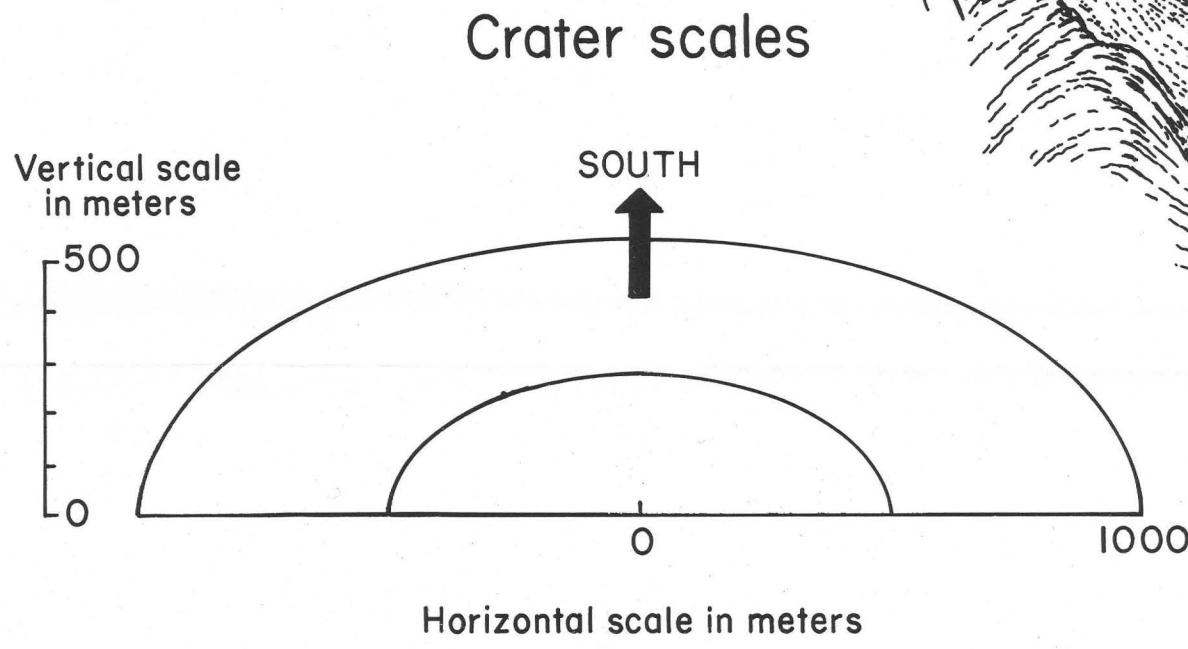


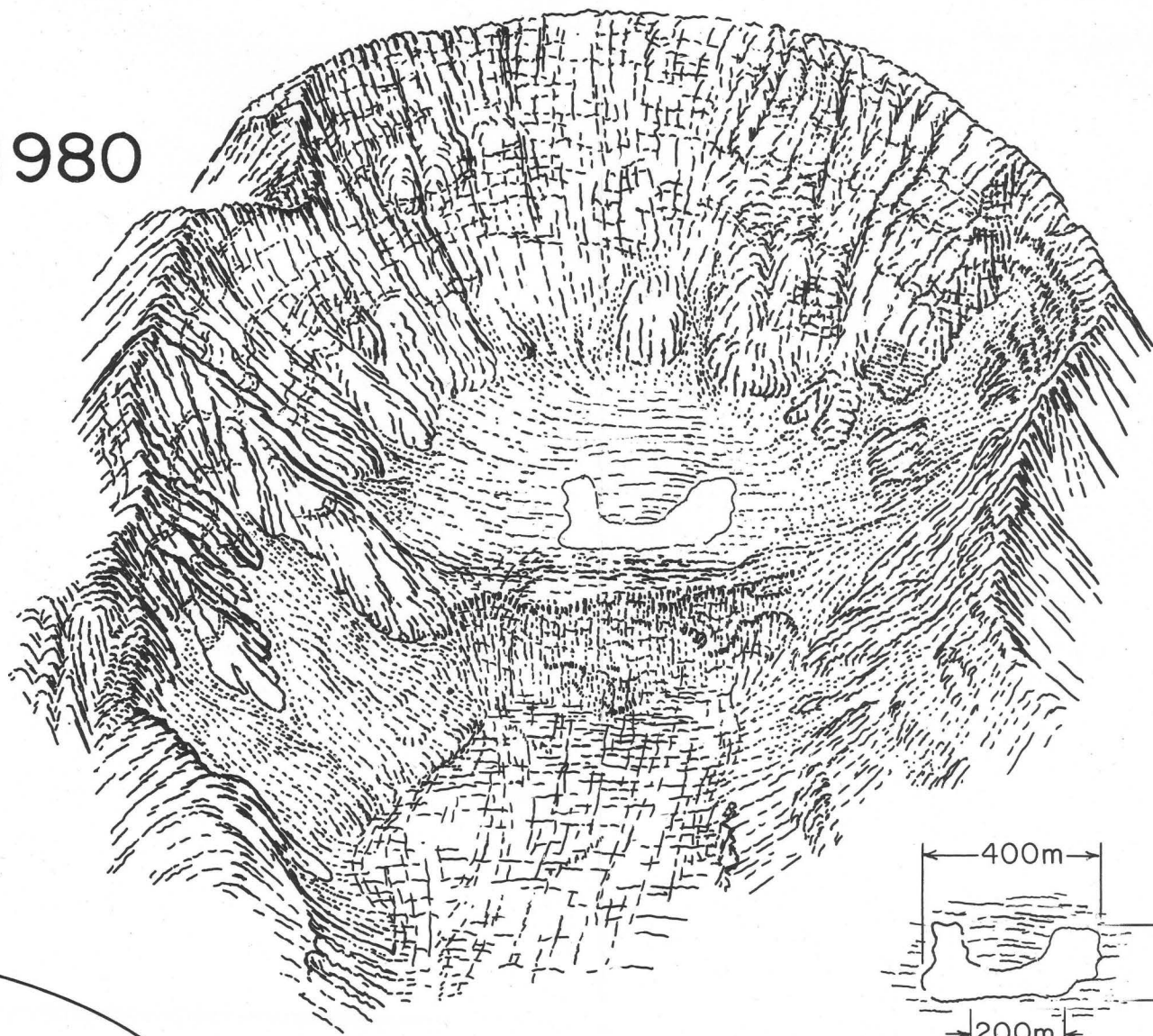
SUMMIT CRATER

Horizontal scale 1:15,000

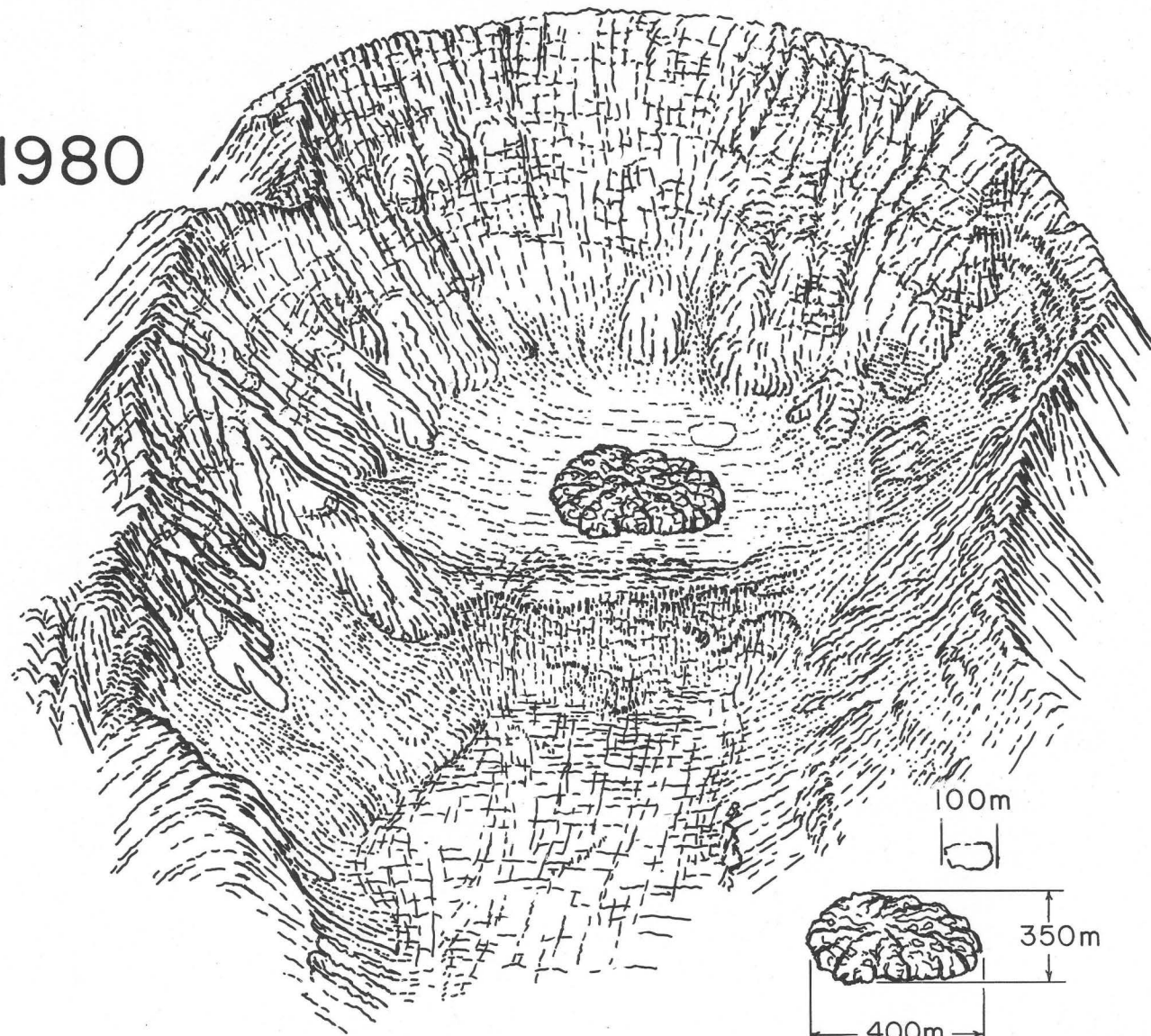


LOCATION OF VOLCANO

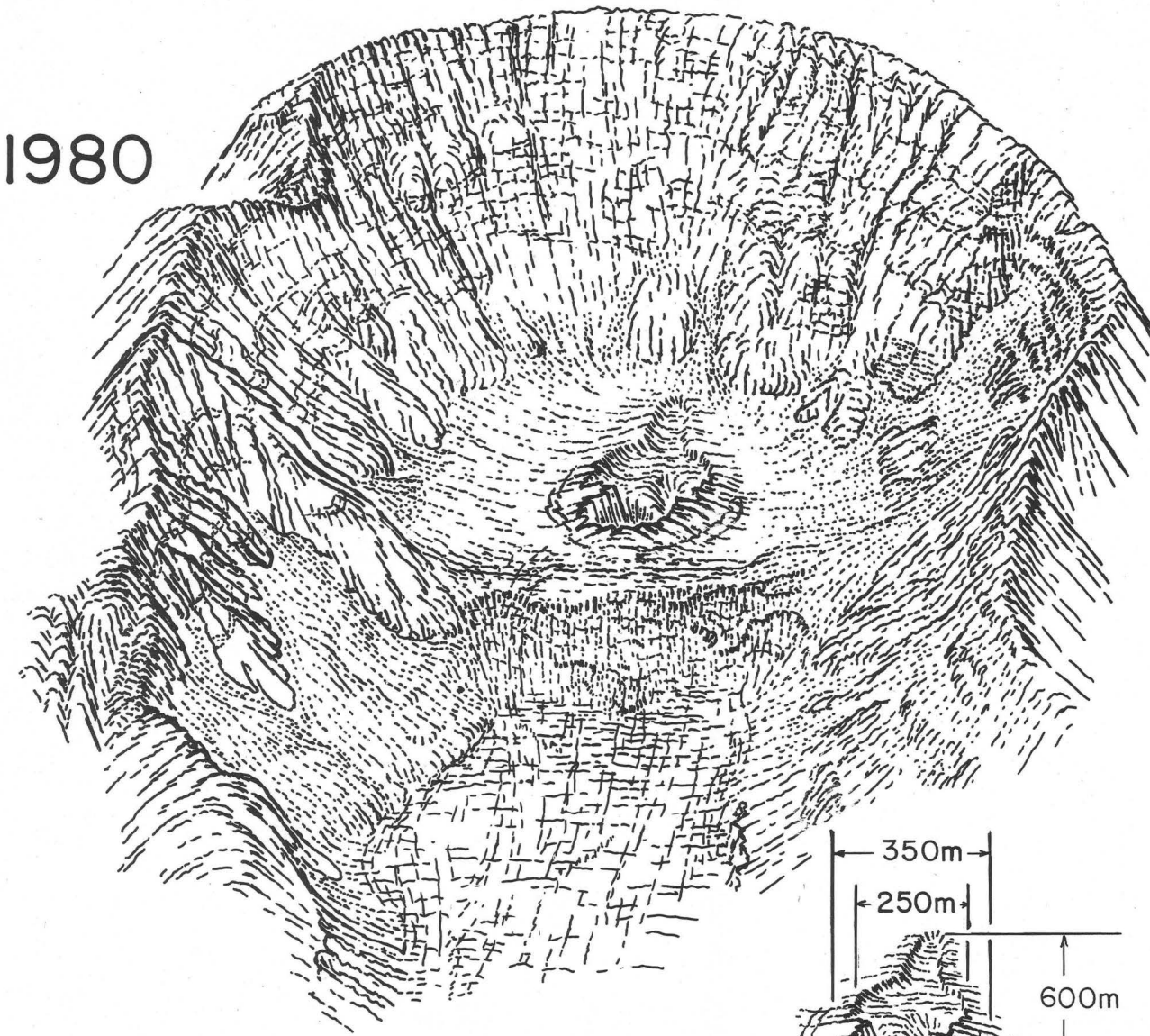
June 5, 1980



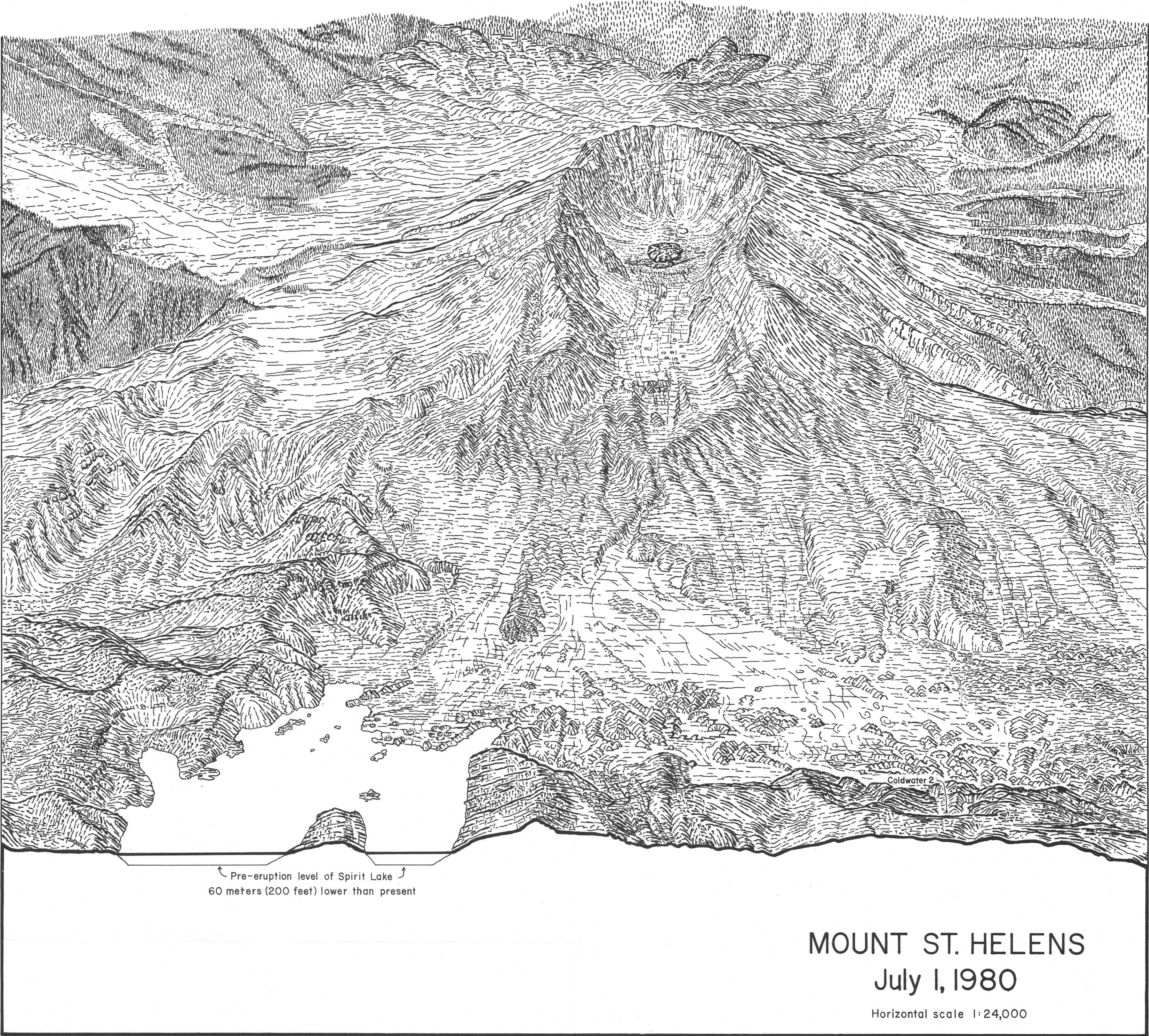
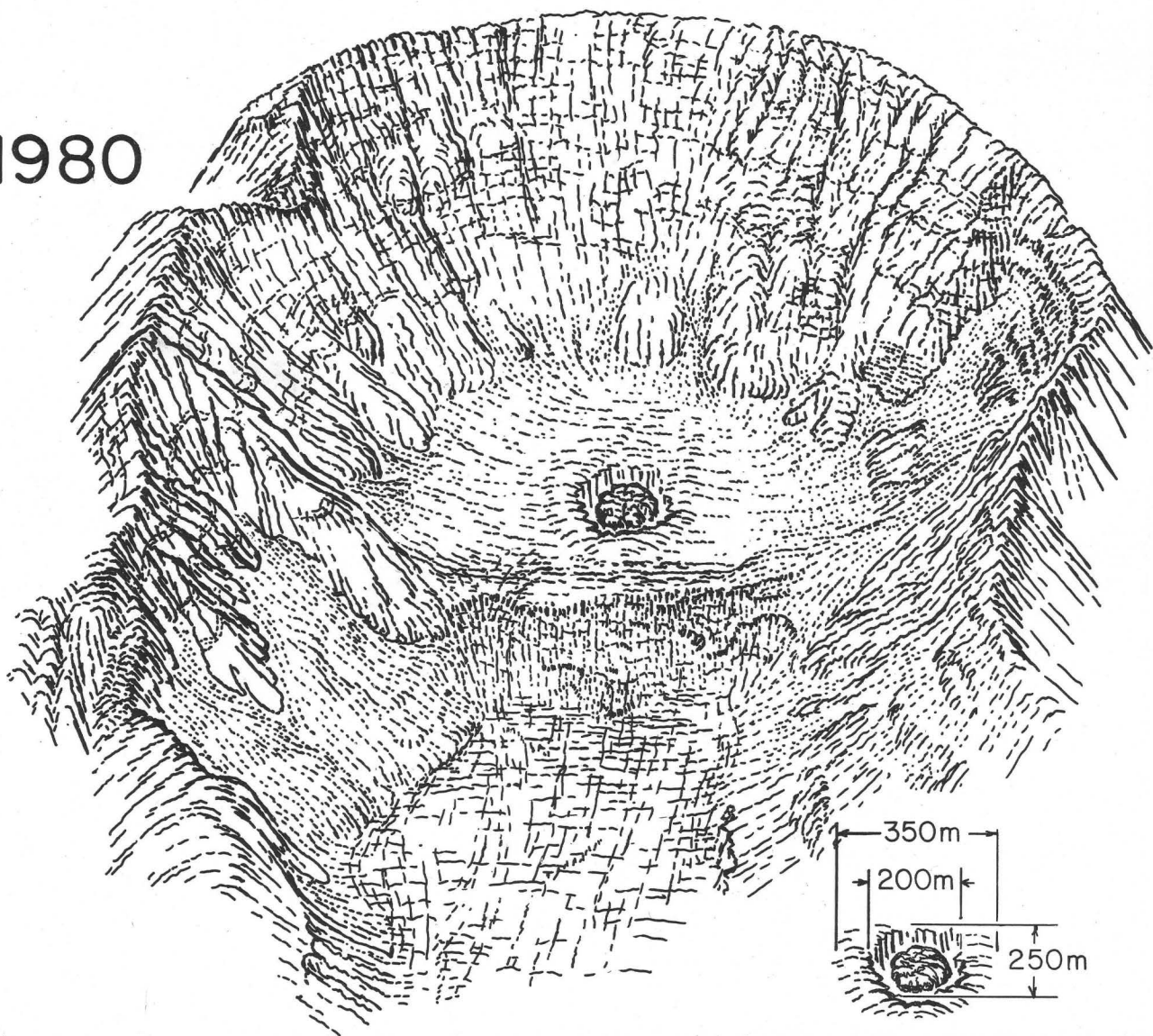
July 1, 1980



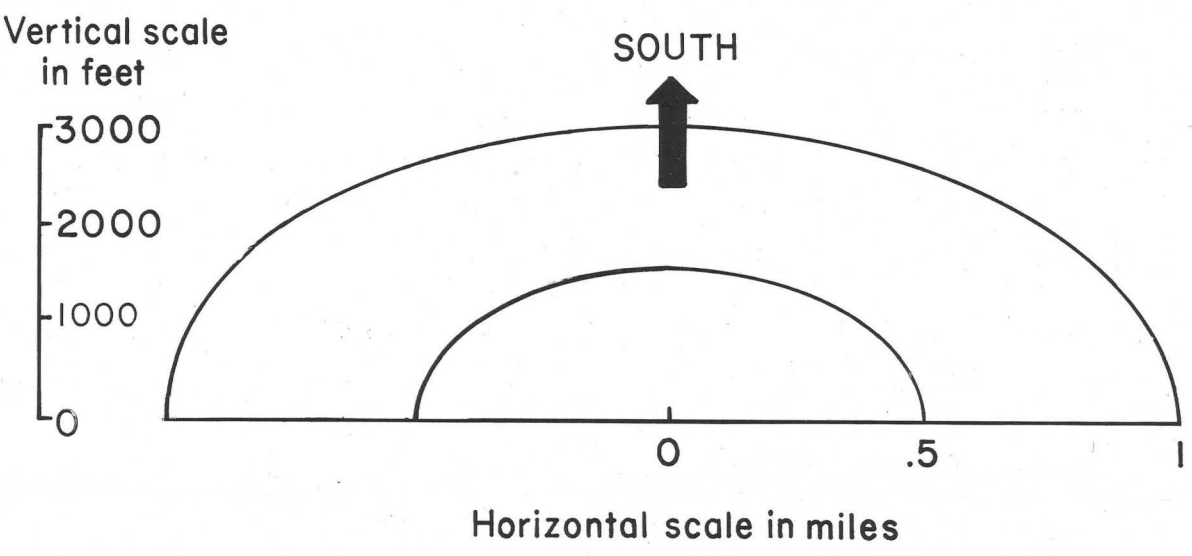
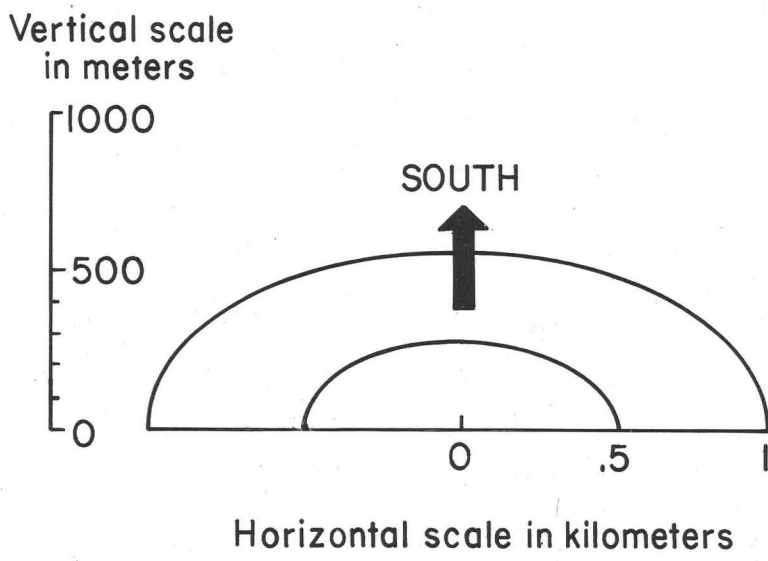
Aug. 1, 1980



Aug. 10, 1980



Main drawing scales



NO VERTICAL EXAGGERATION

Physiographic diagrams of Mount St. Helens, Washington
showing changes in its summit crater, summer 1980

by
Tau Rho Alpha, James G. Moore, James M. Morley, and David R. Jones

1981

