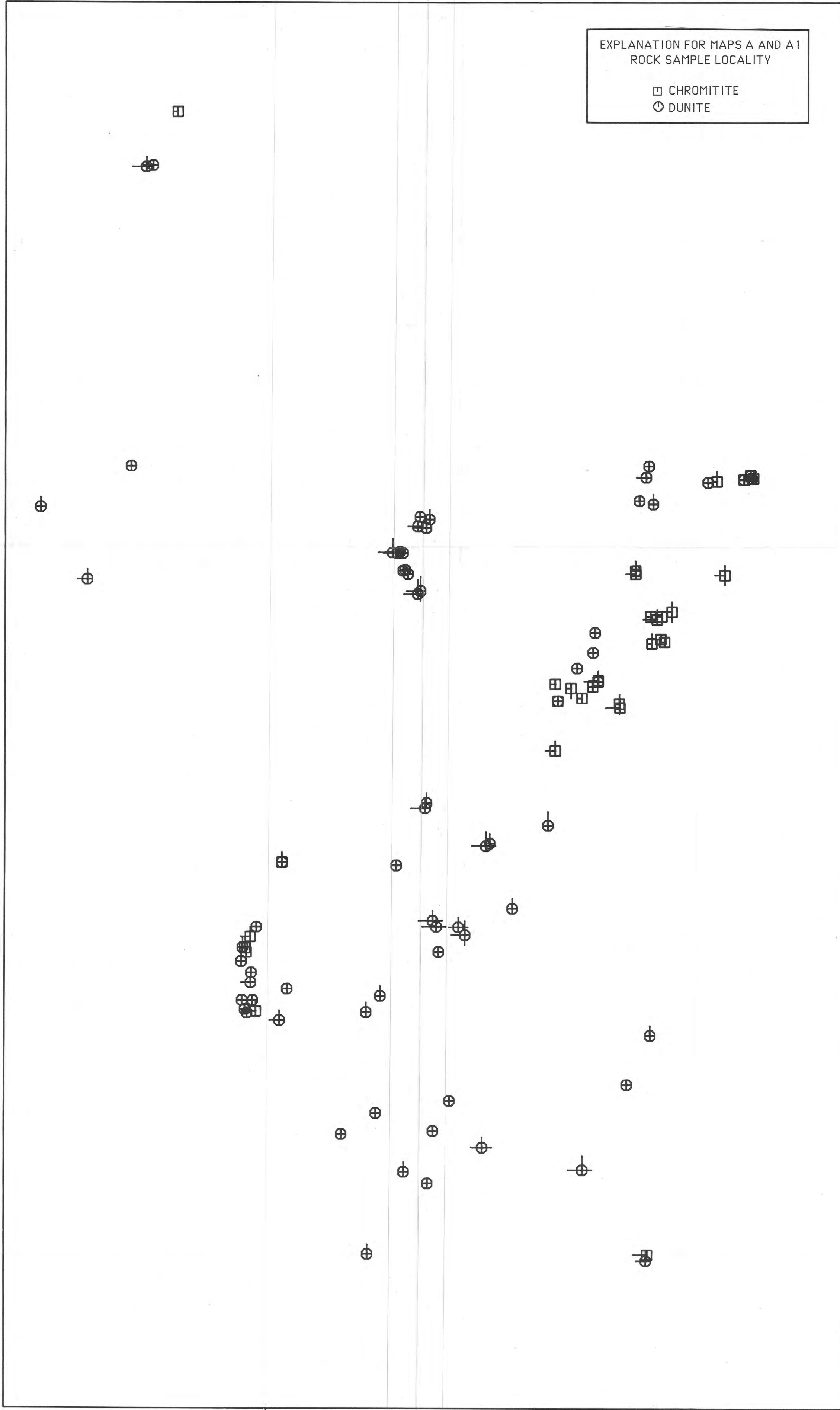
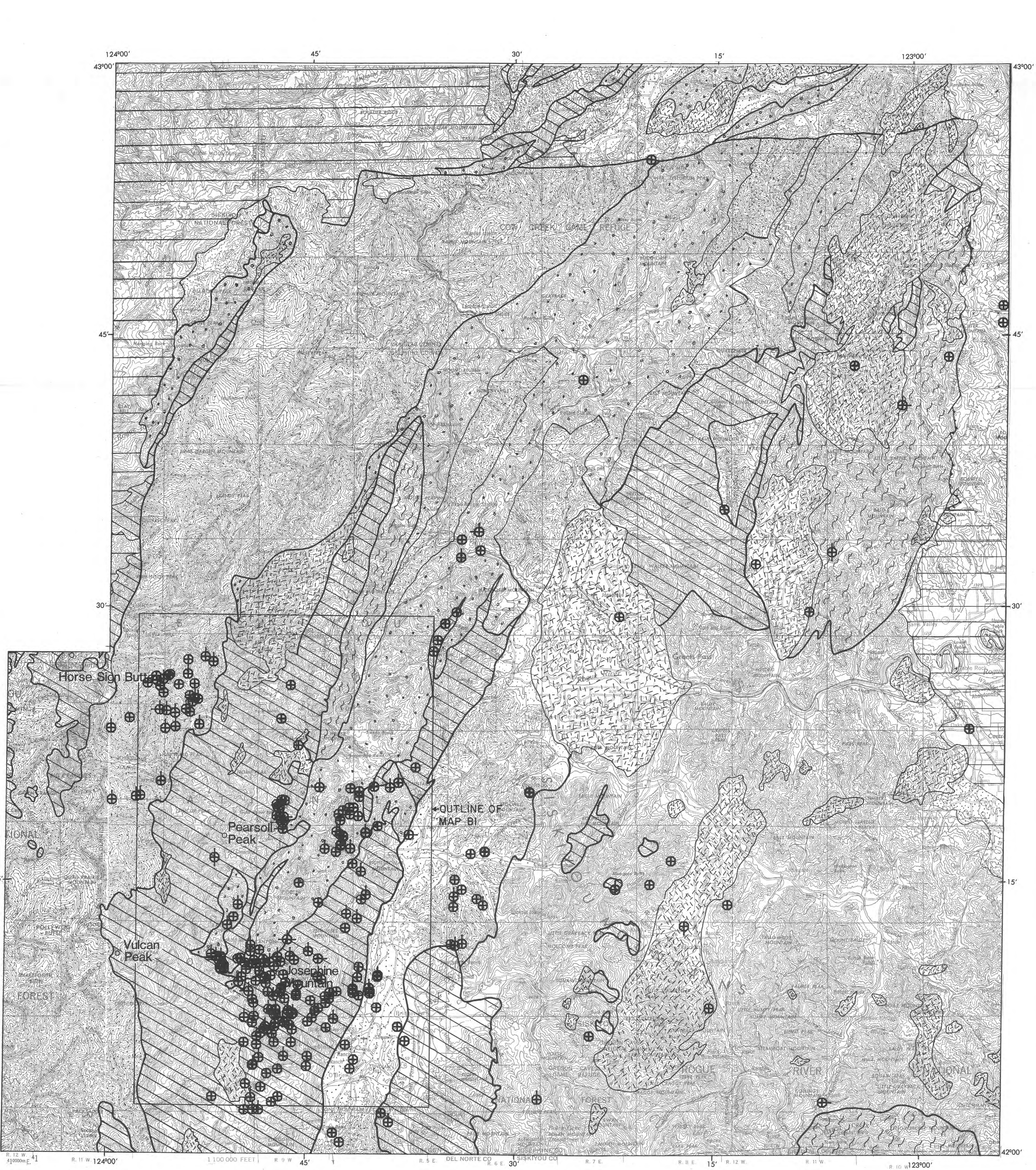


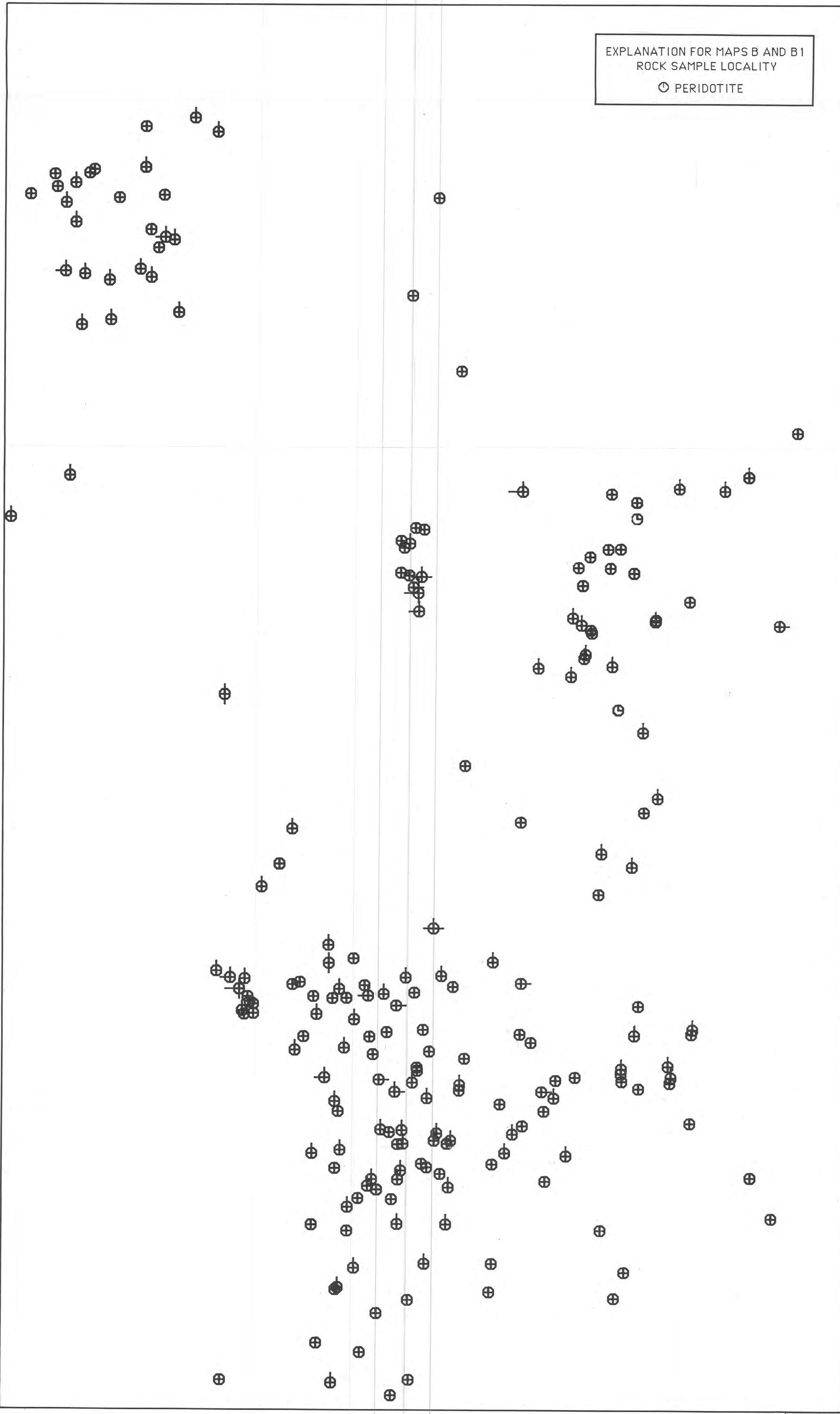
MAP A--AREAL DISTRIBUTION OF PGE IN CHROMITE AND DUNITE



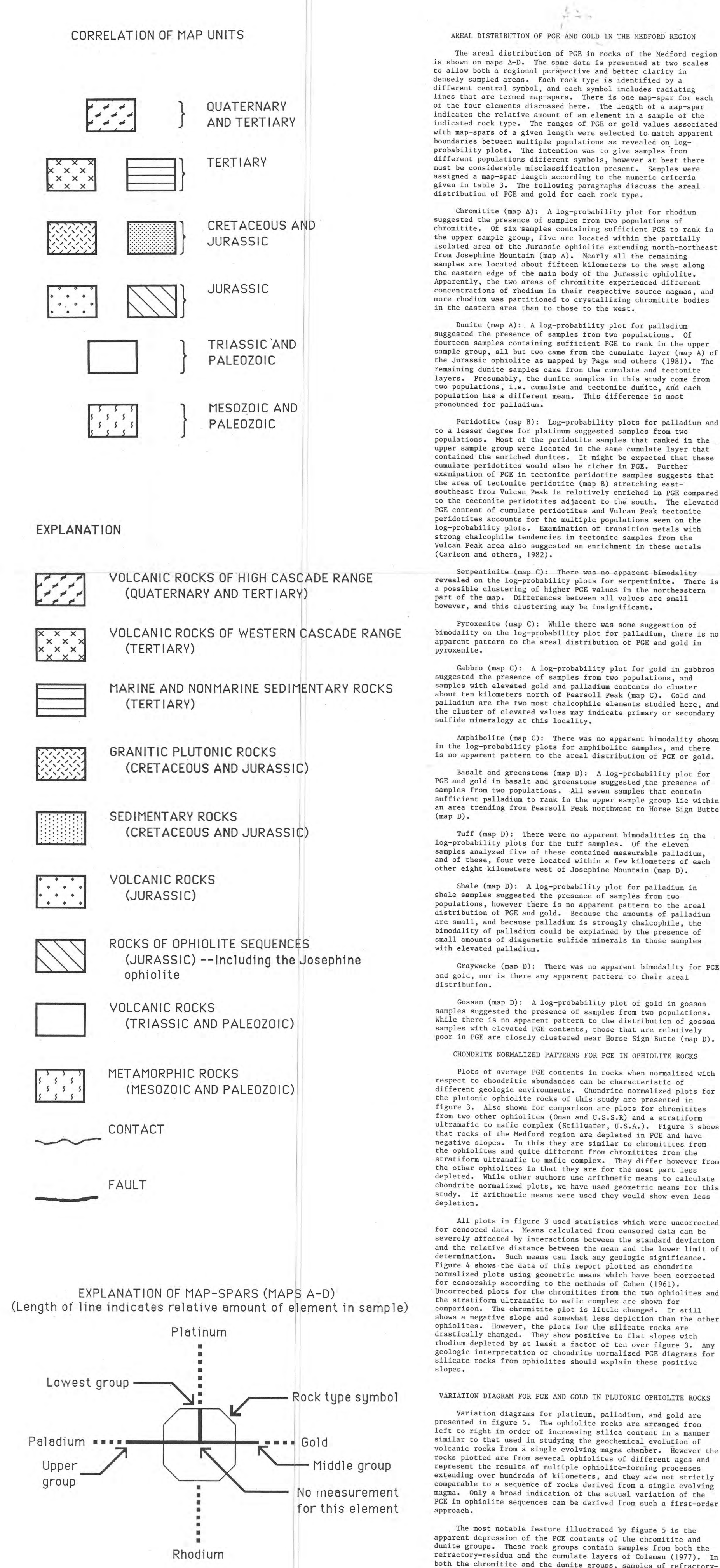
MAP A1--ENLARGEMENT OF DENSELY SAMPLED AREA IN MAP A



MAP B--AREAL DISTRIBUTION OF PGE IN PERIDOTITE



MAP B1--ENLARGEMENT OF DENSELY SAMPLED AREA IN MAP B



MAP B2--ENLARGEMENT OF DENSELY SAMPLED AREA IN MAP B


MAPS SHOWING THE DISTRIBUTION OF THE PLATINUM-GROUP ELEMENTS AND GOLD IN ROCKS FROM THE WESTERN
HALF OF THE MEDFORD AND PART OF THE ADJACENT COOS BAY 1° BY 2° QUADRANGLES, SOUTHWESTERN OREGON

By

C.A. Carlson, N.J. Page, and R.R. Carlson

1986

MF-1832



64293
M(200)
MF-1832
SHEET 1
U.S. Geological Survey, Reston, Va. 20192
For sale by U.S. Geological Survey, Map Distribution,
Box 25284, Federal Center, Denver, CO 80225

3 1818 00021285 4