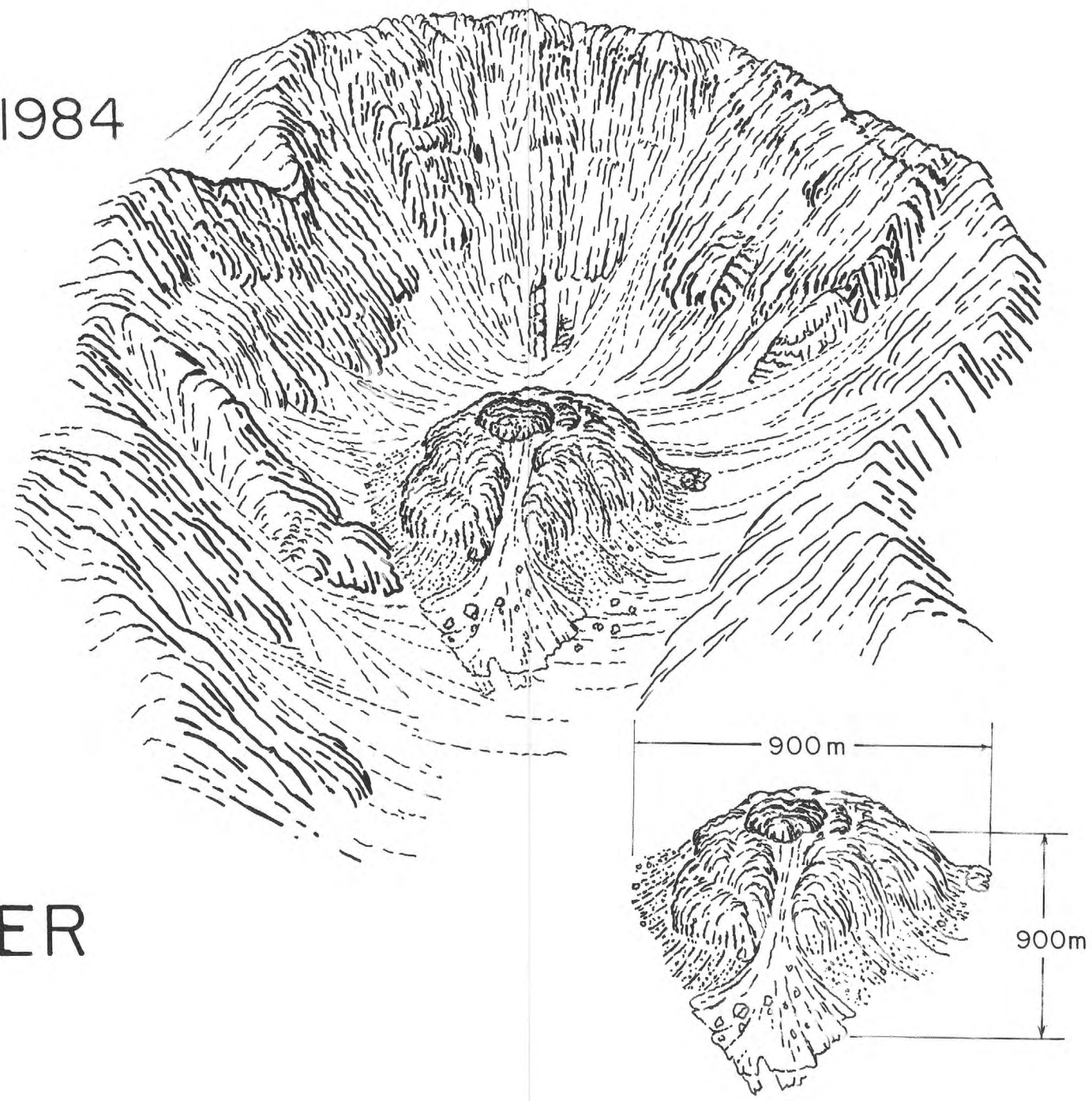
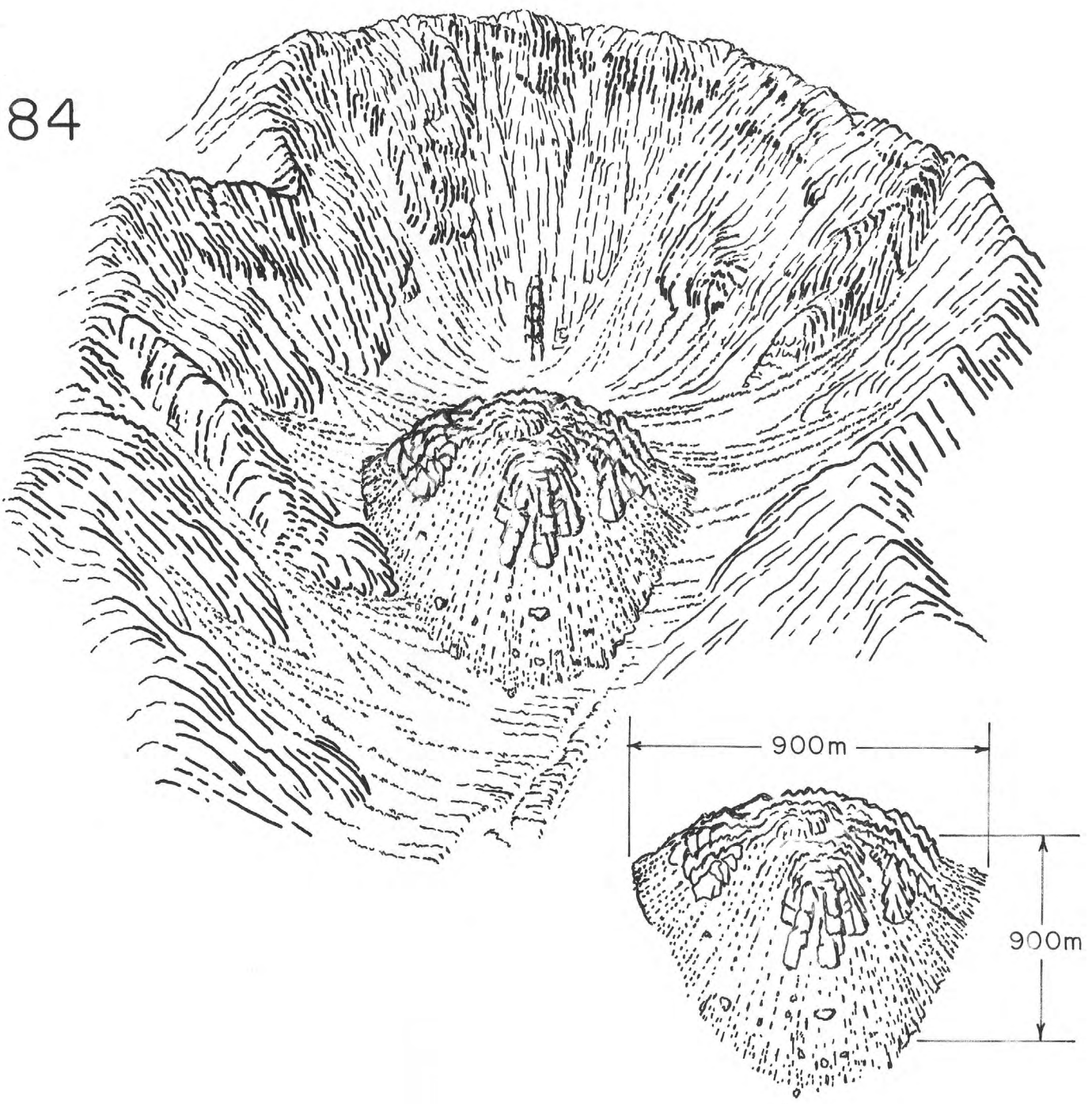


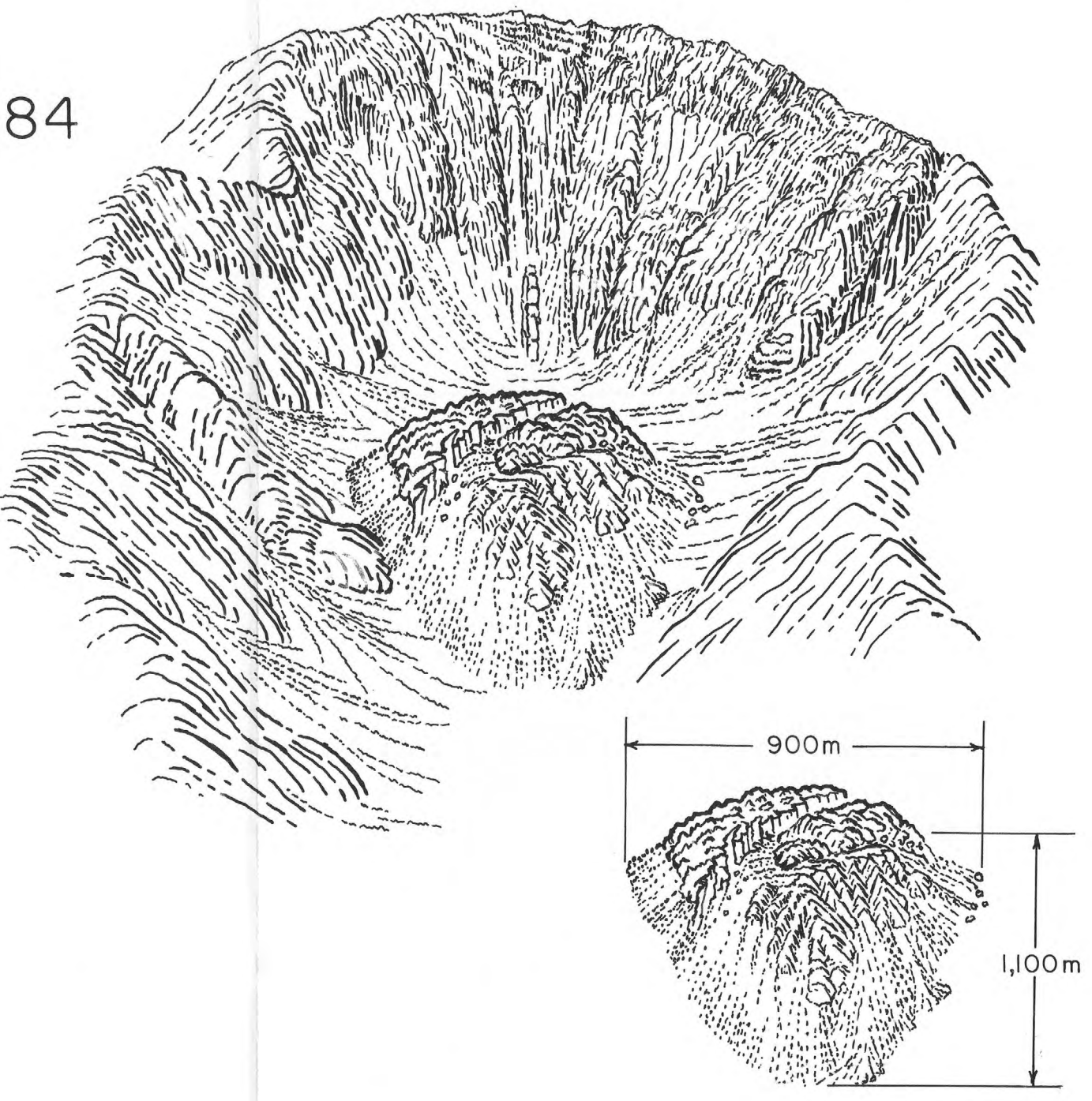
March 30, 1984



July 15, 1984

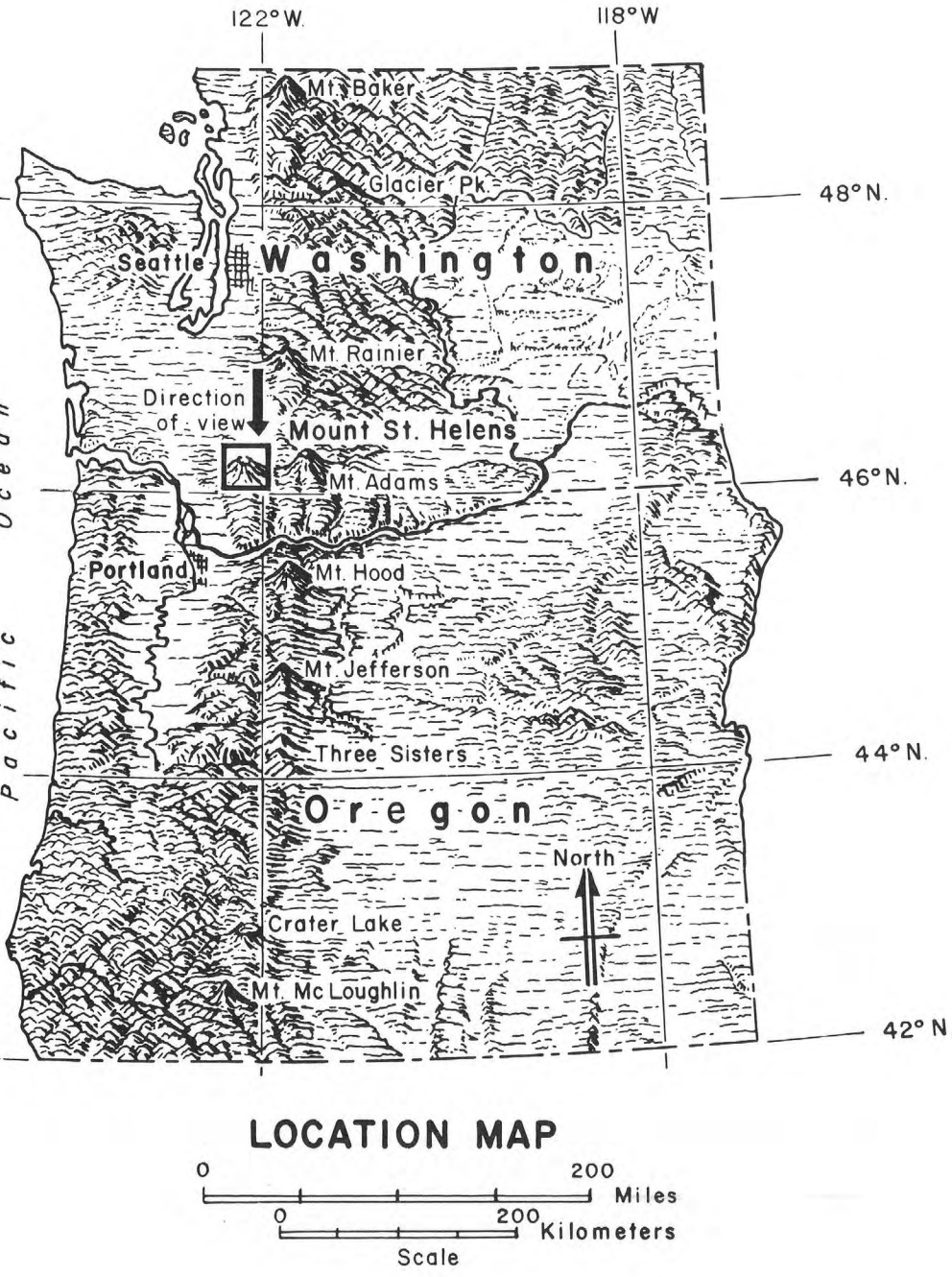


Sept. 13, 1984

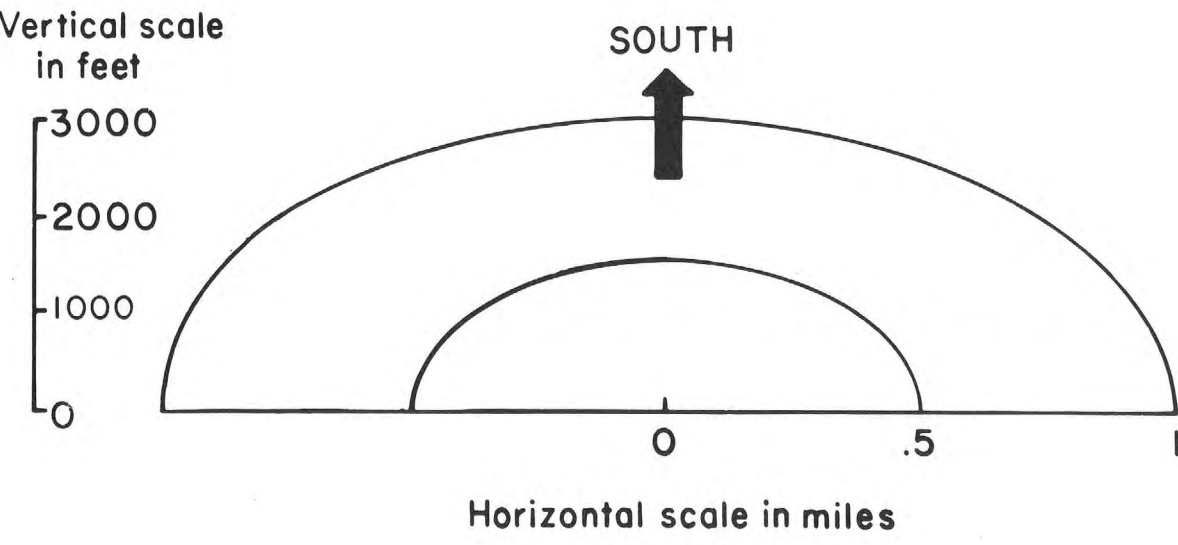
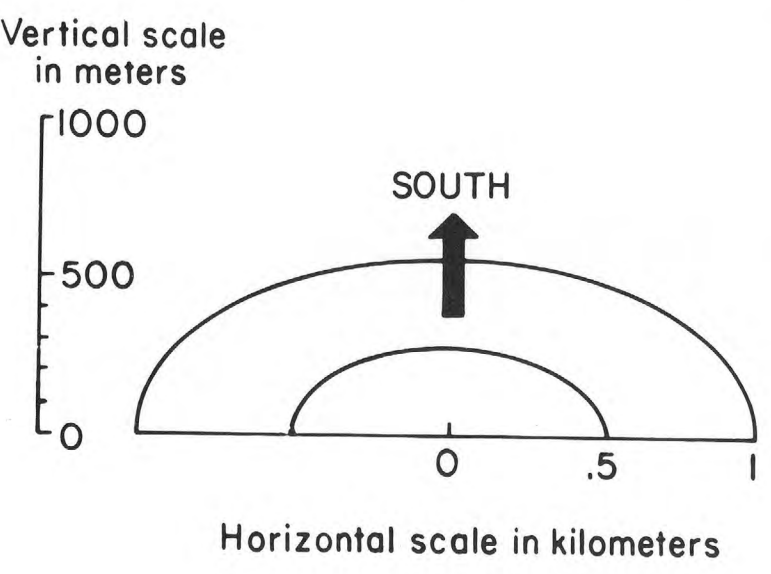


SUMMIT CRATER

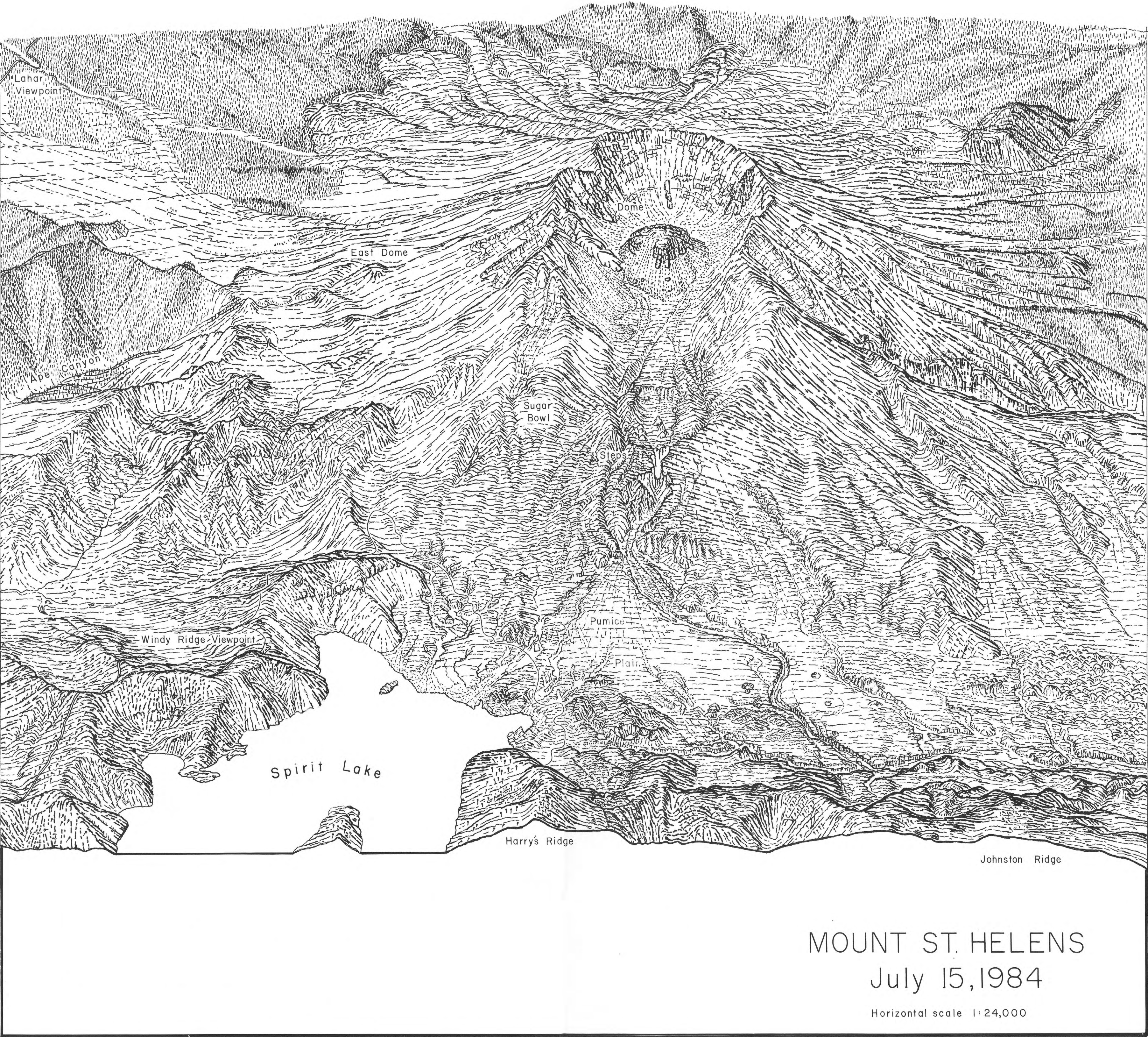
Horizontal scale 1:15,000



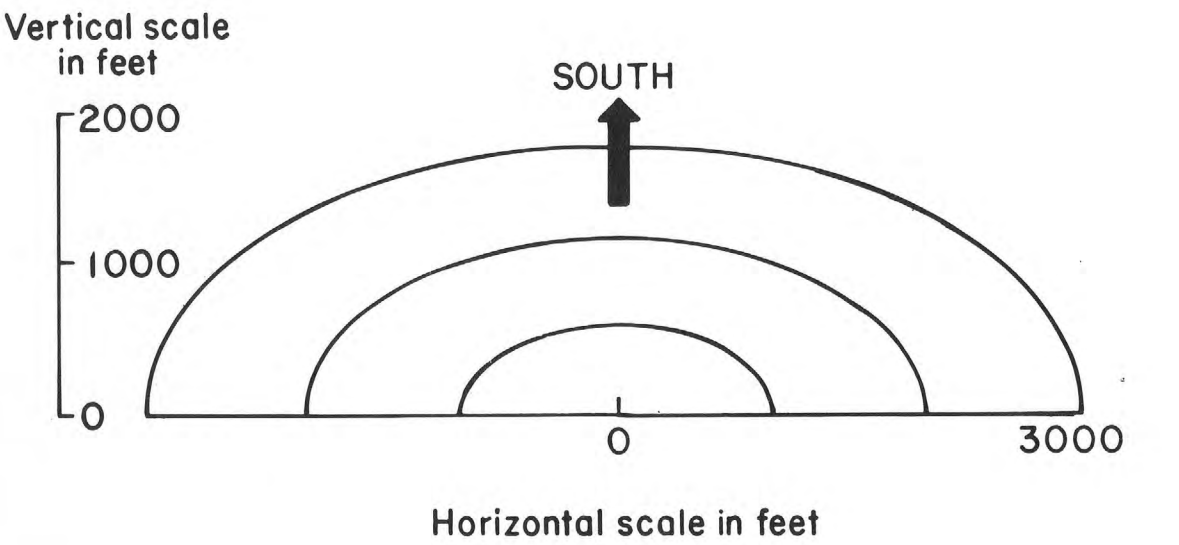
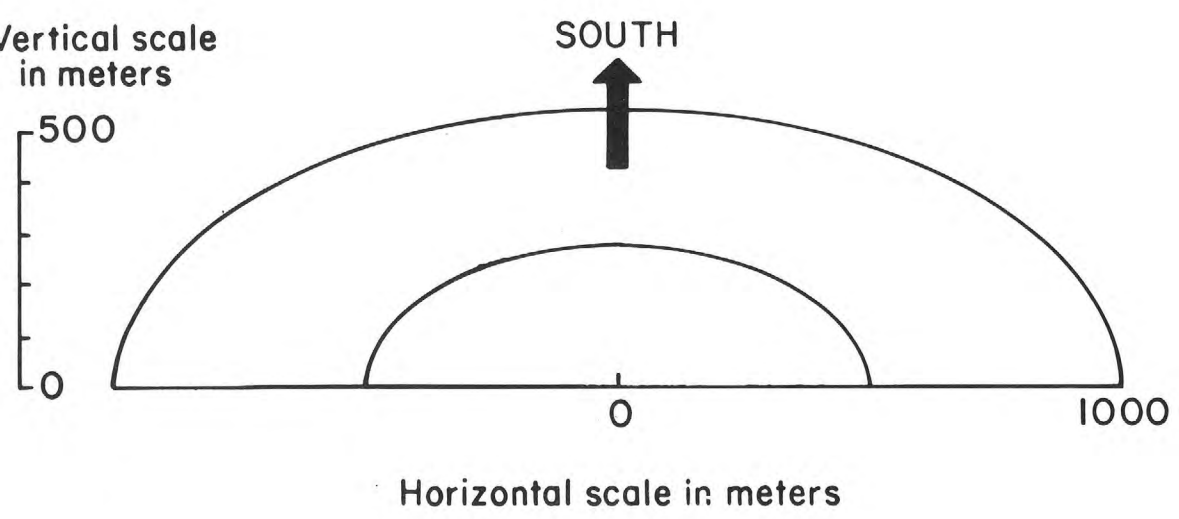
Main diagram scales



No vertical exaggeration



Crater scales



NO VERTICAL EXAGGERATION

Physiographic diagrams of Mount St. Helens, Washington
showing changes in its summit crater, 1984

By
Tau Rho Alpha and Bobbie Myers
1986