




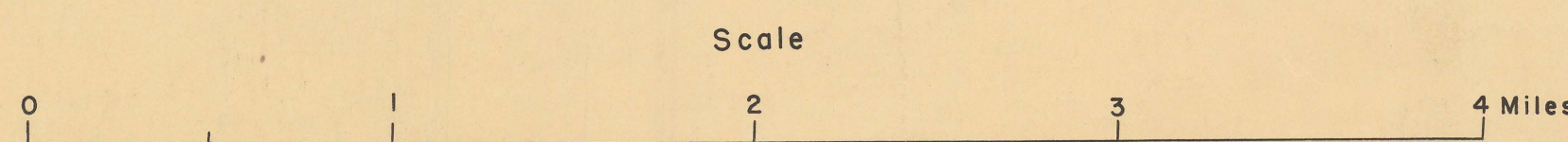
GEOLOGIC MAP OF THE GARFIELD QUADRANGLE, GUNNISON AND CHAFFEE COUNTIES, COLORADO

Geology by McClelland G. Dings, Charles S. Robinson, and Maurice R. Brock. About one square mile of Cumberland Pass taken from map (1943) by Ogden Tweto. 1947-1951




APPROXIMATE MEAN DECLINATION, 1940

This map is preliminary and has not been edited or reviewed for conformity with U. S. Geological Survey standards and nomenclature.



1:31,680

Colorado (Garfield quad). Geol. 1:31,680. 1951.



M(200)  
R290  
no. 52-33  
C-1

