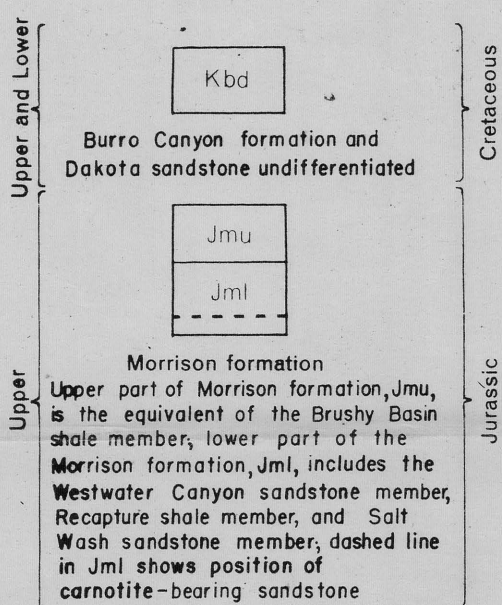


EXPLANATION



BASE MAP COMPILED BY SOIL CONSERVATION  
SERVICE, U.S. DEPT. OF AGRICULTURE

APRIL 1952


4	3	2	1
5	6	7	8
12	11	10	9
13	14	15	16

VERDURE  
QUADRANGLE

PHOTOGEOLOGIC MAP  
VERDURE - 9  
COLORADO-UTAH

PHOTOGEOLOGY BY R. J. HACKMAN

SCALE 1:24,000

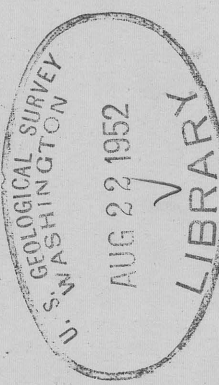


Stratigraphic column modified from U. S. Geol. Survey Prof. Paper 138; U. S. Geol. Survey Strategic Minerals Inv., Geologic map of vanadium region of southwestern Colorado and southeastern Utah, by R. P. Fischer, 1944; and U. S. Geol. Survey unpublished report.

This map is preliminary and has not  
been edited or reviewed for conformity  
with U. S. Geological Survey standards  
and nomenclature.

Utah (Verdure 9 quad) Geol. 1:24,000. 1952.

cop. 1



M(200)  
R290  
no. 52-65  
quad. 9  
Sheet  
1 of 8  
2-1