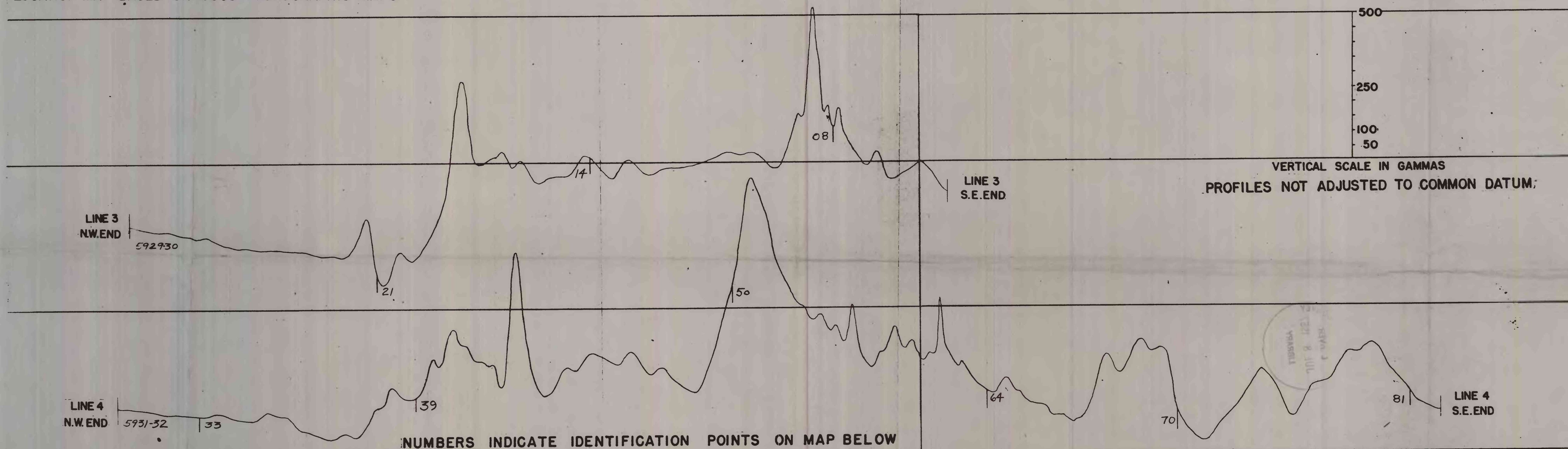
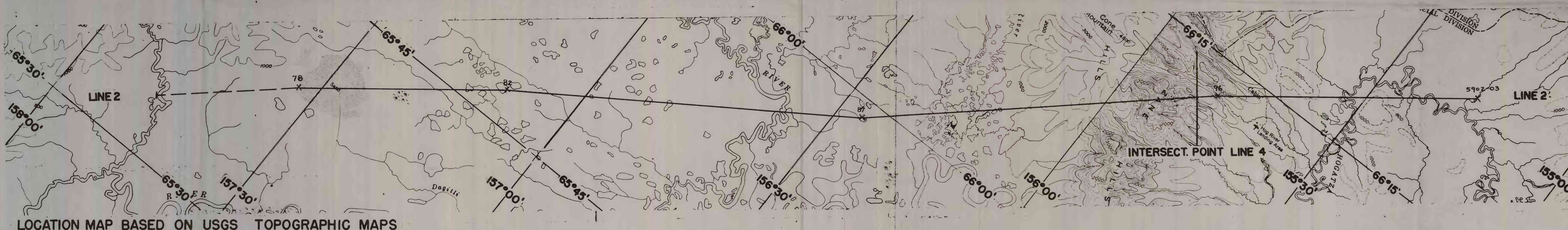
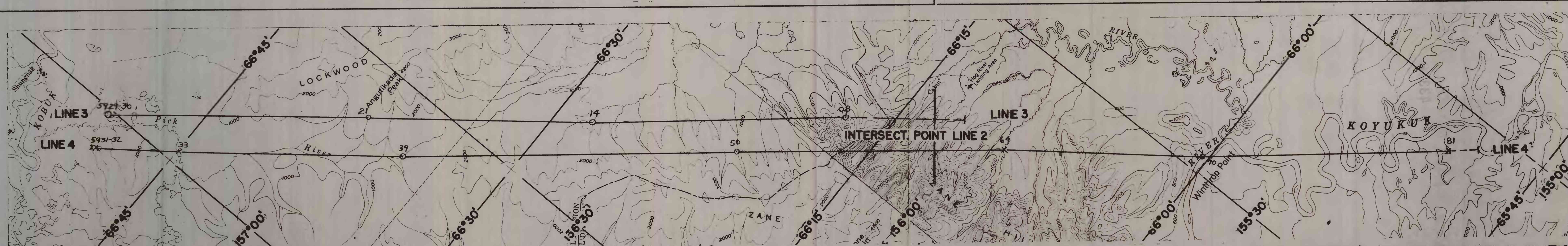


NUMBERS INDICATE IDENTIFICATION POINTS ON MAP BELOW



NUMBERS INDICATE IDENTIFICATION POINTS ON MAP BELOW




SURVEY FLOWN AT BAROMETRIC ELEVATION OF 3500', 1955

TOTAL INTENSITY AEROMAGNETIC PROFILES OF HOGATZA UPLIFT, ALASKA

BY W.J. DEMPSEY, J.L. MEUSCHKE, AND G.E. ANDREASEN

SCALE 1:250 000



This map is preliminary
and has not been edited
or reviewed for conformity
to Geological Survey
standards and nomenclature.
U. S. GEOLOGICAL SURVEY
Released to openfiles
JUN 10 1957
JUN 10 1957

