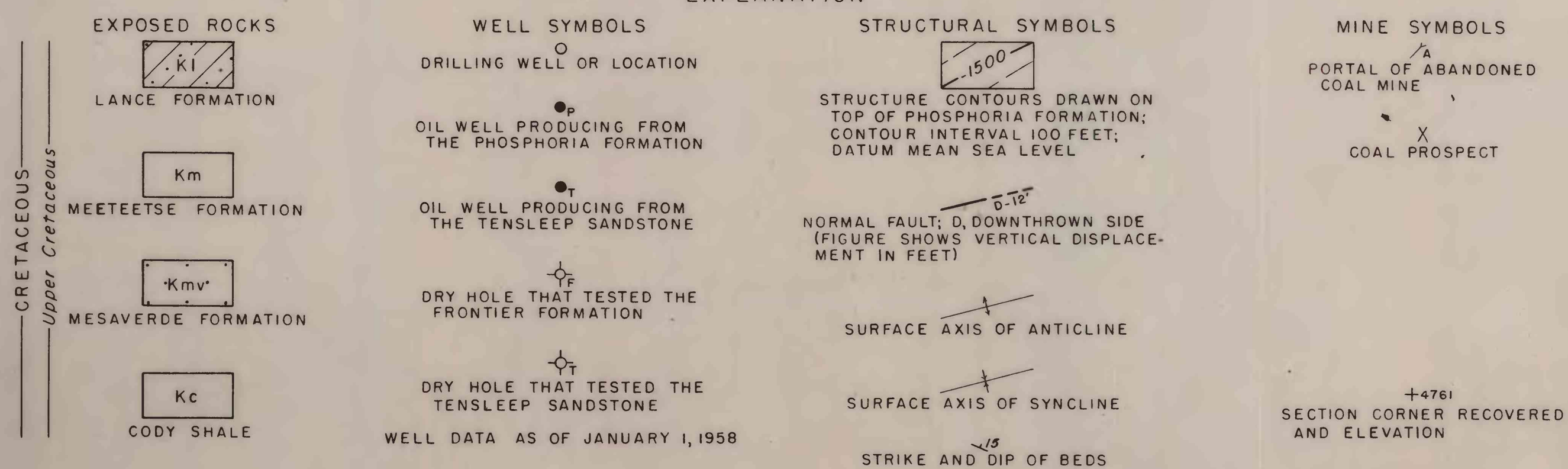
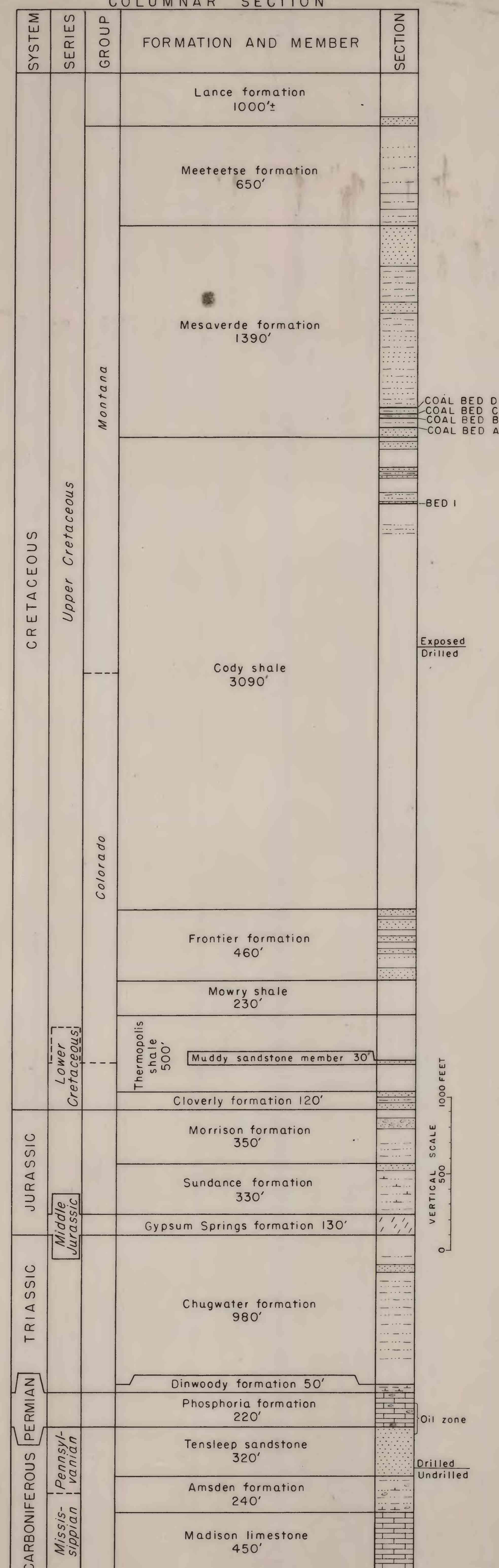
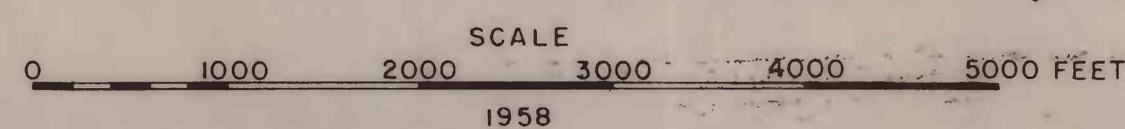


## EXPLANATION



## COLUMNAR SECTION

GEOLOGIC AND STRUCTURE CONTOUR MAP OF LITTLE SAND DRAW  
OIL FIELD, HOT SPRINGS COUNTY, WYOMING

U. S. Geological Survey  
OPEN FILE REPORT  
This map or illustration is preliminary  
and has not been edited or reviewed for  
conformity with Geological Survey  
standards or nomenclature.