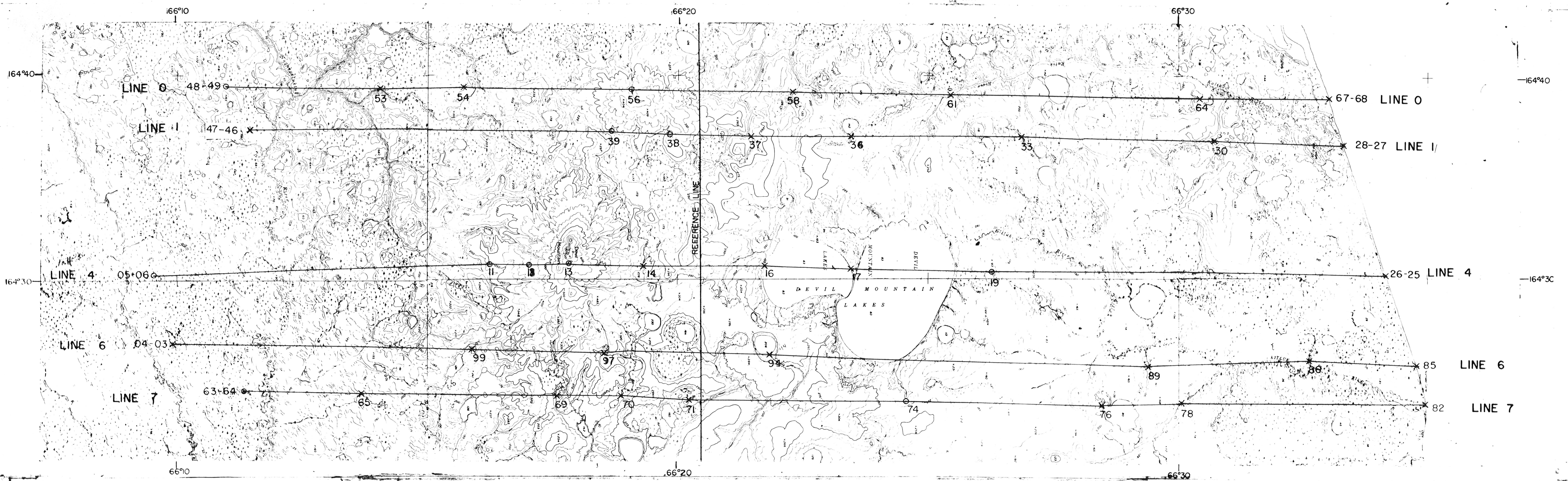


NUMBERS INDICATE IDENTIFICATION POINTS

VERTICAL SCALE IN GAMMAS

PROFILES NOT ADJUSTED TO COMMON DATUM



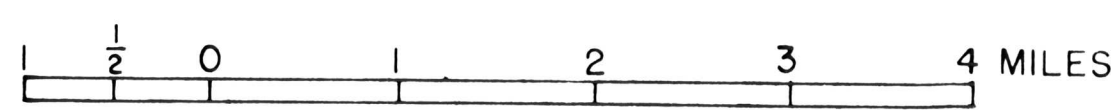
SURVEY BY S. E. ANDREASEN, AT AN ELEVATION
OF 500 FEET ABOVE GROUND, 1958

TOTAL INTENSITY AEROMAGNETIC PROFILES OF CAPE ESPENBERG, ALASKA

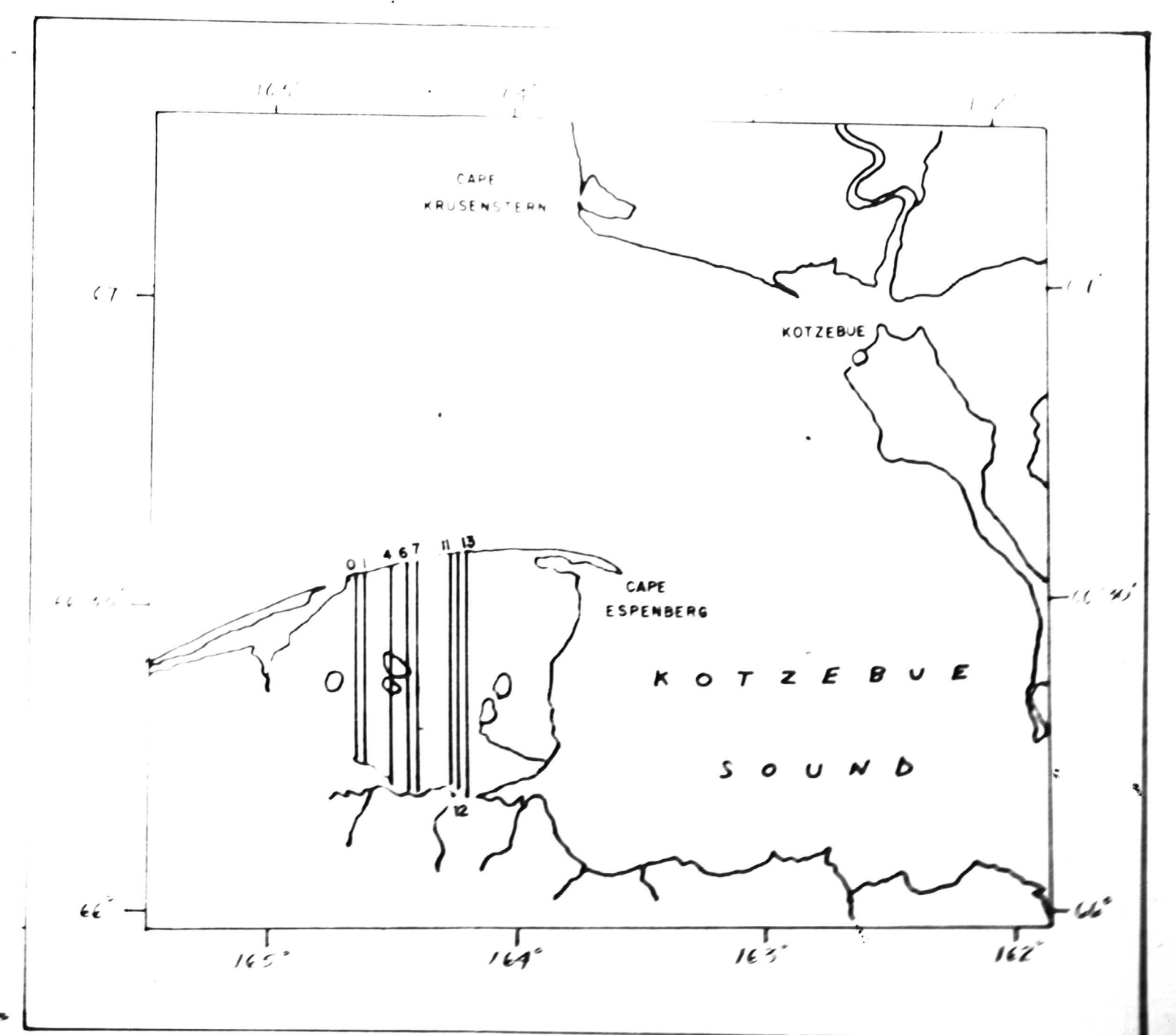
FLIGHTS 0, 1, 4, 6, AND 7

SHEET 1 OF 2

SCALE 1:63,360



1959



This map is preliminary
and has not been edited
or revised for accuracy
in accordance with
standards and nomenclature.

U. S. GEOLOGICAL SURVEY

Revised to open files