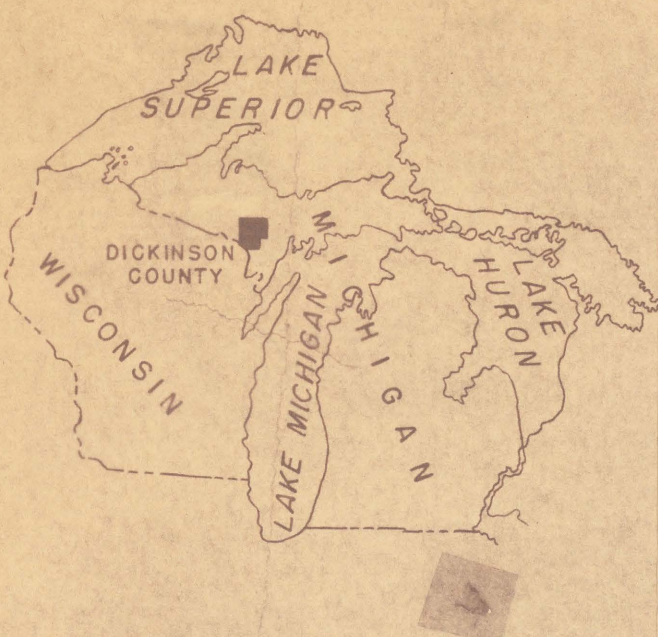
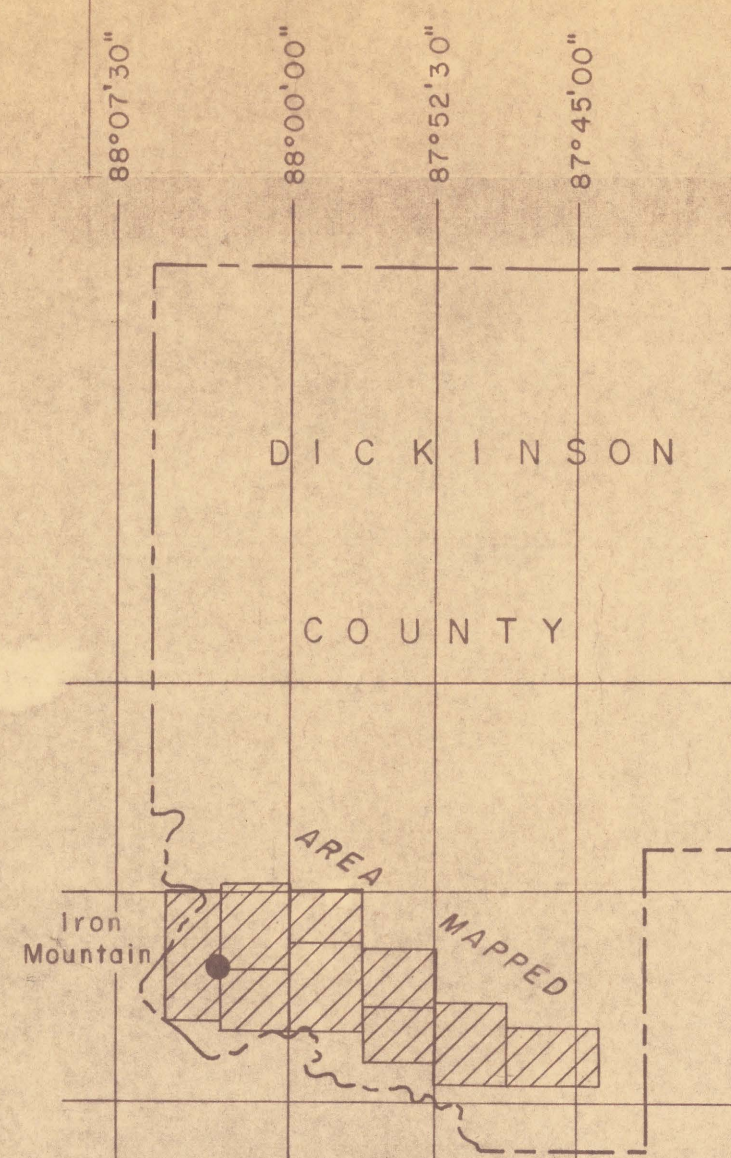


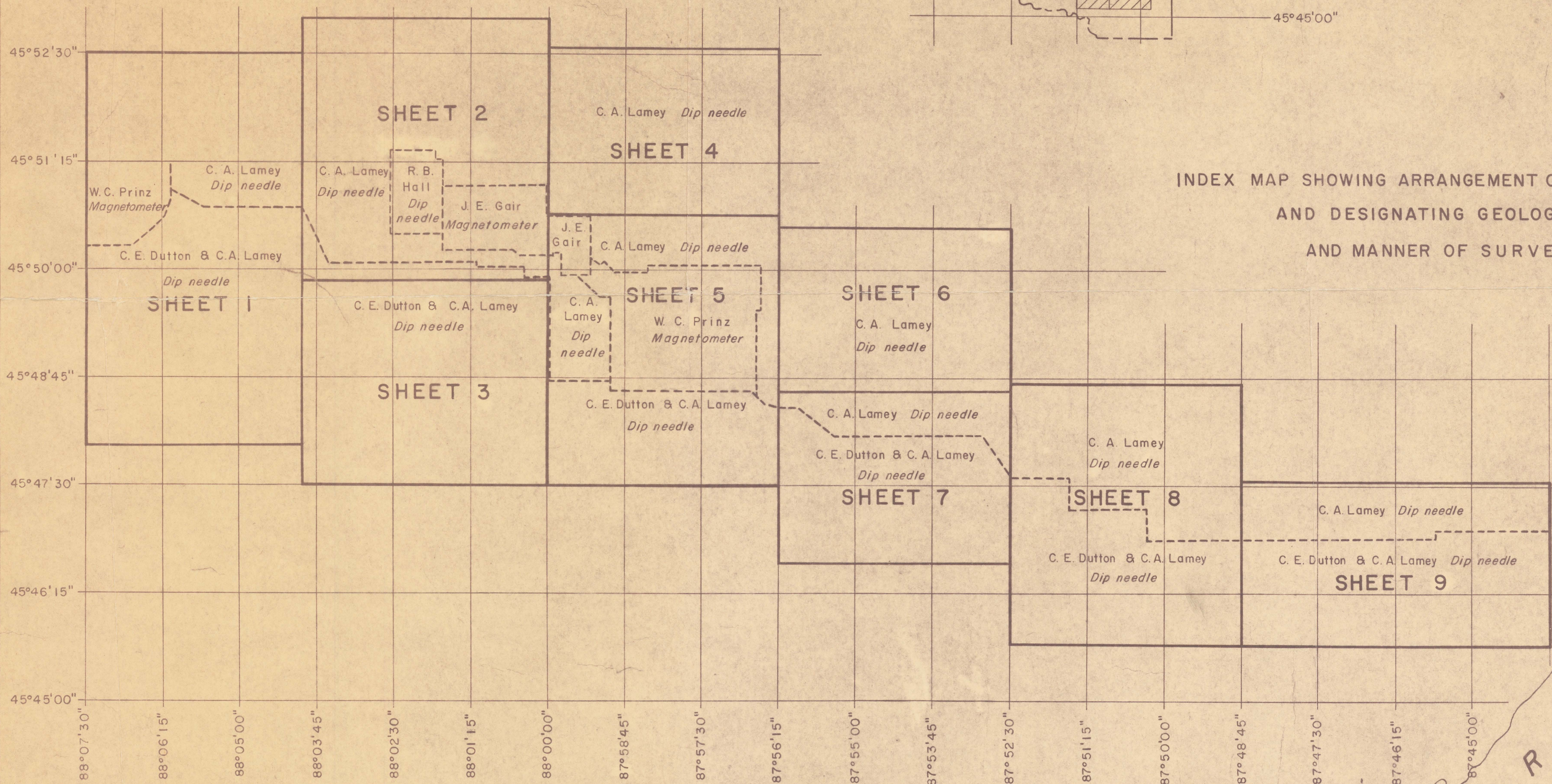
MAP OF MICHIGAN  
SHOWING LOCATION OF  
DICKINSON COUNTY



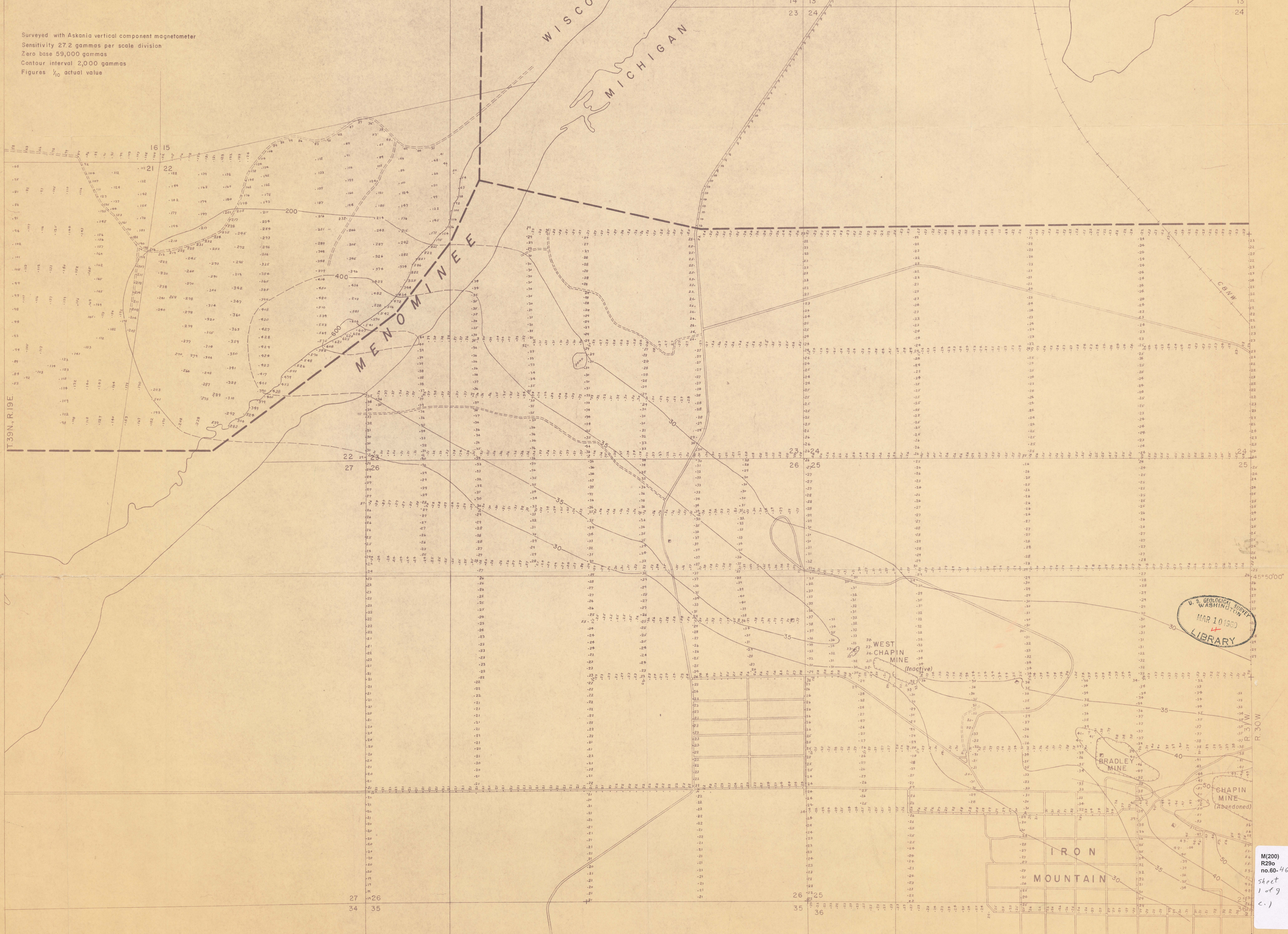
DICKINSON  
COUNTY  
MAP OF DICKINSON COUNTY  
SHOWING LOCATION OF  
AREA MAPPED



INDEX MAP SHOWING ARRANGEMENT OF MAP SHEETS  
AND DESIGNATING GEOLOGISTS  
AND MANNER OF SURVEY



Surveyed with Askania vertical component magnetometer  
Sensitivity 27.2 gammas per scale division  
Zero base 59,000 gammas  
Contour interval 2,000 gammas  
Figures  $\gamma_0$  actual value



MAP SHOWING MAGNETIC DATA OF SOUTHERN DICKINSON COUNTY, MICHIGAN

500 0 500 1000 1500 2000 2500 3000 Feet

1959

Magnetic survey C. E. Dutton, C. A. Lamey and W. C. Prinz  
U. S. Geological Survey  
OPEN FILE REPORT  
This report is preliminary and has  
not been edited or reviewed for  
conformity with Geological Survey  
standards or nomenclature.

Michigan (Dickinson Co., South)  
Magnetic 1:60,000 1959  
Sheet 1  
cont.



M(200)  
R286  
no 60-46  
Sheet  
1 of 9  
C-1