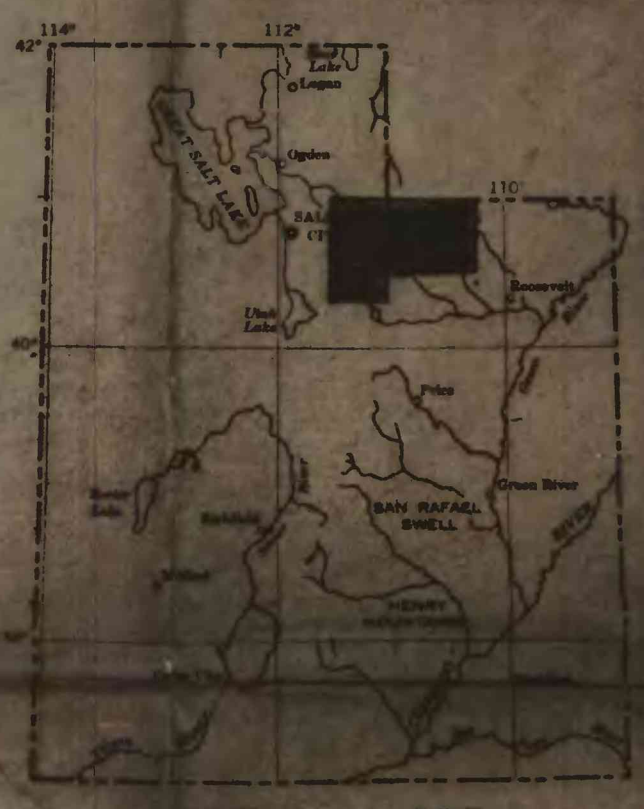



Standard contour interval 100 feet. Contours are drawn at 100-foot intervals except where the interval is 200 feet or more. Contours are labeled with their elevation in feet. Contours are drawn at 100-foot intervals except where the interval is 200 feet or more. Contours are labeled with their elevation in feet. Contours are drawn at 100-foot intervals except where the interval is 200 feet or more. Contours are labeled with their elevation in feet.



Inset map showing the location of the study area within the state of Utah.

APPROXIMATE LIMIT OF SURVEY

Aeromagnetic survey flown at 11,000 feet barometric elevation, 1965

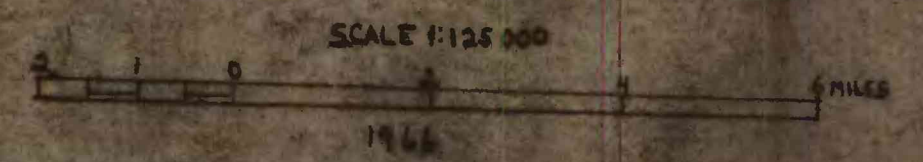


This map is preliminary and has not been edited or reviewed for conformity to Geological Survey standards and nomenclature.

SURVEY

AEROMAGNETIC MAP OF HAYDEN PEAK AND VICINITY, UTAH MOUNTAINS, UTAH

By J. L. Mouschke and J. R. Kirby



APPROXIMATE LIMIT

Base from U.S. Geological Survey topographic maps