

67-68


DO NOT REMOVE THIS REPORT FROM BLDG. 25

Preliminary geologic map of southern  
Nye County, Nevada.

by

Henry R. Cornwall

U. S. Geological Survey.  
[Reports. Open file series]



THIS MAP IS PRELIMINARY AND HAS NOT BEEN EDITED OR REVIEWED FOR CONFORMITY WITH U. S. GEOLOGICAL SURVEY STANDARDS AND NOMENCLATURE.

#### Sources of map data

(Numbers refer to areas on inset map: data adapted to meet requirements of 1:200,000 scale)

1. Ekren, E. B., Anderson, R. E., Rogers, C. L., and Noble, D. C., 1966, Geology of northern Nellis Air Force Base Bombing and Gunnery Range, Nevada: U.S. Geol. Survey Technical Letter NTS-64.
2. Noble, D. C., and Christiansen, R. L.
3. Christiansen, R. L., and Noble, D. C., Geologic map of the Trail Ridge quadrangle, Nye County, Nevada: U.S. Geol. Survey Geol. Quad. Map (in preparation).
4. Ekren, E. B., Anderson, R. E., Orkild, P. P., and Hinrichs, E. N., 1966, Geologic map of the Silent Butte quadrangle, Nye County, Nevada: U.S. Geol. Survey Geol. Quad. Map. GQ-493.
5. Noble, D. C., Krushensky, R. D., McKay, E. J., and Ege, J. R., Geologic map of the Deadhorse Flat quadrangle, Nye County, Nevada: U.S. Geol. Survey Geol. Quad. Map GQ-614 (in press).
6. Sargent, K. A., Luft, S. J., Gibbons, A. B., and Hoover, D. L., 1965, Geologic map of the Quartet Dome quadrangle, Nye County, Nevada: U.S. Geol. Survey open-file map, 1 sheet.

7. Rogers, C. L., and Noble, D. C., Geologic map of the Oak Spring Butte quadrangle, Nye County, Nevada: U.S. Geol. Survey Geol. Quad. Map (in preparation).
8. Noble, D. C., and Colton, R. B., Geologic map of the Groom Mine SW quadrangle, Nye and Lincoln Counties, Nevada: U.S. Geol. Survey Geol. Quad. Map (in preparation).
9. O'Connor, J. T., Anderson, R. E., and Lipman, P. W., 1966, Geologic map of the Thirsty Canyon quadrangle, Nye County, Nevada: U.S. Geol. Survey Geol. Quad. Map GQ-524.
10. Byers, F. M., Jr., and Cummings, David, 1964, Geologic map of the Scrugham Peak quadrangle, Nye County, Nevada: U.S. Geol. Survey open-file map, 1 sheet.
11. Hinrichs, E. N., Krushensky, R. D., Luft, S. J., Brown, R. D., and Simons, F. S., 1964, Geologic map and sections of the Ammonia Tanks quadrangle at the Nevada Test Site, Nye County, Nevada: U.S. Geol. Survey open-file map, 1 sheet.
12. Gibbons, A. B., Hinrichs, E. N., Hansen, W. R., and Lemke, R. W., 1963, Geologic map of the Rainier Mesa quadrangle, Nye County, Nevada: U.S. Geol. Survey Geol. Quad. Map GQ-215.

13. Barnes, Harley, Houser, F. N., and Poole, F. G., 1963, Geologic map of the Oak Spring quadrangle, Nye County, Nevada: U.S. Geol. Survey Geol. Quad. Map GQ-214.
14. Barnes, Harley, Christiansen, R. L., and Byers, F. M., Jr., 1965, Geologic map of the Jangle Ridge quadrangle, Nye and Lincoln Counties, Nevada: U.S. Geol. Survey Geol. Quad. Map GQ-363.
15. Lipman, P. W., Quinlivan, W. D., Carr, W. J., and Anderson, R. E., 1965, Geologic map and sections of the Thirsty Canyon SE quadrangle, Nye County, Nevada: U.S. Geol. Survey open-file map.
16. Carr, W. J., and Quinlivan, W. D., 1966, Geologic map of the Timber Mountain quadrangle, Nye County, Nevada: U.S. Geol. Survey Geol. Quad. Map GQ-503.
17. Byers, F. M., Jr., Rogers, C. L., Carr, W. J., and Luft, S. J., 1966, Geologic map of the Buckboard Mesa quadrangle, Nye County, Nevada: U.S. Geol. Survey Geol. Quad. Map GQ-552.
18. Orkild, P. P., 1963, Geologic map of the Tippihah Spring quadrangle, Nye County, Nevada: U.S. Geol. Survey Geol. Quad. Map GQ-213.
19. Colton, R. B., and McKay, E. J., Geologic map of the Yucca Flat quadrangle, Nye County, Nevada: U.S. Geol. Quad. Map GQ-582 (in press).

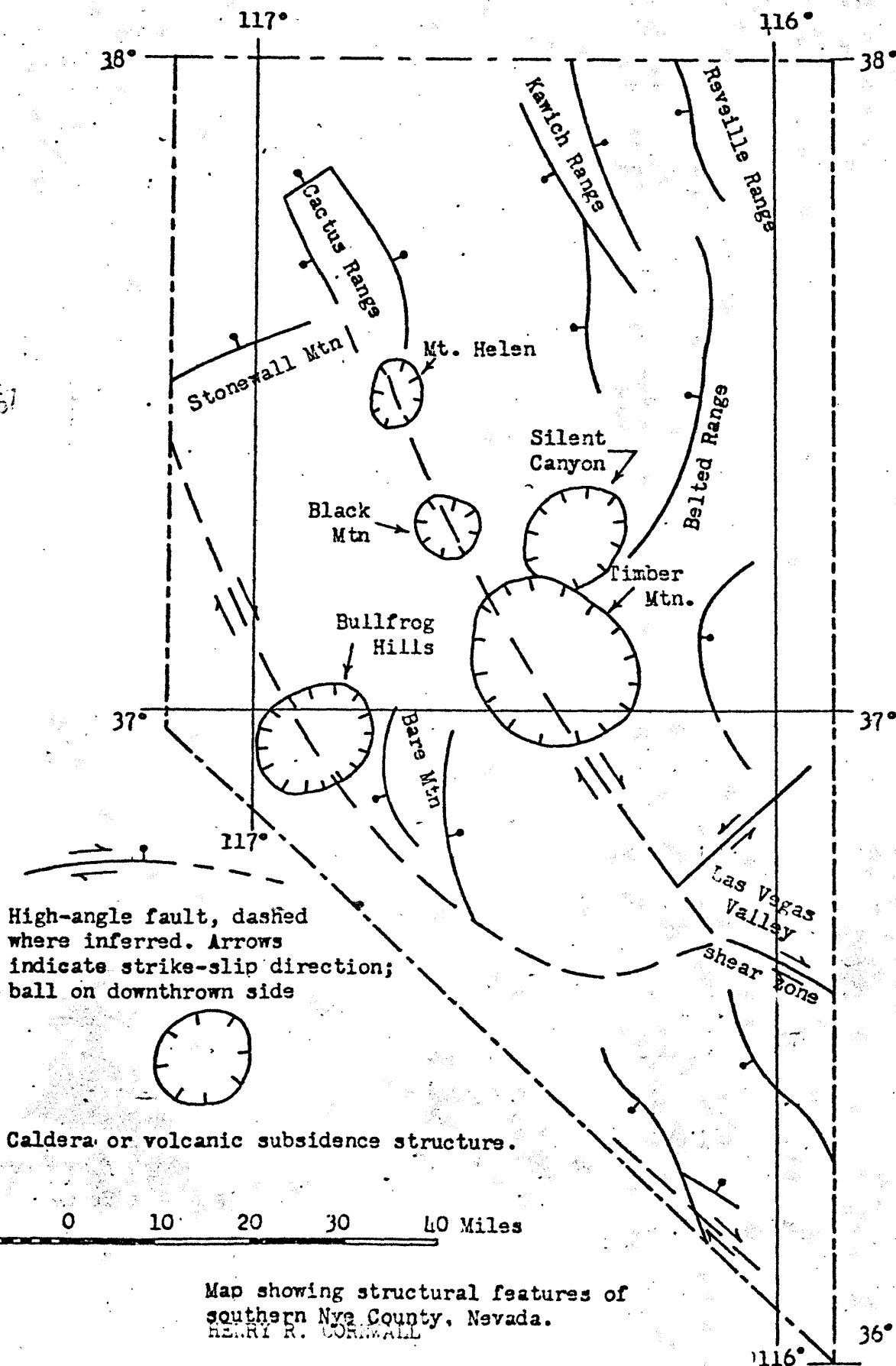
20. Byers, F. M., Jr., and Barnes, Harley, 1964, Geologic map of the Paiute Ridge quadrangle, Nye and Lincoln Counties, Nevada: U.S. Geol. Survey open-file map, 1 sheet.
21. Orkild, P. P., Lipman, P. W., and Quinlivan, W. D., Geologic map of the Bare Mountain NE quadrangle, Nye County, Nevada: U.S. Geol. Survey Geol. Quad. Map (in preparation).
22. Christiansen, R. L., and Lipman, P. W., 1965, Geologic map of the Topopah Spring NW quadrangle, Nye County, Nevada: U.S. Geol. Survey Geol. Quad. Map GQ-444.
23. Orkild, P. P., and O'Connor, J. T., 1965, Geologic map of the Topopah Spring quadrangle, Nye County, Nevada: U.S. Geol. Survey open-file map, 1 sheet.
24. Orkild, P. P., 1964, Geologic map of the Mine Mountain quadrangle, Nye County, Nevada: U.S. Geol. Survey open-file map, 1 sheet.
25. McKeown, F. A., and Williams, W. P., Geologic map of the Yucca Lake quadrangle, Nye County, Nevada: U.S. Geol. Survey Geol. Quad. Map (in preparation).
26. Hinrichs, E. N., and McKay, E. J., 1965, Geologic map of the Plutonium Valley quadrangle, Nye County, Nevada: U.S. Geol. Survey Geol. Quad. Map GQ-384.
27. Lipman, P. W., and McKay, E. J., 1965, Geologic map of the Topopah Spring SW quadrangle, Nye County, Nevada: U.S. Geol. Survey Geol. Quad. Map GQ-439.

28. McKay, E. J., and Williams, W. P., 1964, Geologic map of the Jackass Flats quadrangle, Nye County, Nevada: U.S. Geol. Survey Geol. Quad. Map GQ-368.
29. Ekren, E. B., and Sargent, K. A., 1965, Geologic map of the Skull Mountain quadrangle, Nye County, Nevada: U.S. Geol. Survey Geol. Quad. Map GQ-387.
30. Poole, F. G., Elston, D. P., and Carr, W. J., 1965, Geologic map of the Cane Spring quadrangle, Nye County, Nevada: U.S. Geol. Survey Geol. Quad. Map GQ-455.
31. Poole, F. G., 1965, Geologic map of the Frenchman Flat quadrangle, Nye, Lincoln and Clark Counties, Nevada: U.S. Geol. Survey Geol. Quad. Map GQ-456.
32. McKay, E. J., and Burchfiel, B. C., Geologic map of the Lathrop Wells quadrangle, Nye County, Nevada: U.S. Geol. Survey Geol. Quad. Map (in preparation).
33. McKay, E. J., and Burchfiel, B. C., Geologic map of the Striped Hills quadrangle, Nye County, Nevada: U.S. Geol. Survey Geol. Quad. Map (in preparation).
34. Sargent, K. A., Stewart, J. H., and Burchfiel, B. C., Geologic map of the Specter Range NW quadrangle, Nye County, Nevada: U.S. Geol. Survey Geol. Quad. Map (in preparation).
35. Hinrichs, E. N., Geologic map of the Camp Desert Rock quadrangle, Nye County, Nevada: U.S. Geol. Survey Geol. Quad. Map (in preparation).

36. Rogers, C. L., Hedlund, D. C., Barnes, Harley, and Ekren, E. B., Geologic map of the Mercury quadrangle, Nye and Clark Counties, Nevada: U.S. Geol. Survey Geol. Quad. Map (in preparation).
37. Cornwall, H. R.
38. Cornwall, H. R., and Kleinhampl, F. J., 1964, Geology of Bullfrog quadrangle and ore deposits related to Bullfrog Hills caldera, Nye County, Nevada, and Inyo County, California: U.S. Geol. Survey Prof. Paper 454-J, 25 p.
39. Cornwall, H. R., and Kleinhampl, F. J., 1961, Geology of the Bare Mountain quadrangle, Nevada: U.S. Geol. Survey Geol. Quad. Map GQ-157.
40. Cornwall, H. R., and McKee, E. H.
41. Burchfiel, B. C., 1965, Structural geology of the Specter Range quadrangle, Nevada, and its regional significance: U.S. Geol. Soc. America Bull., v. 76, p. 175-192.
42. Burchfiel, B. C.
43. Denny, C. S., and Drewes, Harald, 1965, Geology of the Ash Meadows quadrangle, Nevada-California: U.S. Geol. Survey Bull. 1181-L, 56 p.
44. Vincelette, R. R., 1964, written communication.



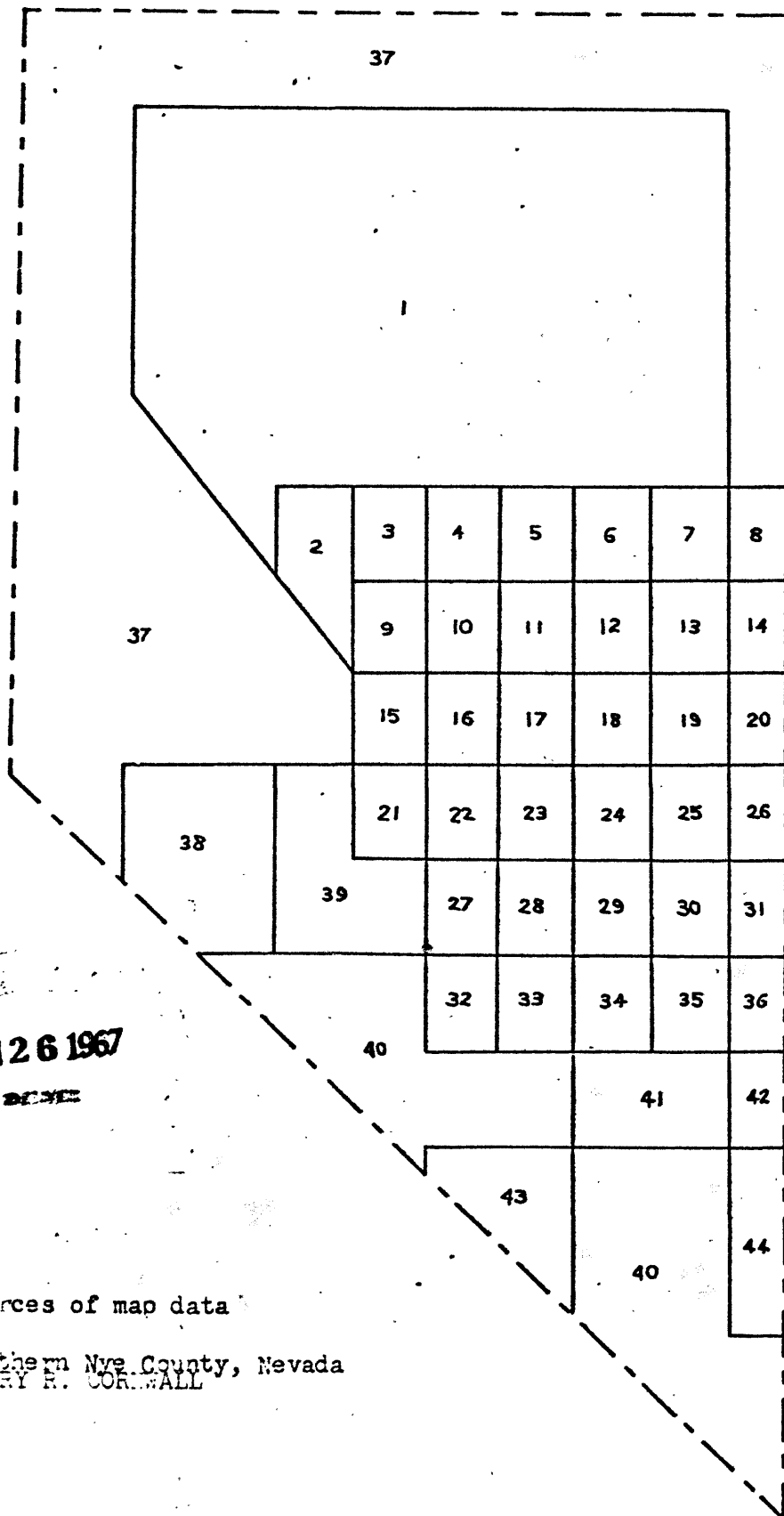
26 1967





# U.S. GEOLOGICAL SURVEY OPEN FILE REPORT

THIS MAP IS PRELIMINARY AND  
HAS NOT BEEN EDITED OR REVIEW-  
ED FOR CONFORMITY WITH U.S.  
GEOLOGICAL SURVEY STANDARDS  
AND NOMENCLATURE



JAN 26 1967

DECE

Sources of map data

Southern Nye County, Nevada  
HENRY H. CORNWALL