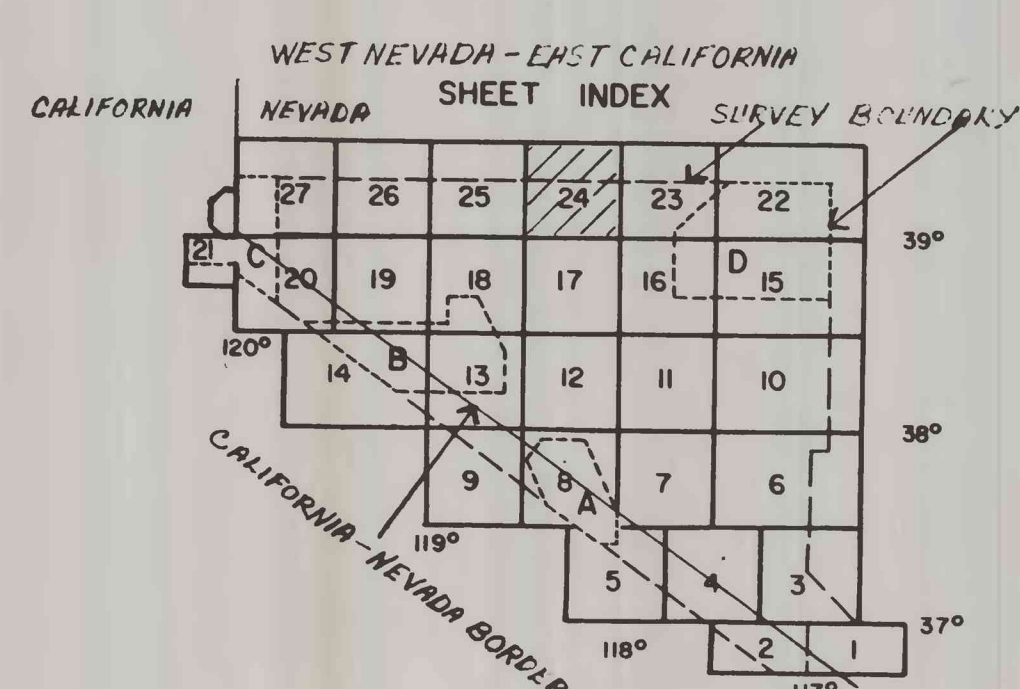





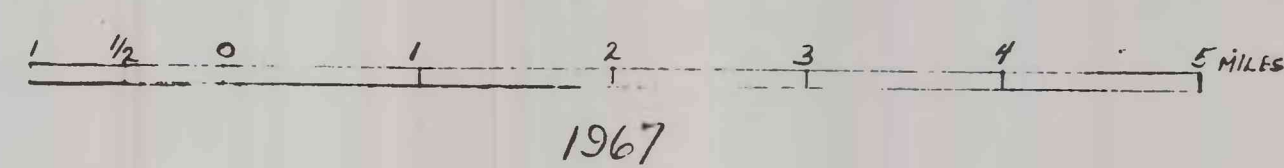
AEROMAGNETIC MAP OF PART OF THE WONDER QUADRANGLE, NEVADA

PLANNED AND COMPILED BY LOCKWOOD,  
KELLER, AND BARTLETT, 1901



SHEETS 1-27 ARE ALL ON OPEN FILE  
AREAS A-D SURVEYED AT HIGHER THAN  
9000 FEET ASL

HORIZONTAL SCALE.....1: 62500  
CONTOUR INTERVAL.....20 GAMMA  
100 GAMMA CONTOUR.....  
20 GAMMA CONTOUR.....  
MAGNETIC LOW.....  
MAGNETIC MAXIMUM/MINIMUM.....x1527  
SURVEY ALTITUDE.....9000 FEET ASL  
FLIGHT LINE.....  
REGIONAL MAGNETIC GRADIENT NOT REMOVED  
TOTAL INTENSITY RELATIVE TO ARBITRARY DATUM



U. S. GEOLOGICAL SURVEY  
Released to open files  
DEC. 28, 1967

This map is preliminary  
and has not been edited  
or reviewed for conformity  
to Geological Survey  
standards.

WESTERN NEVADA  
SHEET NUMBER 24  
LKB 1967