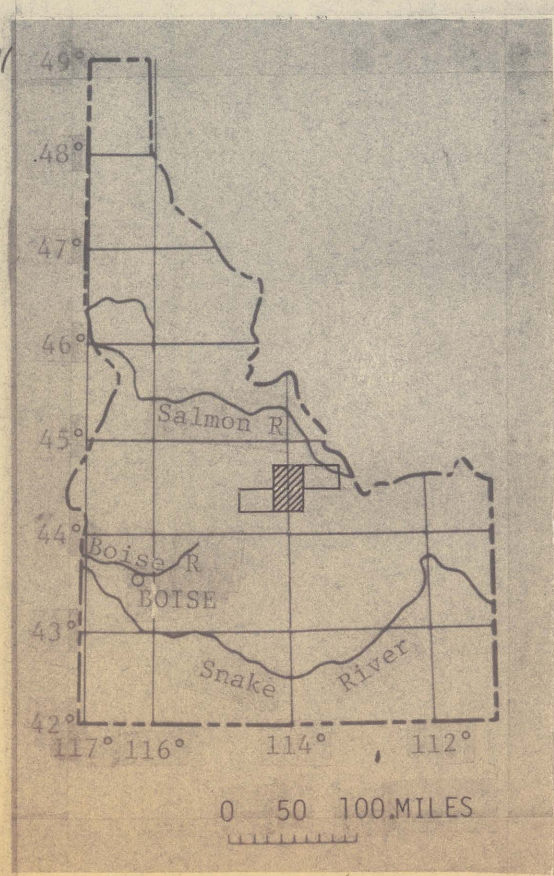


44°15'00"

113°15'00"

44°15'00"

113°45'00"

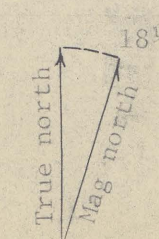


INDEX MAP OF IDAHO SHOWING LOCATION OF THIS AND ADJACENT OPEN-FILE MAPS

This map is preliminary and has not been edited or reviewed for conformity to Geological Survey standards.

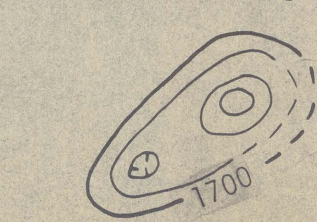
U.S. GEOLOGICAL SURVEY
Released to open files

AEROMAGNETIC MAP OF THE CHALLIS, MAY, LOVE PINE PEAK, AND DOUBLESRING QUADRANGLES, EAST-CENTRAL IDAHO, 1971



Approximate magnetic declination at center of map area, 1971

EXPLANATION




Magnetic contours
Showing total intensity magnetic field of the earth in gammas relative to arbitrary datum. Hachured to indicate closed areas of lower magnetic intensity. Dashed where data are incomplete. Contour interval is 20 gamma.

Location of measured maximum or minimum intensity within closed high or closed low

Flight path

Showing location and spacing of data



M(200)
R290
no. 71-291
C. 1

Idaho (Challis, May, Love Pine Peak, and Doublespring quadrangles). Aeromagnetic. 1:62,500. 1971.
cop. 1.

