

This map was prepared under the direction of R.M. Batson as part of an experimental program utilizing MM'69 pictures for developing optimum methods for making maps with MM'71 pictures

Topographic airbrush rendition by P.L. Bridges

Horizontal control in areocentric coordinates by Davies and Berg (1971, Jour. Geophys. Research, v. 76, no. 2)

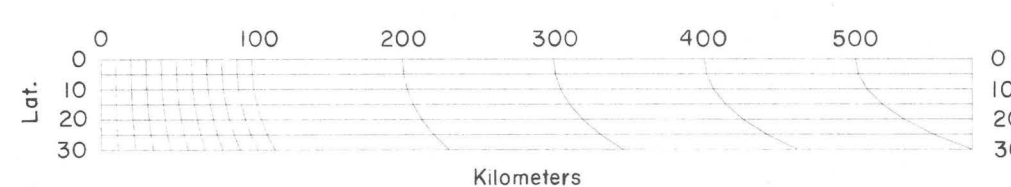
Work performed under JPL contract no. W0-8122 and NASA contract no. W-13, 204



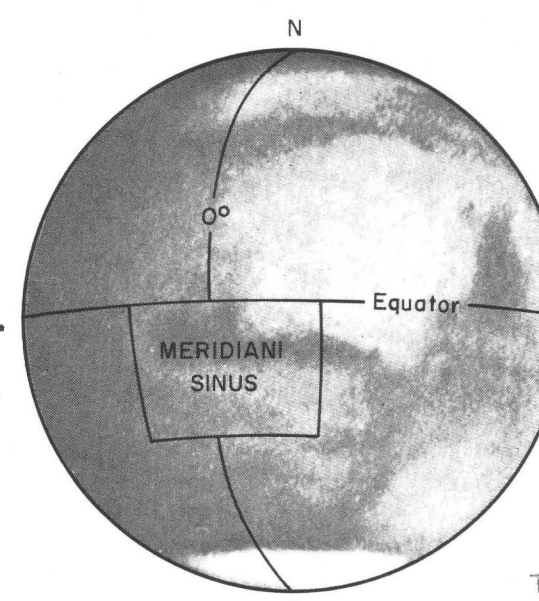
MERIDIANI SINUS QUADRANGLE

MERCATOR PROJECTION

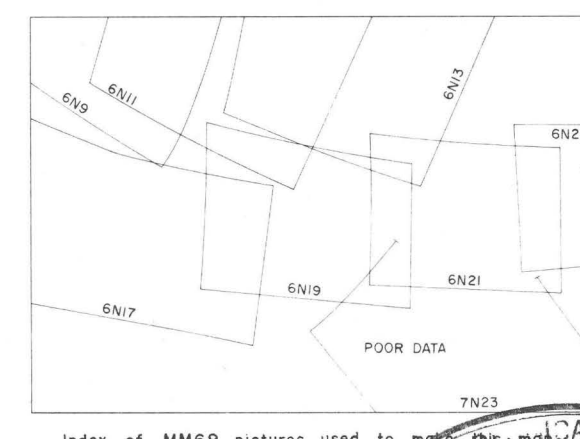
SCALE 1:5,000,000



Mars (Meridiani Sinus quad.). Relief. 1:5,000,000. 1972. sheet 1, cop. 1.



Quadrangle location on Mariner 7 For Encounter frame 67



Index of MM69 pictures used to map

**M(200)
R290**
no. 72-411
sheet 1
c.1

This report is preliminary and has not been edited or reviewed for conformity with U.S. Geological Survey standards and nomenclature.

