


Map of Land Modified by Man



EXPLANATION

SMh

SURFACE MINE, RECLAIMED

Modified primarily for housing, educational, commercial and industrial development.

Q

QUARRIES AND PITS

Active and abandoned rock quarries and gravel pits.

E

OTHER EXCAVATIONS

Primarily borrow pits.

SD

SLAG DUMP

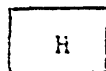
U. S. Geological Survey

OPEN FILE MAP

This map is preliminary and has not been edited for conformity with Geological Survey standards or nomenclature.

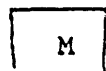
Antalya

LAND DEVELOPMENT MODIFICATIONS



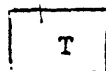
URBAN DEVELOPMENT

Land modified for housing, commercial, educational, and industrial uses. Modifications, primarily after 1969, include: removal of vegetation; removal and redistribution of topsoil; some excavation of bedrock at industrial and commercial developments; and placement of impervious streets and parking lots. Major fills symbolized separately.



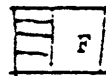
PREDEVELOPMENT MODIFICATION

Primarily removal of vegetation and removal and redistribution of topsoil; ultimate land use not identified during investigation.




LAND MODIFIED FOR TRANSPORTATION

Primarily highway construction. Modifications, primarily after 1969, include extensive deep excavations, shallow fills, and redistribution of topsoil; local removal of structures. Major fills and steep cuts symbolized separately.



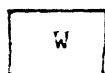
EARTH AND ROCK FILLS

Primarily at industrial, commercial, educational, and housing sites and along transportation routes; old fills in urban areas and narrow yard fills adjacent to houses generally not mapped. Fills too small to be shown by pattern identified by letter "F"




NEARLY VERTICAL CUTS AND CLIFFS

Primarily cuts along highways and adjacent to commercial and industrial sites; includes highwalls in surface mines and some natural cliffs.

OTHER MODIFICATIONS

WATER IMPOUNDMENTS

Primarily farm ponds, reservoirs, and settling basins; dams generally too small to be shown on the map.



GULLIED LAND

Primarily on cleared slopes and unprotected faces of fills. →