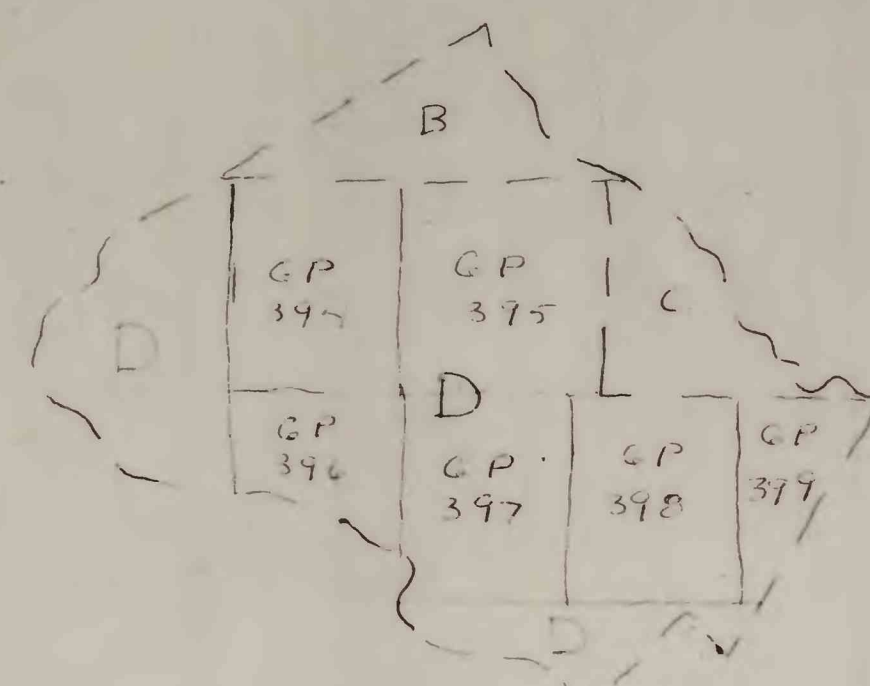
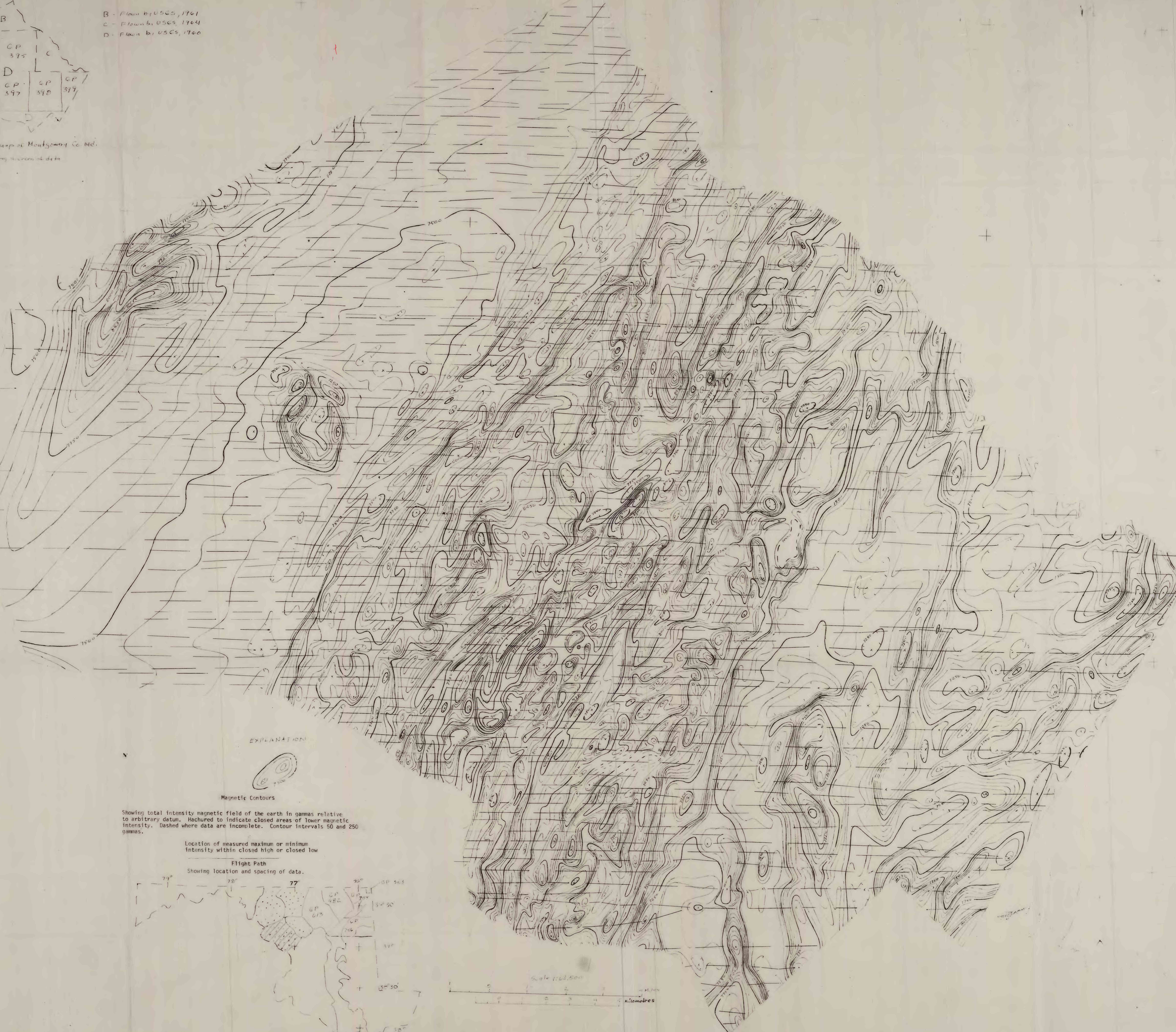


U. S. GEOLOGICAL SURVEY  
LIBRARY  
AUG 27 1974  
DENVER



- B - Flown by USGS, 1941
- C - Flown by USGS, 1941
- D - Flown by USGS, 1960

Index map of Montgomery Co. Md.  
showing sources of data



EXPLANATION


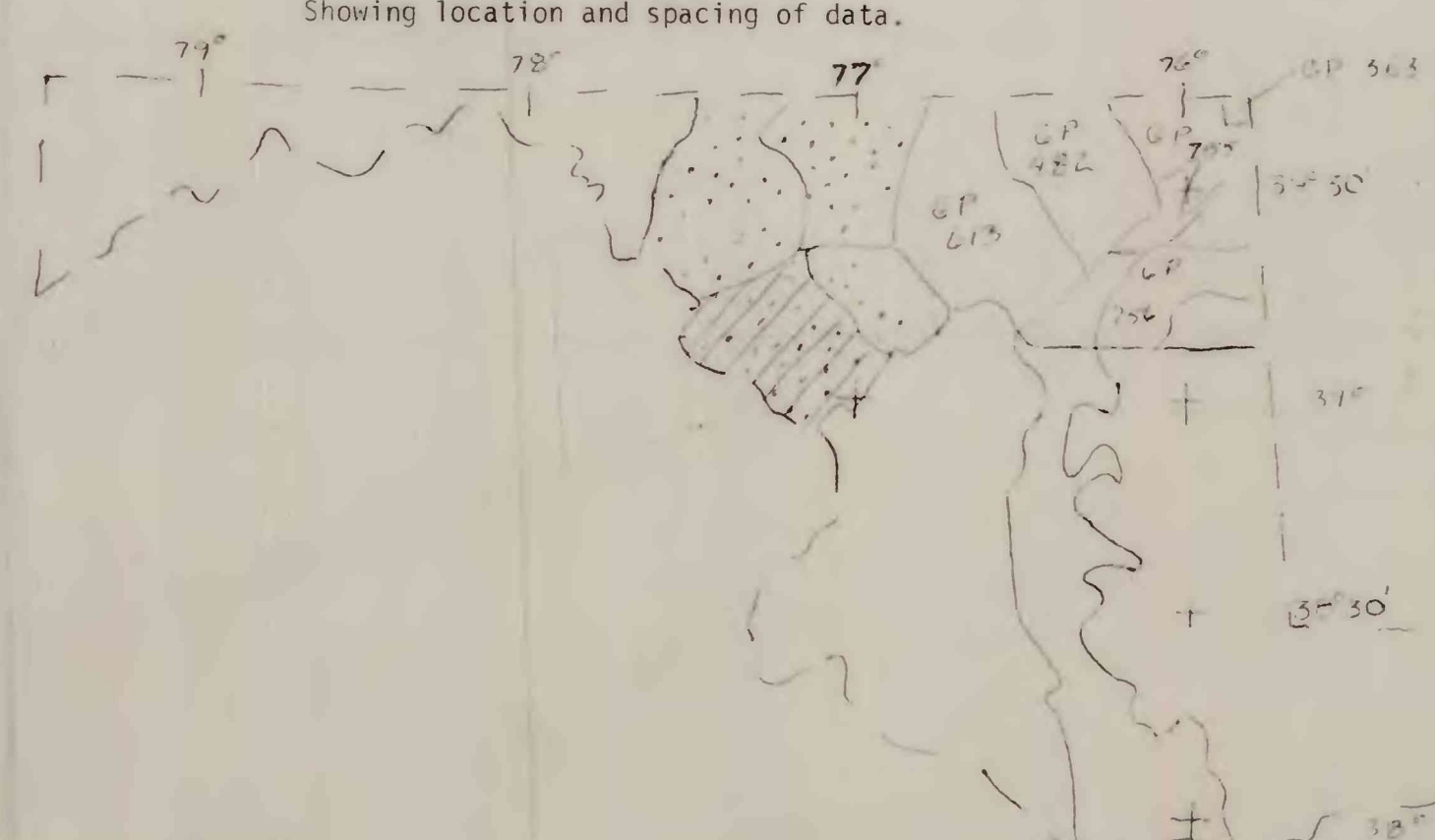
## Magnetic Contour

Showing total intensity magnetic field of the earth in gammas relative to arbitrary datum. Hachured to indicate closed areas of lower magnetic intensity. Dashed where data are incomplete. Contour intervals 50 and 250 gammas.

Location of measured maximum or minimum intensity within closed high or closed low

### Flight Path

Showing location and spacing of data



Index map of Maryland showing county aeromagnetic maps published by USGS at 1:62500 and four county aeromagnetic maps open filed in 1974 (stippled). Montgomery County shown by diagonal lines.

Grid from US Geological Survey topographic maps.

This map is preliminary  
and has not been edited  
or reviewed for conformity  
to Geological Survey  
standards.

AEROMAGNETIC MAP OF MONTGOMERY COUNTY, MARYLAND  
1974

Aeromagnetic Surveys flown and compiled  
by the US Geological Survey  
Flown at 500 feet above ground