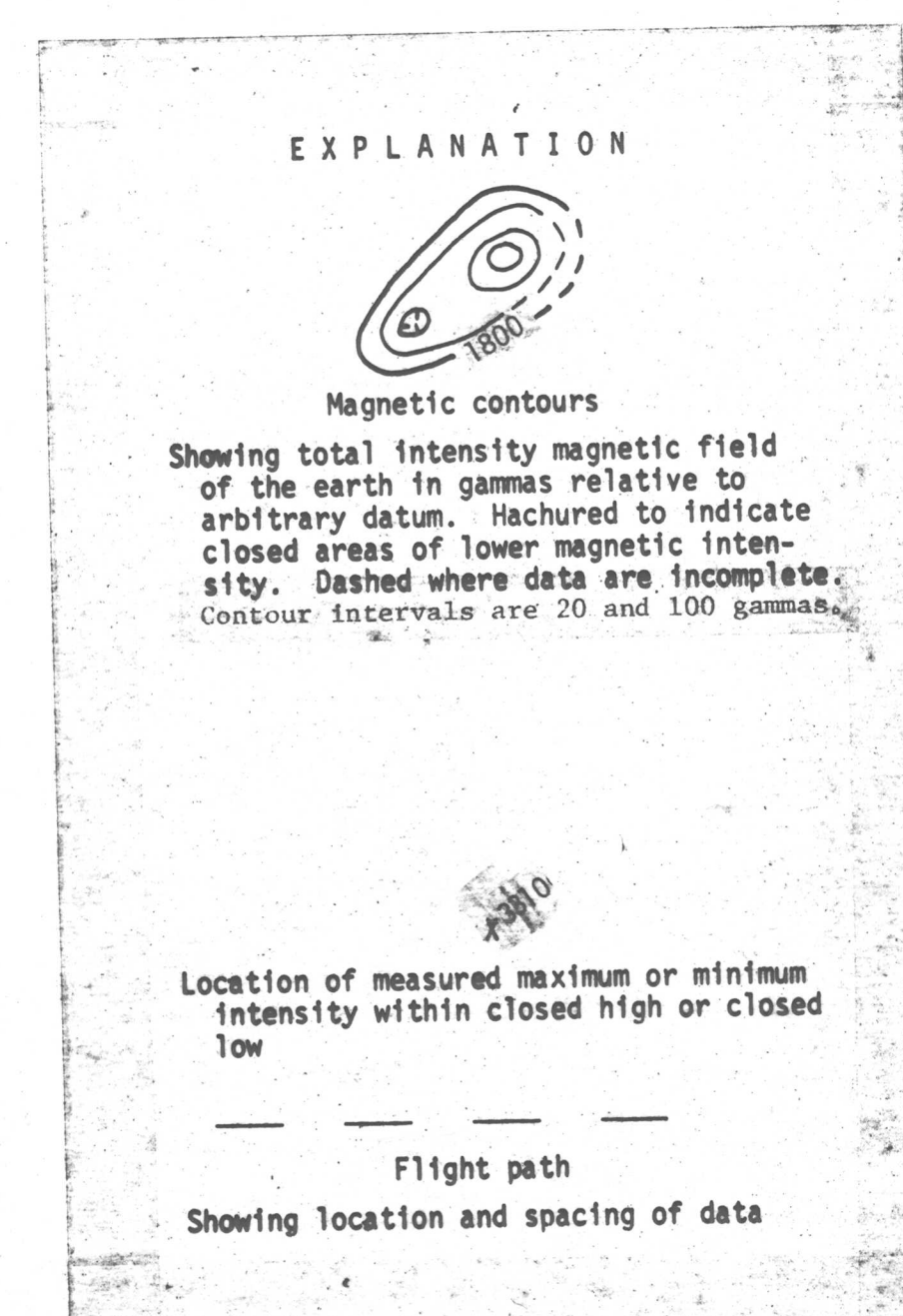
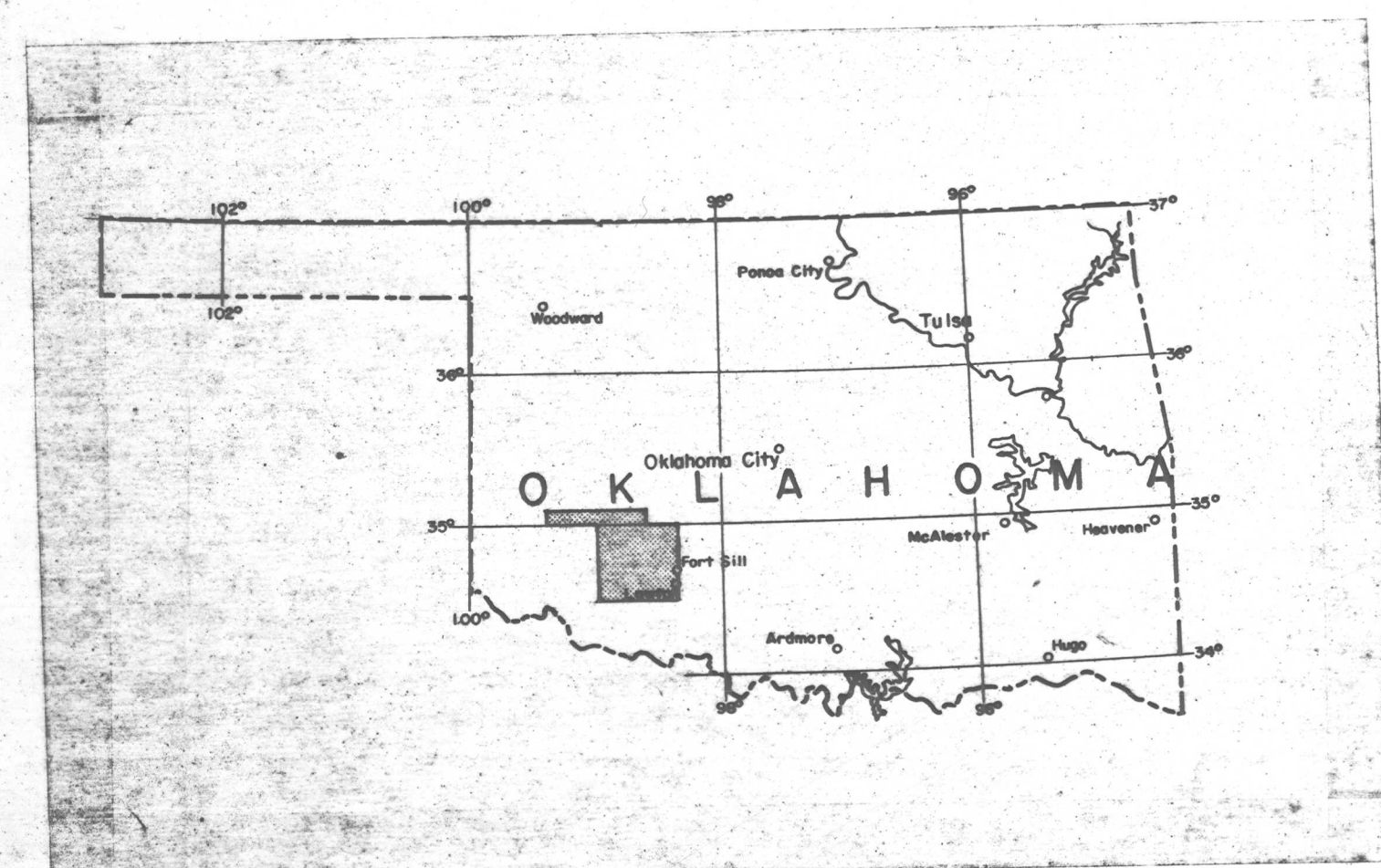



Data from U.S. Geological Survey.



AEROMAGNETIC MAP OF THE WICHITA MOUNTAINS AREA, SOUTHWESTERN OKLAHOMA
1975

This map is preliminary
and has not been edited
or reviewed for conformity
to Geological Survey
standards.



PLEASE REPLACE IN POCKET
IN BACK OF BOUND VOLUME

U.S. GEOLOGICAL SURVEY
JAN 21 1975

95-6