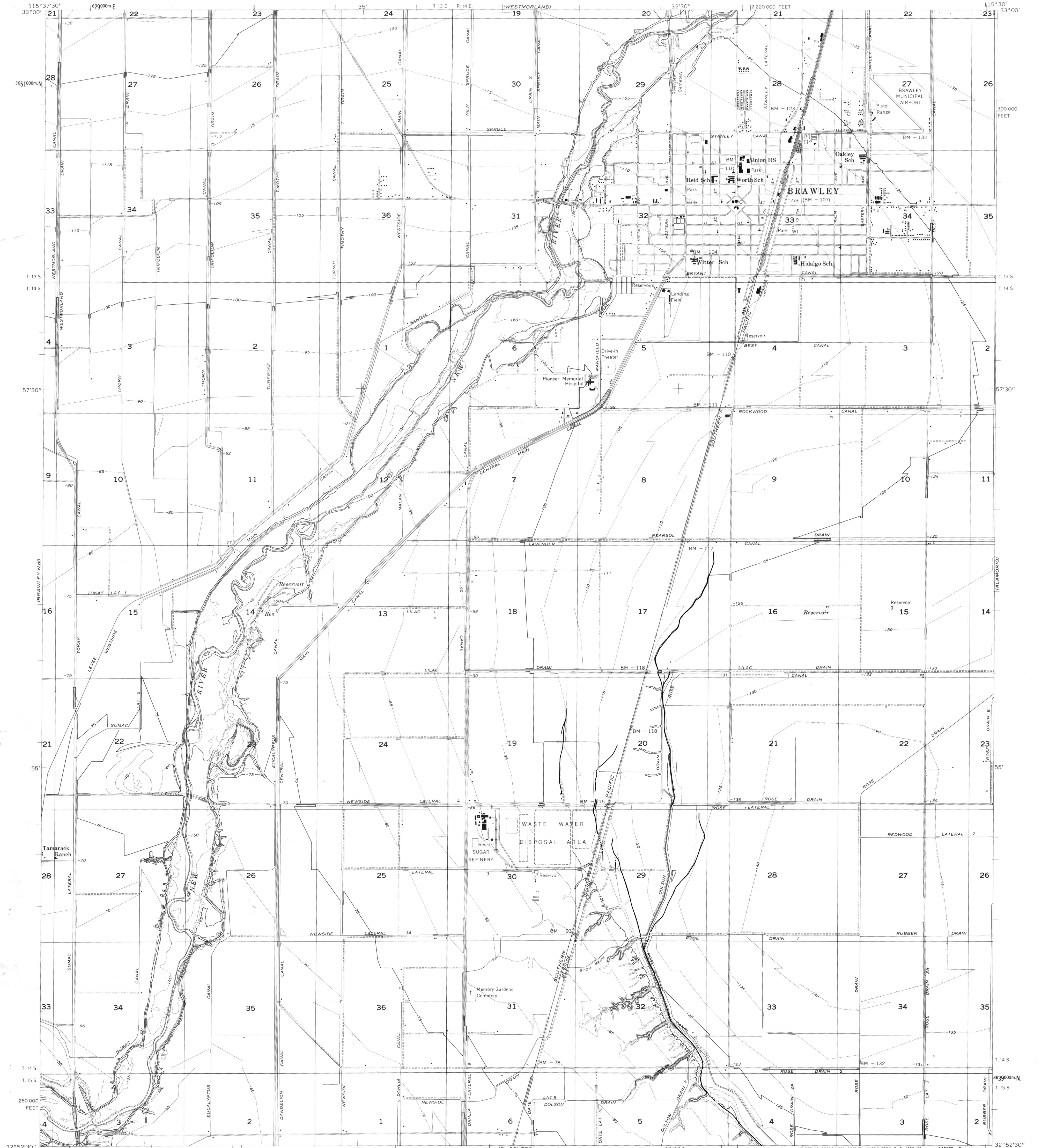


UNITED STATES
DEPARTMENT OF THE INTERIOR
GEOLOGICAL SURVEY

STATE OF CALIFORNIA
GOODWIN J. KNIGHT, GOVERNOR
HARVEY O. BANKS, DIRECTOR OF WATER RESOURCES



Mapped, edited, and published by the Geological Survey
Control by USGS and USC&GS

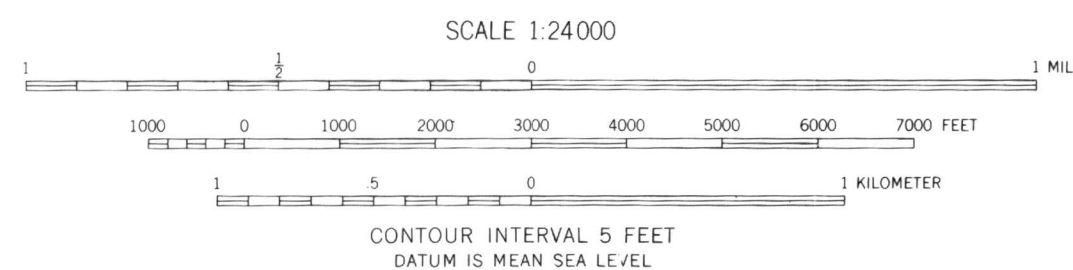
Topography from aerial photographs by photogrammetric methods
and by plane-table surveys 1957. Aerial photographs taken 1953.

Polyconic projection. 1927 North American datum
10,000-foot grid based on California coordinate system,
zone 6

1000-meter Universal Transverse Mercator grid ticks,
zone 11, shown in blue

Red tint indicates areas in which only
landmark buildings are shown

TRUE NORTH
MAGNETIC NORTH
APPROXIMATE MEAN
DECLINATION, 1957



ROAD CLASSIFICATION
Heavy-duty Light-duty
Medium-duty Unimproved dirt
U. S. Route State Route



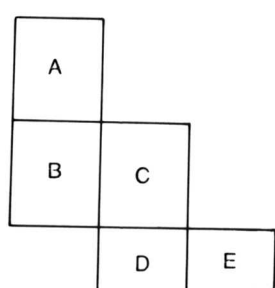
BRAWLEY, CALIF.
NE/4 BRAWLEY 15' QUADRANGLE
N3252.5-W11530.7.5

1957

This map is preliminary and has not
been reviewed for conformity with
U.S. Geological Survey standards
and nomenclature.

USGS QUADRANGLES

A - BRAWLEY
B - EL CENTRO
C - HOLTVILLE WEST
D - CALEXICO
E - BONDSCORNER



HOLOCENE TRACES OF THE IMPERIAL FAULT IN SOUTH-CENTRAL IMPERIAL COUNTY, CALIFORNIA

By Robert V. Sharp

1977

Explanation is shown on sheet 5