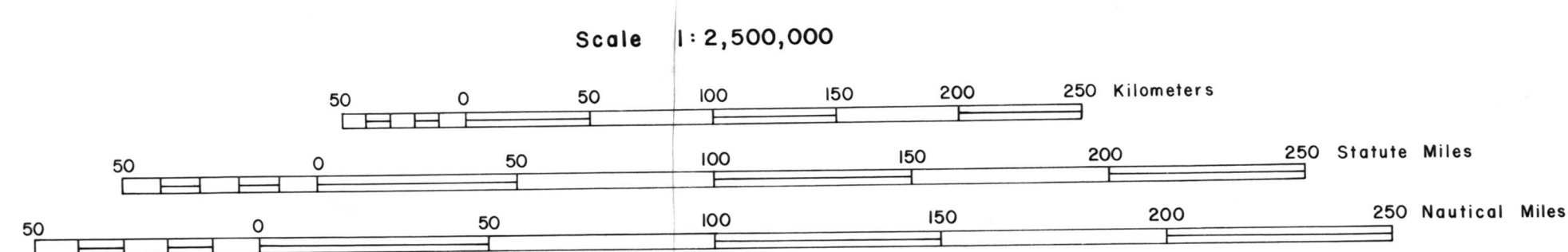
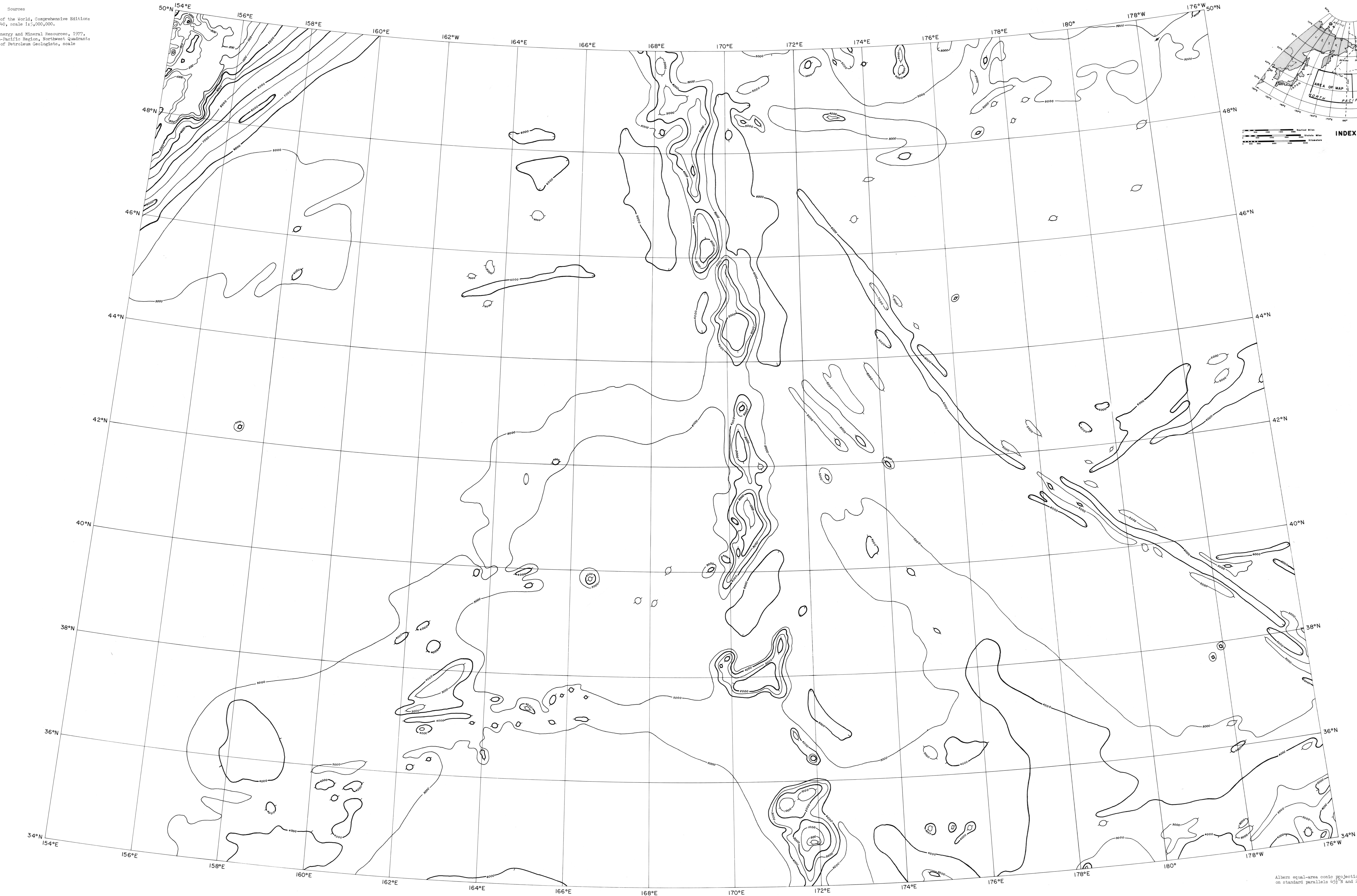
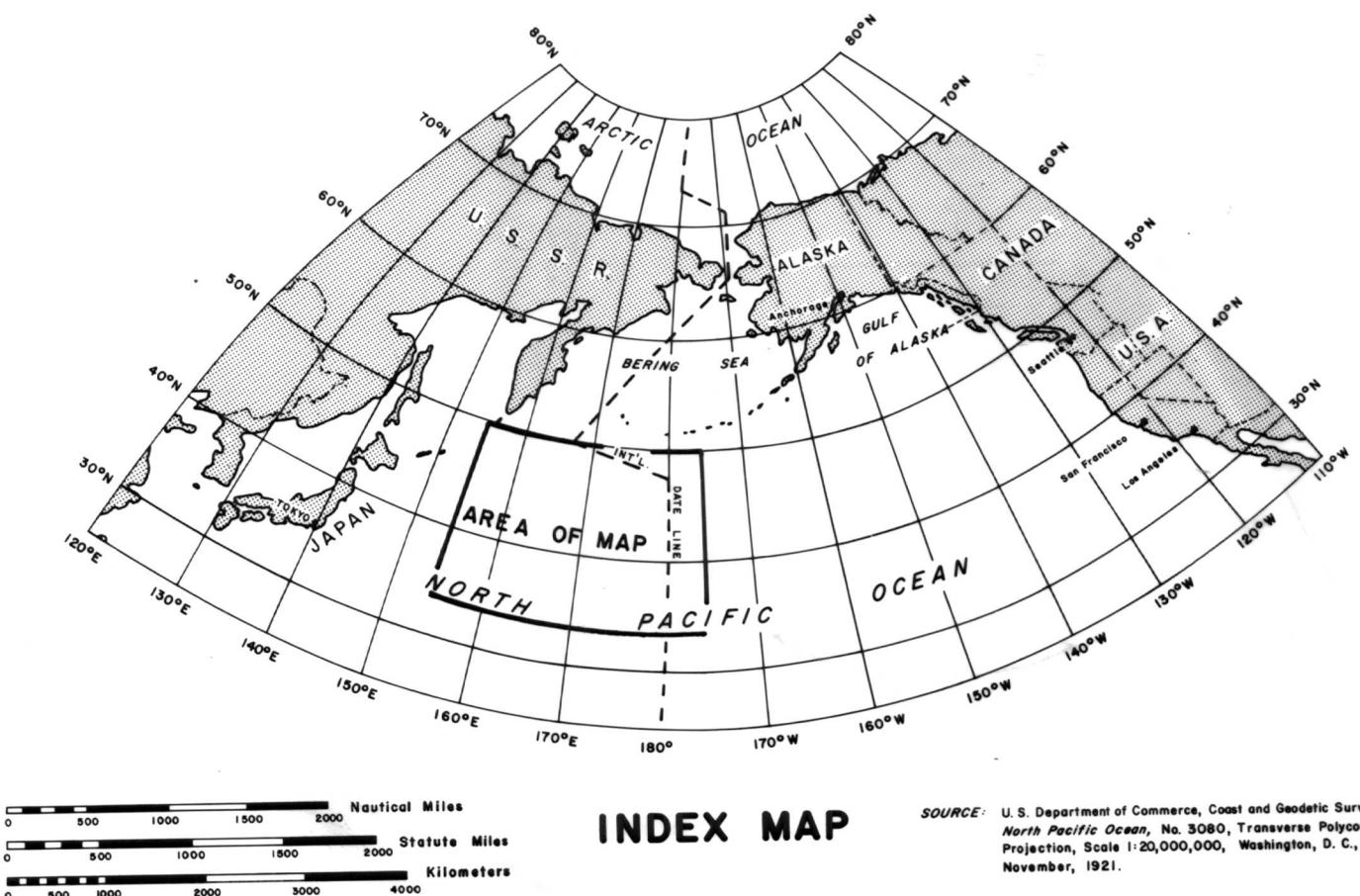


Sources
1971, The Time Atlas of the World, Comprehensive Edition,
New York, quadrangle, plate 40, scale 1:1,000,000.
Circum-Pacific Council for Energy and Mineral Resources, 1977,
Geographic map of the Circum-Pacific Region, Northwest Quadrant;
Tulsa, American Association of Petroleum Geologists, scale
1:10,000,000.



EQUAL-AREA BASE MAP OF THE NORTH PACIFIC OCEAN NORTHWEST SECTION

ALBERS EQUAL-AREA PROJECTION
COMPILED BY MARYBETH GERIN AND ANDREW J. STEVENSON
1979

Albers equal-area conic projection based
on standard parallels 45°N and 29°N
Contour interval 1000 meters (with 200 and 500 meter contours added)
Offshore sounding data not velocity corrected
Ticks show direction of slope
U. S. Geological Survey
Open File Report
This map is preliminary and has
not been edited or reviewed for
conformity with Geological Survey
standards and nomenclature.