

UNITED STATES DEPARTMENT OF THE INTERIOR  
GEOLOGICAL SURVEY

COAL TEST DRILLING FOR THE DE-NA-ZIN BISTI AREA,  
SAN JUAN COUNTY, NEW MEXICO

By  
R. W. Wilson and R. W. Jentgen

Open-File Report 80-1289

1980

This report has not been edited for conformity  
with U. S. Geological Survey editorial standards  
or stratigraphic nomenclature.

## CONTENTS

---

	Page
Introduction-----	1
Drilling, sampling, and geophysical logging-----	1
Coring and coal quality analyses-----	2
Using the logs-----	3
References-----	3
Geophysical and lithologic logs-----	10

---

## ILLUSTRATIONS

---

### Figures 1-3. Drill-hole location maps:

1. Western part of project area-----	4
2. Central part of project area-----	5
3. Eastern part of project area-----	6

---

## TABLES

---

Table 1.	Locations, elevations, drilled depths, and total depths for 51 drill holes in the De-Na-Zin-Bisti area, New Mexico-----	7
2.	Chemical analyses of 32 coal core samples from drill holes in the De-Na-Zin-Bisti area, New Mexico-----	8

**COAL TEST DRILLING IN THE DE-NA-ZIN-BISTI AREA,  
SAN JUAN COUNTY, NEW MEXICO**

By R. W. Wilson and R. W. Jentgen

---

**INTRODUCTION**

From October 1978 to June 1979, the U. S. Geological Survey (USGS) drilled 51 test holes, and cored 9 holes, in the vicinity of the Bisti Trading Post in the southwestern part of the San Juan Basin, San Juan County, N. Mex. The drilling was done in response to expressions of interest received by the Bureau of Land Management (BLM) concerning coal leasing and, in some places, badlands preservation. The object of the drilling was to determine the depth, thickness, extent, and quality of the coal in the Upper Cretaceous Fruitland Formation in northwest New Mexico.

The drilling was done under contract no. 14-08-0001-17432, awarded by the USGS to Longman Drilling Company of Grants, N. Mex., and was done in two phases. The first phase consisted of rotary drilling and geophysical logging 51 holes from October 1978 to February 1979. The second phase, conducted in May 1979, consisted of coring selected coal intervals in twinned holes at 9 of the 51 previously drilled holes. The drill holes and the 9 that were cored are shown on figures 1-3. These figures also show Western Coal Company leases on Federal and State lands. All drill-hole locations were surveyed with alidade and planetable. The drill hole numbers are preceded by the letter A or B. The two different letters were assigned because the drilling was planned to be done in two stages. Several numbers in the B group are missing because those locations were deleted when it was learned that they were within the proposed Bisti Wilderness Study Area (Bureau of Land Management, 1976). Previous drilling was done in the Bisti area in 1976 by the USGS (Jentgen and Fassett, 1977). and the BLM (Bureau of Land Management, 1976).

**DRILLING, SAMPLING AND GEOPHYSICAL LOGGING**

Four-inch holes were drilled using mud, water, air or foam as the drilling fluid. Cuttings were sampled and logged by USGS personnel in the field. All holes were drilled through the Fruitland Formation into the underlying

Pictured Cliffs Sandstone (Upper Cretaceous) to assure that all of the Fruitland coal beds had been penetrated. The depth to the Pictured Cliffs ranged from 25 ft in the south to 365 ft in the north. Table 1 gives the total depth and depth logged for each hole.

The holes were geophysically logged immediately after drilling. Resistivity, spontaneous-potential, and natural gamma logs were run in all of the holes. A high-resolution density log was also run in all holes drilled before January 13, when a logging unit from the USGS in Albuquerque was available. After January 13, the holes were logged by a USGS unit from Casper, Wyo. that lacked density logging capabilities. (Depths on the gamma logs run after January 13 are 4 ft too deep.) The geophysical logs in this report are reduced to 20 percent of their original size. The full-size logs may be inspected in the office of the District Geologist in Farmington, N. Mex.

#### CORING AND COAL QUALITY ANALYSES

At nine locations a second hole was drilled, about 20 ft from the first hole, down to selected coal-bearing intervals and the coal beds were cored. (The drilling and coring depths were chosen from the geophysical logs of the nearby hole.) A detailed description of each of the cores is given on the page(s) following the logs for each hole. From these coal cores, 32 intervals were selected and submitted to the Department of Energy in Pittsburgh, Pa., for analysis (table 2). Some of the intervals overlap because of the desire to analyze individual coal beds as well as thicker, composite coal beds, including partings. After being described, the coals were crushed and run through a splitter so that each interval tested would be accurately represented.

The thickness of each interval sampled and the number of partings in each interval were chosen after careful consideration of the different ways in which the coal might be mined. Because of this, the analyses reflect a wide variation of Btu/lb values. Samples, such as hole A-22 (109.1-113.3-ft interval), being predominantly composed of coal with no partings, showed Btu/lb values of approximately 10,000 to 11,000. Samples with many partings, or those with a few thick partings, such as hole A-15 (193.8-200.0-ft interval), showed Btu/lb values as low as 2,843. The average as-received Btu/lb value for minable coal beds in this area is about 8,954.

## USING THE LOGS

The lithologic logs in this report are from the field notes of the geologists at the drill site. The geologists' field determination of the top of the Pictured Cliffs Sandstone is shown in the lithologic log. The strip log shows the coals in solid black and identifies the top of the Pictured Cliffs (PC) by a dashed line. The strip log was based on geophysical log interpretation where there was a difference between the lithology interpreted from well cuttings and from geophysical logs. All of the major coal beds and many of the minor ones are identified on the strip log.

## REFERENCES

Bureau of Land Management, 1976, Bisti west study site, Bisti coal field:

U. S. Department of the Interior, Bureau of Land Management, Energy Mineral Rehabilitation Inventory and Analysis (EMRIA) Report 5-1976, 108 p., 6 appendices.

Jentgen, R. W., and Fassett, J. E., 1977, Sundance-Bisti-Star Lake 1976 drilling in McKinley and San Juan Counties, northwestern New Mexico:

U. S. Geological Survey Open-File Report 77-369, 80 p., 20 oversize sheets.

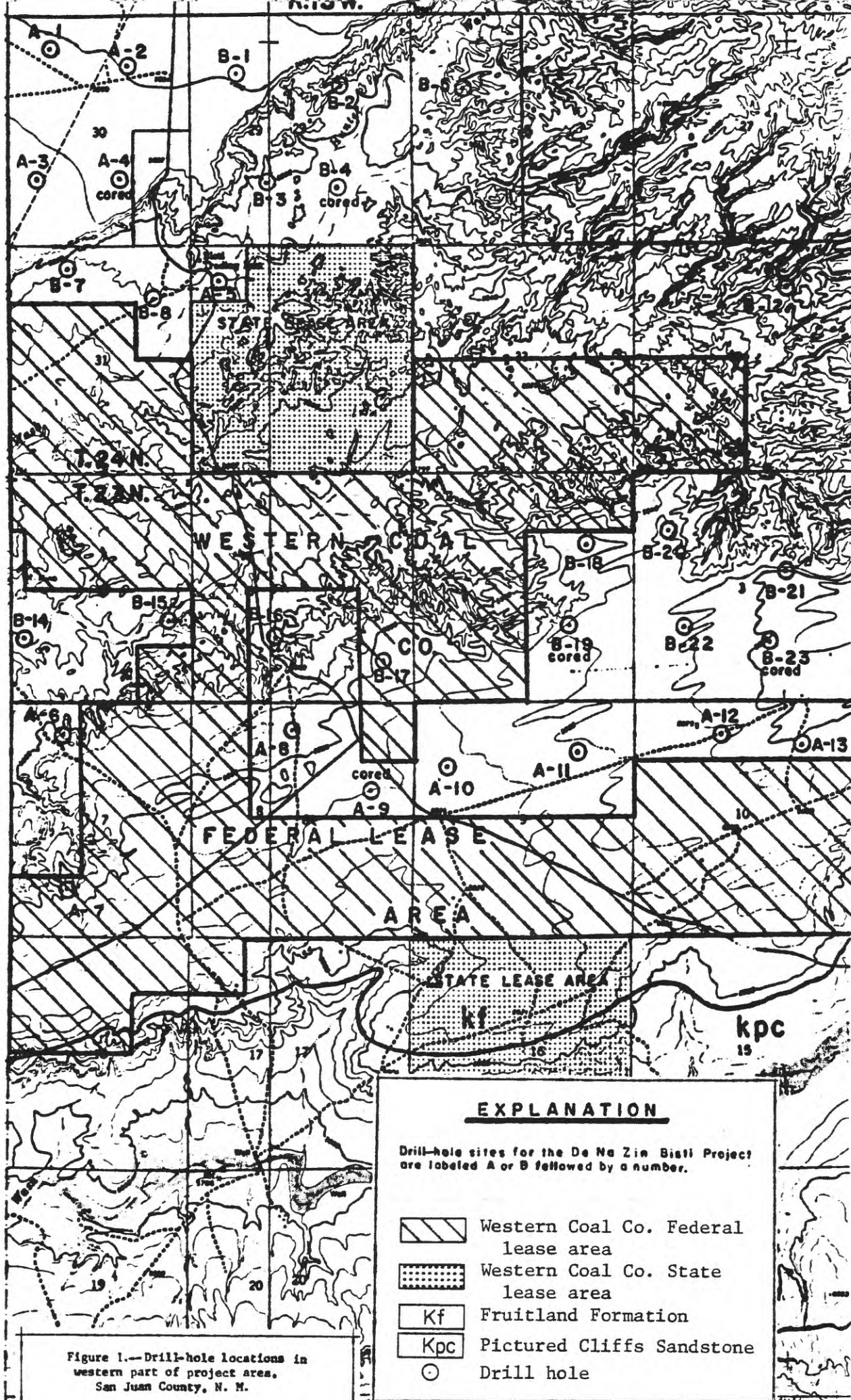



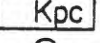



Figure 1.—Drill-hole locations in western part of project area, San Juan County, N. M.

### EXPLANATION

Drill-hole sites for the De Na Zin Bisti Project are labeled A or B followed by a number.

-  Western Coal Co. Federal lease area
-  Western Coal Co. State lease area
-  Fruitland Formation
-  Pictured Cliffs Sandstone
-  Drill hole



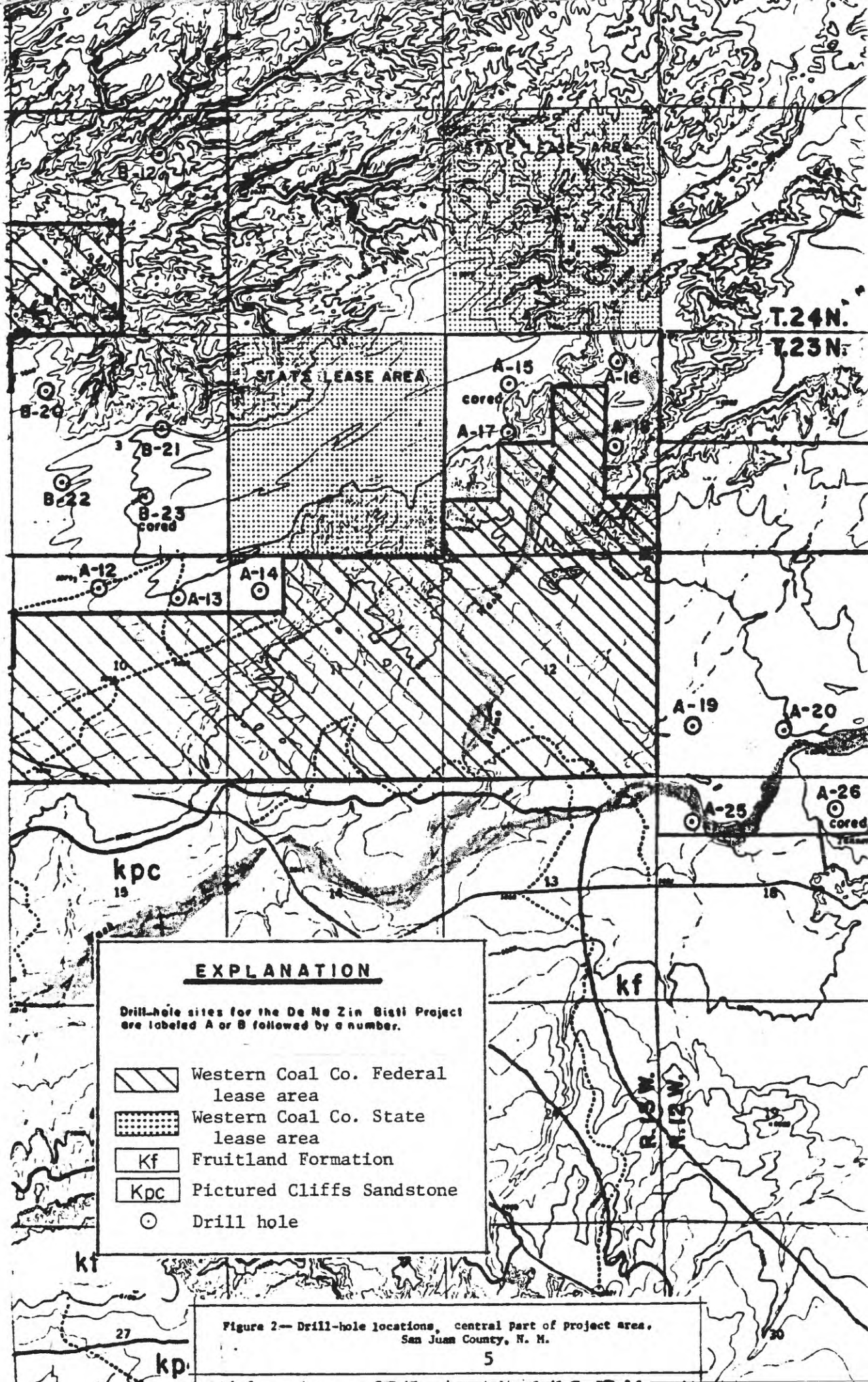


Figure 2— Drill-hole locations, central part of project area, San Juan County, N. M.

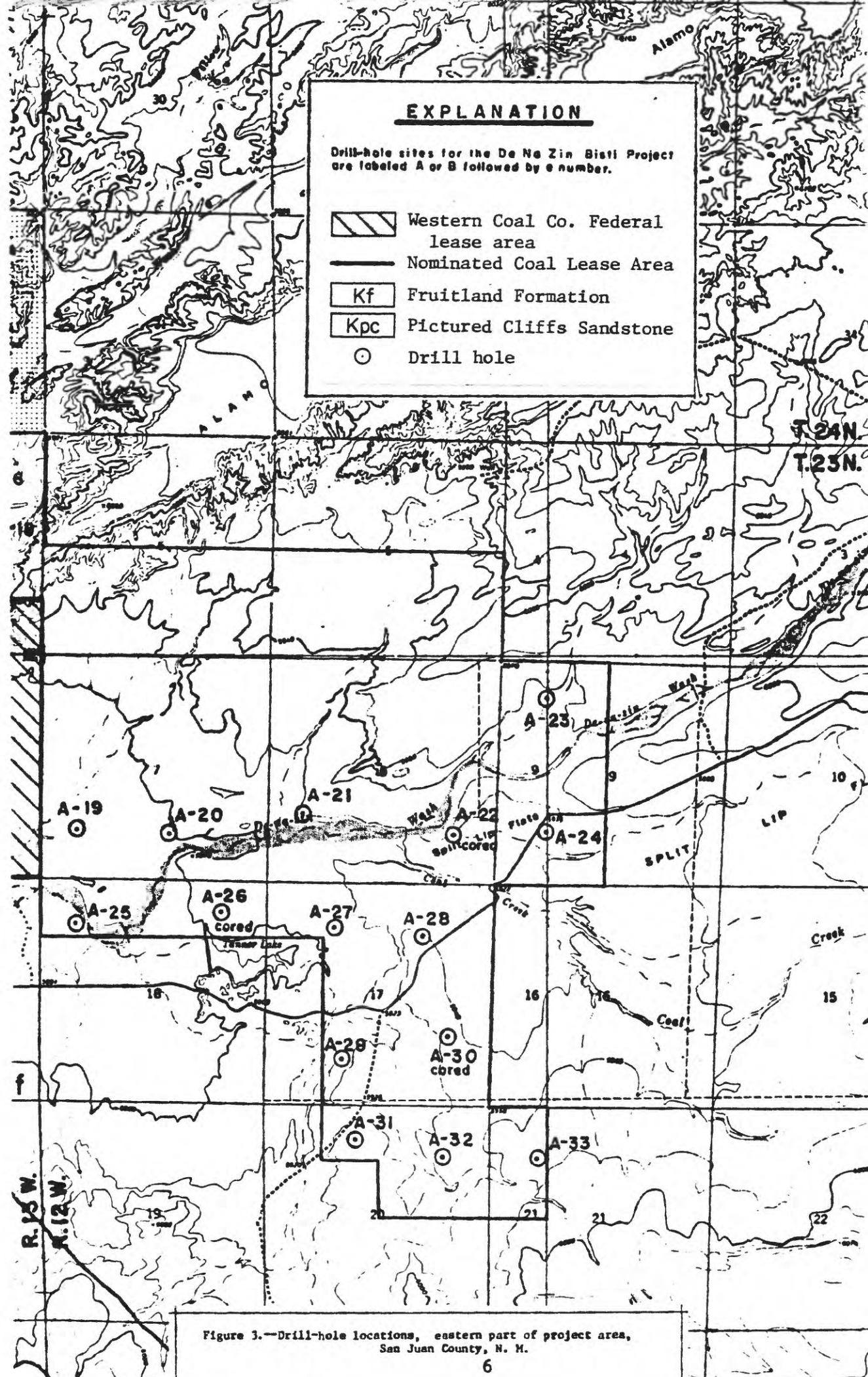


Figure 3.—Drill-hole locations, eastern part of project area, San Juan County, N. M.



Table 1.--Locations, elevations, drilled depths, and total depths for 51 drill holes in the De-Na-Zin Bisti area, San Juan County, N. Mex.

Drill hole No.	Location			Surface eleva- tion (feet)	Date completed	Total depth drilled (feet)	Total depth logged (feet)	
	Sec.	T.N.	R.W.					
A-1	NW¼	30	24	13	5,891.1	1-12-79	440	414
A-2	NE¼	30	24	13	5,899.8	1-15-79	420	420
A-3	SW¼	30	24	13	5,872.8	1-18-79	380	380
*A-4	SE¼	30	24	13	5,881.7	1-19-79	380	380
A-5	NW¼	32	24	13	5,771.5	1-11-79	180	178
A-6	NW¼	7	23	13	5,796.4	2-01-79	80	80
A-7	SW¼	7	23	13	5,897.7	2-01-79	120	120
A-8	NW¼	8	23	13	5,887.3	12-22-78	180	180
*A-9	NE¼	8	23	13	5,912.5	12-05-78	178	178
A-10	NW¼	9	23	13	5,931.7	11-14-78	195	190
A-11	NE¼	9	23	13	5,955.3	11-16-78	195	194
A-12	NW¼	10	23	13	5,981.1	11-17-78	205	203
A-13	NE¼	10	23	13	5,993.7	11-27-78	249	249
A-14	NW¼	11	23	13	5,971.9	11-28-78	225	222
*A-15	NW¼	1	23	13	6,029.5	11-28-78	425	414
A-16	NE¼	1	23	13	5,910.4	1-26-79	260	260
A-17	NW¼	1	23	13	6,015.0	11-29-78	400	393
A-18	SE¼	1	23	13	5,904.6	1-26-79	260	260
A-19	SW¼	7	23	12	5,885.3	1-30-79	120	120
A-20	SE¼	7	23	12	5,894.1	1-31-79	140	140
A-21	SW¼	8	23	12	5,917.3	1-31-79	160	160
*A-22	SE¼	8	23	12	5,917.0	10-18-78	195	188
A-23	NW¼	9	23	12	5,881.7	11-06-78	255	253
A-24	SW¼	9	23	12	5,927.5	10-11-78	192	172
A-25	NW¼	18	23	12	5,883.1	11-09-78	90	88
*A-26	NE¼	18	23	12	5,899.9	10-20-78	88	87
A-27	NW¼	17	23	12	5,907.0	10-20-78	103	86
A-28	NE¼	17	23	12	5,934.0	10-11-78	135	133
A-29	SW¼	17	23	12	5,914.2	10-05-78	90	89
*A-30	SE¼	17	23	12	5,942.6	10-04-78	90	88
A-31	NW¼	20	23	12	5,932.2	10-03-78	75	73
A-32	NE¼	20	23	12	5,943.5	10-03-78	75	71
A-33	NW¼	21	23	12	5,976.6	10-03-78	75	73
B-1	NW¼	29	24	13	5,906.1	1-17-79	420	420
B-2	NE¼	29	24	13	5,802.2	1-23-79	320	315
B-3	SW¼	29	24	13	5,784.7	1-23-79	280	280
*B-4	SE¼	29	24	13	5,796.7	1-24-79	280	280
B-5	NW¼	28	24	13	5,819.8	1-25-79	400	400
B-7	NW¼	31	24	13	5,774.3	1-15-79	192	192
B-8	NE¼	31	24	13	5,773.9	1-19-79	180	180
B-12	NE¼	34	24	13	5,837.7	1-11-79	260	256
B-14	SW¼	6	23	13	5,736.1	2-01-79	60	60
B-15	SE¼	6	23	13	5,746.8	1-09-79	74	72
B-16	SW¼	5	23	13	5,820.0	12-27-78	120	118
B-17	SE¼	5	23	13	5,907.6	2-01-79	120	120
B-18	NE¼	4	23	13	5,939.4	12-12-78	260	256
*B-19	SE¼	4	23	13	5,962.7	12-14-78	262	262
B-20	NW¼	3	23	13	5,966.1	12-12-78	341	341
B-21	NE¼	3	23	13	6,007.1	12-05-78	340	340
B-22	SW¼	3	23	13	5,984.4	12-04-78	280	280
*B-23	SE¼	3	23	13	6,009.6	12-05-78	300	300

\*Cored

Table 2.--Chemical analyses of 32 coal core samples from drill holes in the  
De-Na-Zin Bisti area, San Juan County, N. Mex.

[Analyses by Department of Energy, Pittsburgh, Pa. Type of analysis: A, as-received; B, moisture free; C, moisture and ash free. ---, not applicable. Free-swelling index was tested on all samples and found to be 0.0]

Drill hole No.	Sample interval (feet)	Type of analysis	Proximate analysis (percent)				Ultimate analysis (percent) Sulfur	Heating value (Btu/lb)
			Moisture	Volatile matter	Fixed carbon	Ash		
A-4	126.45-131.45	A	7.0	32.0	36.7	24.3	1.1	9,026
		B	---	34.3	39.5	26.2	1.2	9,701
		C	---	46.5	53.5	---	1.6	13,137
A-4	132.45-134.90	A	8.9	31.2	34.7	25.2	.6	8,650
		B	---	34.2	38.2	27.6	.6	9,493
		C	---	47.2	52.8	---	.9	13,113
A-4	126.45-134.90	A	7.8	31.7	34.0	26.5	.7	8,722
		B	---	34.4	36.9	28.7	.8	9,457
		C	---	48.3	51.7	---	1.1	13,269
A-4	280.35-291.15	A	5.9	34.1	40.3	19.7	.6	9,997
		B	---	36.2	42.9	20.9	.6	10,600
		C	---	45.7	54.3	---	.8	13,397
A-9	76.0-81.7	A	5.5	31.4	34.4	28.7	.5	8,726
		B	---	33.2	36.4	30.4	.5	9,230
		C	---	47.7	52.3	---	.7	13,264
A-15	193.8-200.0	A	4.9	14.7	10.6	69.8	.7	2,843
		B	---	15.4	11.2	73.4	.7	2,989
		C	---	58.0	42.0	---	2.7	11,225
A-15	262.0-265.9	A	8.9	36.4	44.5	10.2	.5	11,010
		B	---	39.9	48.9	11.2	.6	12,086
		C	---	45.0	55.0	---	.6	13,609
A-15	269.1-276.55	A	7.2	30.8	36.6	25.4	.6	8,820
		B	---	33.2	39.4	27.4	.7	9,505
		C	---	45.8	54.2	---	.9	13,095
A-15	278.05-285.8	A	6.7	32.7	34.3	26.3	.6	8,827
		B	---	35.1	36.8	28.1	.6	9,461
		C	---	48.8	51.2	---	.8	13,166
A-15	286.65-292.8	A	5.6	26.7	26.2	41.5	.4	6,678
		B	---	28.3	27.7	44.0	.4	7,077
		C	---	50.5	49.5	---	.8	12,633
A-15	269.1-292.8	A	6.2	27.3	27.6	38.9	.5	7,094
		B	---	29.1	29.4	41.5	.5	7,565
		C	---	49.7	50.3	---	.9	12,929
A-22	96.8-102.7	A	7.2	33.7	44.2	14.9	.5	10,477
		B	---	36.3	47.7	16.0	.5	11,287
		C	---	43.2	56.8	---	.6	13,439
A-22	109.1-113.3	A	8.4	37.2	43.3	11.1	.6	11,046
		B	---	40.6	47.3	12.1	.7	12,065
		C	---	46.2	53.8	---	.7	13,731
A-26	43.6-49.25	A	9.2	35.7	42.8	12.3	.5	10,697
		B	---	39.4	47.0	13.6	.6	11,787
		C	---	45.6	54.4	---	.7	13,642
A-30	34.75-39.55	A	7.2	29.1	34.6	29.1	.5	8,324
		B	---	31.4	37.2	31.4	.5	8,970
		C	---	45.7	54.3	---	.8	13,075

Table 2.--Chemical analyses of 32 coal core samples from drill holes in the  
De-Na-Zin Bisti area, San Juan County, N. Mex.--Continued

Drill hole No.	Sample interval (feet)	Type of anal- ysis	Proximate analysis (percent)				Ultimate analysis (percent) Sulfur	Heating value (Btu/lb)
			Mois- ture	Vola- tile matter	Fixed carbon	Ash		
A-30	54.55- 59.60	A	8.5	35.8	42.6	13.1	0.6	10,698
		B	---	39.1	46.6	14.3	.6	11,687
		C	---	45.7	54.3	---	.7	13,640
B-4	35.9- 46.0	A	5.4	30.0	30.9	33.7	.5	7,925
		B	---	31.7	32.7	35.6	.5	8,376
		C	---	49.3	50.7	---	.9	12,998
B-4	96.15- 100.6	A	9.8	33.4	42.1	14.7	.7	10,132
		B	---	37.0	46.7	16.3	.7	11,230
		C	---	44.3	55.7	---	.9	13,417
B-4	134.0- 137.35	A	8.1	31.6	36.6	23.7	.5	9,018
		B	---	34.4	39.9	25.7	.5	9,808
		C	---	46.3	53.7	---	.7	13,208
B-4	138.4- 144.5	A	8.6	29.1	31.0	31.3	.5	7,821
		B	---	31.8	34.0	34.2	.5	8,558
		C	---	48.3	51.7	---	.8	13,009
B-4	134.0- 144.5	A	8.4	27.3	28.7	35.6	.4	7,230
		B	---	29.8	31.4	38.8	.5	7,890
		C	---	48.6	51.4	---	.8	12,895
B-4	200.25- 205.85	A	6.1	34.8	43.8	15.3	.6	10,565
		B	---	37.1	46.6	16.3	.6	11,252
		C	---	44.3	55.7	---	.7	13,436
B-4	208.45- 211.60	A	6.2	35.9	44.0	13.9	.6	10,893
		B	---	38.3	46.9	14.8	.6	11,607
		C	---	44.9	55.1	---	.7	13,623
B-4	200.25- 211.60	A	5.6	29.6	35.5	29.3	.5	8,501
		B	---	31.4	37.5	31.1	.5	9,003
		C	---	45.5	54.5	---	.8	13,064
B-19	128.2- 138.65	A	5.1	31.6	33.8	29.5	.5	8,495
		B	---	33.3	35.6	31.1	.6	8,956
		C	---	48.4	51.6	---	.8	13,007
B-19	128.2- 143.6	A	4.9	26.7	26.7	41.7	.6	6,762
		B	---	28.1	28.1	43.8	.7	7,112
		C	---	50.0	50.0	---	1.2	12,665
B-19	201.1- 205.85	A	6.8	35.8	45.3	12.1	.5	10,920
		B	---	38.4	48.6	13.0	.6	11,719
		C	---	44.1	55.9	---	.6	13,475
B-19	207.0- 211.35	A	6.3	36.0	42.6	15.1	1.4	10,529
		B	---	38.4	45.5	16.1	1.5	11,236
		C	---	45.8	54.2	---	1.8	13,395
B-19	201.1- 211.35	A	6.0	30.6	37.1	26.3	.9	8,981
		B	---	32.6	39.4	28.0	.9	9,549
		C	---	45.2	54.8	---	1.3	13,256
B-23	184.95- 195.45	A	8.3	30.2	35.1	26.4	.5	8,564
		B	---	32.9	38.3	28.8	.6	9,335
		C	---	46.2	53.8	---	.8	13,113
B-23	246.7- 252.4	A	8.7	34.6	44.9	11.8	.5	10,776
		B	---	37.9	49.2	12.9	.5	11,809
		C	---	43.5	56.5	---	.6	13,556
B-23	246.7- 257.0	A	7.8	27.5	31.3	33.4	.6	7,791
		B	---	29.8	34.0	36.2	.7	8,448
		C	---	46.7	53.3	---	1.1	13,245

# DRILL HOLE LOGS

Location Number DB A-1 Date Logged 1-12-79 Surface Elevation (ft) 5891.1

County & State San Juan County, N. M. Location NW $\frac{1}{4}$ , Sec. 30, T. 24 N., R. 13 W.

Map Bisti Trading Post, N. M. Drilled depth (ft) 440 Logged depth (ft) 414

Cored depth (ft) \_\_\_\_\_ Cored: ☐ Yes ☒ No Geologists: R. Jentgen

Drilling medium: ☐ Air ☐ Water ☒ Foam ☐ Mud Logger: Water Resources Division

GEOPHYSICAL LOGS: Albuquerque, N. M.

Spontaneous potential (sp): Scale 200 mv/in. Logging speed 20 fpm

Resistivity (Res): Scale 50 ohms/in. Logging speed 20 fpm

Gamma (G): Scale 100 cps/in. Logging speed 20 fpm

Density (Den): Scale 5000 cps/in. Logging speed 20 fpm

Neutron (Neu): Scale \_\_\_\_\_ Logging speed \_\_\_\_\_ fpm

LITHOLOGY	Strip Log	Depth		Geophysical Logs			
		Ft	m	Gamma	Sp	Res	Den
0-6 ft Sandstone, tan, very coarse grained		0	0				
6-65 ft Sandstone, tan, fine-grained							
		10					
		50					
65-70 ft Shale, grayish-tan, very sandy							
70-95 ft Sandstone, yellowish-tan, fine-grained, silty and shaly		20					
95-100 ft Shale, gray, silty							
100-105 ft Sandstone, tan, very fine grained		100	30				
105-196 ft Sandstone, gray, very fine grained, shaly							
		40					
		150					
		50					
196-214 ft Coal							
214-217 ft Shale, gray, silty, carbonaceous		200	60				
217-219 ft Coal							
219-234 ft Shale, brownish-gray, silty, sandy							
		70					

LITHOLOGY	Strip Log	Depth		Geophysical Logs			
		Ft	m	Gamma	Sp	Res	Den
234-237 ft Coal							
237-265 ft Shale, brownish-gray, silty, sandy and carbonaceous		250	80				
265-273 ft Coal							
273-292 ft Shale, gray, silty							
292-294 ft Coal, shaly			90				
294-328 ft Shale, gray, silty and sandy		300					
			100				
328-338 ft Coal							
338-340 ft Shale, dark-gray, silty, carbonaceous							
340-380 ft No samples	PC	350	110				
			120				
380-405 ft Sandstone, gray, very fine grained, shaly, hard							
405-410 ft Shale, gray, silty, soft		400					
410-440 ft Sandstone, salt-and-pepper gray, fine-grained, soft, shaly (Pictured Cliffs)			130				
			140				
		450					
			150				
		500					
			160				
			170				
		550					
			180				
		600	190				



# DRILL HOLE LOGS

Location Number DB A-2 Date Logged 1-15-79 Surface Elevation (ft) 5899.8

County & State San Juan County, N. M. Location NE $\frac{1}{4}$  Sec. 30, T. 24 N., R. 13 W.

Map Bisti Trading Post, N. M. Drilled depth (ft) 420 Logged depth (ft) 420

Cored depth (ft) \_\_\_\_\_ Cored: ☐ Yes ☒ No Geologists: R. Jentgen

Drilling medium: ☐ Air ☐ Water ☒ Foam ☐ Mud Logger: Water Resources Division

GEOPHYSICAL LOGS: Albuquerque, N. M.


Spontaneous potential (sp): Scale 200 mv/in. Logging speed 20 fpm

Resistivity (Res): Scale 50 ohms/in. Logging speed 20 fpm

Gamma (G): Scale 100 cps/in. Logging speed 20 fpm

Density (Den): Scale 5000 cps/in. Logging speed 20 fpm

Neutron (Neu): Scale \_\_\_\_\_ Logging speed \_\_\_\_\_ fpm

LITHOLOGY	Strip Log	Depth		Geophysical Logs			
		Ft	m	Gamma	Sp	Res	Den
0-82 ft Sandstone, tan, very fine grained, silty, shaly, eolian		0	0				
		10					
		50					
		20					
		100					
		30					
		40					
		150					
		50					
		60					
82-90 ft Shale, gray, silty							
90-135 ft Siltstone, gray, shaly, sandy							
135-145 ft Sandstone, light-gray, very fine grained, shaly, silty							
145-150 ft Sandstone, gray, very fine grained, shaly, silty							
150-190 ft Shale, gray, silty, sandy							
190-208 ft Siltstone, gray, shaly							
208-210 ft Shale, black, carbonaceous							
210-216 ft Coal							
216-222 ft Shale, dark-brown, carbonaceous sandy							

LITHOLOGY	Strip Log	Depth		Geophysical Logs			
		Ft	m	Gamma	Sp	Res	Den
222-240 ft Shale, gray, silty							
240-252 ft Siltstone, light-gray, shaly							
252-256 ft Coal		250	80				
256-265 ft Shale, dark-gray, carbonaceous, sandy, silty							
265-275 ft Shale, gray, silty							
275-295 ft Coal, shaly			90				
295-303 ft Shale, dark-gray, carbonaceous, coaly, silty		300					
303-320 ft Shale, gray, silty							
320-344 ft Sandstone, salt-and-pepper gray, very fine grained, silty, shaly			100				
344-348 ft Coal							
348-385 ft Shale, gray, silty, sandy (Pictured Cliffs)		350	110				
	PC						
385-420 ft Sandstone, gray, shaly			120				
		400					
			130				
			140				
		450					
			150				
		500					
			160				
			170				
		550					
			180				
		600	190				

# DRILL HOLE LOGS

Location Number DB A-3 Date Logged 1-18-79 Surface Elevation (ft) 5872.8

County & State San Juan County, N. M. Location SW $\frac{1}{4}$  Sec. 30, T. 24 N., R. 13 W.

Map Bisti Trading Post, N. M. Drilled depth (ft) 380 Logged depth (ft) 380

Cored depth (ft) \_\_\_\_\_ Cored: ☐ Yes ☒ No Geologists: P. Lambert

Drilling medium: ☐ Air ☐ Water ☒ Foam ☐ Mud Loggers: Conservation Division

## GEOPHYSICAL LOGS:

Casper, Wyoming

Spontaneous potential (sp): Scale 50 mv/in. Logging speed 16-17 fpm

Resistivity (Res): Scale 20 ohms/in. Logging speed 16-17 fpm

Gamma (G): Scale 5 cps/in. \* Logging speed 16-17 fpm

Density (Den): Scale \_\_\_\_\_ Logging speed \_\_\_\_\_ fpm

Neutron (Neu): Scale \_\_\_\_\_ Logging speed \_\_\_\_\_ fpm

\* Subtract four (4) feet from natural gamma reading for correct vertical scale.

LITHOLOGY	Strip Log	Depth *		Geophysical Logs			
		Ft	m	Gamma	Sp	Res	Den
0-40 ft Sandstone, yellow, fine-grained		0	0				
40-45 ft Shale, yellow, weathered							
45-50 ft Shale, yellowish-gray							
50-65 ft Shale, dark-yellowish-gray							
65-70 ft Shale, gray		10					
70-75 ft Shale, dark-yellowish-gray, fissile							
75-80 ft Shale, dark-greenish-gray		50					
80-85 ft Shale, dark-greenish-gray, fissile		20					
85-90 ft Shale, gray							
90-95 ft Shale, dark-greenish-gray							
95-100 ft Shale, gray		100	30				
100-120 ft Shale, gray, silty							
120-125 ft Coal; some gray silty shale							
125-135 ft Coal; some black carbonaceous shale		40					
135-140 ft Sandstone, dark-gray, fine-grained; some coal and black carbonaceous shale		150					
140-145 ft Shale, gray		50					
145-150 ft Shale, gray, silty							
150-160 ft Coal; some dark-gray silty shale							
160-165 ft Shale, dark-gray		60					
165-185 ft Shale, gray, silty		200					
185-190 ft Sandstone, gray, very fine grained, silty; some coal							
190-195 ft Coal; some very dark gray sand		70					
195-200 ft Coal							
200-205 ft Shale, gray, sandy and silty							
205-220 ft Shale, gray, silty							

LITHOLOGY	Strip Log	Depth		Geophysical Logs			
		Ft	m	Gamma	Sp	Res	Den
220-225 ft Shale, gray, silty; some black carbonaceous shale							
225-230 ft Shale, gray		250	80				
230-235 ft Shale, gray, silty							
235-250 ft Sandstone, gray, very fine grained							
250-255 ft Shale, gray, silty	PC						
255-265 ft Coal; some gray silty shale			90				
265-270 ft Shale, gray, silty; some black carbonaceous shale		300					
270-280 ft Shale, dark-gray			100				
280-285 ft Sandstone, salt-and-pepper light-gray, fine-grained (Pictured Cliffs)							
285-295 ft Sandstone, salt-and-pepper light-gray to light-yellow, fine-grained		350	110				
295-310 ft Sandstone, salt-and-pepper gray, fine-grained			120				
310-380 ft Sandstone, salt-and-pepper light-gray, fine-grained		400					
			130				
			140				
		450					
			150				
			160				
		500					
			170				
		550					
			180				
		600	190				

# DRILL HOLE LOGS

Location Number DB A-4 Date Logged 1-19-79 Surface Elevation (ft) 5681.7  
 County & State San Juan County, N. M. Location SE $\frac{1}{4}$  Sec. 30, T. 24 N., R. 13 W.  
 Map Bisti Trading Post, N. M. Drilled depth (ft) 380 Logged depth (ft) 380  
 Cored depth (ft) 296.2 Cored: ☒ Yes ☐ No Geologists: P. Lambert, R. Jentgen  
 Drilling medium: ☐ Air ☐ Water ☒ Foam ☐ Mud Loggers: Conservation Division

## GEOPHYSICAL LOGS:

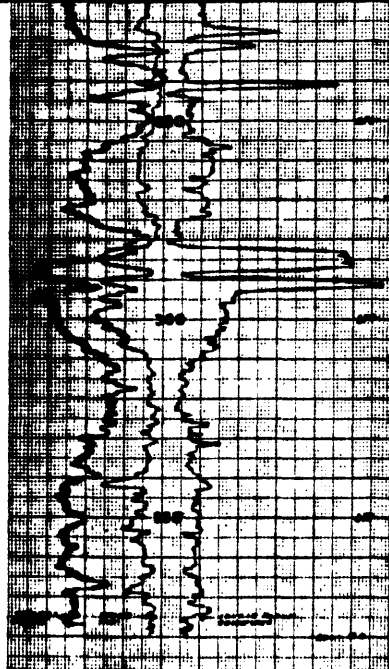
Casper, Wyoming

Spontaneous potential (sp): Scale 20 mv/in. Logging speed 16-17 fpm  
 Resistivity (Res): Scale 20 ohms/in. Logging speed 16-17 fpm  
 Gamma (G): Scale 10 cps/in. \* Logging speed 16-17 fpm  
 Density (Den): Scale \_\_\_\_\_ Logging speed \_\_\_\_\_ fpm  
 Neutron (Neu): Scale \_\_\_\_\_ Logging speed \_\_\_\_\_ fpm

\* Subtract four (4) feet from natural gamma reading for correct vertical scale.

LITHOLOGY	Strip Log	Depth *		Geophysical Logs			
		Ft	m	Gamma	Sp	Res	Den
0-35 ft Sandstone, yellow, fine-grained, unconsolidated		0	0				
35-45 ft Shale, grayish-yellow							
45-55 ft Shale, yellowish-gray			10				
55-60 ft Shale, yellow							
60-70 ft Shale, gray		50					
70-125 ft Shale, gray, silty			20				
		100	30				
125-130 ft Coal, some gray silty shale							
130-140 ft Coal							
140-160 ft Shale, gray			40				
		150					
160-170 ft Shale, gray, silty			50				
170-180 ft Shale, black, carbonaceous; some coal							
180-190 ft Shale, dark-gray							
190-195 ft Shale, gray			60				
195-205 ft Shale, gray, silty		200					
205-230 ft Siltstone, gray, clayey			70				



LITHOLOGY	Strip Log	Depth		Geophysical Logs			
		Ft	m	Gamma	Sp	Res	Den
230-232 ft Coal							
232-238 ft Shale, gray, sandy							
238-241 ft Coal							
241-245 ft Shale, dark-gray, silty, carbonaceous		250	80				
245-260 ft Shale, gray, silty							
260-275 ft Sandstone, light-gray, very fine grained, soft, shaly			90				
275-285 ft Shale, gray, silty							
285-320 ft Sandstone, light-gray, very fine grained, soft, shaly	PC	300					
320-330 ft Shale, gray, silty, sandy			100				
330-345 ft Sandstone, salt-and-pepper gray, very fine grained (Pictured Cliffs)							
345-380 ft Shale, gray, very sandy		350	110				
			120				
		400	130				
			140				
		450	150				
			160				
		500	170				
			180				
		550	190				
		600					

Description of core from A-4

Total depth of hole (T.D.): 380.00 ft

Total thickness of coring: 39.55 ft.

<u>Lithologic description</u>	<u>Feet</u>	
	<u>From</u>	<u>To</u>
<u>Interval 1</u> depth--120.00 - 139.35 ft		
Mixture of mud, clay, and rock fragments, light-brown . . . . .	120.00	122.65
Sandstone, calcareous, very fine grained, light-gray . . . . .	122.65	125.40
Sandstone and siltstone, interbedded, calcareous, very fine grained, gray . . . . .	125.40	125.55
Sandstone, calcareous, very fine grained, light-gray . . . . .	125.55	125.85
Sandstone and siltstone, interbedded, calcareous, very fine grained, gray; layers of sand and silt as much as 5 mm thick . . . . .	125.85	126.00
Siltstone, gray; coal fragments as much as 20 mm in diam. . . . .	126.00	126.45
Coal, black; shale fragments as much as 35 mm in diam. . . . .	126.45	127.95
Siltstone, tan . . . . .	127.95	128.10
Coal, black; thin layers of silt as much as 2 mm thick . . . . .	128.10	129.10
Coal, black, laminated; some vitrain . . . . .	129.10	129.60
Coal, black, laminated; some vitrain . . . . .	129.60	130.40
Coal, black; shale fragments as much as 30 mm in diam. . . . .	130.40	131.45
Shale, carbonaceous, brown, fissile . . . . .	131.45	131.75
Shale, carbonaceous, light-brown, fissile . . . . .	131.75	132.15
Shale, carbonaceous, black, fissile; 50 percent coal . . .	132.15	132.45
Coal, black, laminated; shale fragments as much as 35 mm in diam. . . . .	132.45	133.65
Siltstone, tan . . . . .	133.65	133.70

Description of core from A-4 -- continued

<u>Lithologic description</u>	<u>Feet</u>	
	<u>From</u>	<u>To</u>
Coal, black; shale fragments as much as 25 mm in diam. . . . .	133.70	133.75
Sandstone, very fine grained, gray; coal fragments as much as 20 mm in diam. . . . .	133.75	133.95
Coal, black, laminated; shale fragments as much as 5 mm; some vitrain . . . . .	133.95	134.90
Shale, carbonaceous, dark-brown . . . . .	134.90	135.10
Siltstone, gray; coal fragments as much as 25 mm in diam. . . . .	135.10	137.90
Coal, black; shale fragments as much as 35 mm in diam. . . . .	137.90	139.35
Thickness of interval = 19.35 ft		
Thickness of coal in interval - 8.50 ft		

Interval 2 depth--276.00 - 296.20 ft

Shale, bentonitic, gray; coal fragments as much as 6 mm in diam. . . . .	276.00	280.35
Coal, black; contains less than 5 percent resin particles as much as 6 mm in diam., uniformly dispersed; thin pyrite vein from 286.6 ft to 286.8 ft as much as 1.5 mm thick; thin gypsum vein from 280.8 ft to 281.7 ft as much as 3 mm thick . . . . .	280.35	287.10
Shale, gray, silty; coal fragments and veins throughout . . . . .	287.10	287.65
Coal, black; contains less than 5 percent resin . . . . .	287.65	288.05
Shale, light-gray; possible tonstein . . . . .	288.05	288.10
Coal, black; contains less than 5 percent resin . . . . .	288.10	290.50
Coal, dark-gray, silty, very fine grained, sandy . . . . .	290.50	291.15
Sandstone, very fine grained, light-gray, shaly, bentonitic; coal streaks and veins in upper .35 ft . . . . .	291.15	296.20
Thickness of interval = 20.20 ft		
Thickness of coal in interval = 10.20 ft		

# DRILL HOLE LOGS

Location Number DB A-5 Date Logged 1-11-79 Surface Elevation (ft) 5771.5

County & State San Juan County, N. M. Location NW 1/4 Sec. 32, T. 24 N., R. 13 W.

Map Bisti Trading Post, N. M. Drilled depth (ft) 180 Logged depth (ft) 178

Cored depth (ft) \_\_\_\_\_ Cored: ☐ Yes ☒ No Geologists: D. Umshler

Drilling medium: ☐ Air ☐ Water ☒ Foam ☐ Mud Logger: Water Resources Division

## GEOPHYSICAL LOGS:

Albuquerque, N. M.

Spontaneous potential (sp): Scale 100 mv/in. Logging speed 20 fpm

Resistivity (Res): Scale 50 ohms/in. Logging speed 20 fpm

Gamma (G): Scale 100 cps/in. Logging speed 20 fpm

Density (Den): Scale 5000 cps/in. Logging speed 20 fpm

Neutron (Neu): Scale \_\_\_\_\_ Logging speed \_\_\_\_\_ fpm

LITHOLOGY	Strip Log	Depth		Geophysical Logs			
		Ft	m	Gamma	Sp	Res	Den
0-15 ft Shale, gray; some dark-brown and black carbonaceous shale mixed with gray shale		0	0	A-5			
15-30 ft Shale, dark-gray							
30-39 ft Coal, black		10					
39-41 ft Shale, gray							
41-43 ft Coal, black							
43-49 ft Shale, gray		50					
49-69 ft Sandstone, light-gray, fine-grained, hard, well-cemented		20					
69-76 ft Shale, dark-gray							
76-79 ft Coal, black							
79-80 ft Coal, gray		100	30				
80-82 ft Coal, black				A-5			
82-94 ft Shale, gray							
94-96 ft Coal, black							
96-105 ft Shale, gray		40					
105-108 ft Mixture of sandstone, shale and coal, light-gray, gray, and black; fine-grained sandstone		150					
108-135 ft Sandstone, light-gray, medium-grained to fine-grained	PC	50					
135-138 ft Shale, gray							
138-140 ft Coal, black							
140-145 ft Mixture of shale and coal, gray and black		200	60				
145-148 ft Coal, black							
148-150 ft Shale, gray							
150-154 ft Coal, black		70					

LITHOLOGY	Strip Log	Depth		Geophysical Logs			
		Ft	m	Gamma	Sp	Res	Den
154-180 ft Mixture of sandstone and coal, light-gray and black, fine-grained to very fine grained; very soft shaly coal; probably washed or recirculated (Pictured Cliffs)		250	80				
			90				
		300					
			100				
		350	110				
			120				
		400					
			130				
			140				
		450					
			150				
		500	160				
			170				
		550					
			180				
		600	190				



# DRILL HOLE LOGS

Location Number DB A-6 Date Logged 2-01-79 Surface Elevation (ft) 5796.4

County & State San Juan County, N. M. Location NW $\frac{1}{4}$  Sec. 7, T. 23 N., R. 13 W.

Map The Pillar 3 NE, N. M. Drilled depth (ft) 80 Logged depth (ft) 80

Cored depth (ft) \_\_\_\_\_ Cored: ☐ Yes ☒ No Geologists: R. Jentgen

Drilling medium: ☐ Air ☐ Water ☒ Foam ☐ Mud Logger: Conservation Division

GEOPHYSICAL LOGS: Casper, Wyoming

Spontaneous potential (sp): Scale 20 mv/in. Logging speed 16-17 fpr

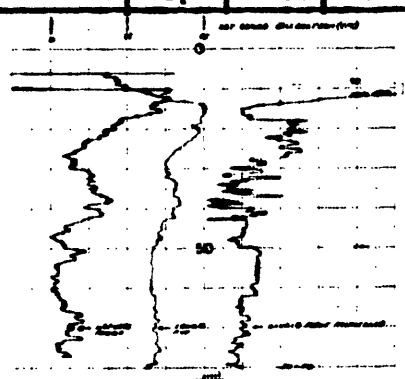
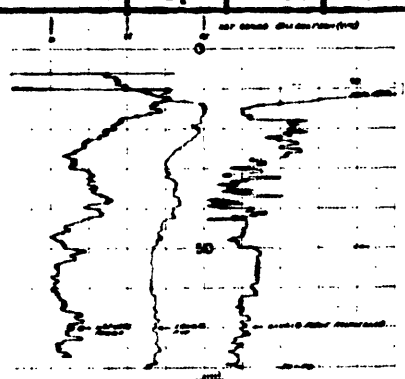
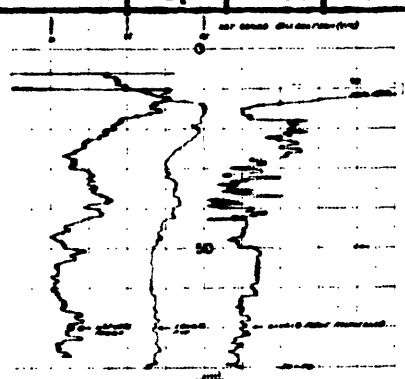
Resistivity (Res): Scale 10 ohms/in. Logging speed 16-17 fpr

Gamma (G): Scale 10 cps/in. \* Logging speed 16-17 fpr

Density (Den): Scale \_\_\_\_\_ Logging speed \_\_\_\_\_ fpr

Neutron (Neu): Scale \_\_\_\_\_ Logging speed \_\_\_\_\_ fpm

\* Subtract four (4) feet from natural gamma reading for correct vertical scale.

LITHOLOGY	Strip Log	Depth *		Geophysical Logs			
		Ft	m	Gamma	Sp	Res	Den
0-5 ft Shale, red, clinkered		0	0				
5-16 ft Shale, pink, silty, clinkered							
16-30 ft Siltstone, light-brown, shaly							
30-40 ft Sandstone, gray, very fine grained, silty, shaly		10					
40-45 ft Shale, gray, silty							
45-55 ft Sandstone, gray, fine-grained to very fine grained, silty, shaly (Pictured Cliffs)	PC	50					
55-80 ft Shale, light-gray, very sandy, soft		20					
		100	30				
		40					
		150	50				
		200	60				
		70					

# DRILL HOLE LOGS

Location Number DB A-7 Date Logged 2-01-79 Surface Elevation (ft) 5897.7

County & State San Juan County, N. M. Location SW $\frac{1}{4}$  Sec. 7, T. 23 N., R. 13 W.

Map The Pillar 3 NE, N. M. Drilled depth (ft) 120 Logged depth (ft) 120

Cored depth (ft) \_\_\_\_\_ Cored: ☐ Yes ☒ No Geologists: R. Jentgen

Drilling medium: ☐ Air ☐ Water ☒ Foam ☐ Mud Loggers: Conservation Division

GEOPHYSICAL LOGS: Casper, Wyoming

Spontaneous potential (sp): Scale 20 mv/in. Logging speed 16-17 fpr

Resistivity (Res): Scale 50 ohms/in. Logging speed 16-17 fpr

Gamma (G): Scale 10 cps/in. \* Logging speed 16-17 fpr

Density (Den): Scale \_\_\_\_\_ Logging speed \_\_\_\_\_ fpr

Neutron (Neu): Scale \_\_\_\_\_ Logging speed \_\_\_\_\_ fpr

\* Subtract four (4) feet from natural gamma reading for correct vertical scale.

LITHOLOGY	Strip Log	Depth *		Geophysical Logs			
		Ft	m	Gamma	Sp	Res	Den
0-5 ft Shale, brownish-gray, silty; yellow streaks		0	0				
5-10 ft Shale, brown, silty							
10-20 ft Shale, brownish-gray, silty; yellow streaks		10					
20-40 ft Siltstone, tan, shaly, hard; red streak at 39.5 ft less than 0.2 foot thick		50					
40-45 ft Shale, gray, silty		20					
45-60 ft Coal							
60-78 ft Shale, dark-gray, silty							
78-95 ft Sandstone, gray, very fine grained, silty (Pictured Cliffs)		100	30				
95-120 ft Shale, light-gray, sandy, soft		40					
		150	50				
		200	60				
			70				

# DRILL HOLE LOGS

Location Number DB A-8 Date Logged 12-22-78 Surface Elevation (ft) 5887.3

County & State San Juan County, N. M. Location NW $\frac{1}{4}$  Sec. 8, T. 23 N., R. 13 W.

Map Tanner Lake, N. M. Drilled depth (ft) 180 Logged depth (ft) 180

Cored depth (ft) \_\_\_\_\_ Cored: ☐ Yes ☒ No Geologists: R. Jentgen

Drilling medium: ☐ Air ☐ Water ☒ Foam ☐ Mud Logger: Water Resources Division

**GEOPHYSICAL LOGS:** Albuquerque, N. M.

Spontaneous potential (sp): Scale 100 mv/in. Logging speed 20 fpm

Resistivity (Res): Scale 100 ohms/in. Logging speed 20 fpm

Gamma (G): Scale 100 cps/in. Logging speed 20 fpm

Density (Den): Scale 5000 cps/in. Logging speed 20 fpm

Neutron (Neu): Scale \_\_\_\_\_ Logging speed \_\_\_\_\_ fpm

LITHOLOGY	Strip Log	Depth		Geophysical Logs			
		Ft	m	Gamma	Sp	Res	Den
0-4 ft Sand, tan, fine-grained, unconsolidated		0	0				
4-8 ft Shale, brown, silty							
8-19 ft Shale, gray, silty, slightly carbonaceous			10				
19-20 ft Shale, brownish-red, carbonaceous, clinkered							
20-20.5 ft Coal, shaly		50					
20.5-23 ft Shale, brown, silty			20				
23-36 ft Shale, brownish-gray, silty, slightly carbonaceous							
36-44 ft Shale, gray, silty	PC						
44-56 ft Siltstone, white, hard		100	30				
56-61 ft Shale, gray, silty							
61-65 ft Coal							
65-81 ft Shale, gray, silty			40				
81-83 ft Shale, dark-gray, carbonaceous, coaly							
83-86 ft Coal		150					
86-120 ft Sandstone, salt-and-pepper gray, very fine grained, shaly, soft (Pictured Cliffs)			50				
120-180 ft Sandstone and shale mix, gray, silty; very fine grained sandstone		200	60				
			70				

# DRILL HOLE LOGS

Location Number DB A-9 Date Logged 12-05-78 Surface Elevation (ft) 5912.5

County & State San Juan County, N. M. Location NE $\frac{1}{4}$  Sec. 8, T. 23 N., R. 13 W.

Map Tanner Lake, N. M. Drilled depth (ft) 178 Logged depth (ft) 178

Cored depth (ft) 85 Cored: ☒ Yes ☐ No Geologists: J. Fassett

Drilling medium: ☐ Air ☐ Water ☒ Foam ☐ Mud Logger: Water Resources Division

GEOPHYSICAL LOGS: Albuquerque, N. M.

Spontaneous potential (sp): Scale 200 mv/in. Logging speed 20 fpm

Resistivity (Res): Scale 200 ohms/in. Logging speed 20 fpm

Gamma (G): Scale 100 cps/in. Logging speed 20 fpm

Density (Den): Scale 5000 cps/in. Logging speed 20 fpm

Neutron (Neu): Scale \_\_\_\_\_ Logging speed \_\_\_\_\_ fpm

LITHOLOGY	Strip Log	Depth		Geophysical Logs			
		Ft	m	Gamma	Sp	Res	Den
0-10 ft Shale, yellowish-gray		0	0				
10-15 ft Shale, brownish-gray							
15-25 ft Sandstone to siltstone, gray, very fine grained							
25-30 ft Shale, dark-brown to black		10					
30-35 ft Shale and sandstone, dark-brown to gray, very fine grained sandstone		50					
35-40 ft Shale, green to gray		20					
40-45 ft Siltstone and shale, dark-gray							
45-55 ft Shale, dark-gray							
55-60 ft Shale and coal, light-gray and black; coal at about 58.0 ft	PC	100	30				
60-70 ft Shale and siltstone, dark-gray							
70-75 ft Coal and carbonaceous siltstone, black		40					
75-80 ft Coal and carbonaceous shale, black							
80-85 ft Siltstone and sandstone, black to gray, very fine grained; contains some coal		150	50				
85-90 ft Sandstone, gray, fine-grained; some coal (Pictured Cliffs)							
90-95 ft Sandstone and shale, dark-gray to greenish-gray, fine-grained		200	60				
95-100 ft Sandstone, gray, medium-grained to fine-grained; some scattered coal							
100-120 ft Sandstone and shale, gray to dark-gray, fine-grained to medium-grained		70					

LITHOLOGY	Strip Log	Depth		Geophysical Logs			
		Ft	m	Gamma	Sp	Res	Den
120-125 ft Sandstone, gray, very fine grained							
125-135 ft Sandstone, dark-gray, fine-grained; contains some shale		250	80				
135-140 ft Sandstone, gray, fine-grained							
140-150 ft Sandstone, dark-gray, fine-grained; some gray shale							
150-165 ft Sandstone and shale, gray, very fine grained		300	90				
165-178 ft No sample returned							
			100				
		350	110				
			120				
		400	130				
			140				
		450	150				
			160				
		500	170				
			180				
		550	190				
		600					



# Description of core from A-9

Total depth of hole (T.D.): 178.00 ft

Total thickness of coring: 25.00 ft

<u>Lithologic description</u>	<u>Feet</u>	
	<u>From</u>	<u>To</u>
<u>Interval 1</u> depth--25.00 - 30.00 ft		
Siltstone, gray; coal fragments as much as 10 mm in diam. . . . .	25.00	25.70
Siltstone, light yellow; oxidation giving yellow appearance . . . . .	25.70	26.00
Siltstone; coal fragments as much as 2 mm in diam. . . . .	26.00	26.35
Siltstone, carbonaceous, dark-gray; coal fragments as much as 15 mm in diam. . . . .	26.35	27.70
Siltstone, gray; large coal fragments as much as 40 mm in diam. . . . .	27.70	27.95
Siltstone, gray; coal fragments as much as 4 mm in diam. . . . .	27.95	28.50
Missing interval . . . . .	28.50	30.00
Thickness of interval = 5.00 ft		
Thickness of coal in interval = 0.00 ft		
<u>Interval 2</u> depth--65.00 - 85.00 ft		
Mixture of siltstone, mud, and coal fragments, gray . . . . .	65.00	65.70
Siltstone, light-gray; gritty feeling . . . . .	65.70	66.85
Sandstone, very fine grained, gray . . . . .	66.85	67.15
Siltstone, gray; gritty; coal fragments as much as 15 mm in diam. . . . .	67.15	67.30
Sandstone, very fine grained, gray . . . . .	67.30	67.85
Siltstone, gray, gritty; coal fragments as much as 15 mm in diam. . . . .	67.85	68.50
Siltstone, carbonaceous, gray; 5 percent coal . . . . .	68.50	69.00
Siltstone, carbonaceous, dark-gray; 30 percent coal . . . . .	69.00	69.25
Siltstone, gray; coal fragments as much as 10 mm in diam. . . . .	69.25	70.00

Description of core from A-9 -- continued

<u>Lithologic description</u>	<u>Feet</u>	
	<u>From</u>	<u>To</u>
Siltstone, gray; coal fragments as much as 10 mm in diam. . . . .	70.00	70.80
Siltstone, gray; coal fragments as much as 30 mm in diam. . . . .	70.80	72.50
Siltstone, calcareous, black to dark-gray; 25 percent coal . . . . .	72.50	72.55
Coal, black, laminated . . . . .	72.55	72.70
Siltstone, dark-gray; coal fragments as much as 20 mm in diam. . . . .	72.70	73.30
Coal, black, laminated; siltstone fragments as much as 20 mm in diam. . . . .	73.30	74.40
Siltstone, carbonaceous, black to dark-gray . . . . .	74.40	74.90
Siltstone, gray; long coal fragments as much as 30 mm in length . . . . .	74.90	75.45
Siltstone, carbonaceous, dark-gray to black; 5 percent coal . . . . .	75.45	76.00
Coal, black, laminated; shale fragments as much as 5 mm in diam. . . . .	76.00	79.00
Coal, black, laminated . . . . .	79.00	79.45
Sandstone, fine-grained, gray to dark-brown; 40 percent coal . . . . .	79.45	79.75
Coal, black, laminated . . . . .	79.75	80.75
Siltstone, carbonaceous, dark-gray; 50 percent coal . . . . .	80.75	80.80
Coal, black, laminated . . . . .	80.80	81.00
Clay-shale, light-gray, fissile; coal fragments as much as 10 mm in diam. . . . .	81.00	81.25
Clay-shale, light-gray, clean, fissile . . . . .	81.25	81.40
Coal, black; thin clay-shale beds as much as 1 mm thick . . . . .	81.40	81.50
Coal, black, laminated, clean . . . . .	81.50	81.70
Sandstone, calcareous, fine-grained, light-tan; coal fragments; thin coal layers as much as 1 mm thick . . .	81.70	82.60
Sandstone, calcareous, fine-grained, light-tan, well-sorted . . . . .	82.60	85.00
Thickness of interval = 20.00 ft		
Thickness of coal in interval = 6.20 ft		

# DRILL HOLE LOGS

Location Number DB A-10 Date Logged 11-14-78 Surface Elevation (ft) 5931.7

County & State San Juan County, N. M. Location NW $\frac{1}{4}$  Sec. 9, T. 23 N., R. 13 W.

Map Tanner Lake, N. M. Drilled depth (ft) 195 Logged depth (ft) 190

Cored depth (ft) \_\_\_\_\_ Cored: ☐ Yes ☒ No Geologists: R. Jentgen

Drilling medium: ☐ Air ☐ Water ☒ Foam ☐ Mud Logger: Water Resources Division

## GEOPHYSICAL LOGS:

Albuquerque, N. M.

Spontaneous potential (sp): Scale 100 mv/in. Logging speed 20 fpm

Resistivity (Res): Scale 50 ohms/in. Logging speed 20 fpm

Gamma (G): Scale 100 cps/in. Logging speed 20 fpm

Density (Den): Scale 5000 cps/in. Logging speed 20 fpm

Neutron (Neu): Scale \_\_\_\_\_ Logging speed \_\_\_\_\_ fpm

LITHOLOGY	Strip Log	Depth		Geophysical Logs			
		Ft	m	Gamma	Sp	Res	Den
0-3 ft Sands, tan, medium-grained, unconsolidated		0	0				
3-5 ft Shale, gray, silty							
5-6 ft Shale, black, carbonaceous							
6-7 ft Shale, gray, silty		10					
7-12 ft Siltstone, tan							
12-14 ft Siltstone, gray							
14-15 ft Clinker, red, shaly		50					
15-20 ft Shale, gray, silty		20					
20-25 ft Shale, black, carbonaceous							
25-27 ft Coal, black, shaly and poor quality							
27-30 ft Shale, black to brown, carbonaceous; coal streaks		100	30				
30-36 ft Shale, brownish-gray, silty							
36-51 ft Shale, alternating light-gray and dark-gray, greasy, soft	PC	40					
51-53 ft Coal							
53-60 ft Shale, gray, soft, silty		150					
60-61 ft Siltstone, grayish-brown, hard, siderite-cemented		50					
61-65 ft Shale, gray, silty							
65-83 ft Sandstone, light-gray, fine-grained, silty, shaly; alternating hard and soft		200	60				
83-104 ft Shale, gray, silty; sand streaks							
104-105 ft Coal							
105-135 ft Mixture of sandstone, shale and coal		70					

LITHOLOGY	Strip Log	Depth		Geophysical Logs			
		Ft	m	Gamma	Sp	Res	Den
135-171 ft Sandstone, salt-and-pepper gray, very fine grained, shaly (Pictured Cliffs)		250	80				
171-195 ft Mixture of sandstone and shale; gray shale with salt-and-pepper sandstone, very fine-grained, soft			90				
		300					
			100				
		350	110				
			120				
		400					
			130				
			140				
		450					
			150				
		500	160				
			170				
		550					
			180				
		600	190				

# DRILL HOLE LOGS

Location Number DB A-11 Date Logged 11-16-78 Surface Elevation (ft) 5955.3

County & State San Juan County, N. M. Location NE $\frac{1}{4}$  Sec. 9, T. 23 N., R. 13 W.

Map Tanner Lake, N. M. Drilled depth (ft) 195 Logged depth (ft) 194

Cored depth (ft) \_\_\_\_\_ Cored: ☐ Yes ☒ No Geologists: R. Jentgen

Drilling medium: ☐ Air ☐ Water ☒ Foam ☐ Mud Logger: Water Resources Division

## GEOPHYSICAL LOGS:

Albuquerque, N. M.

Spontaneous potential (sp): Scale 200 mv/in. Logging speed 20 fpm

Resistivity (Res): Scale 100 ohms/in. Logging speed 20 fpm

Gamma (G): Scale 100 cps/in. Logging speed 20 fpm

Density (Den): Scale 5000 cps/in. Logging speed 20 fpm

Neutron (Neu): Scale \_\_\_\_\_ Logging speed \_\_\_\_\_ fpm

LITHOLOGY	Strip Log	Depth		Geophysical Logs			
		Ft	m	Gamma	Sp	Res	Den
0-6 ft Sand, light-brown, fine-grained, unconsolidated		0	0				
6-17 ft Shale, brown, silty							
17-22 ft Shale, tan, very sandy							
22-38 ft Sandstone, white, fine-grained to medium-grained, shaly; siderite streaks		10					
38-45 ft Shale, gray; hard sandy streaks		50					
45-51 ft Coal, shaly		20					
51-63 ft Shale, gray; sandy streaks							
63-64 ft Shale, dark-gray, carbonaceous							
64-73 ft Coal; interbedded in carbonaceous shale		100	30				
73-78 ft Shale, gray, silty							
78-80 ft Coal, shaly		20					
80-83 ft Shale, gray, silty							
83-84 ft Coal, shaly		40					
84-95 ft Shale, gray, silty							
95-96 ft Coal, shaly		150					
96-136 ft Shale, gray, silty		50					
136-143 ft Coal	PC						
143-145 ft Shale, black, carbonaceous							
145-149 ft Coal							
149-150 ft Sandstone, reddish-brown, very fine grained to fine-grained, shaly		60					
150-152 ft Shale, gray, silty		200					
152-195 ft Sandstone, salt-and-pepper gray, medium-grained to fine-grained, soft, shaly (Pictured Cliffs)		70					

# DRILL HOLE LOGS

Location Number DB A-12 Date Logged 11-17-78 Surface Elevation (ft) 5981.1

County & State San Juan County, N. M. Location NW 1/4 Sec. 10, T. 23 N., R. 13 W.

Map Tanner Lake, N. M. Drilled depth (ft) 205 Logged depth (ft) 203

Cored depth (ft) \_\_\_\_\_ Cored: ☐ Yes ☒ No Geologists: R. Jentgen

Drilling medium: ☐ Air ☐ Water ☒ Foam ☐ Mud Logger: Water Resources Division

## GEOPHYSICAL LOGS:

Albuquerque, N. M.

Spontaneous potential (sp): Scale 400 mv/in. Logging speed 20 fpm

Resistivity (Res): Scale 200 ohms/in. Logging speed 20 fpm

Gamma (G): Scale 100 cps/in. Logging speed 20 fpm

Density (Den): Scale 5000 cps/in. Logging speed 20 fpm

Neutron (Neu): Scale \_\_\_\_\_ Logging speed \_\_\_\_\_ fpm

LITHOLOGY	Strip Log	Depth		Geophysical Logs			
		Ft	m	Gamma	Sp	Res	Den
0-5 ft Sand, light-brown, fine-grained, unconsolidated		0	0				
5-9 ft Shale, gray, silty							
9-12 ft Shale, black							
12-16 ft Shale, tan, silty			10				
16-21 ft Shale, gray, silty, hard							
21-23 ft Shale, red, sandy; possible burned coal		50					
23-24 ft Shale, gray, silty			20				
24-27 ft Shale, black, coaly							
27-31 ft Shale, tan, silty							
31-33 ft Shale, dark-gray, silty							
33-34 ft Shale, red, sandy; possible burned coal		100	30				
34-36 ft Shale, dark-brown, silty							
36-42 ft Shale, yellowish-brown, silty with hard streaks			40				
42-45 ft Shale, light-gray, silty with hard streaks							
45-54 ft Sandstone, gray to white, fine-grained to very fine grained, soft, shaly; yellow streaks		150	50				
54-59 ft Sandstone, salt-and-pepper gray, very fine grained, shaly							
59-61 ft Coal		200	60				
61-68 ft Shale, gray, greasy	PC						
68-72 ft Coal							
72-73 ft Shale, gray, greasy							
73-75 ft Coal			70				
75-102 ft Shale, dark-gray to gray, greasy, silty							

LITHOLOGY	Strip Log	Depth		Geophysical Logs			
		Ft	m	Gamma	Sp	Res	Den
102-106 ft Coal							
106-108 ft Shale, gray, greasy, silty							
108-113 ft Coal							
113-119 ft Shale, gray, greasy, silty		250	80				
119-122 ft Shale, brown to gray, coaly, carbonaceous							
122-130 ft Shale, gray, greasy, silty							
130-133 ft Shale, dark-gray, hard, silty			90				
133-136 ft Sandstone, gray, very fine grained, shaly		300					
136-137 ft Shale, brown, carbonaceous							
137-148 ft Shale, gray, greasy, silty			100				
148-153 ft Shale, gray to black, carbon- aceous, sandy, coaly							
153-156 ft Shale, gray, greasy, silty		350	110				
156-158 ft Shale, brown, carbonaceous, sandy							
158-164 ft Sandstone, salt-and-pepper gray, very fine grained, shaly			120				
164-175 ft Shale, gray, silty, hard							
175-176 ft Shale, brown, carbonaceous, silty		400					
176-179 ft Siltstone, salt-and-pepper gray, shaly			130				
179-182 ft Shale, gray, greasy, silty; mixed with brown, carbonaceous, sandy shale			140				
182-184 ft Shale, brown, carbonaceous, sandy		450					
184-190 ft Coal							
190-192 ft Shale, brown, carbonaceous			150				
192-194 ft Shale, gray, greasy, silty							
194-196 ft Coal		500					
196-198 ft Shale, brown, carbonaceous			160				
198-205 ft Sandstone, salt-and-pepper gray, very fine grained, shaly (Pictured Cliffs)			170				
		550					
			180				
		600	190				

# DRILL HOLE LOGS

Location Number DB A-13 Date Logged 11-27-78 Surface Elevation (ft) 5993.7

County & State San Juan County, N. M. Location NE $\frac{1}{4}$  Sec. 10, T. 23 N., R. 13 W.

Map Tanner Lake, N. M. Drilled depth (ft) 249 Logged depth (ft) 249

Cored depth (ft) \_\_\_\_\_ Cored: ☐ Yes ☒ No Geologists: R. Jentgen

Drilling medium: ☐ Air ☐ Water ☒ Foam ☐ Mud Logger: Water Resources Division

**GEOPHYSICAL LOGS:** Albuquerque, N. M.

Spontaneous potential (sp): Scale 100 mv/in. Logging speed 20 fpm

Resistivity (Res): Scale 20 ohms/in. Logging speed 20 fpm

Gamma (G): Scale 100 cps/in. Logging speed 20 fpm

Density (Den): Scale 5000 cps/in. Logging speed 20 fpm

Neutron (Neu): Scale \_\_\_\_\_ Logging speed \_\_\_\_\_ fpm

LITHOLOGY	Strip Log	Depth		Geophysical Logs			
		Ft	m	Gamma	Sp	Res	Den
0-18 ft Sand, tan, fine-grained, unconsolidated		0	0				
18-22 ft Shale, tan, silty							
22-25 ft Sandstone, tan, very fine grained to fine-grained, shaly, silty			10				
25-49 ft Shale, yellow-gray and yellow-brown, silty; occasional carbonaceous streaks less than 0.25 ft thick		50					
49-53 ft Coal, brownish-black, soft and weathered			20				
53-55 ft Shale, brownish-gray, soft, silty		100	30				
55-68 ft Shale, gray, greasy							
68-73 ft Shale, blue-gray, hard, brittle							
73-79 ft Shale, gray, greasy, sandy, very fine grained			40				
79-81 ft Siltstone, light-gray, hard							
81-84 ft Shale, light-gray, very fine grained, sandy, silty, slightly carbonaceous		150	50				
84-86 ft Coal							
86-88 ft Shale, black, coaly							
88-90 ft Coal			60				
90-91 ft Shale, dark-brown, carbonaceous		200					
91-100 ft Shale, gray, greasy; silty and hard, brittle alternating							
100-101 ft Shale, brown, silty, carbonaceous			70				



LITHOLOGY	Strip Log	Depth		Geophysical Logs			
		Ft	m	Gamma	Sp	Res	Den
101-107 ft Sandstone, salt-and-pepper gray, very fine grained, shaly	PC						
107-120 ft Shale, gray, hard, brittle							
120-133 ft Coal		250	80				
133-150 ft Shale, gray, greasy, silty							
150-152 ft Coal							
152-164 ft Shale, gray, greasy, silty							
164-166 ft Coal			90				
166-175 ft Shale, gray							
175-177 ft Siltstone, salt-and-pepper gray, brittle		300					
177-193 ft Sandstone, salt-and-pepper gray, very fine grained, shaly, coaly at top			100				
193-195 ft Shale, dark-gray, hard							
195-197 ft Shale, yellow-brown, bright yellow stain or jointing		350	110				
197-204 ft Sandstone, salt-and-pepper gray, very fine grained, soft, shaly							
204-219 ft Coal			120				
219-240 ft Shale and sandstone, light-gray shale and salt-and-pepper gray sandstone, very fine grained, soft, shaly (Pictured Cliffs)		400					
			130				
			140				
		450					
			150				
		500					
			160				
			170				
		550					
			180				
		600					
			190				

# DRILL HOLE LOGS

Location Number DB A-14 Date Logged 11-28-78 Surface Elevation (ft) 5971.9

County & State San Juan County, N. M. Location NW 1/4 Sec. 11, T. 23 N., R. 13 W.

Map Tanner Lake, N. M. Drilled depth (ft) 225 Logged depth (ft) 222

Cored depth (ft) \_\_\_\_\_ Cored: ☐ Yes ☒ No Geologists: D. Umshler

Drilling medium: ☐ Air ☐ Water ☒ Foam ☐ Mud Logger: Water Resources Divisor

## GEOPHYSICAL LOGS:

Albuquerque, N. M.

Spontaneous potential (sp): Scale 400 mv/in. Logging speed 20 fpm

Resistivity (Res): Scale 50 ohms/in. Logging speed 20 fpm

Gamma (G): Scale 100 cps/in. Logging speed 20 fpm

Density (Den): Scale 5000 cps/in. Logging speed 20 fpm

Neutron (Neu): Scale \_\_\_\_\_ Logging speed \_\_\_\_\_ fpm

LITHOLOGY	Strip Log	Depth		Geophysical Logs			
		Ft	m	Gamma	Sp	Res	Den
0-3 ft Shale, light-gray		0	0				
3-15 ft Sandstone, light-gray, fine-grained, shaly, soft							
15-35 ft Sandstone, orange-brown, fine-grained			10				
35-60 ft Shale, gray							
60-63 ft Coal, black, very hard, silty		50					
63-73 ft Shale, medium-gray to dark-gray							
73-76 ft Coal, black, very shaly, soft		20					
76-90 ft Shale, gray, silty							
90-97 ft Shale, dark-gray, silty							
97-103 ft Coal, black							
103-125 ft Shale, gray, soft		100	30				
125-142 ft Coal, black							
142-147 ft Clay, gray; shale, black, carbonaceous, silty		40					
147-160 ft Sandstone, light-gray, fine-grained to medium-grained		150					
160-170 ft Shale, gray			50				
170-182 ft Siderite, light-brown, very fine grained							
182-192 ft Shale, gray							
192-207 ft Coal, black		200	60				
207-209 ft Shale, dark-gray							
209-225 ft Sandstone, salt-and-pepper gray, medium-grained to coarse-grained (Pictured Cliffs)	PC		70				

# DRILL HOLE LOGS

Location Number DB A-15 Date Logged 11-28-78 Surface Elevation (ft) 6029.5

County & State San Juan County, N. M. Location NW $\frac{1}{4}$  Sec. 1, T. 23 N., R. 13 W.

Map Alamo Mesa West, N. M. Drilled depth (ft) 425 Logged depth (ft) 414

Cored depth (ft) 295 Cored: ☒ Yes ☐ No Geologists: R. Jentgen

Drilling medium: ☐ Air ☐ Water ☒ Foam ☐ Mud Logger: Water Resources Divisio

GEOPHYSICAL LOGS: Albuquerque, N. M.

Spontaneous potential (sp): Scale 100 mv/in. Logging speed 20 fpr

Resistivity (Res): Scale 50 ohms/in. Logging speed 20 fpr

Gamma (G): Scale 100 cps/in. Logging speed 20 fpr

Density (Den): Scale 5000 cps/in. Logging speed 20 fpm

Neutron (Neu): Scale \_\_\_\_\_ Logging speed \_\_\_\_\_ fpm

LITHOLOGY	Strip Log	Depth		Geophysical Logs			
		Ft	m	Gamma	Sp	Res	Den
0-10 ft Sandstone, tan, fine-grained to medium-grained; unconsolidated alluvium		0	0				
10-15 ft Sandstone, white, medium-grained; unconsolidated alluvium			10				
15-20 ft Sandstone, tan, coarse-grained; unconsolidated alluvium		50					
20-35 ft Shale, brown, sandy			20				
35-45 ft Shale, brown, silty							
45-55 ft Shale, gray, greasy, silty							
55-60 ft Shale, gray, silty							
60-85 ft Sandstone, light-gray, very fine grained, silty, shaly		100	30				
85-105 ft Sandstone, gray, very fine grained, silty, shaly							
105-106 ft Shale, brown, carbonaceous			40				
106-115 ft Sandstone, gray, very fine grained, silty, shaly							
115-125 ft Shale, gray, silty		150					
125-150 ft Sandstone, white, very fine grained, silty, shaly			50				
150-155 ft Shale, brown, carbonaceous							
155-165 ft Shale, white, silty; very fine grained sand			60				
165-168 ft Shale, brown, carbonaceous		200					
168-190 ft Shale, gray, silty; very fine grained sand							
190-193 ft Coal, black, shaly, dirty			70				

LITHOLOGY	Strip Log	Depth		Geophysical Logs			
		Ft	m	Gamma	Sp	Res	Den
193-194 ft Shale, brown, carbonaceous							
194-198 ft Coal, black, shaly, dirty							
198-225 ft Shale, dark-gray, silty, sandy							
225-231 ft Mixture of coal and carbonaceous shale		250	80				
231-235 ft Shale, light-gray, silty, sandy							
235-265 ft Sandstone, salt-and-pepper gray, very fine grained, silty, shaly			90				
265-275 ft Coal							
275-279 ft Sandstone, brown, very fine grained, shaly		300					
279-280 ft Shale, gray, silty			100				
280-390 ft No returns (Pictured Cliffs-374 ft)							
		350	110				
390-410 ft Shale, greenish-gray, silty	PC		120				
		400					
410-425 ft Sandstone, salt-and-pepper gray, very fine grained, shaly			130				
			140				
		450					
			150				
		500	160				
			170				
		550					
			180				
		600	190				

# Description of core from A-15

Total depth of hole (T.D.): 425.00 ft

Total thickness of coring: 52.40 ft

<u>Lithologic description</u>	<u>Feet</u>	
	<u>From</u>	<u>To</u>
<u>Interval 1</u> depth--190.00 - 200.00 ft		
Siltstone, gray; fragments of very fine grained sandstone, coal, clay balls, and carbonaceous shale as much as 30 mm in diam. . . . .	190.00	193.80
Coal, black, dull, clean, laminated . . . . .	193.80	194.60
Coal, black, shaly, laminated . . . . .	194.60	195.10
Siltstone, dark-gray, carbonaceous . . . . .	195.10	195.80
Siltstone, dark-gray; coal fragments . . . . .	195.80	197.70
Coal, black, dull, laminated . . . . .	197.70	198.20
Coal, black . . . . .	198.20	199.45
Coal, grayish-black; 45 percent shell fragments . . . . .	199.45	199.50
Coal, black . . . . .	199.50	199.70
Siltstone, gray; coal fragments . . . . .	199.70	199.80
Coal, black . . . . .	199.80	200.00
Thickness of interval = 10.00 ft		
Thickness of coal in interval = 3.50 ft		
<u>Interval 2</u> depth--248.00 - 257.40 ft		
Siltstone, gray; coal fragments . . . . .	248.00	248.85
Sandstone, calcareous, very fine grained, light-gray; gypsum veins; calcareous cement; coal fragments . . . . .	248.85	249.95
Siderite, light-brown, very hard . . . . .	249.95	250.15
Sandstone, very fine grained, light-gray; contains some coal fragments; very thin siltstone layers as much as 2 mm thick . . . . .	250.15	253.50
Siltstone, gray; large coal fragments; lumps of carbonaceous siltstone . . . . .	253.50	254.80
Sandstone, calcareous, very fine grained, light-gray; some very thin siltstone layers as much as 5 mm thick; coal fragments . . . . .	254.80	257.20
Siltstone, gray; small coal fragments . . . . .	257.20	257.40
Thickness of interval = 9.40 ft		
Thickness of coal in interval = 0.00 ft		

Description of core from A-15 — continued

<u>Lithologic description</u>	<u>Feet</u>	
	<u>From</u>	<u>To</u>
<u>Interval 3</u> depth—262.00 - 295.00 ft		
Coal, black, dull, resinous, laminated . . . . .	262.00	265.90
Siltstone, carbonaceous, gray; thinly laminated with coal as much as 1 mm thick . . . . .	265.90	269.10
Coal, grayish-black, thinly laminated with carbonaceous siltstone as much as 1 mm thick . . . . .	269.10	269.55
Coal, black, dull, laminated, clean . . . . .	269.55	269.80
Coal, black, dull; large siltstone fragments . . . . .	269.80	270.30
Coal, black, dull, clean, hard . . . . .	270.30	270.60
Coal, black, laminated; layer of gypsum at 271.60 ft, 2 mm thick . . . . .	270.60	272.50
Missing interval . . . . .	272.50	273.00
Coal, black, laminated . . . . .	273.00	273.70
Tonsteins, light-brown; layer 15 mm thick . . . . .	273.70	273.75
Coal, black, laminated, clean . . . . .	273.75	275.90
Coal, black, laminated, dull, clean . . . . .	275.90	276.55
Siltstone, gray; coal fragments . . . . .	276.55	277.70
Siltstone, carbonaceous, dark-gray; as much as 30 percent coal . . . . .	277.70	278.05
Coal, black, laminated, as much as 5 percent siltstone fragments . . . . .	278.05	279.40
Tonsteins, light-brown . . . . .	279.40	279.45
Coal, black, laminated, clean; tonsteins layer at 280.70 ft, 3 mm thick . . . . .	279.45	282.55
Tonsteins, light-brown; curved stacks of kaolinite vermicules . . . . .	282.55	282.65
Coal, black, dull, hard . . . . .	282.65	282.95
Coal, black, laminated, very brittle . . . . .	282.95	283.45
Missing interval . . . . .	283.45	284.00
Coal, black, laminated . . . . .	284.00	284.35
Coal, black; as much as 25 percent siltstone . . . . .	284.35	284.75
Siltstone, gray; coal layers every 1 mm, 1 mm thick . . .	284.75	284.85
Coal, black; as much as 40 percent siltstone . . . . .	284.85	284.95
Siltstone, gray; coal layers, 1 mm thick; coal fragments . . . . .	284.95	285.00

Description of core from A-15 -- continued

	<u>Feet</u>	
<u>Lithologic description</u>	<u>From</u>	<u>To</u>
Coal, black, laminated; siltstone fragments as much as 8 mm in diam. . . . .	285.00	285.80
Siltstone, gray; coal fragments as much as 3 mm in diam. . . . .	285.80	286.30
Clay-shale, light-gray; as much as 5 percent coal fragments . . . . .	286.30	286.45
Shale, carbonaceous, gray, fissile; coal fragments as much as 10 mm in diam. . . . .	286.45	286.55
Clay-shale, light-gray; as much as 5 percent coal fragments . . . . .	286.55	286.65
Coal, black, laminated . . . . .	286.65	286.80
Coal, black, hard; littered with small shale fragments as much as 1 mm in diam. . . . .	286.80	286.95
Siltstone, carbonaceous, gray; 10 percent coal fragments . . . . .	286.95	287.00
Clay-shale, light-gray; as much as 5 percent coal fragments . . . . .	287.00	287.10
Coal, black, laminated, clean; siltstone layers at 288.35 ft, 288.40 ft, and 288.45 ft as much as 3 mm thick . . . . .	287.10	288.55
Siltstone, carbonaceous, dark-gray; 30 percent coal . . .	288.55	288.65
Siltstone, gray; 10 percent coal . . . . .	288.65	288.70
Coal, black, laminated . . . . .	288.70	289.10
Siltstone, carbonaceous, dark-gray; 40 percent coal . . .	289.10	289.50
Coal, black, laminated; 10 percent siltstone . . . . .	289.50	290.25
Coal, black, hard; 5 percent siltstone . . . . .	290.25	290.85
Coal, black, laminated . . . . .	290.85	292.00
Siltstone, gray; thin coal layers as much as 2 mm thick . . . . .	292.00	292.40
Siltstone, carbonaceous, blackish-dark gray; 40 percent coal . . . . .	292.40	292.50
Coal, black, laminated . . . . .	292.50	292.80
Siltstone, carbonaceous, dark-gray; 30 percent coal . . .	292.80	293.00
Siltstone, dark-gray; 5 percent coal . . . . .	293.00	294.10
Siltstone, gray; coal fragments . . . . .	294.10	294.50
Missing interval . . . . .	294.50	295.00
Thickness of interval = 33.00 ft		
Thickness of coal in interval = 22.65 ft		

# DRILL HOLE LOGS

Location Number DB A-16 Date Logged 1-26-79 Surface Elevation (ft) 5910.4

County & State San Juan County, N. M. Location NE $\frac{1}{4}$  Sec. 1, T. 23 N., R. 13 W.

Map Alamo Mesa West, N. M. Drilled depth (ft) 260 Logged depth (ft) 260

Cored depth (ft) \_\_\_\_\_ Cored: ☐ Yes ☒ No Geologists: R. Jentgen

Drilling medium: ☐ Air ☐ Water ☒ Foam ☐ Mud Logger: Conservation Division

## GEOPHYSICAL LOGS:

Casper, Wyoming

Spontaneous potential (sp): Scale 50 mv/in. Logging speed 16-17 fpm

Resistivity (Res): Scale 50 ohms/in. Logging speed 16-17 fpm

Gamma (G): Scale 10 cps/in. \* Logging speed 16-17 fpm



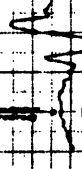


Density (Den): Scale \_\_\_\_\_ Logging speed \_\_\_\_\_ fpm

Neutron (Neu): Scale \_\_\_\_\_ Logging speed \_\_\_\_\_ fpm

\* Subtract four (4) feet from natural gamma reading for correct vertical scale.

LITHOLOGY	Strip Log	Depth *		Geophysical Logs			
		Ft	m	Gamma	Sp	Res	Den
0-15 ft Shale, tan, silty		0	0				
15-17 ft Siltstone, tan, shaly							
17-86 ft Sandstone, light-gray, very fine grained, silty, shaly		10					
		50					
		20					
86-88 ft Coal							
88-94 ft Shale, dark-gray, carbonaceous, silty		100	30				
94-100 ft Shale, gray, silty; carbonaceous streaks less than 13 mm thick							
100-150 ft Siltstone, brownish-gray, shaly		40					
		150	50				
150-170 ft Coal							
170-175 ft Shale, brownish-gray, silty							
175-197 ft Sandstone, salt-and-pepper light gray, very fine grained, shaly		200	60				
197-200 ft Coal							
200-220 ft Sandstone, light-gray to salt-and-pepper gray, very fine grained, shaly, soft							
		70					



LITHOLOGY	Strip Log	Depth		Geophysical Logs			
		Ft	m	Gamma	Sp	Res	Den
220-238 ft Coal	 PC						
238-240 ft Shale, dark-brown, carbonaceous							
240-260 ft Sandstone, white grading to light-gray, very fine grained, soft, shaly (Pictured Cliffs)		250	80				
			90				
		300					
			100				
		350	110				
			120				
		400	130				
			140				
		450	150				
			160				
		500	170				
			180				
		550	190				
		600					

# DRILL HOLE LOGS

Location Number DB A-17 Date Logged 11-29-78 Surface Elevation (ft) 6015.0

County & State San Juan County, N. M. Location NW<sup>1</sup> Sec. 1, T. 23 N., R. 13 W.

Map Alamo Mesa West, N. M. Drilled depth (ft) 400 Logged depth (ft) 393

Cored depth (ft) \_\_\_\_\_ Cored: ☐ Yes ☒ No Geologists: R. Jentgen

Drilling medium: ☐ Air ☐ Water ☒ Foam ☐ Mud Logger: Water Resources Division

## GEOPHYSICAL LOGS:

Albuquerque, N. M.

Spontaneous potential (sp): Scale 200 mv/in. Logging speed 20 fpm

Resistivity (Res): Scale 50 ohms/in. Logging speed 20 fpm

Gamma (G): Scale 100 cps/in. Logging speed 20 fpm

Density (Den): Scale 5000 cps/in. Logging speed 20 fpm

Neutron (Neu): Scale \_\_\_\_\_ Logging speed \_\_\_\_\_ fpm

LITHOLOGY	Strip Log	Depth		Geophysical Logs			
		Ft	m	Gamma	Sp	Res	Den
0-30 ft Sand, tan, fine-grained, unconsolidated		0	0				
30-35 ft Sandstone, light-brown, very fine grained, shaly		10					
35-50 ft Shale, light-gray, hard, sandy		50					
50-66 ft Shale, gray, silty		20					
66-68 ft Coal		30					
68-125 ft Shale, gray, silty		100					
125-128 ft Shale, dark-brown, carbonaceous		40					
128-168 ft Shale, gray, silty		150					
168-170 ft Shale, dark-brown, carbonaceous		50					
170-180 ft Shale, gray, silty		60					
180-190 ft Shale, dark-brown, carbonaceous, coaly		200					
190-225 ft Shale, dark-gray, silty		70					

LITHOLOGY	Strip Log	Depth		Geophysical Logs			
		Ft	m	Gamma	Sp	Res	Den
225-228 ft Coal							
228-230 ft Shale, dark-gray, carbonaceous							
230-238 ft Coal							
238-260 ft Shale, dark-brown, carbonaceous, sandy, coaly		250	80				
260-295 ft Siltstone, salt-and-pepper gray, shaly, hard							
295-315 ft Shale, gray, greasy			90				
315-325 ft Coal		300					
325-340 ft Siltstone, salt-and-pepper gray to brown, hard			100				
340-350 ft Sandstone, salt-and-pepper gray, very fine grained, shaly (Pictured Cliffs)	PC						
350-355 ft Coal		350	110				
355-370 ft Sandstone, salt-and-pepper gray, very fine grained, very hard							
370-372 ft Coal			120				
372-390 ft Sandstone, salt-and-pepper gray, very fine grained, shaly, soft		400					
390-400 ft Shale, dark-gray			130				
			140				
		450					
			150				
		500					
			160				
			170				
		550					
			180				
		600					
			190				

# DRILL HOLE LOGS

Location Number DB A-18 Date Logged 1-26-79 Surface Elevation (ft) 5904.6

County & State San Juan County, N. M. Location SE 1/4 Sec. 1, T. 23 N., R. 13 W.

Map Alamo Mesa West, N. M. Drilled depth (ft) 260 Logged depth (ft) 260

Cored depth (ft) \_\_\_\_\_ Cored: ☐ Yes ☒ No Geologists: R. Jentgen

Drilling medium: ☐ Air ☐ Water ☒ Foam ☐ Mud Logger: Conservation Division

## GEOPHYSICAL LOGS:

Casper, Wyoming

Spontaneous potential (sp): Scale 50 mv/in. Logging speed 16-17 fpm

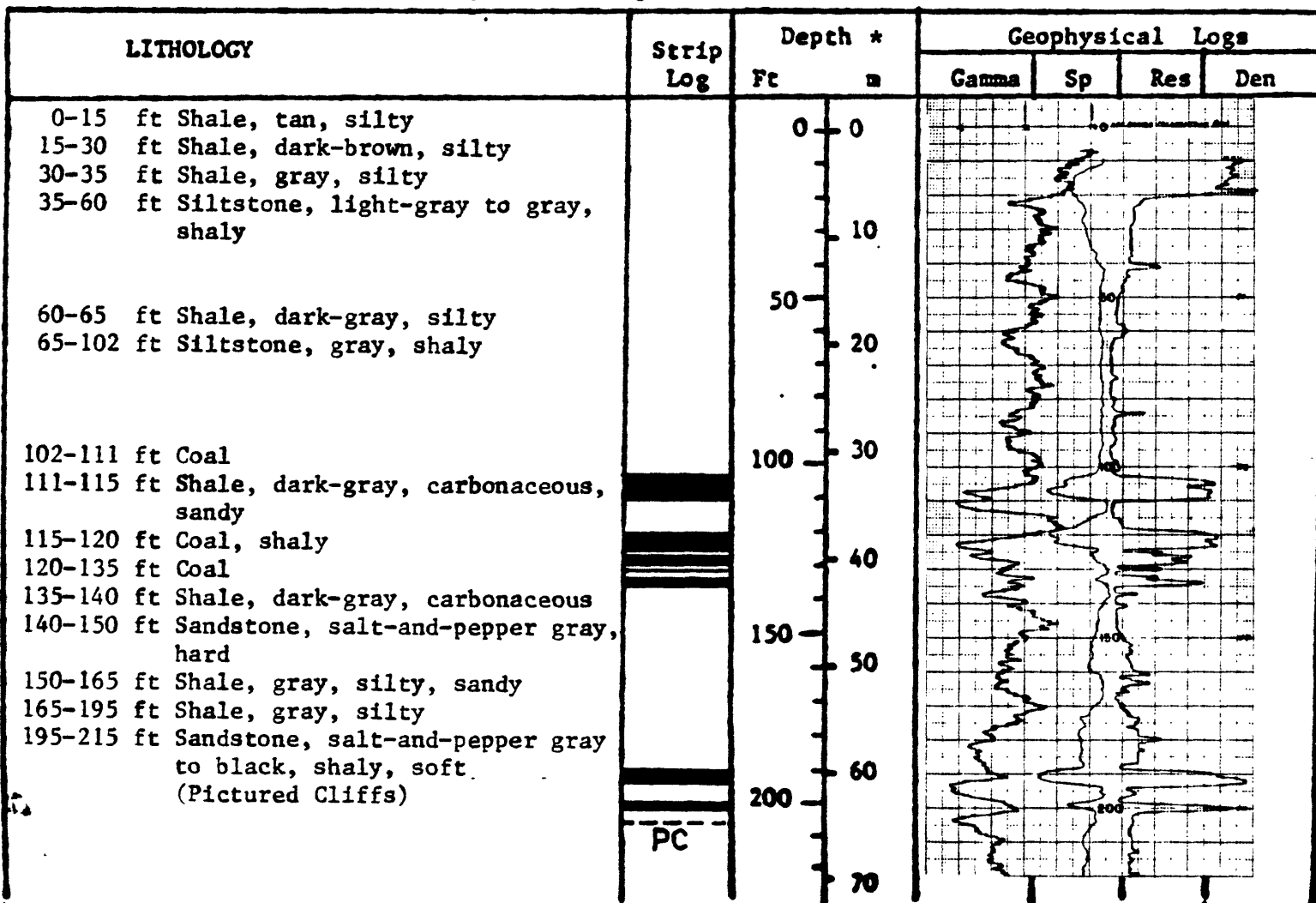
Resistivity (Res): Scale 20 ohms/in. Logging speed 16-17 fpm

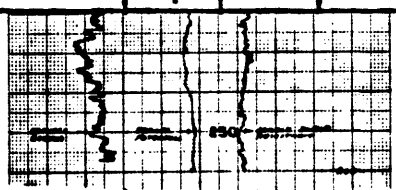
Gamma (G): Scale 10 cps/in. \* Logging speed 16-17 fpm

Density (Den): Scale \_\_\_\_\_ Logging speed \_\_\_\_\_ fpm

Neutron (Neu): Scale \_\_\_\_\_ Logging speed \_\_\_\_\_ fpm

\* Subtract four (4) feet from natural gamma reading for correct vertical scale.



LITHOLOGY	Strip Log	Depth		Geophysical Logs			
		Ft	m	Gamma	Sp	Res	Den
215-250 ft Shale, light-gray, silty, very bentonitic							
		250	80				
			90				
		300					
			100				
		350	110				
			120				
		400					
			130				
			140				
		450					
			150				
		500	160				
			170				
		550					
			180				
		600	190				

# DRILL HOLE LOGS

Location Number DB A-19 Date Logged 1-30-79 Surface Elevation (ft) 5885.3

County & State San Juan County, N. M. Location SW<sub>4</sub> Sec. 7, T. 23 N., R. 12 W.

Map Tanner Lake, N. M. Drilled depth (ft) 120 Logged depth (ft) 120

Cored depth (ft) \_\_\_\_\_ Cored: ☐ Yes ☒ No Geologists: R. Jentgen

Drilling medium: ☐ Air ☐ Water ☒ Foam ☐ Mud Logger: Conservation Division

GEOPHYSICAL LOGS: Casper, Wyoming

Spontaneous potential (sp): Scale 20 mv/in. Logging speed 18 fpm

Resistivity (Res): Scale 20 ohms/in. Logging speed 18 fpm

Gamma (G): Scale 10 cps/in. \* Logging speed 18 fpm

Density (Den): Scale \_\_\_\_\_ Logging speed \_\_\_\_\_ fpm

Neutron (Neu): Scale \_\_\_\_\_ Logging speed \_\_\_\_\_ fpm

\* Subtract four (4) feet from natural gamma reading for correct vertical scale.

LITHOLOGY	Strip Log	Depth *		Geophysical Logs			
		Ft	m	Gamma	Sp	Res	Den
0-10 ft Sand, tan, very fine grained, unconsolidated		0	0				
10-25 ft Sand, dark-brown, very fine grained, carbonaceous, shaly							
25-40 ft Sand, light-brown, medium-grained to fine-grained		10					
40-45 ft Sand, brown, coarse-grained to medium-grained, poorly consolidated		50					
45-60 ft Sand, brown, very fine grained, very clayey (quicksand)	PC	20					
60-65 ft Shale, gray, silty							
65-66 ft Coal		100	30				
66-85 ft Shale, gray, silty							
85-120 ft Sandstone, light-gray, very fine grained, shaly, soft (Pictured Cliffs)		40					
		150	50				
		200	60				
		70					

# DRILL HOLE LOGS

Location Number DB A-20 Date Logged 1-31-79 Surface Elevation (ft) 5894.1

County & State San Juan County, N. M. Location SE $\frac{1}{4}$  Sec. 7, T. 23 N., R. 12 W.

Map Tanner Lake, N. M. Drilled depth (ft) 140 Logged depth (ft) 140

Cored depth (ft) \_\_\_\_\_ Cored: ☐ Yes ☒ No Geologists: R. Jentgen

Drilling medium: ☐ Air ☐ Water ☒ Foam ☐ Mud Logger: Conservation Division

## GEOPHYSICAL LOGS:

Casper, Wyoming

Spontaneous potential (sp): Scale 20 mv/in. Logging speed 16-17 fpm

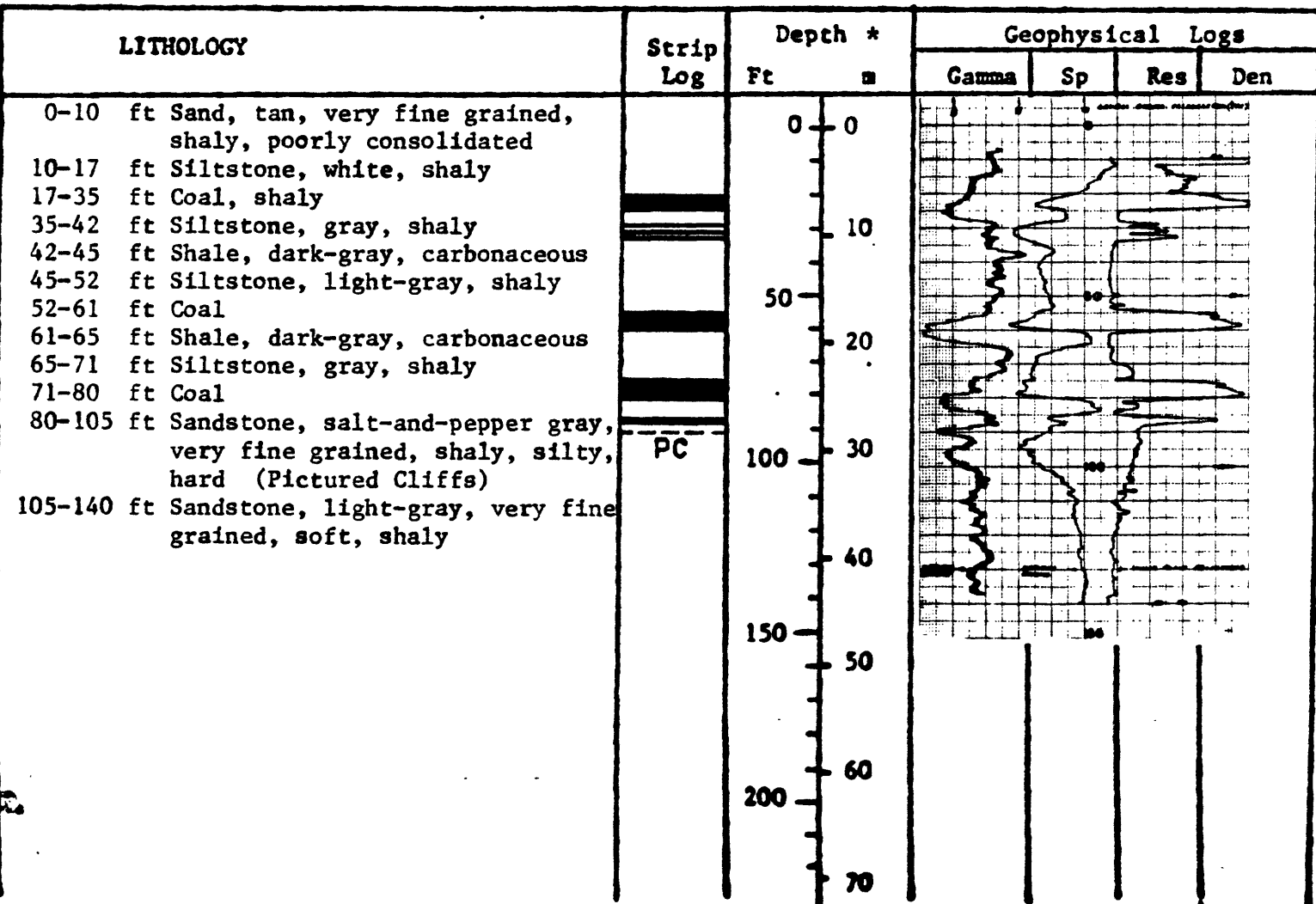
Resistivity (Res): Scale 20 ohms/in. Logging speed 16-17 fpm

Gamma (G): Scale 10 cps/in. \* Logging speed 16-17 fpm

Density (Den): Scale \_\_\_\_\_ Logging speed \_\_\_\_\_ fpm

Neutron (Neu): Scale \_\_\_\_\_ Logging speed \_\_\_\_\_ fpm

\* Subtract four (4) feet from natural gamma reading for correct vertical scale.



# DRILL HOLE LOGS

Location Number DB A-21 Date Logged 1-31-79 Surface Elevation (ft) 5917.3

County & State San Juan County, N. M. Location SW $\frac{1}{4}$  Sec. 8, T. 23 N., R. 12 W.

Map Tanner Lake, N. M. Drilled depth (ft) 160 Logged depth (ft) 160

Cored depth (ft) \_\_\_\_\_ Cored: ☐ Yes ☒ No Geologists: R. Jentgen

Drilling medium: ☐ Air ☐ Water ☒ Foam ☐ Mud Logger: Conservation Division

## GEOPHYSICAL LOGS:

Casper, Wyoming

Spontaneous potential (sp): Scale 50 mv/in. Logging speed 16-17 fpm

Resistivity (Res): Scale 50 ohms/in. Logging speed 16-17 fpm

Gamma (G): Scale 10 cps/in. \* Logging speed 16-17 fpm

Density (Den): Scale \_\_\_\_\_ Logging speed \_\_\_\_\_ fpm

Neutron (Neu): Scale \_\_\_\_\_ Logging speed \_\_\_\_\_ fpm

\* Subtract four (4) feet from natural gamma reading for correct vertical scale.

LITHOLOGY	Strip Log	Depth *		Geophysical Logs			
		Ft	m	Gamma	Sp	Res	Den
0-3 ft Sand, tan, fine-grained, unconsolidated, clayey		0	0				
3-12 ft Shale, black, coaly							
12-22 ft Siltstone, gray, shaly							
22-38 ft Coal		10					
38-53 ft Shale, gray, silty							
53-55 ft Coal							
55-58 ft Siltstone, gray, shaly, hard		50					
58-63 ft Siltstone, brown, carbonaceous, shaly		20					
63-85 ft Siltstone, gray, shaly							
85-93 ft Coal							
93-96 ft Sandstone, salt-and-pepper gray, very fine grained, hard		100	30				
96-110 ft Sandstone, grayish-white, very fine grained, soft, shaly							
110-115 ft Shale, light-gray, sandy, silty		40					
115-118 ft Coal							
118-145 ft Shale, dark-brownish gray, silty	PC	150					
145-155 ft Shale, brownish-gray, very sandy		50					
155-160 ft Sandstone, light-gray, very fine grained, soft, shaly (Pictured Cliffs)							
		60					
		200					
		70					



# DRILL HOLE LOGS

Location Number DB A-22 Date Logged 10-18-78 Surface Elevation (ft) 5917.0

County & State San Juan County, N. M. Location SE $\frac{1}{4}$  Sec. 8, T. 23 N., R. 12 W.

Map Tanner Lake, N. M. Drilled depth (ft) 195 Logged depth (ft) 188

Cored depth (ft) 115 Cored: ☒ Yes ☐ No Geologists: R. Fulton, N. Wingard

Drilling medium: ☐ Air ☐ Water ☒ Foam ☐ Mud Logger: Water Resources Division

## GEOPHYSICAL LOGS:

Albuquerque, N. M.

Spontaneous potential (sp): Scale 100 mv/in. Logging speed 20 fpm

Resistivity (Res): Scale 50 ohms/in. Logging speed 20 fpm

Gamma (G): Scale 100 cps/in. Logging speed 20 fpm

Density (Den): Scale 5000 cps/in. Logging speed 20 fpm

Neutron (Neu): Scale \_\_\_\_\_ Logging speed \_\_\_\_\_ fpm

LITHOLOGY	Strip Log	Depth		Geophysical Logs			
		Ft	m	Gamma	Sp	Res	Den
0-13 ft Sandstone, brown, very fine grained, unconsolidated		0	0				
13-20 ft Sandstone, brown, fine-grained to medium-grained, unconsolidated		10					
20-32 ft Sandstone, brown, coarse-grained, unconsolidated		50					
32-70 ft Sandstone, brown, very coarse grained, unconsolidated		20					
70-80 ft Sandstone, brown, very coarse grained, carbonaceous, conglomerate							
80-115 ft Sandstone, brown, very coarse grained		100	30				
115-155 ft Coal (Probable Pictured Cliffs top picked from geophysical log at 126')	PC	40					
155-170 ft Coal and sand, very fine grained to fine-grained, unconsolidated		150	50				
170-195 ft Coal and sandy clay, gray, very fine grained		200	60				
		70					

Description of core from A-22

Total depth of hole (T.D.): 195.00 ft

Total thickness of coring: 20.00 ft

<u>Lithologic description</u>	<u>Feet</u>	
	<u>From</u>	<u>To</u>
<u>Interval 1</u> depth--95.00 - 115.00 ft		
Mixture of mud, silt, and coal, gray . . . . .	95.00	96.25
Siltstone, carbonaceous, dark-gray; 25 percent coal . . .	96.25	96.80
Coal, black, laminated; siltstone fragments as much as 20 mm in diam. . . . .	96.80	102.70
Shale, carbonaceous, dark-gray, fissile; 40 percent coal . . . . .	102.70	102.90
Siltstone, gray; coal fragments as much as 25 mm in diam. . . . .	102.90	105.70
Shale, carbonaceous, dark-gray, fissile . . . . .	105.70	106.30
Clay-shale, brownish-gray; coal fragments as much as 25 mm in diam. . . . .	106.30	109.10
Coal, black; shale fragments as much as 30 mm in diam. . .	109.10	109.90
Coal, black, shale fragments as much as 10 mm in diam. . .	109.90	113.30
Missing interval . . . . .	113.30	114.00
Siltstone, gray . . . . .	114.00	114.30
Siltstone, dark-gray; coal fragments as much as 30 mm in diam. . . . .	114.30	114.55
Siltstone, gray; coal fragments as much as 5 mm in diam. . . . .	114.55	115.00
Thickness of interval = 20.00 ft		
Thickness of coal in interval = 10.10 ft		

# DRILL HOLE LOGS

Location Number DB A-23 Date Logged 11-06-78 Surface Elevation (ft) 5881.7  
 County & State San Juan County, N. M. Location NW $\frac{1}{4}$  Sec. 9, T. 23 N., R. 12 W.  
 Map Tanner Lake, N. M. Drilled depth (ft) 255 Logged depth (ft) 253  
 Cored depth (ft) \_\_\_\_\_ Cored: ☐ Yes ☒ No Geologists: P. Lambert, R. Jentgen  
 Drilling medium: ☐ Air ☐ Water ☒ Foam ☐ Mud Logger: Water Resources Division

## GEOPHYSICAL LOGS:

Albuquerque, N. M.

Spontaneous potential (sp): Scale 100 mv/in. Logging speed 20 fpr  
 Resistivity (Res): Scale 20 ohms/in. Logging speed 20 fpr  
 Gamma (G): Scale 100 cps/in. Logging speed 20 fpr  
 Density (Den): Scale 5000 cps/in. Logging speed 20 fpr  
 Neutron (Neu): Scale \_\_\_\_\_ Logging speed \_\_\_\_\_ fpr

LITHOLOGY	Strip Log	Depth		Geophysical Logs			
		Ft	m	Gamma	Sp	Res	Den
0-13 ft Sand, tan, medium grained to very coarse grained, unconsolidated		0	0				
13-19 ft Shale, brown, silty							
19-20 ft Shale, dark-brown, sandy, carbonaceous		10					
20-21 ft Sandstone, white, very fine grained, soft, shaly							
21-22 ft Sandstone, salt-and-pepper gray, very fine grained, hard		50					
22-24 ft Shale, gray to brown		20					
24-25 ft Sandstone, gray, very fine grained, silty							
25-27 ft Shale, gray to yellow, silty		100	30				
27-31 ft Shale, gray							
31-35 ft Coal							
35-38 ft Shale, gray							
38-39 ft Shale, light-gray, silty		40					
39-41 ft Coal							
41-53 ft Shale, alternating brown and gray; brown is carbonaceous, gray is silty		150	50				
53-56 ft Shale, light-gray, greasy							
56-59 ft Shale, light-gray, sandy							
59-62 ft Shale, light-gray, silty							
62-64 ft Sandstone, light-gray, very fine grained, shaly	PC	200	60				
64-66 ft Shale, light-gray; some very fine grained sand							
66-74 ft Shale, light-gray, silty		70					

LITHOLOGY	Strip Log	Depth		Geophysical Logs			
		Ft	m	Gamma	Sp	Res	Den
74-75 ft Shale, gray							
75-76 ft Shale, dark-gray, hard, coaly							
76-83 ft Coal, shaly							
83-85 ft Shale, gray		250	80				
85-87 ft Shale, gray, silty							
87-93 ft Coal, shaly							
93-103 ft Shale, light-gray, very sandy; very fine grained sand			90				
103-104 ft Sandstone, gray, very fine grained, shaly		300					
104-106 ft Shale, gray, sandy							
106-107 ft Sandstone, gray, very fine grained, shaly			100				
107-110 ft Shale, gray; some very fine grained sand; some sandstone streaks			110				
110-112 ft Sandstone, light-gray, very fine grained to fine-grained							
112-118 ft Shale, light-gray; some very fine grained to fine-grained sand; some sandstone streaks			120				
118-119 ft Shale, black, hard, coaly							
119-125 ft Shale, greenish-gray, silty			130				
125-130 ft Shale, gray							
130-131 ft Sandstone, gray, very fine grained			140				
131-136 ft Shale, greenish-gray		450					
136-137 ft Sandstone, gray, very fine grained; some white shale							
137-140 ft Shale, gray, silty; some sandstone streaks			150				
140-145 ft Shale, light-gray; some streaks of very fine grained sand							
145-146 ft Shale, brown, carbonaceous		500	160				
146-152 ft Shale, light-gray, silty, greasy							
152-157 ft Shale, gray to brown, silty							
157-161 ft Shale, gray, silty, sandy; very fine grained sand			170				
161-163 ft Shale, brown, carbonaceous		550					
163-167 ft Coal							
167-168 ft Shale, brown, carbonaceous							
168-175 ft Shale, light-gray, silty, greasy			180				
175-177 ft Sandstone, very fine grained, salt-and-pepper gray, shaly							
177-180 ft Shale, light-gray, silty, greasy			190				
180-181 ft Shale, brown, carbonaceous							
181-187 ft Coal							
187-191 ft Shale, gray, silty, greasy							
191-192 ft Shale, gray, silty; sandy streaks							
192-193 ft Shale, dark-gray, carbonaceous							

Hole No. DB A-23 (continued)

LITHOLOGY	Strip Log	Depth		Geophysical Logs			
		Ft	m	Gamma	Sp	Res	Den
193-194 ft Shale, gray, soft							
194-195 ft Shale, black, coaly							
195-221 ft Shale, light-gray, very sandy, greasy		250	80				
221-241 ft Sandstone, light-gray, very fine grained, shaly, soft (Pictured Cliffs)							
241-242 ft Siderite concretion			90				
242-244 ft Sandstone, light-gray, very fine grained, shaly, soft		300					
244-255 ft Shale, gray, sandy, soft			100				
		350	110				
			120				
		400					
			130				
			140				
		450					
			150				
		500					
			160				
			170				
		550					
			180				
		600	190				

# DRILL HOLE LOGS

Location Number DB A-24 Date Logged 10-11-78 Surface Elevation (ft) 5927.5

County & State San Juan County, N. M. Location SW $\frac{1}{4}$  Sec. 9, T. 23 N., R. 12 W.

Map Tanner Lake, N. M. Drilled depth (ft) 192 Logged depth (ft) 172

Cored depth (ft) \_\_\_\_\_ Cored: ☐ Yes ☒ No Geologists: R. Jentgen

Drilling medium: ☐ Air ☐ Water ☒ Foam ☐ Mud Logger: Water Resources Division

GEOPHYSICAL LOGS: Albuquerque, N. M.

Spontaneous potential (sp): Scale 200 mv/in. Logging speed 20 fpm

Resistivity (Res): Scale 50 ohms/in. Logging speed 20 fpm

Gamma (G): Scale 100 cps/in. Logging speed 20 fpm

Density (Den): Scale 5000 cps/in. Logging speed 20 fpm

Neutron (Neu): Scale \_\_\_\_\_ Logging speed \_\_\_\_\_ fpm

LITHOLOGY	Strip Log	Depth		Geophysical Logs			
		Ft	m	Gamma	Sp	Res	Den
0-10 ft Sand, tan, fine-grained, unconsolidated		0	0				
10-15 ft Shale, dark-brown, soft, silty							
15-19 ft Shale, light-gray, soft, silty							
19-25 ft Sandstone, salt-and-pepper gray, fine-grained to medium-grained; soft with fine clay balls		10					
25-26 ft Sandstone, light-gray, very fine grained, shaly		50					
26-40 ft Shale, dark-brown, carbonaceous; possible barite		20					
40-44 ft Coal							
44-54 ft Shale, gray, carbonaceous, sandy		100	30				
54-55 ft Sandstone, white, very fine grained, very hard, siliceous							
55-58 ft Shale, gray, sandy							
58-60 ft Coal, shaly		40					
60-68 ft Shale, dark-gray, soft	PC						
68-75 ft Shale, light-gray, sandy		150					
75-116 ft No returns		50					
116-118 ft Coal							
118-125 ft Shale, light-gray							
125-130 ft Coal							
130-131 ft Shale, brown, silty, carbonaceous		60					
131-135 ft Shale, light-gray, soft		200					
135-138 ft Shale, light-gray							
138-140 ft Sandstone, light-gray, very fine grained, hard		70					
(Pictured Cliffs)							

LITHOLOGY	Strip Log	Depth		Geophysical Logs			
		Ft	m	Gamma	Sp	Res	Pen
140-144 ft Shale, light-gray							
144-146 ft Sandstone, light-gray, very fine grained to fine-grained							
146-155 ft Shale, light-gray		250	80				
155-157 ft Sandstone, light-brown, very fine grained; siderite cement							
157-160 ft Shale, light-gray							
160-180 ft Sandstone, light-gray, very fine grained; mixed with gray shale			90				
		300					
180-192 ft Sandstone, light-gray, very fine grained to fine-grained			100				
		350	110				
			120				
		400					
			130				
			140				
		450					
			150				
		500					
			160				
			170				
		550					
			180				
		600	190				

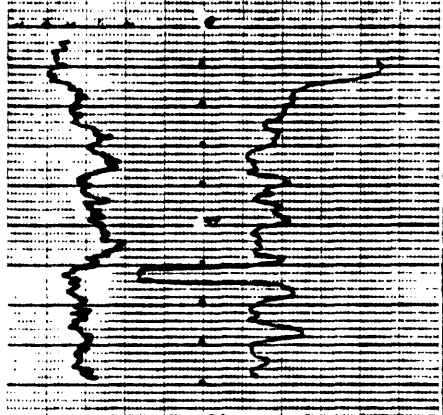
# DRILL HOLE LOGS

Location Number DB A-25 Date Logged 11-09-78 Surface Elevation (ft) 5883.1  
 County & State San Juan County, N. M. Location NW $\frac{1}{4}$  Sec. 18, T. 23 N., R. 12 W.  
 Map Tanner Lake, N. M. Drilled depth (ft) 90 Logged depth (ft) 88  
 Cored depth (ft) \_\_\_\_\_ Cored: ☐ Yes ☒ No Geologists: D. Umshler  
 Drilling medium: ☐ Air ☐ Water ☒ Foam ☐ Mud Logger: Water Resources Division

## GEOPHYSICAL LOGS:

Albuquerque, N. M.

Spontaneous potential (sp): Scale \_\_\_\_\_ Logging speed \_\_\_\_\_ fpr  
 Resistivity (Res): Scale \_\_\_\_\_ Logging speed \_\_\_\_\_ fpr  
 Gamma (G): Scale 100 cps/in. Logging speed 20 fpr  
 Density (Den): Scale 5000 cps/in. Logging speed 20 fpr  
 Neutron (Neu): Scale \_\_\_\_\_ Logging speed \_\_\_\_\_ fpr

LITHOLOGY	Strip Log	Depth		Geophysical Logs			
		Ft	m	Gamma	Sp	Res	Den
0-21 ft Alluvium and sand, gray, fine-grained to medium-grained, unconsolidated		0	0				
21-90 ft Sandstone, light-gray, fine-grained to very fine grained, very shaly, soft (Pictured Cliffs)	PC	10					
		50					
		20					
		100	30				
		40					
		150	50				
		60					
		200	60				
		70					
Remark: Sp and Res logs not run because hole would not hold water.							



# DRILL HOLE LOGS

Location Number DB A-26 Date Logged 10-20-78 Surface Elevation (ft) 5899.9  
 County & State San Juan County, N. M. Location NE $\frac{1}{4}$  Sec. 18, T. 23 N., R. 12 W.  
 Map Tanner Lake, N. M. Drilled depth (ft) 88 Logged depth (ft) 87  
 Cored depth (ft) 53.25 Cored: ☒ Yes ☐ No Geologists: R. Jentgen  
 Drilling medium: ☐ Air ☐ Water ☒ Foam ☐ Mud Logger: Water Resources Division

## GEOPHYSICAL LOGS:

Albuquerque, N. M.

Spontaneous potential (sp): Scale 200 mv/in. Logging speed 20 fpm  
 Resistivity (Res): Scale 50 ohms/in. Logging speed 20 fpm  
 Gamma (G): Scale 100 cps/in. Logging speed 20 fpm  
 Density (Den): Scale 5000 cps/in. Logging speed 20 fpm  
 Neutron (Neu): Scale \_\_\_\_\_ Logging speed \_\_\_\_\_ fpm

LITHOLOGY	Strip Log	Depth		Geophysical Logs			
		Ft	m	Gamma	Sp	Res	Den
0-8 ft Sand, brown, medium-grained, unconsolidated, clayey		0	0				
8-19 ft Sand, brown, coarse-grained, unconsolidated, water-saturated							
19-27 ft Coal; very badly weathered			10				
27-39 ft Shale, light-gray, silty, soft							
39-43 ft Shale, light-gray, sandy, soft		50					
43-45 ft Sandstone, salt-and-pepper light-gray, very fine grained, shaly			20				
45-46 ft Shale, gray, sandy, soft	PC						
46-53 ft Coal							
53-54 ft Shale, grayish-brown, sandy, soft							
54-58 ft Sandstone, salt-and-pepper gray, very fine grained, shaly		100	30				
58-60 ft Shale, gray-brown, sandy, soft							
60-64 ft Coal			40				
64-70 ft Shale, gray-brown, sandy, soft							
70-88 ft Sandstone, salt-and-pepper gray, very fine grained, shaly, soft (Pictured Cliffs)		150	50				
		200	60				
			70				

Description of core from A-26

Total depth of hole (T.D.): 88.00 ft

Total thickness of coring: 14.65 ft

<u>Lithologic description</u>	<u>Feet</u>	
	<u>From</u>	<u>To</u>
<u>Interval 1</u> depth--20.00 - 21.40 ft		
Coal, black, laminated . . . . .	20.00	21.05
Siltstone, gray . . . . .	21.05	21.40
Thickness of interval = 1.40 ft		
Thickness of coal in interval = 1.05 ft		
<u>Interval 2</u> depth--40.00 - 53.25 ft		
Sandstone, calcareous, very fine grained, light-gray; very thin layers of silt . . . . .	40.00	41.20
Siltstone, gray; coal fragments as much as 10 mm in diam. . . . .	41.20	42.60
Siltstone, carbonaceous, dark-gray . . . . .	42.60	42.75
Shale, coaly, black, fissile . . . . .	42.75	43.60
Coal, black, laminated; 2 percent shale . . . . .	43.60	45.40
Siltstone, tan . . . . .	45.40	45.45
Coal, black, laminated; 5 percent shale . . . . .	45.45	46.00
Coal, black, laminated; some vitrain . . . . .	46.00	48.00
Coal, black; shale fragments as much as 35 mm in diam. . . . .	48.00	49.25
Siltstone, carbonaceous, dark-gray . . . . .	49.25	49.75
Siltstone, gray; coal fragments as much as 35 mm in diam. . . . .	49.75	50.20
Sandstone and siltstone, interbedded, very fine grained, gray; thin layers of sand and silt as much as 2 mm thick; coal fragments as much as 20 mm in diam. . . . .	50.20	50.35
Sandstone, very fine grained, light-gray; coal fragments as much as 10 mm in diam., thin layers of interbedded coal 1-2 mm thick . . . . .	50.35	53.25
Thickness of interval = 13.25 ft		
Thickness of coal in interval = 5.60 ft		

# DRILL HOLE LOGS

Location Number DB A-27 Date Logged 10-20-78 Surface Elevation (ft) 5907.0

County & State San Juan County, N. M. Location NW $\frac{1}{4}$  Sec. 17, T. 23 N., R. 12 W.

Map Tanner Lake, N. M. Drilled depth (ft) 103 Logged depth (ft) 86

Cored depth (ft) \_\_\_\_\_ Cored: ☐ Yes ☒ No Geologists: N. Wingard

Drilling medium: ☐ Air ☐ Water ☒ Foam ☐ Mud Logger: Water Resources Division

GEOPHYSICAL LOGS: Albuquerque, N. M.

Spontaneous potential (sp): Scale 200 mv/in. Logging speed 20 fpm

Resistivity (Res): Scale 50 ohms/in. Logging speed 20 fpm

Gamma (G): Scale 100 cps/in. Logging speed 20 fpm

Density (Den): Scale 5000 cps/in. Logging speed 20 fpm

Neutron (Neu): Scale \_\_\_\_\_ Logging speed \_\_\_\_\_ fpm

LITHOLOGY	Strip Log	Depth		Geophysical Logs			
		Ft	m	Gamma	Sp	Res	Den
0-9 ft Shale, dark-brown		0	0				
9-15 ft Shale, light-brown, silty							
15-22 ft Coal							
22-25 ft Shale, light-brown, silty							
25-26 ft Shale, gray, sandy		10					
26-28 ft Sandstone, gray, fine-grained, well-sorted							
28-30 ft Sandstone, gray, silty, carbonaceous	PC	50					
30-32 ft Sandstone, gray, fine-grained, well-sorted		20					
32-33 ft Shale and sandstone, brown and gray		100	30				
33-35 ft Sandstone, gray, medium-grained							
35-36 ft Sandstone, gray, fine-grained, friable, silty							
36-37 ft Sandstone, gray, medium-grained, hard		40					
37-38 ft Sandstone, gray, fine-grained, silty, friable		150					
38-38.5 ft Sandstone, light-brown, fine-grained, silty, very friable		50					
38.5-41 ft Shale, gray							
41-42 ft Sandstone, gray, fine-grained		60					
42-49 ft Coal		200					
49-53 ft Shale, dark-brown, carbonaceous							
53-58 ft Shale, gray, silty							
58-70 ft Shale, light-gray, silty, sandy, very soft		70					

LITHOLOGY	Strip Log	Depth		Geophysical Logs			
		Ft	m	Gamma	Sp	Res	Den
70-80 ft Sandstone, light-gray, fine-grained, silty, shaly (Pictured Cliffs)							
80-83 ft Shale, gray, silty		250	80				
83-87 ft Mixture of sandstone and shale, light-gray, fine-grained, silty							
87-90 ft Mixture of sandstone, shale, and coal; shale is carbonaceous			90				
90-102 ft Sandstone, light-gray, fine-grained to very fine grained, soft, shaly		300					
102-103 ft Sandstone, light-gray, fine-grained, hard, shaly; contains some greenish-gray shale			100				
		350	110				
			120				
		400					
			130				
			140				
		450					
			150				
		500					
			160				
			170				
		550					
			180				
		600	190				

# DRILL HOLE LOGS

Location Number DB A-28 Date Logged 10-11-78 Surface Elevation (ft) 5934.0

County & State San Juan County, N. M. Location NE<sup>1</sup> Sec. 17, T. 23 N., R. 12 W.

Map Tanner Lake, N. M. Drilled depth (ft) 135 Logged depth (ft) 133

Cored depth (ft) \_\_\_\_\_ Cored: ☐ Yes ☒ No Geologists: D. Umshler

Drilling medium: ☐ Air ☐ Water ☒ Foam ☐ Mud Logger: Water Resources Divisio

GEOPHYSICAL LOGS: Albuquerque, N. M.

Spontaneous potential (sp): Scale 200 mv/in. Logging speed 20 fpm

Resistivity (Res): Scale 50 ohms/in. Logging speed 20 fpm

Gamma (G): Scale 100 cps/in. Logging speed 20 fpm

Density (Den): Scale 5000 cps/in. Logging speed 20 fpm

Neutron (Neu): Scale \_\_\_\_\_ Logging speed \_\_\_\_\_ fpm

LITHOLOGY	Strip Log	Depth		Geophysical Logs			
		Ft	m	Gamma	Sp	Res	Den
0-10 ft Sand, light-brown, fine-grained, unconsolidated		0	0				
10-20 ft Shale, dark-gray							
20-30 ft Shale, black, carbonaceous							
30-40 ft Shale, greenish-brown		10					
40-62 ft Sandstone, salt-and-pepper light-gray, fine-grained to very fine grained, wet		50					
62-72 ft Shale, dark-gray		20					
72-75 ft Coal, black							
75-76 ft Shale, dark-gray, carbonaceous							
76-88 ft Shale, dark-gray							
88-91 ft Coal, black		30					
91-100 ft Shale, gray, carbonaceous	PC	100					
100-105 ft Shale, gray							
105-120 ft Shale, gray, silty		40					
120-135 ft Sandstone, salt-and-pepper gray, fine-grained, soft, shaly (Pictured Cliffs)		150					
		50					
		200					
		60					
		70					

# DRILL HOLE LOGS

Location Number DB A-29 Date Logged 10-05-78 Surface Elevation (ft) 5914.2

County & State San Juan County, N. M. Location SW $\frac{1}{4}$  Sec. 17, T. 23 N., R. 12 W.

Map Tanner Lake, N. M. Drilled depth (ft) 90 Logged depth (ft) 89

Cored depth (ft) \_\_\_\_\_ Cored: ☐ Yes ☒ No Geologists: D. Umshler

Drilling medium: ☐ Air ☐ Water ☒ Foam ☐ Mud Logger: Water Resources Division

## GEOPHYSICAL LOGS:

Albuquerque, N. M.

Spontaneous potential (sp): Scale 100 mv/in. Logging speed 20 fpm

Resistivity (Res): Scale 20 ohms/in. Logging speed 20 fpm

Gamma (G): Scale 100 cps/in. Logging speed 20 fpm

Density (Den): Scale 5000 cps/in. Logging speed 20 fpm

Neutron (Neu): Scale \_\_\_\_\_ Logging speed \_\_\_\_\_ fpm

LITHOLOGY	Strip Log	Depth		Geophysical Logs			
		Ft	m	Gamma	Sp	Res	Den
0-8 ft Shale and sandstone; shale is dark gray; sandstone is light gray and fine grained		0	0				
8-10 ft Coal, black							
10-20 ft Shale, dark-gray		10					
20-25 ft Sandstone, salt-and-pepper light-gray, very fine grained, wet							
25-50 ft Sandstone, salt-and-pepper light-gray, fine-grained to very fine grained, wet		50					
		20					
50-70 ft Shale, dark-gray							
70-90 ft Sandstone, salt-and-pepper light-gray, fine-grained to very fine grained (Pictured Cliffs)		100	30				
		40					
		150	50				
		200	60				
			70				

# DRILL HOLE LOGS

Location Number DB A-30 Date Logged 10-04-78 Surface Elevation (ft) 5942.6

County & State San Juan County, N. M. Location SE $\frac{1}{4}$  Sec. 17, T. 23 N., R. 12 W.

Map Tanner Lake, N. M. Drilled depth (ft) 90 Logged depth (ft) 88

Cored depth (ft) 60.1 Cored: ☒ Yes ☐ No Geologists: D. Umshler

Drilling medium: ☐ Air ☐ Water ☒ Foam ☐ Mud Logger: Water Resources Divisor

GEOPHYSICAL LOGS: Albuquerque, N. M.


Spontaneous potential (sp): Scale 100 mv/in. Logging speed 20 fpr

Resistivity (Res): Scale 20 ohms/in. Logging speed 20 fpr

Gamma (G): Scale 100 cps/in. Logging speed 20 fpr

Density (Den): Scale 5000 cps/in. Logging speed 20 fpr

Neutron (Neu): Scale \_\_\_\_\_ Logging speed \_\_\_\_\_ fpr

LITHOLOGY	Strip Log	Depth		Geophysical Logs			
		Ft	m	Gamma	Sp	Res	Den
0-10 ft Shale, grayish-green; mixed with some grayish-green, unconsolidated fine-grained to very fine grained sandstone		0	0				
10-30 ft Shale, grayish-green		10					
30-40 ft Coal, black; some light-gray shale							
40-50 ft Shale, dark-gray; some light-gray, fine-grained to very fine grained sandstone		50					
50-60 ft Coal, black		20					
60-70 ft Shale, gray; some clay							
70-80 ft Shale, grayish-green; some clay							
80-85 ft Sandstone, light-gray, fine-grained to very fine grained, wet (Pictured Cliffs)		100	30				
85-90 ft Shale, dark-gray; some light-gray, fine-grained to very fine grained, wet sandstone							
		150	50				
		200	60				
			70				

# Description of core from A-30

Total depth of hole (T.D.): 90.00 ft

Total thickness of coring: 21.60 ft

<u>Lithologic description</u>	<u>Feet</u>	
	<u>From</u>	<u>To</u>
<u>Interval 1</u> depth--28.00 - 40.00 ft		
Missing interval . . . . .	28.00	30.30
Mixture of mud, coal, and various rock fragments . . . . .	30.30	30.95
Sandstone, very fine grained, light-gray, well-sorted, clean . . . . .	30.95	31.55
Missing interval . . . . .	31.55	33.25
Siltstone, dark-gray; coal fragments as much as 7 mm in diam. . . . .	33.25	34.75
Coal, black; siltstone fragments as much as 10 mm in diam. . . . .	34.75	35.05
Siltstone, dark-gray; coal fragments as much as 10 mm in diam. . . . .	35.05	35.25
Coal, black; 40 percent siltstone . . . . .	35.25	35.40
Sandstone, black to tan, dirty; thin coal layers as much as 1 mm thick . . . . .	35.40	35.55
Coal, black, laminated; siltstone fragments as much as 10 mm in diam. . . . .	35.55	37.05
Coal, black, clean . . . . .	37.05	39.55
Siltstone, black and gray; coal fragments as much as 10 mm in diam. . . . .	39.55	40.00
Thickness of interval = 12.00 ft		
Thickness of coal in interval = 4.45 ft		
<u>Interval 2</u> depth--50.50 - 60.10 ft		
Sandstone, very fine grained, light-gray, well sorted; coal fragments as much as 3 mm in diam. . . . .	50.50	53.30
Sandstone, very fine grained, light-gray, well-sorted; coal fragments as much as 15 mm in diam. . . . .	53.30	54.35
Sandstone, very fine grained, light-gray, well-sorted; thin coal layers as much as 2 mm thick . . . . .	54.35	54.55
Coal, black . . . . .	54.55	54.60
Sandstone, very fine grained, light-gray; thin layers of coal as much as 1 mm thick . . . . .	54.60	54.70
Coal, black; 5 percent siltstone . . . . .	54.70	54.90



Description of core from A-30 -- continued

<u>Lithologic description</u>	<u>Feet</u>	
	<u>From</u>	<u>To</u>
Coal, black, laminated, clean; some resin . . . . .	54.90	59.60
Siltstone, carbonaceous, dark-gray; 30 percent coal . . .	59.60	59.90
Siltstone, gray; coal fragments as much as 10 mm in diam. . . . .	59.90	60.10
Thickness of interval = 9.60 ft		
Thickness of coal in interval = 4.95 ft		

# DRILL HOLE LOGS

Location Number DB A-31 Date Logged 10-03-78 Surface Elevation (ft) 5932.2

County & State San Juan County, N. M. Location NW<sup>1</sup> Sec. 20, T. 23 N., R. 12 W.

Map Tanner Lake, N. M. Drilled depth (ft) 75 Logged depth (ft) 73

Cored depth (ft) \_\_\_\_\_ Cored: ☐ Yes ☒ No Geologists: D. Umshler

Drilling medium: ☐ Air ☐ Water ☒ Foam ☐ Mud Logger: Water Resources Division

GEOPHYSICAL LOGS: Albuquerque, N. M.

Spontaneous potential (sp): Scale 100 mv/in. Logging speed 20 fpm

Resistivity (Res): Scale 20 ohms/in. Logging speed 20 fpm

Gamma (G): Scale 100 cps/in. Logging speed 20 fpm

Density (Den): Scale 5000 cps/in. Logging speed 20 fpm

Neutron (Neu): Scale \_\_\_\_\_ Logging speed \_\_\_\_\_ fpm

LITHOLOGY	Strip Log	Depth		Geophysical Logs			
		Ft	m	Gamma	Sp	Res	Den
0-10 ft Sandstone, gray, fine-grained to very fine grained, powdery		0	0				
10-12 ft Coal, black							
12-18 ft Shale, gray, very soft							
18-30 ft Shale, carbonaceous, gray							
30-35 ft Shale, dark-gray; some clay							
35-75 ft Shale, gray; some clay							
		50					
		20					
		100	30				
		40					
		150	50				
		60					
		200	60				
		70					

# DRILL HOLE LOGS

Location Number DB A-32 Date Logged 10-03-78 Surface Elevation (ft) 5943.5

County & State San Juan County, N. M. Location NE 1/4 Sec. 20, T. 23 N., R. 12 W.

Map Tanner Lake, N. M. Drilled depth (ft) 75 Logged depth (ft) 71

Cored depth (ft) \_\_\_\_\_ Cored: ☐ Yes ☒ No Geologists: D. Umshler

Drilling medium: ☐ Air ☐ Water ☒ Foam ☐ Mud Logger: Water Resources Divisio

GEOPHYSICAL LOGS: Albuquerque, N. M.


Spontaneous potential (sp): Scale 100 mv/in. Logging speed 20 fpm

Resistivity (Res): Scale 20 ohms/in. Logging speed 20 fpm

Gamma (G): Scale 100 cps/in. Logging speed 20 fpm

Density (Den): Scale 5000 cps/in. Logging speed 20 fpm

Neutron (Neu): Scale \_\_\_\_\_ Logging speed \_\_\_\_\_ fpm

LITHOLOGY	Strip Log	Depth		Geophysical Logs			
		Ft	m	Gamma	Sp	Res	Den
0-10 ft Shale, brown; shale, carbonaceous, brown; coal, brown to black, shaly, 1 ft thick; shale, brownish-gray, some clay		0	0				
10-15 ft Clay, brown		10					
15-30 ft Shale and clay, dark-brown and gray	PC	50					
30-40 ft Sandstone, gray, fine-grained to very fine grained; looks like Pictured Cliffs Ss.		20					
40-45 ft Shale, dark-gray		100	30				
45-75 ft Sandstone, gray, fine-grained, some clay (Pictured Cliffs)		150	50				
		200	60				
		70					

# DRILL HOLE LOGS

Location Number DB A-33 Date Logged 10-03-78 Surface Elevation (ft) 5976.6

County & State San Juan County, N. M. Location NW $\frac{1}{4}$  Sec. 21, T. 23 N., R. 12 W.

Map Tanner Lake, N. M. Drilled depth (ft) 75 Logged depth (ft) 73

Cored depth (ft) \_\_\_\_\_ Cored: ☐ Yes ☒ No Geologists: D. Umshler

Drilling medium: ☐ Air ☐ Water ☒ Foam ☐ Mud Logger: Water Resources Divisio

## GEOPHYSICAL LOGS:

Albuquerque, N. M.



Spontaneous potential (sp): Scale 100 mv/in. Logging speed 20 fpm

Resistivity (Res): Scale 20 ohms/in. Logging speed 20 fpm

Gamma (G): Scale 100 cps/in. Logging speed 20 fpm

Density (Den): Scale 5000 cps/in. Logging speed 20 fpm

Neutron (Neu): Scale \_\_\_\_\_ Logging speed \_\_\_\_\_ fpm

LITHOLOGY	Strip Log	Depth		Geophysical Logs			
		Ft	m	Gamma	Sp	Res	Den
0-10 ft Sand, light-brown, fine-grained, unconsolidated; wind deposited		0	0				
10-20 ft Sand, light-brown, fine-grained, unconsolidated							
20-33 ft Sand, light-brown and black, fine-grained, unconsolidated		10					
33-43 ft Coal, black to brown, shaly		50					
43-60 ft Clay, gray							
60-75 ft Sandstone, light-gray, fine-grained; salt-and-pepper (Pictured Cliffs)	PC	20					
		100	30				
		40					
		150	50				
		60					
		200					
		70					

# DRILL HOLE LOGS

Location Number DB B-1 Date Logged 1-17-79 Surface Elevation (ft) 5906.1

County & State San Juan County, N. M. Location NW 1/4 Sec. 29, T. 24 N., R. 13 W.

Map Bisti Trading Post, N. M. Drilled depth (ft) 420 Logged depth (ft) 420

Cored depth (ft) \_\_\_\_\_ Cored: ☐ Yes ☒ No Geologists: P. Lambert, R. Jentgen

Drilling medium: ☐ Air ☐ Water ☒ Foam ☐ Mud Logger: Conservation Division

## GEOPHYSICAL LOGS:

Casper, Wyoming

Spontaneous potential (sp): Scale 50 mv/in. Logging speed 16-17 fpm

Resistivity (Res): Scale 50 ohms/in. Logging speed 16-17 fpm

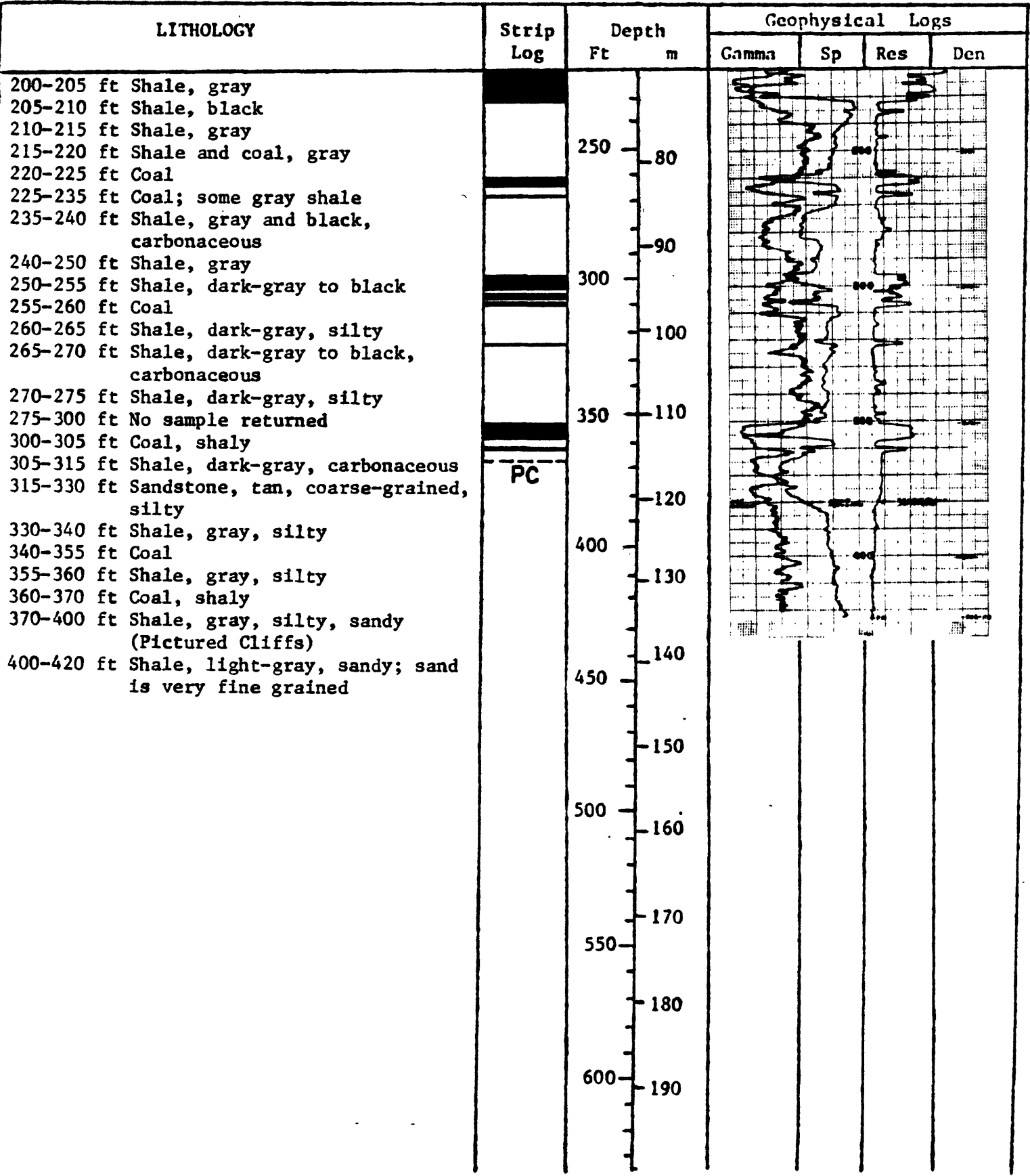
Gamma (G): Scale 10 cps/in. \* Logging speed 16-17 fpm

Density (Den): Scale \_\_\_\_\_ Logging speed \_\_\_\_\_ fpm

Neutron (Neu): Scale \_\_\_\_\_ Logging speed \_\_\_\_\_ fpm

\* Subtract four (4) feet from natural gamma reading for correct vertical scale.

LITHOLOGY	Strip Log	Depth *		Geophysical Logs			
		Ft	m	Gamma	Sp	Res	Den
0-75 ft Sand, yellow, fine-grained, unconsolidated		0	0				
		10					
		50					
75-90 ft Shale, yellowish-green, some unconsolidated sand		20					
90-105 ft Sandstone, light-gray, fine-grained to very fine grained							
105-110 ft Sandstone, light-gray, fine-grained; some green shale		100	30				
110-115 ft Shale, dark-gray, silty							
115-120 ft Shale, dark-gray			40				
120-135 ft Siltstone, light-gray							
135-150 ft Shale, gray, silty		150					
150-155 ft Shale, gray to dark-gray			50				
155-160 ft Shale, dark-gray							
160-165 ft Shale, light-gray							
165-170 ft Shale, gray							
170-175 ft Shale, black			60				
175-180 ft Shale, dark-gray		200					
180-185 ft Shale, gray; some yellow shale							
185-190 ft Shale, gray							
190-195 ft Shale, black; some gray siltstone			70				
195-200 ft Siltstone, light-gray; some gray to black shale							



# DRILL HOLE LOGS

Location Number DB B-2 Date Logged 1-23-79 Surface Elevation (ft) 5802.2

County & State San Juan County, N. M. Location NE $\frac{1}{4}$  Sec. 29, T. 24 N., R. 13 W.

Map Alamo Mesa West, N. M. Drilled depth (ft) 320 Logged depth (ft) 315

Cored depth (ft) \_\_\_\_\_ Cored: ☐ Yes ☒ No Geologists: R. Jentgen

Drilling medium: ☐ Air ☐ Water ☒ Foam ☐ Mud Logger: Conservation Division

## GEOPHYSICAL LOGS:

Casper, Wyoming

Spontaneous potential (sp): Scale 20 mv/in. Logging speed 16-17 fpr

Resistivity (Res): Scale 50 ohms/in. Logging speed 16-17 fpr

Gamma (G): Scale 10 cps/in. \* Logging speed 16-17 fpr

Density (Den): Scale \_\_\_\_\_ Logging speed \_\_\_\_\_ fpr

Neutron (Neu): Scale \_\_\_\_\_ Logging speed \_\_\_\_\_ fpr

\* Subtract four (4) feet from natural gamma reading for correct vertical scale.

LITHOLOGY	Strip Log	Depth *		Geophysical Logs			
		Ft	m	Gamma	Sp	Res	Den
0-5 ft Shale, tan		0	0				
5-10 ft Shale, light-gray, silty							
10-14 ft Shale, tan, silty							
14-20 ft Siltstone, light-gray, very hard							
20-26 ft Shale, brown, carbonaceous		10					
26-40 ft Shale, tan, silty							
40-42 ft Coal, shaly							
42-87 ft Siltstone, gray, sandy, shaly		50					
87-88 ft Shale, dark-gray, carbonaceous			20				
88-112 ft Siltstone, gray, sandy, shaly							
112-113 ft Coal							
113-121 ft Siltstone, gray, sandy, shaly							
121-135 ft Coal; shale partings less than 2 ft thick		100	30				
135-140 ft Shale, dark-brown, carbonaceous, coaly							
140-146 ft Coal, shaly		40					
146-152 ft Shale, dark-gray, carbonaceous							
152-155 ft Siltstone, light-gray, sandy, shaly		150					
155-164 ft Shale, gray, silty			50				
164-170 ft Shale, dark-gray, carbonaceous							
170-176 ft Shale, gray, silty							
176-181 ft Coal							
181-187 ft Shale, dark-gray, carbonaceous		200	60				
187-200 ft Shale, brownish-gray, silty							
200-220 ft Coal							
		70					

LITHOLOGY	Strip Log	Depth		Geophysical Logs			
		Ft	m	Gamma	Sp	Res	Den
220-236 ft Shale, gray, silty, sandy							
236-238 ft Coal							
238-257 ft Shale, gray, silty, sandy		250	80				
257-265 ft Shale, light-gray, sandy							
265-278 ft Coal							
278-290 ft Sandstone, salt-and-pepper gray, very fine grained, shaly, soft (Pictured Cliffs)							
	PC		90				
290-300 ft Shale, gray, sandy		300					
300-320 ft Sandstone, light-gray, very fine grained, shaly							
			100				
		350	110				
			120				
		400					
			130				
			140				
		450					
			150				
		500	160				
			170				
		550					
			180				
		600	190				



# DRILL HOLE LOGS

Location Number DB B-3 Date Logged 1-23-79 Surface Elevation (ft) 5784.7

County & State San Juan County, N. M. Location SW $\frac{1}{4}$  Sec. 29, T. 24 N., R. 13 W.

Map Bisti Trading Post, N. M. Drilled depth (ft) 280 Logged depth (ft) 280

Cored depth (ft) \_\_\_\_\_ Cored: ☐ Yes ☒ No Geologists: R. Jentgen, J. Fassett

Drilling medium: ☐ Air ☐ Water ☒ Foam ☐ Mud Logger: Conservation Division

## GEOPHYSICAL LOGS:

Casper, Wyoming

Spontaneous potential (sp): Scale 20 mv/in. Logging speed 16-17 fpr

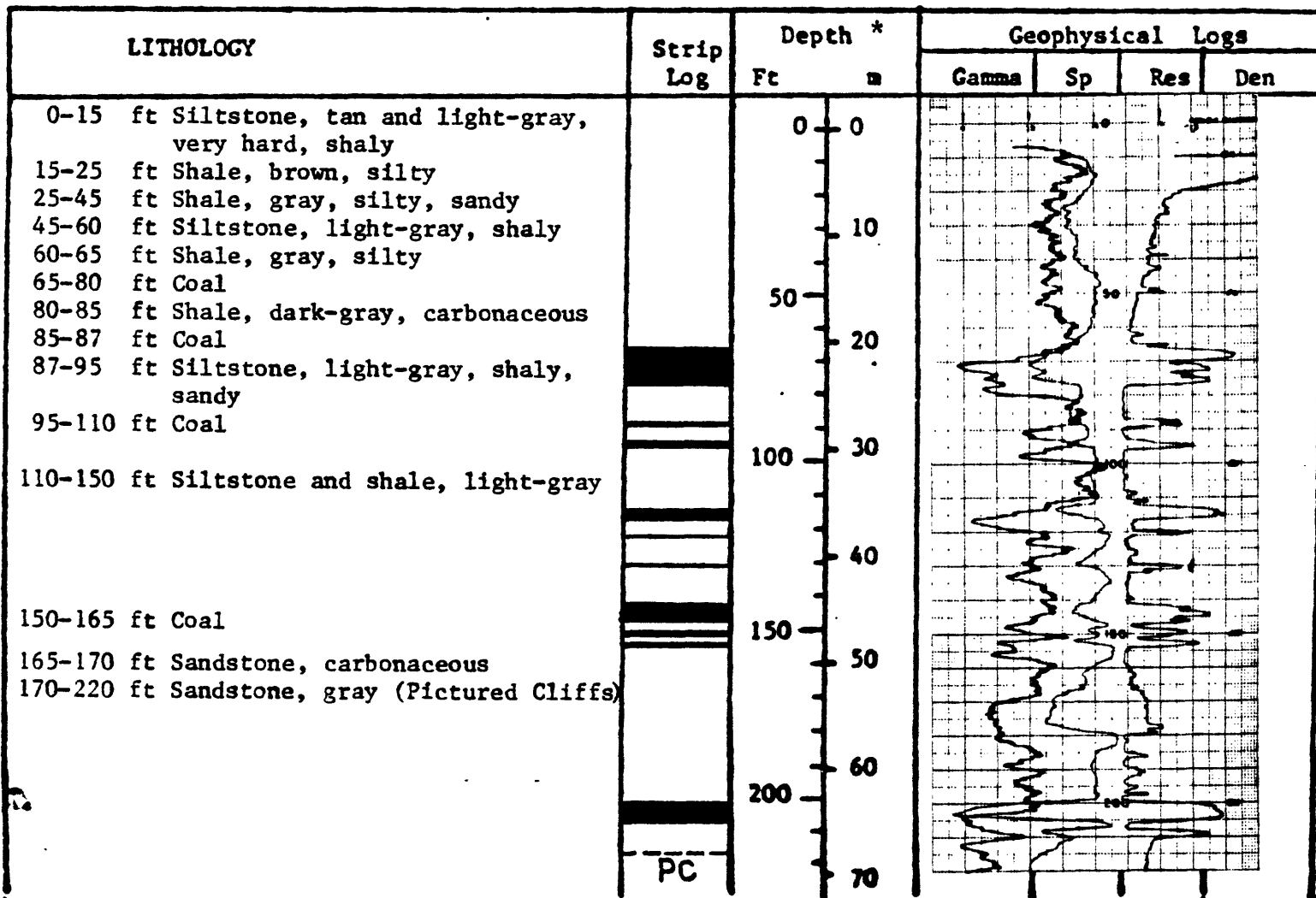
Resistivity (Res): Scale 20 ohms/in. Logging speed 16-17 fpr

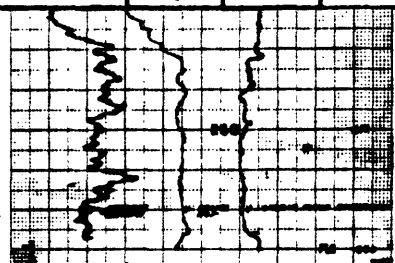
Gamma (G): Scale 10 cps/in. \* Logging speed 16-17 fpr

Density (Den): Scale \_\_\_\_\_ Logging speed \_\_\_\_\_ fpr

Neutron (Neu): Scale \_\_\_\_\_ Logging speed \_\_\_\_\_ fpr

\* Subtract four (4) feet from natural gamma reading for correct vertical scale.



LITHOLOGY	Strip Log	Depth Ft      m	Geophysical Logs			
			Gamma	Sp	Res	Den
220-280 ft Sandstone, gray (Pictured Cliffs)		<div style="display: flex; align-items: center;"> <div style="margin-right: 10px;">250</div> <div style="margin-right: 10px;">80</div> <div style="flex-grow: 1; border-left: 1px solid black; position: relative;"> <!-- Depth scale markings --> <div style="position: absolute; top: 0; left: 0; right: 0; height: 100%; border-left: 1px solid black; border-right: 1px solid black;"></div> </div> </div>				
		<div style="display: flex; align-items: center;"> <div style="margin-right: 10px;">300</div> <div style="margin-right: 10px;">90</div> <div style="flex-grow: 1; border-left: 1px solid black; position: relative;"> <!-- Depth scale markings --> <div style="position: absolute; top: 0; left: 0; right: 0; height: 100%; border-left: 1px solid black; border-right: 1px solid black;"></div> </div> </div>				
		<div style="display: flex; align-items: center;"> <div style="margin-right: 10px;">350</div> <div style="margin-right: 10px;">110</div> <div style="flex-grow: 1; border-left: 1px solid black; position: relative;"> <!-- Depth scale markings --> <div style="position: absolute; top: 0; left: 0; right: 0; height: 100%; border-left: 1px solid black; border-right: 1px solid black;"></div> </div> </div>				
		<div style="display: flex; align-items: center;"> <div style="margin-right: 10px;">400</div> <div style="margin-right: 10px;">120</div> <div style="flex-grow: 1; border-left: 1px solid black; position: relative;"> <!-- Depth scale markings --> <div style="position: absolute; top: 0; left: 0; right: 0; height: 100%; border-left: 1px solid black; border-right: 1px solid black;"></div> </div> </div>				
		<div style="display: flex; align-items: center;"> <div style="margin-right: 10px;">450</div> <div style="margin-right: 10px;">130</div> <div style="flex-grow: 1; border-left: 1px solid black; position: relative;"> <!-- Depth scale markings --> <div style="position: absolute; top: 0; left: 0; right: 0; height: 100%; border-left: 1px solid black; border-right: 1px solid black;"></div> </div> </div>				
		<div style="display: flex; align-items: center;"> <div style="margin-right: 10px;">500</div> <div style="margin-right: 10px;">140</div> <div style="flex-grow: 1; border-left: 1px solid black; position: relative;"> <!-- Depth scale markings --> <div style="position: absolute; top: 0; left: 0; right: 0; height: 100%; border-left: 1px solid black; border-right: 1px solid black;"></div> </div> </div>				
		<div style="display: flex; align-items: center;"> <div style="margin-right: 10px;">550</div> <div style="margin-right: 10px;">150</div> <div style="flex-grow: 1; border-left: 1px solid black; position: relative;"> <!-- Depth scale markings --> <div style="position: absolute; top: 0; left: 0; right: 0; height: 100%; border-left: 1px solid black; border-right: 1px solid black;"></div> </div> </div>				
		<div style="display: flex; align-items: center;"> <div style="margin-right: 10px;">600</div> <div style="margin-right: 10px;">160</div> <div style="flex-grow: 1; border-left: 1px solid black; position: relative;"> <!-- Depth scale markings --> <div style="position: absolute; top: 0; left: 0; right: 0; height: 100%; border-left: 1px solid black; border-right: 1px solid black;"></div> </div> </div>				
		<div style="display: flex; align-items: center;"> <div style="margin-right: 10px;"></div> <div style="margin-right: 10px;">170</div> <div style="flex-grow: 1; border-left: 1px solid black; position: relative;"> <!-- Depth scale markings --> <div style="position: absolute; top: 0; left: 0; right: 0; height: 100%; border-left: 1px solid black; border-right: 1px solid black;"></div> </div> </div>				
		<div style="display: flex; align-items: center;"> <div style="margin-right: 10px;"></div> <div style="margin-right: 10px;">180</div> <div style="flex-grow: 1; border-left: 1px solid black; position: relative;"> <!-- Depth scale markings --> <div style="position: absolute; top: 0; left: 0; right: 0; height: 100%; border-left: 1px solid black; border-right: 1px solid black;"></div> </div> </div>				
		<div style="display: flex; align-items: center;"> <div style="margin-right: 10px;"></div> <div style="margin-right: 10px;">190</div> <div style="flex-grow: 1; border-left: 1px solid black; position: relative;"> <!-- Depth scale markings --> <div style="position: absolute; top: 0; left: 0; right: 0; height: 100%; border-left: 1px solid black; border-right: 1px solid black;"></div> </div> </div>				

# DRILL HOLE LOGS

Location Number DB B-4 Date Logged 1-24-79 Surface Elevation (ft) 5796.7

County & State San Juan County, N. M. Location SE $\frac{1}{4}$  Sec. 29, T. 24 N., R. 13 W.

Map Alamo Mesa West, N. M. Drilled depth (ft) 280 Logged depth (ft) 280

Cored depth (ft) 215.6 Cored: ☒ Yes ☐ No Geologists: R. Jentgen

Drilling medium: ☐ Air ☐ Water ☒ Foam ☐ Mud Logger: Conservation Division

## GEOPHYSICAL LOGS:

Casper, Wyoming

Spontaneous potential (sp): Scale 20 mv/in. Logging speed 16-17 fpr

Resistivity (Res): Scale 20 ohms/in. Logging speed 16-17 fpr

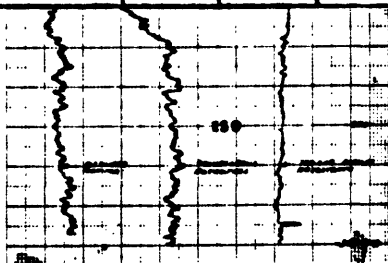
Gamma (G): Scale 10 cps/in. \* Logging speed 16-17 fpr

Density (Den): Scale \_\_\_\_\_ Logging speed \_\_\_\_\_ fpr

Neutron (Neu): Scale \_\_\_\_\_ Logging speed \_\_\_\_\_ fpr

\* Subtract four (4) feet from natural gamma reading for correct vertical scale.

LITHOLOGY	Strip Log	Depth *		Geophysical Logs			
		Ft	m	Gamma	Sp	Res	Den
0-5 ft Sand, tan, very fine grained; unconsolidated alluvium		0	0				
5-25 ft Shale, dark-gray, silty							
25-36 ft Siltstone, gray, shaly							
36-40 ft Shale, black, carbonaceous		10					
40-48 ft Coal							
48-55 ft Sandstone, brown, very fine grained, shaly, carbonaceous, coaly		50					
		20					
55-62 ft Sandstone, gray, very fine grained, shaly							
62-64 ft Coal							
64-67 ft Shale, gray, silty		100	30				
67-69 ft Coal							
69-75 ft Siltstone, dark-gray; shale, carbonaceous							
75-95 ft Siltstone, light-gray, shaly; carbonaceous streaks less than 0.25 ft thick		40					
		150					
95-100 ft Shale, dark-gray, carbonaceous, coaly		50					
100-105 ft Shale, gray; carbonaceous streaks less than 0.25 ft thick							
105-120 ft Siltstone, light-gray, shaly							
120-133 ft Shale, gray, silty		200	60				
133-145 ft Coal, shaly							
145-153 ft Shale, gray, silty							
153-160 ft Shale, dark-brown, carbonaceous, coaly	PC	70					

LITHOLOGY	Strip Log	Depth		Geophysical Logs			
		Ft	m	Gamma	Sp	Res	Den
160-185 ft Sandstone, light-gray, very fine grained, silty, very shaly							
185-190 ft Shale, gray, silty		250	80				
190-202 ft Siltstone, light-gray, shaly, sandy							
202-215 ft Coal, shaly							
215-225 ft Shale, gray, silty							
225-230 ft Shale, gray; some very fine grained sand			90				
230-240 ft Sandstone, salt-and-pepper gray, very fine grained, shaly, brittle (Pictured Cliffs)		300					
			100				
240-280 ft Sandstone, light-gray, very fine grained, very shaly, very soft							
		350	110				
			120				
		400					
			130				
			140				
		450					
			150				
		500					
			160				
			170				
		550					
			180				
		600	190				

Description of core from B-4

Total depth of hole (T.D.): 280.00 ft

Total thickness of coring: 57.00 ft

	<u>Feet</u>	
<u>Lithologic description</u>	<u>From</u>	<u>To</u>
<u>Interval 1</u> depth--35.00 - 51.60 ft		
Siltstone, carbonaceous, dark-gray; 30 percent coal . . .	35.00	35.90
Coal, black, laminated; some vitrain . . . . .	35.90	36.45
Siltstone, gray; 20 percent coal . . . . .	36.45	36.55
Coal, black, laminated; thin sandstone layers . . . . .	36.55	36.80
Siltstone, carbonaceous, dark-gray; 35 percent coal . . .	36.80	37.00
Coal, black, laminated; some vitrain; layer of siltstone at 37.80 ft, 8 mm thick . . . . .	37.00	38.85
Shale, carbonaceous, dark-brown; fissile; 40 percent coal . . . . .	38.85	39.00
Coal, black, clean, hard . . . . .	39.00	39.60
Coal, black, clean, laminated . . . . .	39.60	41.00
Coal, black, clean, laminated . . . . .	41.00	43.85
Siltstone, tan . . . . .	43.85	43.90
Coal, black, clean, laminated . . . . .	43.90	44.00
Coal, black, clean, hard . . . . .	44.00	44.20
Siltstone, tan . . . . .	44.20	44.30
Coal, black, laminated; 35 percent siltstone . . . . .	44.30	44.45
Shale, carbonaceous, dark-brown, fissile . . . . .	44.45	44.75
Coal, black, laminated . . . . .	44.75	46.00
Siltstone, gray; coal fragments as much as 15 mm in diam. . . . .	46.00	47.00
Siltstone, gray . . . . .	47.00	47.75
Siltstone, gray; coal fragments as much as 20 mm in diam. . . . .	47.75	47.95
Sandstone, calcareous, very fine grained, light-gray; strong HCl reaction . . . . .	47.95	48.10
Siltstone, gray . . . . .	48.10	49.00
Siltstone, dark-gray; coal fragments; as much as 20 percent coal . . . . .	49.00	49.55
Sandstone, calcareous, very fine grained, light-gray; strong HCl reaction . . . . .	49.55	49.65

Description of core from B-4 -- continued

	<u>Feet</u>	
<u>Lithologic description</u>	<u>From</u>	<u>To</u>
Siltstone, gray . . . . .	49.65	49.80
Coal, black, laminated . . . . .	49.80	50.90
Siltstone, gray; coal fragments as much as 20 mm in diam. . . . .	50.90	51.60
Thickness of interval = 16.60 ft		
Thickness of coal in interval = 10.30 ft		
<u>Interval 2</u> depth--94.00 - 101.00 ft		
Mixture of siltstone, mud, and coal . . . . .	94.00	95.65
Shale, carbonaceous, dark-gray, fissile . . . . .	95.65	96.15
Coal, black, laminated; siltstone fragments as much as 40 mm in diam. . . . .	96.15	100.60
Shale, carbonaceous, dark-brown, fissile . . . . .	100.60	100.70
Siltstone, gray . . . . .	100.70	101.00
Thickness of interval = 7.00 ft		
Thickness of coal in interval = 4.45 ft		
<u>Interval 3</u> depth--132.70 - 146.00 ft		
Mixture of siltstone, mud, and coal, gray . . . . .	132.70	134.00
Coal, black, clean, laminated . . . . .	134.00	135.70
Siltstone, gray; large coal fragments; about 20 percent coal . . . . .	135.70	135.75
Coal, black, laminated; some vitrain . . . . .	135.75	136.20
Siltstone, gray; large coal fragments; about 20 percent coal . . . . .	136.20	136.25
Coal, black, laminated; some vitrain . . . . .	136.25	137.35
Shale, carbonaceous, dark-brown, fissile; large coal fragments; about 35 percent coal . . . . .	137.35	137.80
Shale, brown, fissile; coal fragments as much as 35 mm in diam. . . . .	137.80	138.40
Coal, black; shale fragments as much as 10 mm in diam. . . . .	138.40	140.25
Siltstone, tan . . . . .	140.25	140.30
Coal, black, laminated; shale fragments as much as 10 mm in diam. . . . .	140.30	141.00
Coal, black, clean, laminated . . . . .	141.00	141.30

Description of core from B-4 -- continued

<u>Lithologic description</u>	<u>Feet</u>	
	<u>From</u>	<u>To</u>
Coal, black, laminated; large shale fragments; 5 percent coal; layer of siltstone 5 mm thick at 141.75 ft . . . . .	141.30	142.20
Coal, black, hard; small amounts of shale . . . . .	142.20	142.30
Siltstone, dark-brown; about 30 percent coal . . . . .	142.30	142.45
Siltstone, carbonaceous, brown . . . . .	142.45	142.65
Coal, black, laminated; siltstone fragments as much as 20 mm in diam. . . . .	142.65	142.95
Siltstone, light-tan . . . . .	142.95	143.05
Coal, black, laminated . . . . .	143.05	144.40
Shale, carbonaceous, dark-brown, fissile . . . . .	144.40	144.50
Siltstone, dark-gray, fissile; 50 percent carbonaceous shale and coal . . . . .	144.50	145.00
Siltstone, gray; large coal fragments as much as 20 mm in diam. . . . .	145.00	146.00
Thickness of interval = 13.30 ft		
Thickness of coal in interval = 8.75 ft		
<u>Interval 4 depth--195.50 - 215.60 ft</u>		
Sandstone, very fine grained, light-gray, clean; subangular grains; coal layers 5 mm thick at 196.00 ft . . . . .	195.50	196.70
Sandstone, very fine grained, light-gray; sub- angular grains; very thin coal layers less than 2 mm thick, 15 mm apart . . . . .	196.70	197.00
Siltstone, gray, large coal fragments as much as 30 mm in diam. . . . .	197.00	197.05
Sandstone, very fine grained, light-gray, clean; subangular grains; shale layers as much as 8 mm thick at 199.15 ft, 199.20 ft, 199.35 ft, 199.40 ft, 199.45 ft, 199.95 ft, 200.05 ft and 200.20 ft . . . . .	197.05	200.25
Coal, black, clean, laminated . . . . .	200.25	201.00
Coal, black, laminated; small amounts of vitrain; siltstone layer 6 mm thick at 201.15 ft . . . . .	201.00	205.10
Siltstone, tan . . . . .	205.10	205.15
Coal, black, laminated; small amounts of vitrain . . . . .	205.15	205.85
Shale, carbonaceous, dark-brown; 25 percent coal . . . . .	205.85	206.00
Siltstone, gray; coal fragments as much as 15 mm in diam. . . . .	206.00	207.00

Description of core from B-4 -- continued

<u>Lithologic description</u>	<u>Feet</u>	
	<u>From</u>	<u>To</u>
Mixture of mud, siltstone, and coal fragments, gray and black . . . . .	207.00	207.75
Siltstone, gray; coal fragments as much as 25 mm in diam. . . . .	207.75	208.10
Siltstone, dark-gray; coal fragments as much as 25 mm in diam. . . . .	208.10	208.45
Coal, black, siltstone fragments as much as 25 mm in diam. . . . .	208.45	208.70
Coal, black, clean, hard . . . . .	208.70	208.75
Siltstone, tan . . . . .	208.75	208.80
Coal, black, laminated; siltstone fragments as much as 15 mm in diam. . . . .	208.80	210.10
Coal, black, laminated; small amounts of vitrain; siltstone fragments as much as 5 mm in diam. . . . .	210.10	211.60
Siltstone, carbonaceous, dark-gray . . . . .	211.60	211.90
Sandstone, coaly, very fine grained, dark-gray; coal fragments as much as 20 mm in diam.; many thin layers of shale . . . . .	211.90	212.75
Sandstone, very fine grained, light-gray; subangular grains . . . . .	212.75	213.85
Siltstone, carbonaceous, dark-gray; coal fragments as much as 25 mm in diam. . . . .	213.85	213.90
Sandstone, coaly, very fine grained, dark-gray; coal fragments as much as 30 mm in diam.; many thin layers of shale . . . . .	213.90	214.10
Sandstone, very fine grained, light-gray; sub- angular grains . . . . .	214.10	215.60
Thickness of interval = 20.10 ft		
Thickness of coal in interval = 8.65 ft		



# DRILL HOLE LOGS

Location Number DB B-5 Date Logged 1-25-79 Surface Elevation (ft) 5819.8

County & State San Juan County, N. M. Location NW $\frac{1}{4}$  Sec. 28, T. 24 N., R. 13 W.

Map Alamo Mesa West, N. M. Drilled depth (ft) 400 Logged depth (ft) 400

Cored depth (ft) \_\_\_\_\_ Cored: ☐ Yes ☒ No Geologists: R. Jentgen

Drilling medium: ☐ Air ☐ Water ☒ Foam ☐ Mud Logger: Conservation Division

GEOPHYSICAL LOGS: Casper, Wyoming

Spontaneous potential (sp): Scale 50 mv/in. Logging speed 16-17 fpm

Resistivity (Res): Scale 20 ohms/in. Logging speed 16-17 fpm

Gamma (G): Scale 10 cps/in. \* Logging speed 16-17 fpm

Density (Den): Scale \_\_\_\_\_ Logging speed \_\_\_\_\_ fpm

Neutron (Neu): Scale \_\_\_\_\_ Logging speed \_\_\_\_\_ fpm

\* Subtract four (4) feet from natural gamma reading for correct vertical scale.

LITHOLOGY	Strip Log	Depth *		Geophysical Logs			
		Ft	m	Gamma	Sp	Res	Den
0-7 ft Siltstone, brown; yellow streaks		0	0				
7-10 ft Shale, tan, silty							
10-17 ft Shale, gray, silty							
17-25 ft Sandstone, light-yellow, very fine grained, silty, shaly		10					
25-40 ft Shale, gray, silty							
40-45 ft Shale, dark-brown, silty		50					
45-50 ft Shale, dark-gray, silty		20					
50-60 ft Siltstone, light-gray, shaly							
60-70 ft Shale, gray, silty							
70-75 ft Siltstone, light-gray, shaly							
75-78 ft Shale, dark-gray, carbonaceous		100	30				
78-115 ft Shale, gray, silty							
115-138 ft Siltstone, gray, shaly							
138-140 ft Shale, dark-gray, carbonaceous		40					
140-151 ft Coal							
151-155 ft Shale, dark-gray, carbonaceous							
155-183 ft Siltstone, dark-gray, sandy		150					
183-185 ft Sandstone, salt-and-pepper gray, very fine grained, silty, shaly		50					
185-193 ft Shale, dark-gray, silty							
193-202 ft Coal, shaly, sandy, poor quality							
202-205 ft Shale, light-gray; bentonite		60					
205-215 ft Shale, gray, silty		200					
215-230 ft Shale, dark-brown, carbonaceous, silty		70					

LITHOLOGY	Strip Log	Depth		Geophysical Logs			
		Ft	m	Gamma	Sp	Res	Den
230-235 ft Coal							
235-240 ft Shale, dark-brown, carbonaceous							
240-260 ft Coal		250	80				
260-275 ft Shale, dark-brown, carbonaceous							
275-295 ft Coal							
295-300 ft Shale, dark-brown, carbonaceous							
300-315 ft Shale, gray, silty			90				
315-320 ft Sandstone, salt-and-pepper gray, very fine grained, shaly	PC	300					
320-330 ft Shale, dark-brown, carbonaceous							
330-345 ft Shale, gray, silty			100				
345-355 ft Sandstone, salt-and-pepper gray, very fine grained, silty, brittle							
355-360 ft Coal							
360-370 ft Shale, dark-brown, carbonaceous, silty		350	110				
370-380 ft Sandstone, salt-and-pepper gray, very fine grained, hard, shaly (Pictured Cliffs)			120				
380-395 ft Shale, gray							
395-400 ft Siltstone, grayish-black, very hard		400	130				
			140				
		450					
			150				
		500	160				
			170				
		550					
			180				
		600	190				

# DRILL HOLE LOGS

Location Number DB B-7 Date Logged 1-15-79 Surface Elevation (ft) 5774.3

County & State San Juan County, N. M. Location NW<sup>1</sup><sub>4</sub> Sec. 31, T. 24 N., R. 13 W.

Map Bisti Trading Post, N. M. Drilled depth (ft) 192 Logged depth (ft) 192

Cored depth (ft) \_\_\_\_\_ Cored: ☐ Yes ☒ No Geologists: R. Jentgen

Drilling medium: ☐ Air ☐ Water ☒ Foam ☐ Mud Logger: Water Resources Division

## GEOPHYSICAL LOGS:

Albuquerque, N. M.

Spontaneous potential (sp): Scale 100 mv/in. Logging speed 20 fpm

Resistivity (Res): Scale 50 ohms/in. Logging speed 20 fpm

Gamma (G): Scale 100 cps/in. Logging speed 20 fpm

Density (Den): Scale 5000 cps/in. Logging speed 20 fpm

Neutron (Neu): Scale \_\_\_\_\_ Logging speed \_\_\_\_\_ fpm

LITHOLOGY	Strip Log	Depth		Geophysical Logs			
		Ft	m	Gamma	Sp	Res	Den
0-3 ft Coal and shale, black, carbonaceous		0	0				
3-6 ft Shale, tan, silty; yellow streaks							
6-22 ft Shale, brownish-gray, silty			10				
22-30 ft Coal							
30-55 ft Shale, gray, silty							
55-65 ft Sandstone, gray, very fine grained, shaly		50					
65-72 ft Coal			20				
72-127 ft Shale, gray, silty, sandy							
		100	30				
127-136 ft Coal							
136-152 ft Sandstone, salt-and-pepper gray, fine-grained to very fine grained, shaly			40				
152-154 ft Coal		150					
154-180 ft Sandstone, salt-and-pepper gray, very fine grained, shaly (Pictured Cliffs)	PC		50				
180-192 ft No sample returned			60				
		200					
			70				

# DRILL HOLE LOGS

Location Number DB B-8 Date Logged 1-19-79 Surface Elevation (ft) 5773.9  
 County & State San Juan County, N. M. Location NEL Sec. 31, T. 24 N., R. 13 W  
 Map Bisti Trading Post, N. M. Drilled depth (ft) 180 Logged depth (ft) 180  
 Cored depth (ft) \_\_\_\_\_ Cored: ☐ Yes ☒ No Geologists: D. Umshler  
 Drilling medium: ☐ Air ☐ Water ☒ Foam ☐ Mud Logger: Conservation Division

## GEOPHYSICAL LOGS:

Casper, Wyoming

Spontaneous potential (sp): Scale 20 mv/in. Logging speed 16-17 fpm  
 Resistivity (Res): Scale 50 ohms/in. Logging speed 16-17 fpm  
 Gamma (G): Scale 10 cps/in. \* Logging speed 16-17 fpm  
 Density (Den): Scale \_\_\_\_\_ Logging speed \_\_\_\_\_ fpm  
 Neutron (Neu): Scale \_\_\_\_\_ Logging speed \_\_\_\_\_ fpm

\* Subtract four (4) feet from natural gamma reading for correct vertical scale.

LITHOLOGY	Strip Log	Depth *		Geophysical Logs			
		Ft	m	Gamma	Sp	Res	Den
0-25 ft Shale, olive-green; contains some black, carbonaceous shale		0	0				
25-28 ft Coal, black							
28-47 ft Shale, gray							
47-56 ft Coal, black							
56-70 ft Mixture of coal and shale, black and gray		50					
70-79 ft Shale, gray, clayey			20				
79-105 ft Sandstone, light-gray, fine-grained, shaly, soft							
105-120 ft Shale, gray		100	30				
120-123 ft Sandstone, light-gray, fine-grained							
123-135 ft Shale, dark-gray to black, carbonaceous			40				
135-140 ft Coal, black							
140-142 ft Clay, light-gray	PC	150	50				
142-146 ft Shale and coal, black; shale is carbonaceous							
146-154 ft Shale, gray, clayey							
154-160 ft Sandstone, light-gray, soft, shaly		200	60				
160-162 ft Coal and shale, black; shale is carbonaceous							
162-180 ft Sandstone, light-gray, soft (Pictured Cliffs)			70				

# DRILL HOLE LOGS

Location Number DB B-12 Date Logged 1-11-79 Surface Elevation (ft) 5837.7

County & State San Juan County, N. M. Location NE $\frac{1}{4}$  Sec. 34, T. 24 N., R. 13 W.

Map Alamo Mesa West, N. M. Drilled depth (ft) 260 Logged depth (ft) 256

Cored depth (ft) \_\_\_\_\_ Cored: ☐ Yes ☒ No Geologists: R. Jentgen

Drilling medium: ☐ Air ☐ Water ☒ Foam ☐ Mud Logger: Water Resources Division

GEOPHYSICAL LOGS: Albuquerque, N. M.

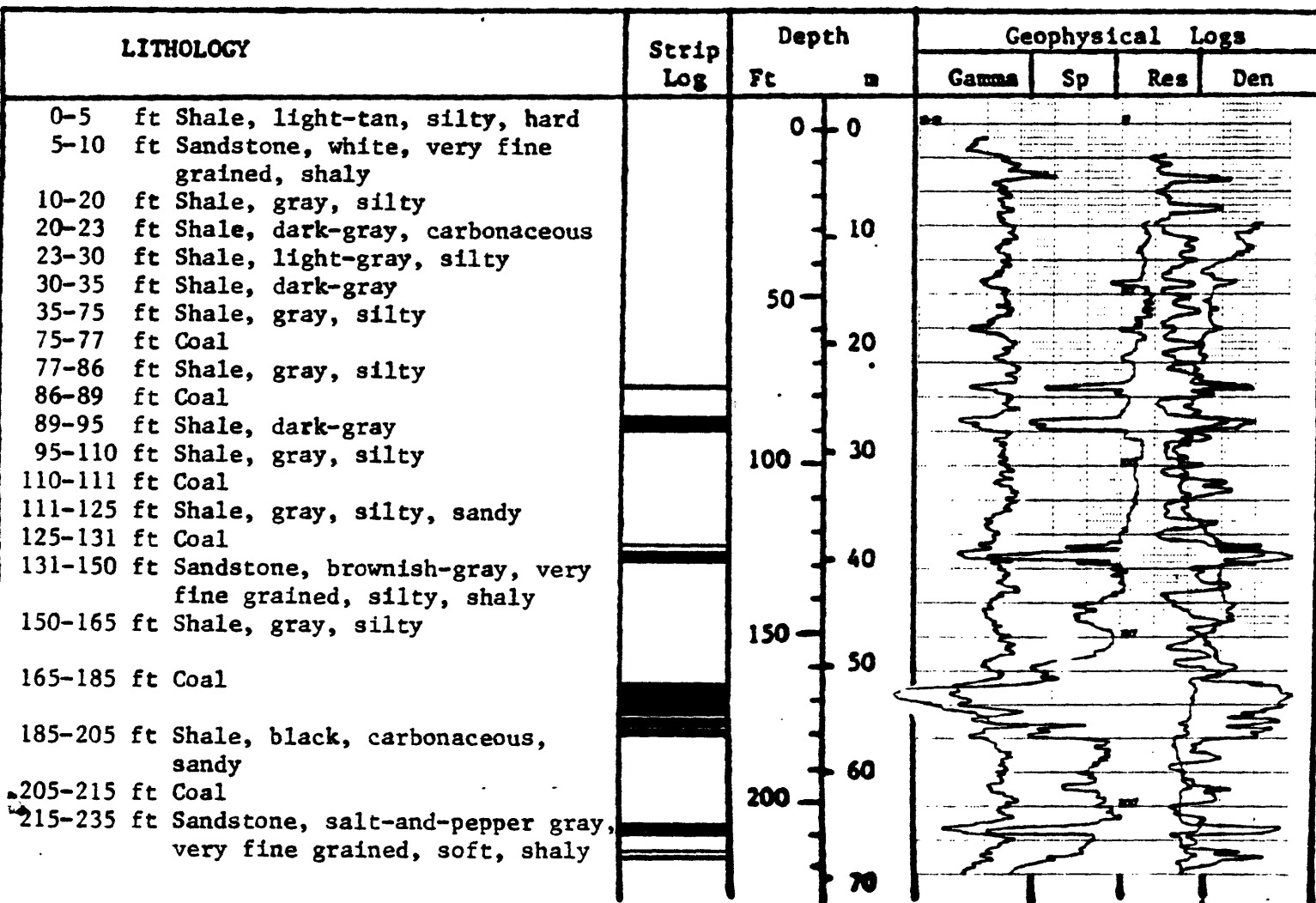
Spontaneous potential (sp): Scale 100 mv/in. Logging speed 20 fpm

Resistivity (Res): Scale 50 ohms/in. Logging speed 20 fpm


Gamma (G): Scale 100 cps/in. Logging speed 20 fpm

Density (Den): Scale 5000 cps/in. Logging speed 20 fpm

Neutron (Neu): Scale \_\_\_\_\_ Logging speed \_\_\_\_\_ fpm



Hole No. DB B-12 (continued)

LITHOLOGY	Strip Log	Depth		Geophysical Logs			
		Ft	m	Gamma	Sp	Res	Den
235-250 ft Coal							
250-260 ft Sandstone, salt-and-pepper gray, fine-grained, very soft: 30 percent shale (Pictured Cliffs)	 PC	250	80				
			90				
		300					
			100				
			110				
			120				
		400					
			130				
			140				
		450					
			150				
			160				
		500					
			170				
			180				
		600	190				

# DRILL HOLE LOGS

Location Number DB B-14 Date Logged 2-01-79 Surface Elevation (ft) 5736.1

County & State San Juan County, N. M. Location SW $\frac{1}{4}$  Sec. 6, T. 23 N., R. 13 W.

Map Bisti Trading Post, N. M. Drilled depth (ft) 60 Logged depth (ft) 60

Cored depth (ft) \_\_\_\_\_ Cored: ☐ Yes ☒ No Geologists: R. Jentgen

Drilling medium: ☐ Air ☐ Water ☒ Foam ☐ Mud Logger: Conservation Division

**GEOPHYSICAL LOGS:** Casper, Wyoming

Spontaneous potential (sp): Scale 20 mv/in. Logging speed 16-17 fpm

Resistivity (Res): Scale 10 ohms/in. Logging speed 16-17 fpm

Gamma (G): Scale 10 cps/in. \* Logging speed 16-17 fpm

Density (Den): Scale \_\_\_\_\_ Logging speed \_\_\_\_\_ fpm

Neutron (Neu): Scale \_\_\_\_\_ Logging speed \_\_\_\_\_ fpm

\* Subtract four (4) feet from natural gamma reading for correct vertical scale.

LITHOLOGY	Strip Log	Depth *		Geophysical Logs			
		Ft	m	Gamma	Sp	Res	Den
0-5 ft Sandstone, tan, very fine grained, unconsolidated	PC	0	0				
5-10 ft Sandstone, light-brown, very fine grained, shaly							
10-12 ft Siltstone, light-gray, hard		10					
12-18 ft Sand, light-brown, very fine grained, unconsolidated; red streaks less than 2 in. thick		50					
18-20 ft Sand, gray, very fine grained, unconsolidated		20					
20-30 ft Shale, gray, silty; carbonaceous flecks							
30-38 ft Sandstone, light-gray, very fine grained; very shaly (Pictured Cliffs)		100	30				
38-60 ft Shale, light-gray, sandy		40					
		150	50				
		200	60				
			70				

# DRILL HOLE LOGS

Location Number DB B-15 Date Logged 1-09-79 Surface Elevation (ft) 5746.8

County & State San Juan County, N. M. Location SE $\frac{1}{4}$  Sec. 6, T. 23 N., R. 13 W.

Map Bisti Trading Post, N. M. Drilled depth (ft) 74 Logged depth (ft) 72

Cored depth (ft) \_\_\_\_\_ Cored: ☐ Yes ☒ No Geologists: J. Fassett

Drilling medium: ☐ Air ☐ Water ☒ Foam ☐ Mud Logger: Water Resources Division

## GEOPHYSICAL LOGS:

Albuquerque, N. M.

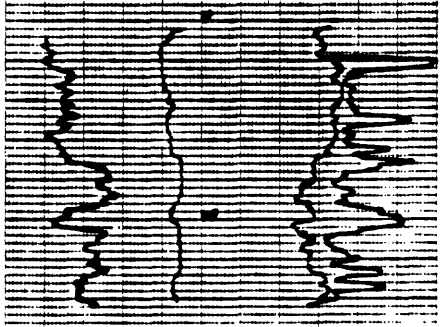


Spontaneous potential (sp): Scale 200 mv/in. Logging speed 20 fpm

Resistivity (Res): Scale 50 ohms/in. Logging speed 20 fpm

Gamma (G): Scale 100 cps/in. Logging speed 20 fpm

Density (Den): Scale 5000 cps/in. Logging speed 20 fpm

Neutron (Neu): Scale \_\_\_\_\_ Logging speed \_\_\_\_\_ fpm

LITHOLOGY	Strip Log	Depth		Geophysical Logs			
		Ft	m	Gamma	Sp	Res	Den
0-10 ft Sandstone, white, very fine grained, very well sorted		0	0				
10-15 ft Sandstone, light-brown, very fine grained, very well sorted							
15-20 ft Sandstone, brown, fine-grained to very fine grained; some very thin carbonaceous stringers		10					
20-30 ft Sandstone, brown, fine-grained, less well sorted		50					
30-35 ft No sample returned	PC	20					
35-40 ft Coal							
40-48 ft Shale, brown to gray, silty, greasy		100	30				
48-56 ft Sandstone, light-gray, very fine grained, shaly, soft							
56-67 ft Shale, brown, sandy		40					
67-74 ft Sandstone, light-gray, fine-grained to very fine grained, soft, shaly; much more shaly in last 2 ft (Pictured Cliffs)		150	50				
		200	60				
			70				



# DRILL HOLE LOGS

Location Number DB B-16 Date Logged 12-27-78 Surface Elevation (ft) 5820.0

County & State San Juan County, N. M. Location SW $\frac{1}{4}$  Sec. 5, T. 23 N., R. 13 W.

Map Alamo Mesa West, N. M. Drilled depth (ft) 120 Logged depth (ft) 118

Cored depth (ft) \_\_\_\_\_ Cored: ☐ Yes ☒ No Geologists: J. Fassett

Drilling medium: ☐ Air ☐ Water ☒ Foam ☐ Mud Logger: Water Resources Division

## GEOPHYSICAL LOGS:

Albuquerque, N. M.

Spontaneous potential (sp): Scale 200 mv/in. Logging speed 20 fpm

Resistivity (Res): Scale 50 ohms/in. Logging speed 20 fpm

Gamma (G): Scale 100 cps/in. Logging speed 20 fpm

Density (Den): Scale 5000 cps/in. Logging speed 20 fpm

Neutron (Neu): Scale \_\_\_\_\_ Logging speed \_\_\_\_\_ fpm

LITHOLOGY	Strip Log	Depth		Geophysical Logs			
		Ft	m	Gamma	Sp	Res	Den
0-5 ft Siltstone and shale, brown		0	0				
5-15 ft Sandstone, light-gray, very fine grained; some siltstone							
15-20 ft Siltstone and carbonaceous shale, very fine grained		10					
20-25 ft Shale, carbonaceous, brownish-black							
25-30 ft Shale, gray		50					
30-35 ft Shale and coal, gray	PC	20					
35-40 ft Coal, shale, and siltstone, gray and white							
40-50 ft Shale, gray, silty							
50-55 ft Shale and coal, gray; shale is silty		100	30				
55-120 ft Sandstone, white and gray, fine-grained (Pictured Cliffs)							
		40					
		150					
		50					
		60					
		200					
		70					

# DRILL HOLE LOGS

Location Number DB B-17 Date Logged 2-01-79 Surface Elevation (ft) 5907.6

County & State San Juan County, N. M. Location SE<sup>1</sup>/<sub>4</sub> Sec. 5, T. 23 N., R. 13 W.

Map Alamo Mesa West, N. M. Drilled depth (ft) 120 Logged depth (ft) 120

Cored depth (ft) \_\_\_\_\_ Cored: ☐ Yes ☒ No Geologists: R. Jentgen

Drilling medium: ☐ Air ☐ Water ☒ Foam ☐ Mud Logger: Conservation Division

GEOPHYSICAL LOGS: Casper, Wyoming

Spontaneous potential (sp): Scale 20 mv/in. Logging speed 16-17 fpm

Resistivity (Res): Scale 20 ohms/in. Logging speed 16-17 fpm

Gamma (G): Scale 10 cps/in. \* Logging speed 16-17 fpm

Density (Den): Scale \_\_\_\_\_ Logging speed \_\_\_\_\_ fpm

Neutron (Neu): Scale \_\_\_\_\_ Logging speed \_\_\_\_\_ fpm

\* Subtract four (4) feet from natural gamma reading for correct vertical scale.

LITHOLOGY	Strip Log	Depth *		Geophysical Logs			
		Ft	m	Gamma	Sp	Res	Den
0-5 ft Sand, tan, fine-grained to very fine grained, unconsolidated		0	0				
5-10 ft Sand, brown, fine-grained to very fine grained, unconsolidated							
10-15 ft Sand, tan, very fine grained, shaly		10					
15-19 ft Coal, shaly							
19-28 ft Siltstone, light-brown		50					
28-46 ft Coal, dark-brown to black, dull luster		20					
46-50 ft Claystone and siltstone, gray to tan							
50-60 ft Siltstone, dark-gray; intermixed with very fine grained sandstone		100	30				
60-65 ft Siltstone, carbonaceous, dark-brown, very dirty							
65-70 ft Siltstone, light-gray, shaly		40					
70-85 ft Sandstone, light-gray, very fine grained, dirty, well-sorted		150	50				
85-90 ft Sandstone, light-gray, very fine grained, slightly carbonaceous; poor sorting							
90-120 ft Siltstone and claystone, light-brown to gray, shaly		200	60				
			70				

# DRILL HOLE LOGS

Location Number DB B-18 Date Logged 12-12-78 Surface Elevation (ft) 5939.4

County & State San Juan County, N. M. Location NE<sup>1</sup>/<sub>4</sub> Sec. 4, T. 23 N., R. 13 W.

Map Alamo Mesa West, N. M. Drilled depth (ft) 260 Logged depth (ft) 256

Cored depth (ft) \_\_\_\_\_ Cored: ☐ Yes ☒ No Geologists: R. Jentgen

Drilling medium: ☐ Air ☐ Water ☒ Foam ☐ Mud Logger: Water Resources Division

## GEOPHYSICAL LOGS:

Albuquerque, N. M.

Spontaneous potential (sp): Scale 100 mv/in. Logging speed 20 fpm

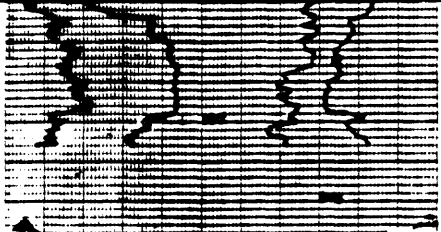
Resistivity (Res): Scale 50 ohms/in. Logging speed 20 fpm

Gamma (G): Scale 100 cps/in. Logging speed 20 fpm

Density (Den): Scale 5000 cps/in. Logging speed 20 fpm

Neutron (Neu): Scale \_\_\_\_\_ Logging speed \_\_\_\_\_ fpm

LITHOLOGY	Strip Log	Depth		Geophysical Logs			
		Fe	m	Gamma	Sp	Res	Den
0-10 ft Sand, tan, very fine grained; unconsolidated alluvium		0	0				
10-31 ft Shale, gray, silty							
31-32 ft Coal, shaly							
32-45 ft Shale, gray, silty			10				
45-75 ft Shale, light-gray, very fine grained, sandy			50				
75-85 ft Shale, gray, silty							
85-91 ft Coal, shaly			20				
91-110 ft Shale, gray, silty							
110-132 ft Shale, light-gray, very fine grained, sandy							
132-147 ft Coal; mixed with shale		100	30				
147-150 ft Shale, gray, silty, carbonaceous							
150-155 ft Shale, light-gray, sandy; sand is very fine grained							
155-165 ft Sandstone, light-gray, very fine grained, shaly, soft			40				
165-181 ft Shale, light-gray, silty			150				
181-190 ft Shale, dark-gray, carbonaceous			50				
190-207 ft Shale, gray, silty							
207-218 ft Coal							
218-230 ft Shale, gray, silty			60				
		200					
	PC		70				

LITHOLOGY	Strip Log	Depth		Geophysical Logs			
		Ft	m	Gamma	Sp	Res	Den
230-245 ft Sandstone, light-gray, very fine grained, shaly							
245-260 ft Sandstone, salt-and-pepper gray, very fine grained, shaly (Pictured Cliffs)		250	80				
			90				
		300					
			100				
			110				
		350					
			120				
			130				
		400					
			140				
		450					
			150				
			160				
		500					
			170				
			180				
		550					
			190				
		600					

# DRILL HOLE LOGS

Location Number DB B-19 Date Logged 12-14-78 Surface Elevation (ft) 5962.7

County & State San Juan County, N. M. Location SE $\frac{1}{4}$  Sec. 4, T. 23 N., R. 13 W.

Map Alamo Mesa West, N. M. Drilled depth (ft) 262 Logged depth (ft) 262

Cored depth (ft) 211.35 Cored: ☒ Yes ☐ No Geologists: P. Lambert

Drilling medium: ☐ Air ☐ Water ☒ Foam ☐ Mud Logger: Water Resources Division

## GEOPHYSICAL LOGS:

Albuquerque, N. M.

Spontaneous potential (sp): Scale 200 mv/in. Logging speed 20 fpm


Resistivity (Res): Scale 50 ohms/in. Logging speed 20 fpm

Gamma (G): Scale 100 cps/in. Logging speed 20 fpm

Density (Den): Scale 5000 cps/in. Logging speed 20 fpm

Neutron (Neu): Scale \_\_\_\_\_ Logging speed \_\_\_\_\_ fpm

LITHOLOGY	Strip Log	Depth		Geophysical Logs			
		Ft	m	Gamma	Sp	Res	Den
0-5 ft Sand, yellow, very fine grained		0	0				
5-10 ft Shale, yellow-gray, soft							
10-15 ft Shale, yellow, silty							
15-20 ft Shale, gray							
20-25 ft Shale, carbonaceous, black, coaly		10					
25-30 ft Shale, yellow to gray, silty							
30-35 ft Shale, dark-gray, soft							
35-40 ft Coal; some yellow-green, silty shale		50					
40-45 ft Shale, gray, soft		20					
45-50 ft Shale, yellow-gray, soft							
50-60 ft Shale, light-gray, silty, sandy							
60-65 ft Siltstone, light-gray		100	30				
65-75 ft Sandstone, light-gray, fine-grained							
75-80 ft Sandstone, light-gray, very fine grained, silty		40					
80-85 ft Coal; some light-gray, very fine grained, silty sandstone		150					
85-90 ft Shale, gray		50					
90-95 ft Shale, gray; some black, carbonaceous, coaly shale							
95-100 ft Coal; some dark-gray, carbonaceous shale		60					
100-105 ft Siltstone, light-gray, hard; some black, carbonaceous shale		200					
105-110 ft Coal; some gray, carbonaceous shale		70					

LITHOLOGY	Strip Log	Depth		Geophysical Logs			
		Ft	m	Gamma	Sp	Res	Den
110-115 ft Shale, gray to dark-gray							
115-120 ft Shale, dark-gray							
120-125 ft Shale, carbonaceous, black							
125-130 ft Coal; some dark-gray shale		250	80				
130-135 ft Coal							
135-140 ft Coal and shale, carbonaceous, black							
140-145 ft Shale, carbonaceous, black; some coal			90				
145-150 ft Coal; some gray shale		300					
150-155 ft Shale, gray, silty							
155-160 ft Shale, gray			100				
160-165 ft Coal; some dark-gray, carbonaceous shale							
165-170 ft Shale, gray; some coal							
170-185 ft Shale, gray		350	110				
185-190 ft Shale, dark-gray							
190-195 ft Shale, gray, silty							
195-200 ft Shale, dark-gray			120				
200-205 ft Coal; some black, carbonaceous shale							
205-210 ft Coal		400					
210-215 ft Coal; some black, carbonaceous shale, and gray shale			130				
215-225 ft Shale, dark-gray							
225-235 ft Sandstone, salt-and-pepper gray, fine-grained; abundant white grains as much as 10 mm; possibly calcite (Pictured Cliffs)		450	140				
235-260 ft Sandstone, salt-and-pepper gray, fine-grained to very fine grained, clayey							
			150				
		500					
			160				
			170				
		550					
			180				
		600	190				

Description of core from B-19

Total depth of hole (T.D.): 260.00 ft

Total thickness of coring: 39.35 ft

	<u>Feet</u>	
<u>Lithologic description</u>	<u>From</u>	<u>To</u>
<u>Interval 1</u> depth--122.00 - 150.00 ft		
Mixture of mud, siltstone, and coal fragments, gray . . .	122.00	126.00
Siltstone, carbonaceous, black, laminated; 10 percent coal . . . . .	126.00	126.65
Siltstone, dark-gray; 25 percent coal . . . . .	126.65	128.20
Coal, black, laminated; siltstone fragments as much as 10 mm in diam. . . . .	128.20	129.45
Siltstone, light-gray . . . . .	129.45	129.50
Coal, black, laminated . . . . .	129.50	129.95
Clay-shale, dark-gray; coal fragments as much as 10 mm in diam. . . . .	129.95	130.00
Coal, black; 5 percent siltstone . . . . .	130.00	130.20
Siltstone, dark-gray; 10 percent coal . . . . .	130.20	130.65
Coal, black, clean, laminated . . . . .	130.65	132.40
Siltstone, gray; coal fragments as much as 10 mm in diam. . . . .	132.40	132.55
Coal, black, clean, hard . . . . .	132.55	132.70
Siltstone, gray . . . . .	132.70	132.80
Coal, black, laminated; layers of siltstone less than 10 mm thick at 133.65 ft, 134.35 ft, 134.45 ft, and 136.65 ft . . . . .	132.80	136.85
Coal, black; 5 percent siltstone . . . . .	136.85	137.45
Silt-shale, light-gray, fissile; 15 percent coal in thin layers less than 2 mm thick . . . . .	137.45	137.60
Coal, black, laminated . . . . .	137.60	138.00
Coal, black, clean, laminated . . . . .	138.00	138.65
Siltstone, gray; coal fragments as much as 20 mm in diam. . . . .	138.65	141.00
Coal, black, clean, laminated . . . . .	141.00	141.75
Siltstone, tan; 40 percent coal; clayballs . . . . .	141.75	141.85
Coal, black, laminated; some vitrain . . . . .	141.85	143.60
Siltstone, light-gray . . . . .	143.60	143.65

Description of core from B-19 -- continued

	<u>Feet</u>	
<u>Lithologic description</u>	<u>From</u>	<u>To</u>
Siltstone, carbonaceous, dark-gray; 40 percent coal . . . . .	143.65	143.70
Siltstone, gray; coal fragments as much as 30 mm in diam. . . . .	143.70	144.00
Siltstone, gray; coal fragments as much as 20 mm in diam. . . . .	144.00	146.65
Siltstone, carbonaceous, gray; coal fragments as much as 20 mm in diam. . . . .	146.65	147.25
Siltstone, gray; coal fragments as much as 20 mm in diam. . . . .	147.25	147.60
Sandstone, calcareous, very fine grained, gray; coal fragments as much as 20 mm in diam. . . . .	147.60	147.90
Coal, black, laminated . . . . .	147.90	148.40
Siltstone, carbonaceous, brown; large coal fragments as much as 50 mm in diam. . . . .	148.40	149.10
Siltstone, dark-gray; coal fragments as much as 40 mm in diam. . . . .	149.10	150.00
Thickness of interval = 28.00 ft		
Thickness of coal in interval = 12.50 ft		
<u>Interval 2</u> depth--200.00 - 211.35 ft		
Mixture of coal, siltstone, and mud, gray . . . . .	200.00	200.40
Siltstone, carbonaceous; coal fragments as much as 10 mm in diam. . . . .	200.40	201.10
Coal, black, laminated; some vitrain; siltstone fragments as much as 5 mm in diam. . . . .	201.10	205.85
Siltstone, gray; coal fragments as much as 5 mm in diam. . . . .	205.85	206.45
Shale, carbonaceous, dark-gray, fissile; coal fragments . . . . .	206.45	207.00
Coal, black, laminated; some vitrain . . . . .	207.00	211.35
Thickness of interval = 11.35 ft		
Thickness of coal in interval = 9.10 ft		



# DRILL HOLE LOGS

Location Number DB B-20 Date Logged 12-12-78 Surface Elevation (ft) 5966.1

County & State San Juan County, N. M. Location NW $\frac{1}{4}$  Sec. 3, T. 23 N., R. 13 W.

Map Alamo Mesa West, N. M. Drilled depth (ft) 341 Logged depth (ft) 341

Cored depth (ft) \_\_\_\_\_ Cored: ☐ Yes ☒ No Geologists: R. Jentgen

Drilling medium: ☐ Air ☐ Water ☒ Foam ☐ Mud Logger: Water Resources Division

## GEOPHYSICAL LOGS:

Albuquerque, N. M.

Spontaneous potential (sp): Scale 100 mv/in. Logging speed 20 fpm

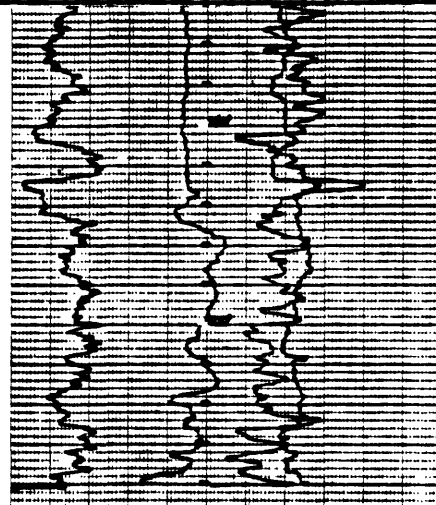
Resistivity (Res): Scale 50 ohms/in. Logging speed 20 fpm

Gamma (G): Scale 100 cps/on. Logging speed 20 fpm

Density (Den): Scale 5000 cps/in. Logging speed 20 fpm

Neutron (Neu): Scale \_\_\_\_\_ Logging speed \_\_\_\_\_ fpm

LITHOLOGY	Strip Log	Depth		Geophysical Logs			
		Ft	m	Gamma	Sp	Res	Den
0-3 ft Sand, tan, fine-grained; unconsolidated alluvium		0	0				
3-10 ft Shale, gray, silty							
10-16 ft Sandstone, tan, fine-grained, shaly		10					
16-19 ft Shale, brown, carbonaceous							
19-45 ft Shale, brownish-gray, silty		50					
45-54 ft Shale, gray, silty							
54-62 ft Sandstone, tan, very fine grained, shaly		20					
62-66 ft Shale, gray, silty							
66-72 ft Shale, dark-gray, carbonaceous							
72-78 ft Shale, gray, silty		100	30				
78-80 ft Coal							
80-85 ft Shale, gray, silty							
85-95 ft Siltstone, light-gray, sandy, shaly		40					
95-100 ft Sandstone, light-gray, very fine grained		150					
100-105 ft Sandstone, very light gray, very fine grained		50					
105-115 ft Sandstone, very light gray, very fine grained, silty							
115-120 ft Siltstone, light-gray, sandy		60					
120-125 ft Shale, dark-gray		200					
125-130 ft Shale, gray; some siltstone							
130-135 ft Shale, dark-gray; some siltstone							
135-140 ft Shale, carbonaceous, black		70					

LITHOLOGY	Strip Log	Depth		Geophysical Logs							
		Ft	m	Gamma	Sp	Res	Den				
140-145 ft Shale, carbonaceous, dark-gray to black, hard	PC	250	80								
145-165 ft Shale, gray, silty											
165-170 ft Shale, light-gray, silty											
170-175 ft Shale, gray, silty; some carbonaceous material											
175-180 ft Shale, gray; some carbonaceous shale and coal		300	90								
180-190 ft Coal											
190-195 ft Shale, gray, silty											
195-205 ft Shale, carbonaceous, black, coaly											
205-210 ft Shale, gray to black; some carbonaceous shale		350	110								
210-215 ft Shale, gray											
215-220 ft Shale, dark-gray											
220-225 ft Shale, dark-gray											
225-230 ft Siltstone, gray		400	120								
230-235 ft Siltstone, light-gray, sandy											
235-240 ft Shale, gray, silty, sandy											
240-280 ft No sample returned		500	160								
280-285 ft Shale, gray, sandy											
285-305 ft No sample returned											
305-310 ft Shale, gray, silty; poor samples											
310-340 ft Sandstone, salt-and-pepper light-gray, very fine grained, clayey, silty (Pictured Cliffs)		600	190								

# DRILL HOLE LOGS

Location Number DB B-21 Date Logged 12-05-78 Surface Elevation (ft) 6007.1

County & State San Juan County, N. M. Location NE 1/4 Sec. 3, T. 23 N., R. 13 W.

Map Alamo Mesa West, N. M. Drilled depth (ft) 340 Logged depth (ft) 340

Cored depth (ft) \_\_\_\_\_ Cored: ☐ Yes ☒ No Geologists: R. Jentgen

Drilling medium: ☐ Air ☐ Water ☒ Foam ☐ Mud Logger: Water Resources Division

## GEOPHYSICAL LOGS:

Albuquerque, N. M.

Spontaneous potential (sp): Scale 400 mv/in. Logging speed 20 fpm









Resistivity (Res): Scale 200 ohms/in. Logging speed 20 fpm

Gamma (G): Scale 100 cps/in. Logging speed 20 fpm

Density (Den): Scale 5000 cps/in. Logging speed 20 fpm

Neutron (Neu): Scale \_\_\_\_\_ Logging speed \_\_\_\_\_ fpm

LITHOLOGY	Strip Log	Depth		Geophysical Logs			
		Ft	m	Gamma	Sp	Res	Den
0-6 ft Sand, tan, fine-grained; unconsolidated alluvium		0	0				
6-21 ft Shale, tan, silty							
21-35 ft Shale, grayish-brown, silty							
35-45 ft Shale, tan, silty, sandy; sand is very fine grained		10					
45-56 ft Shale, gray, silty							
56-60 ft Shale, dark-gray, silty, carbonaceous		50					
60-68 ft Sandstone, white, very fine grained, shaly		20					
68-90 ft Sandstone, gray, fine-grained to very fine grained, shaly		100	30				
90-102 ft Shale, dark-gray, silty, hard							
102-105 ft Shale, dark-gray, carbonaceous							
105-117 ft Sandstone, light-gray, fine-grained to very fine grained, shaly		40					
117-119 ft Coal		150					
119-130 ft Shale, gray, silty		50					
130-144 ft Siltstone, gray, shaly							
144-159 ft Sandstone, white, very fine grained, shaly							
159-166 ft Shale, dark-gray, carbonaceous, coaly		200	60				
166-187 ft Shale, gray, silty, sandy; very fine grained sand							
187-189 ft Coal		70					


LITHOLOGY	Strip Log	Depth		Geophysical Logs			
		Ft	m	Gamma	Sp	Res	Den
189-197 ft Shale, gray, silty							
197-200 ft Coal, shaly, dirty							
200-216 ft Coal							
216-225 ft Shale, dark-gray, carbonaceous, sandy; very fine grained sand		250	80				
225-228 ft Coal							
228-232 ft Shale, dark-gray, carbonaceous							
232-235 ft Coal			90				
235-239 ft Shale, light-gray, silty							
239-260 ft Sandstone, gray, fine-grained to very fine grained, shaly, soft	PC	300					
260-275 ft Shale, gray, silty			100				
275-280 ft Sandstone, salt-and-pepper gray, very fine grained, shaly							
280-288 ft Coal		350	110				
288-340 ft Sandstone, salt-and-pepper gray, fine-grained, soft, shaly (Pictured Cliffs)							
			120				
		400					
			130				
		450	140				
			150				
		500	160				
			170				
		550					
			180				
		600	190				

# DRILL HOLE LOGS

Location Number DB B-22 Date Logged 12-04-78 Surface Elevation (ft) 5984.4  
 County & State San Juan County, N. M. Location SW $\frac{1}{4}$  Sec. 3, T. 23 N., R. 13 W.  
 Map Alamo Mesa West, N. M. Drilled depth (ft) 280 Logged depth (ft) 280  
 Cored depth (ft) \_\_\_\_\_ Cored: ☐ Yes ☒ No Geologists: R. Jentgen  
 Drilling medium: ☐ Air ☐ Water ☒ Foam ☐ Mud Logger: Water Resources Divisio

GEOPHYSICAL LOGS: Albuquerque, N. M.  
 Spontaneous potential (sp): Scale 400 mv/in. Logging speed 20 fpm  
 Resistivity (Res): Scale 100 ohms/in. Logging speed 20 fpm  
 Gamma (G): Scale 100 cps/in. Logging speed 20 fpm  
 Density (Den): Scale 5000 cps/in. Logging speed 20 fpm  
 Neutron (Neu): Scale \_\_\_\_\_ Logging speed \_\_\_\_\_ fpm

LITHOLOGY	Strip Log	Depth		Geophysical Logs			
		Ft	m	Gamma	Sp	Res	Den
0-33 ft Shale, tan, silty		0	0				
33-45 ft Shale, gray, silty, sandy; very fine grained sand							
45-47 ft Coal							
47-65 ft Shale, gray, silty		10					
65-70 ft Sandstone, gray, very fine grained, silty							
70-81 ft Shale, dark-gray, carbonaceous, coaly		50					
81-110 ft Shale, gray, silty		20					
110-120 ft Sandstone, light-gray, very fine grained, shaly							
120-130 ft Shale, dark-gray, silty		100	30				
130-132 ft Shale, dark-gray, carbonaceous							
132-144 ft Coal		40					
144-150 ft Shale, dark-gray, silty							
150-156 ft Shale, black, coaly		150					
156-172 ft Shale, gray, silty		50					
172-175 ft Coal							
175-180 ft Shale, dark-gray							
180-210 ft Sandstone, light-gray, fine-grained, shaly		200	60				
210-218 ft Coal		70					

LITHOLOGY	Strip Log	Depth		Geophysical Logs			
		Ft	m	Gamma	Sp	Res	Den
218-240 ft Sandstone, light-gray, fine-grained, shaly	PC						
240-280 ft Sandstone, salt-and-pepper gray, fine-grained to very fine grained, shaly (Pictured Cliffs)		250	80				
			90				
		300					
			100				
		350	110				
			120				
		400					
			130				
			140				
		450					
			150				
		500					
			160				
			170				
		550					
			180				
		600	190				

# DRILL HOLE LOGS

Location Number DB B-23 Date Logged 12-05-78 Surface Elevation (ft) 6009.6  
 County & State San Juan County, N. M. Location SE $\frac{1}{4}$  Sec. 3, T. 23 N., R. 13 W.  
 Map Alamo Mesa West, N. M. Drilled depth (ft) 300 Logged depth (ft) 300  
 Cored depth (ft) 261.0 Cored: ☒ Yes ☐ No Geologists: R. Jentgen  
 Drilling medium: ☐ Air ☐ Water ☒ Foam ☐ Mud Logger: Water Resources Division

## GEOPHYSICAL LOGS:

Albuquerque, N. M.

Spontaneous potential (sp): Scale 400 mv/in. Logging speed 20 fpm  
 Resistivity (Res): Scale 200 ohms/in. Logging speed 20 fpm  
 Gamma (G): Scale 100 cps/in. Logging speed 20 fpm  
 Density (Den): Scale 5000 cps/in. Logging speed 20 fpm  
 Neutron (Neu): Scale \_\_\_\_\_ Logging speed \_\_\_\_\_ fpm

LITHOLOGY	Strip Log	Depth		Geophysical Logs			
		Ft	m	Gamma	Sp	Res	Den
0-18 ft Alluvium; mixture of mud and sand		0	0				
18-43 ft Shale; alternating tan, silty, sandy shale and light-gray, silty shale about every foot		10					
43-44 ft Sandstone, red, very fine grained, shaly; possibly burned coal		50					
44-61 ft Shale, gray, silty		20					
61-62 ft Shale, black, carbonaceous							
62-63 ft Shale, gray, silty							
63-64 ft Shale, black, carbonaceous							
64-80 ft Shale, dark-gray, silty		100	30				
80-84 ft Coal							
84-105 ft Shale, dark-gray, silty							
105-120 ft Sandstone, gray, very fine grained, soft, shaly		40					
120-136 ft Shale, gray, silty							
136-139 ft Coal		150					
139-143 ft Shale, gray, silty		50					
143-144 ft Coal, shaly							
144-155 ft Shale, gray, silty							
155-157 ft Shale, light-gray, very hard; siderite cemented		60					
157-170 ft Shale, yellowish-gray, silty		200					
170-176 ft Shale, gray, silty, sandy; very fine grained sand							
176-185 ft Coal		70					

LITHOLOGY	Strip Log	Depth		Geophysical Logs			
		Ft	m	Gamma	Sp	Res	Den
185-186 ft Shale, black, carbonaceous							
186-191 ft Coal							
191-196 ft Shale, gray, silty							
196-197 ft Coal							
197-212 ft Shale, gray, silty, sandy; very fine grained sand	<div><div></div><div></div><div></div><div></div><div></div></div> <div>PC</div>	250	80				
212-216 ft Coal							
216-246 ft Shale, gray, silty, sandy; very fine grained sand			90				
246-251 ft Coal		300					
251-254 ft Shale, dark-gray, carbonaceous							
254-257 ft Coal			100				
257-272 ft Shale, dark-gray, silty							
272-300 ft Sandstone, salt-and-pepper gray, fine-grained to very fine grained, silty (Pictured Cliffs)		350	110				
			120				
		400					
			130				
			140				
		450					
			150				
		500					
			160				
			170				
		550					
			180				
		600	190				



Description of core from B-23

Total depth of hole (T.D.): 300.00 ft

Total thickness of coring: 45.85 ft

	<u>Feet</u>	
<u>Lithologic description</u>	<u>From</u>	<u>To</u>
<u>Interval 1</u> depth--79.00 - 88.25 ft		
Siltstone, gray; coal fragments as much as 10 mm in diam. . . . .	79.00	80.55
Siltstone, gray; coal fragments as much as 25 mm in diam. . . . .	80.55	83.30
Shale, carbonaceous, dark-brown, fissile; coal fragments as much as 25 mm in diam. . . . .	83.30	83.50
Siltstone, gray; coal fragments as much as 25 mm in diam. . . . .	83.50	84.10
Shale, carbonaceous, grayish-black, fissile . . . . .	84.10	84.30
Coal, black, laminated . . . . .	84.30	84.75
Siltstone, tan . . . . .	84.75	84.80
Coal, black, laminated . . . . .	84.80	85.30
Siltstone, tan . . . . .	85.30	85.35
Coal, black, laminated . . . . .	85.35	85.90
Siltstone, tan; coal fragments as much as 35 mm in diam. . . . .	85.90	86.00
Coal, black . . . . .	86.00	86.15
Shale, carbonaceous, black, fissile; 40 percent coal . . . . .	86.15	86.50
Siltstone, carbonaceous, dark-brown; 30 percent coal . . . . .	86.50	87.15
Siltstone, gray; coal fragments as much as 20 mm in diam. . . . .	87.15	88.25
Thickness of interval = 9.25 ft		
Thickness of coal in interval = 1.65 ft		
<u>Interval 2</u> depth--182.50 - 199.10 ft		
Siltstone, gray; large coal fragments as much as 30 mm in diam. . . . .	182.50	184.00
Shale, carbonaceous, grayish-black, fissile . . . . .	184.00	184.95
Coal, black, laminated; shale fragments as much as 25 mm in diam.; some vitrain . . . . .	184.95	187.00

Description of core from B-23 -- continued

<u>Lithologic description</u>	<u>Feet</u>	
	<u>From</u>	<u>To</u>
Siltstone, tan; very thin layers of coal less than 1 mm thick . . . . .	187.00	187.10
Coal, black, laminated; shale fragments as much as 5 mm in diam. . . . .	187.10	188.90
Siltstone and coal, gray and black, thin alternating layers 1 mm thick . . . . .	188.90	188.95
Coal, black, laminated; shale fragments as much as 5 mm in diam. . . . .	188.95	189.00
Coal, black, laminated . . . . .	189.00	189.05
Siltstone, carbonaceous, black; 40 percent coal . . . . .	189.05	189.25
Coal, black, laminated; siltstone fragments as much as 15 mm in diam. . . . .	189.25	189.50
Siltstone, dark-gray; coal fragments as much as 15 mm in diam. . . . .	189.50	189.75
Siltstone, light-gray; coal fragments as much as 10 mm in diam. . . . .	189.75	189.90
Siltstone, dark-gray; coal fragments as much as 10 mm in diam. . . . .	189.90	190.10
Coal, black; siltstone fragments as much as 30 mm in diam. . . . .	190.10	191.10
Coal, black; 40 percent shale . . . . .	191.10	191.45
Shale, carbonaceous, dark-gray . . . . .	191.45	191.80
Siltstone, gray; coal fragments as much as 30 mm in diam. . . . .	191.80	194.70
Siltstone, carbonaceous, dark-gray . . . . .	194.70	196.05
Coal, black, laminated; shale fragments as much as 30 mm in diam. . . . .	196.05	197.40
Siltstone, gray; coal fragments as much as 35 mm in diam. . . . .	197.40	198.00
Sandstone, very fine grained, light-gray; very thin coal layers less than 2 mm thick . . . . .	198.00	199.10
Thickness of interval = 16.60 ft		
Thickness of coal in interval = 6.90 ft		
<u>Interval 3</u> depth--241.00 - 261.00 ft		
Siltstone, gray; coal fragments as much as 10 mm in diam. . . . .	241.00	242.00
Sandstone, calcareous, very fine grained, gray . . . . .	242.00	242.30

Description of core from B-23 -- continued

<u>Lithologic description</u>	<u>Feet</u>	
	<u>From</u>	<u>To</u>
Siltstone, gray, clean . . . . .	242.30	245.10
Siltstone, gray; coal fragments as much as 10 mm in diam. . . . .	245.10	246.10
Siltstone, carbonaceous, dark-gray . . . . .	246.10	246.70
Coal, black, laminated, clean . . . . .	246.70	248.00
Coal, black, laminated; shale fragments as much as 15 mm in diam. . . . .	248.00	248.55
Coal, black, laminated, clean . . . . .	248.55	249.90
Coal, black, laminated; shale fragments as much as 10 mm in diam. . . . .	249.90	250.50
Coal, black, laminated, clean . . . . .	250.50	252.00
Shale, carbonaceous, dark-gray, laminated . . . . .	252.00	252.75
Siltstone, gray; coal fragments as much as 10 mm in diam. . . . .	252.75	253.80
Shale, dark-gray, fissile . . . . .	253.80	254.15
Coal, black, laminated; small scattered silt particles . . . . .	254.15	255.05
Coal, black, laminated; some vitrain . . . . .	255.05	257.00
Shale, carbonaceous, black, laminated; 50 percent coal . . . . .	257.00	257.50
Siltstone, dark-gray; coal fragments as much as 40 mm in diam. . . . .	257.50	259.85
Sandstone, fine-grained, gray; angular grains . . . . .	259.85	261.00
Thickness of interval = 20.00 ft		
Thickness of coal in interval = 8.15 ft		