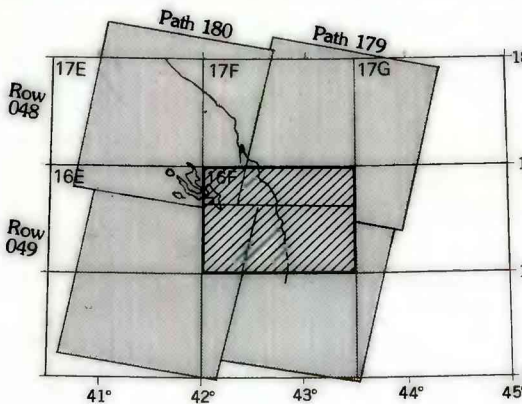


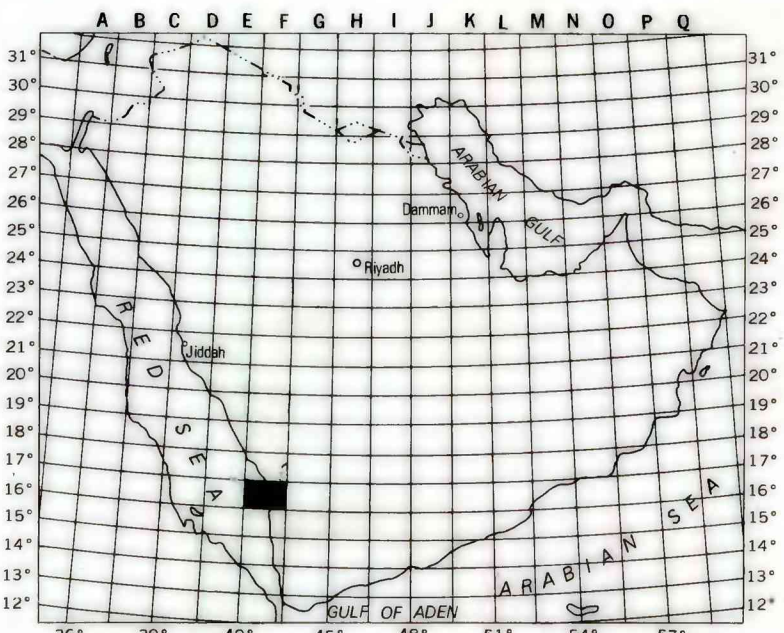
Satellite Image and Adjoining Sheet Index



| Path/row | Image ID | Date acquired |
|----------|--------------|---------------|
| 179/048 | 2276-06475-7 | Oct. 25, 1975 |
| 179/049 | 1082-07011-7 | Oct. 13, 1972 |
| 180/048 | 1353-07063-7 | Jul. 11, 1973 |
| 180/049 | 1083-07065-7 | Oct. 14, 1972 |

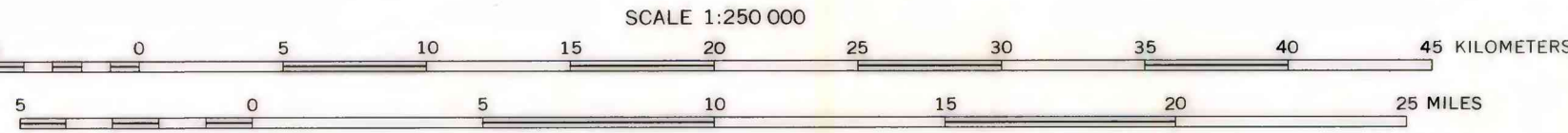
Imagery acquired by NASA Landsat
Multispectral Scanner (MSS)

| Adjoining Sheet Index | | |
|-----------------------|----------------|------------|
| 17E Jibāl Ḥayil | 17F Wādī Baysh | 17G Najrān |
| 16E Jazā'ir Farasān | 16F Jizān | |



Index to 1:250,000-scale Landsat image maps
of the Arabian Peninsula showing location
of the Jizān Quadrangle, 16 F

Prepared by the United States Geological Survey for the
Kingdom of Saudi Arabia from computer enhanced
Landsat MSS band 7 imagery.
Imagery controlled to photoidentified ground positions.
The root-mean-square error in position of well-defined
features in relation to the graticule is approximately 210
meters.
Transverse Mercator Projection



Magnetic declination for 1980
is 1°13' E over entire area.
Annual rate of change 3' E

U.S. GEOLOGICAL SURVEY
OPEN FILE REPORT 82-213
This map is preliminary and
has not been reviewed for
conformity with U.S.G.S. standards.

LANDSAT IMAGE MAP OF THE
JĪZĀN QUADRANGLE
SHEET 16F
KINGDOM OF SAUDI ARABIA
1982