



EXPLANATION

SAMPLE SITES--Letters are explained on table 1.

□ Anomalous site--sample locality at which the concentration is considered to deviate from the upper limit of normal background values, as determined by inspection of histograms, percentiles, and enrichment relative to crustal abundance.

A Concentration

NOTE

This map is one of a series of geochemical maps concerning the Petersburg area, southeast Alaska. For discussion of sample description, collection methods, media selection, sample preparation, statistical data, and analytical techniques, see Cathrall and others (1983)

REFERENCE

Cathrall, J. B., Day, G. W., Hoffman, J. D., and McDaniel, S. K., 1983, A listing and statistical summary of analytical results for pebbles, stream sediments, and heavy-mineral concentrates from stream sediment, Petersburg area, southeast Alaska: U.S. Geological Survey Open-File Report 83-420-A.

Table 1.--Copper in 1430 nonmagnetic samples of heavy-mineral concentrates from stream sediments, Petersburg area, southeast Alaska.

[Concentrations in parts per million; <, detected, but less than value shown; N, not detected at limit of detection or at value shown. Arithmetic mean, 94.4; standard deviation, 150; geometric mean, 50.3, and geometric deviation, 3; based on unqualified values within the sample population.]

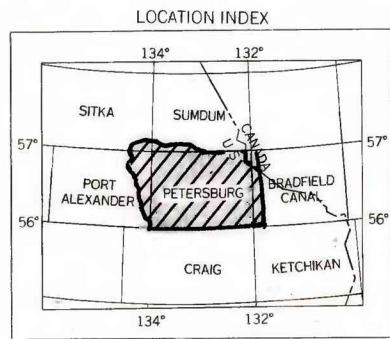

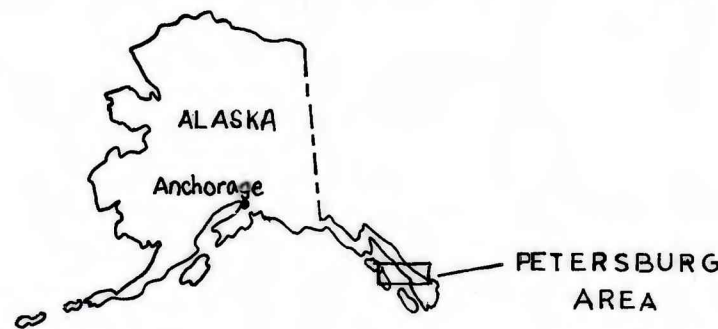
Concentration	Map symbol	Frequency	Percentile
2,000	A	3	100
1,500	B	1	99.79
1,000	C	4	99.72
700	D	12	99.44
500	F	19	98.60
300	H	38	97.27
200	J	79	94.62
150	K	189	89.09
100	L	182	75.87
70	M	84	63.15
50	N	181	57.27
30	O	110	44.62
20	P	147	36.92
15	R	131	26.64
10	S	177	17.48
<10	T	70	5.10
10N	X	3	0.21
			0.00

DISTRIBUTION AND ABUNDANCE OF COPPER, DETERMINED BY SPECTROGRAPHIC ANALYSIS,
IN NONMAGNETIC FRACTION OF HEAVY-MINERAL CONCENTRATES FROM
STREAM SEDIMENTS, PETERSBURG AREA, SOUTHEAST ALASKA

By
John B. Cathrall, Gordon W. Day, James D. Hoffman,
and Steven K. McDaniel

1983

Base from U.S. Geological Survey Petersburg, 1960;
Bradfield Canal, 1955; Sundum, 1961, 1971; Port
Alexander, 1951, 1977; Sitka, 1951, 1970



This report is preliminary and has not been
reviewed for conformity with U.S. Geological
Survey editorial standards.