



MARCH 1984

APPROXIMATE WATER-LEVEL CHANGES IN WELLS IN THE CHICOT AND EVANGELINE AQUIFERS, 1977-84 AND 1983-84, AND MEASURED COMPACTION, 1973-84, IN THE HOUSTON-GALVESTON REGION, TEXAS

MARCH 1984

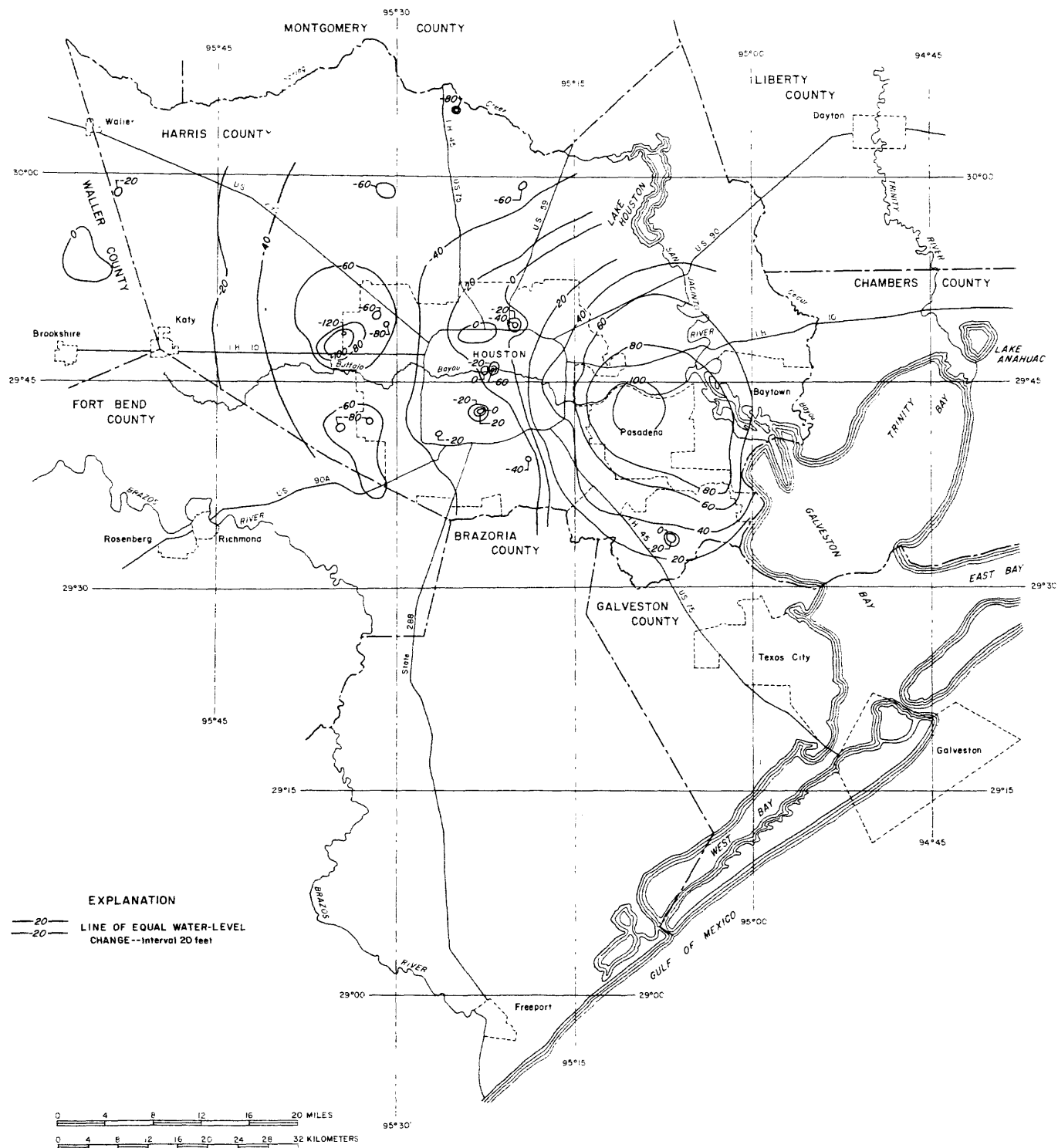
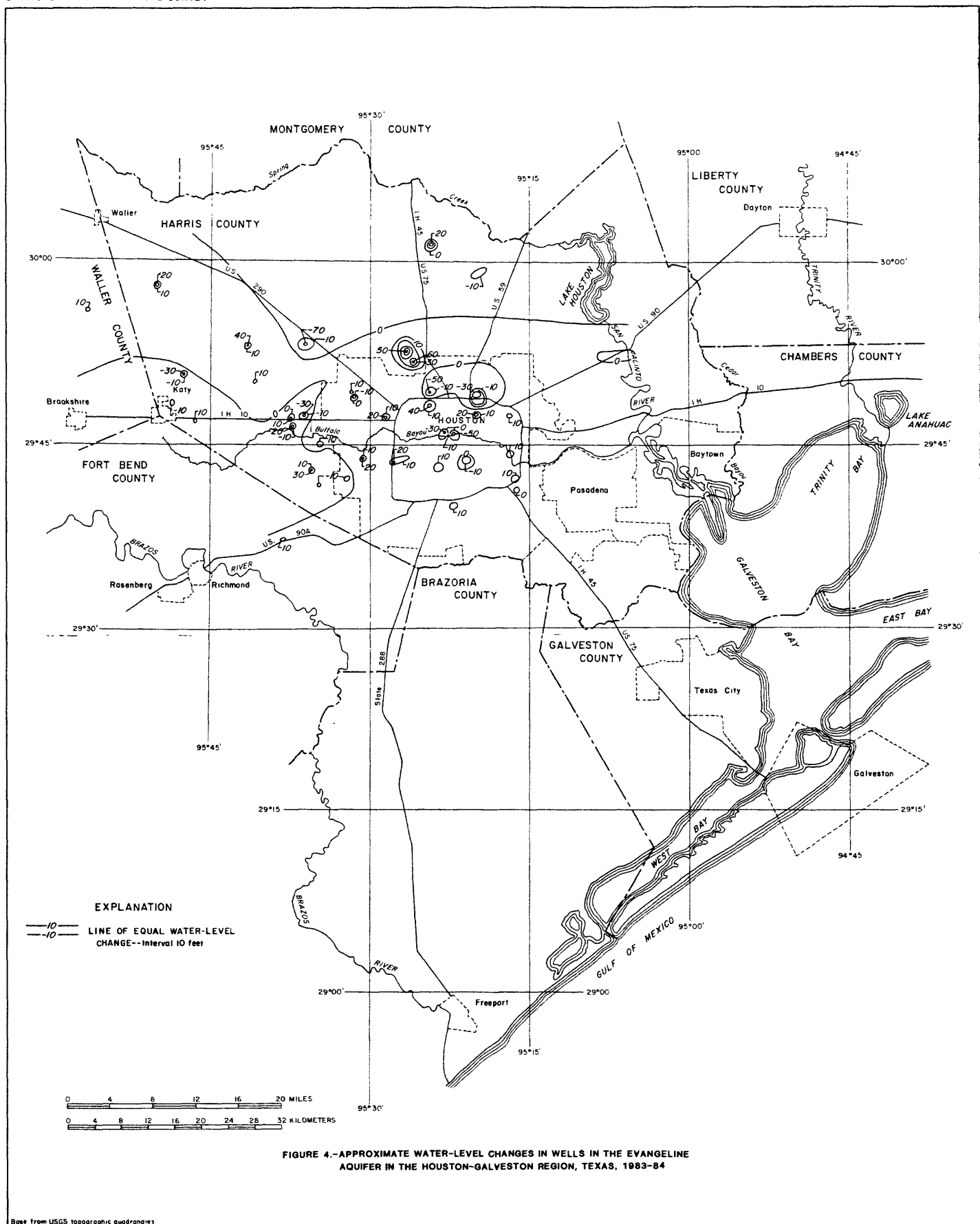


FIGURE 3.—APPROXIMATE WATER-LEVEL CHANGES IN WELLS IN THE EVANGELINE AQUIFER IN THE HOUSTON-GALVESTON REGION, TEXAS, 1977-84

APPROXIMATE WATER-LEVEL CHANGES IN WELLS IN THE CHICOT AND EVANGELINE AQUIFERS, 1977-84
AND 1983-84, AND MEASURED COMPACTION, 1973-84, IN THE HOUSTON-GALVESTON REGION, TEXAS

By
J.L. BTRAUSE

MARCH 1984



APPROXIMATE WATER-LEVEL CHANGES IN WELLS IN THE CHICOT AND EVANGELINE AQUIFERS, 1977-84
AND 1983-84, AND MEASURED COMPACTION, 1973-84, IN THE HOUSTON-GALVESTON REGION, TEXAS

By
J.L. STRAUSE

MARCH 1984

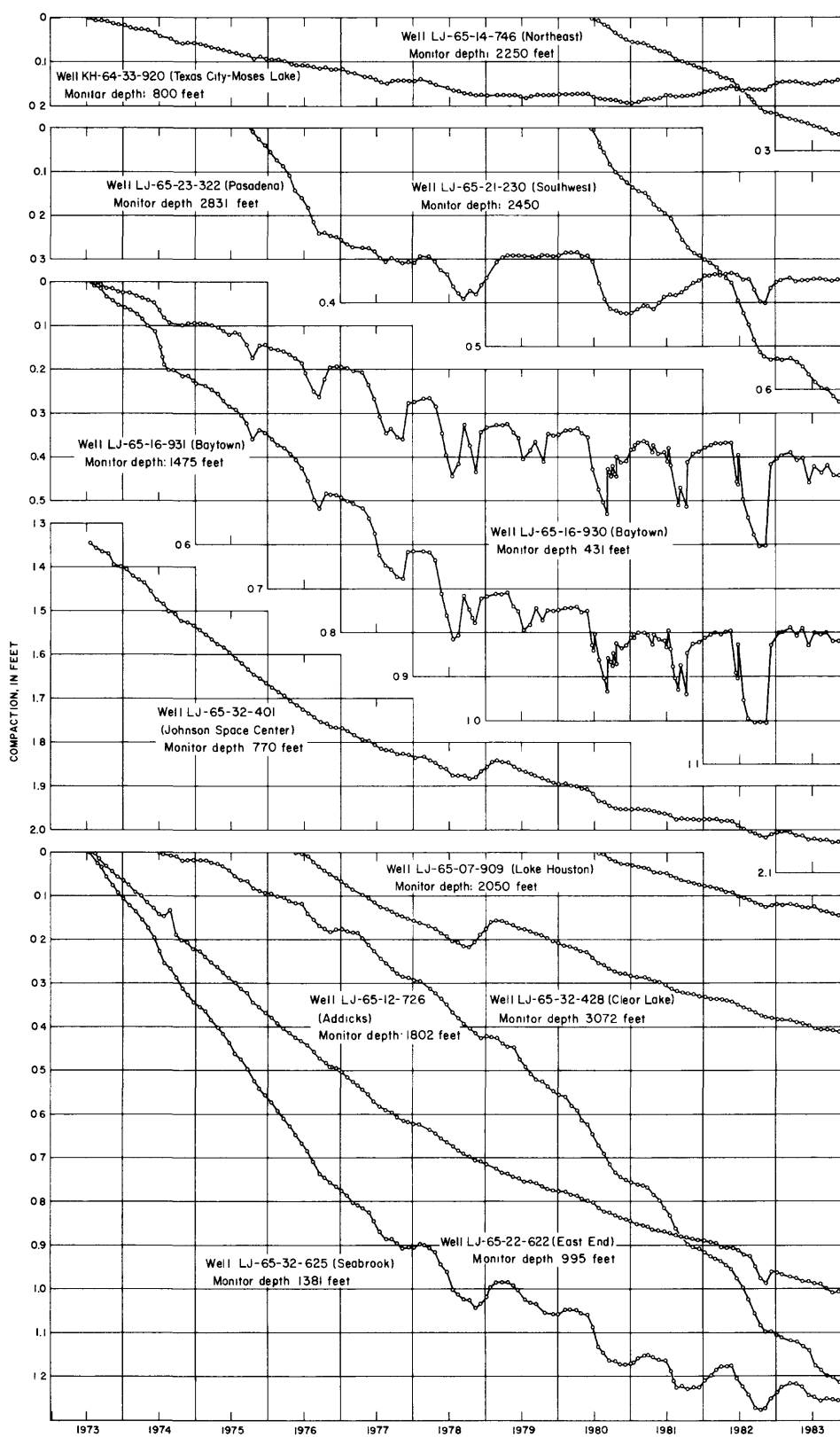


FIGURE 5.-MEASURED COMPACTION, 1973-84, IN THE HOUSTON-GALVESTON REGION, TEXAS

APPROXIMATE WATER-LEVEL CHANGES IN WELLS IN THE CHICOT AND EVANGELINE AQUIFERS, 1977-84
AND 1983-84, AND MEASURED COMPACTION, 1973-84, IN THE HOUSTON-GALVESTON REGION, TEXAS

By
J.L. STRAUSE

MARCH 1984

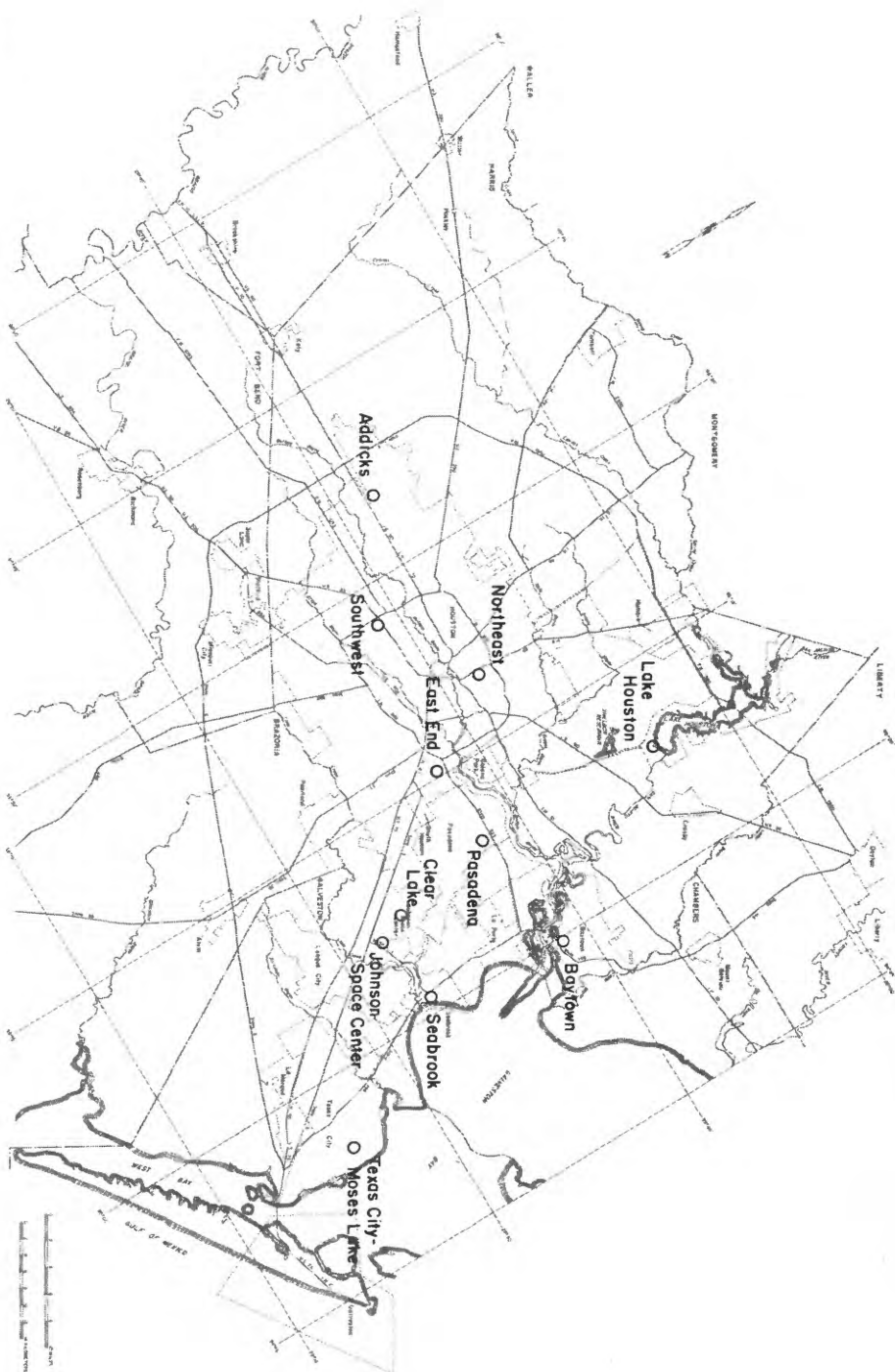


FIGURE 8.-LOCATIONS OF BOREHOLE EXTENSOMETERS

APPROXIMATE WATER-LEVEL CHANGES IN WELLS IN THE CHICOT AND EVANGELINE AQUIFERS, 1977-84
AND 1983-84, AND MEASURED COMPACTION, 1973-84, IN THE HOUSTON-GALVESTON REGION, TEXAS

BY

J.L. STRAUSE

MARCH 1984