

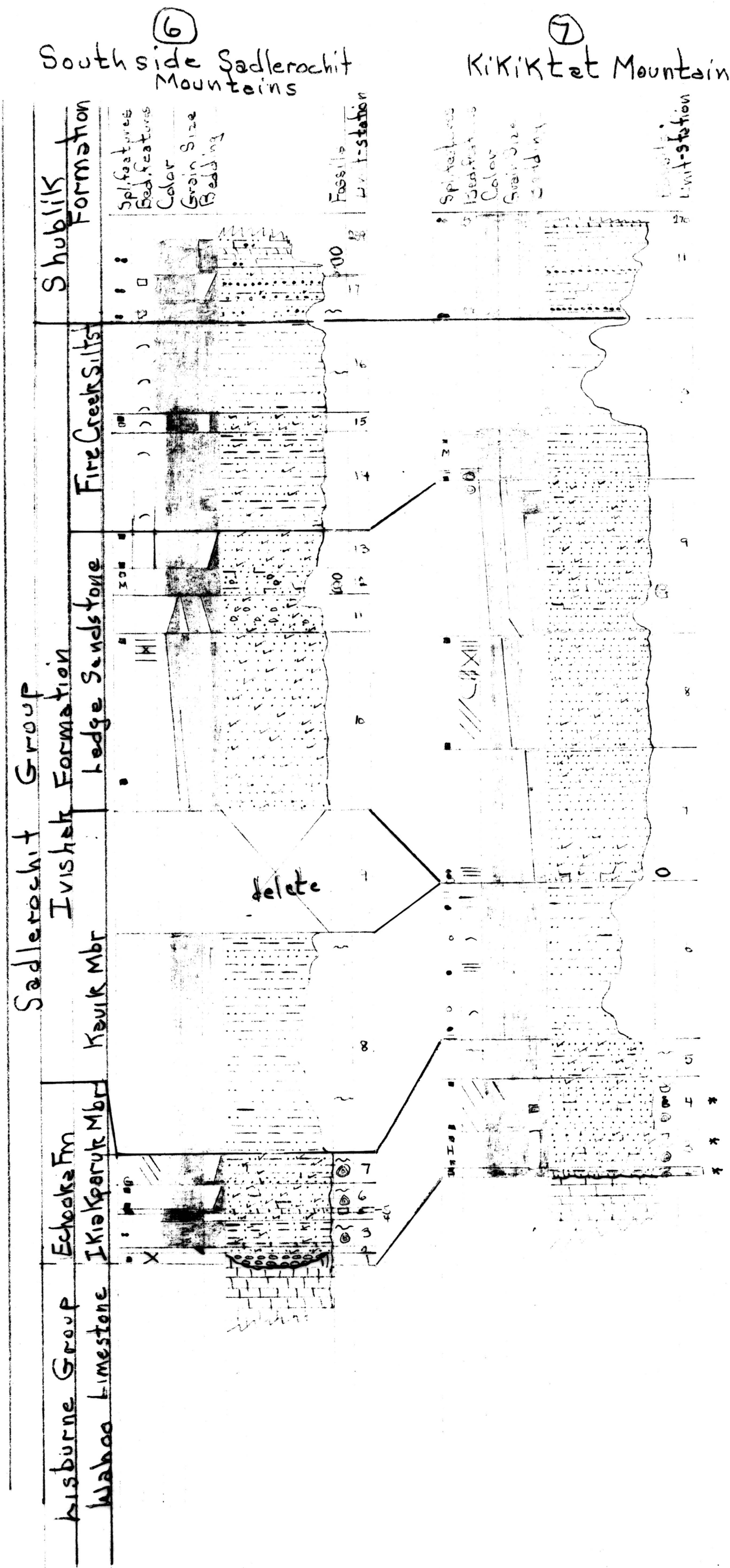
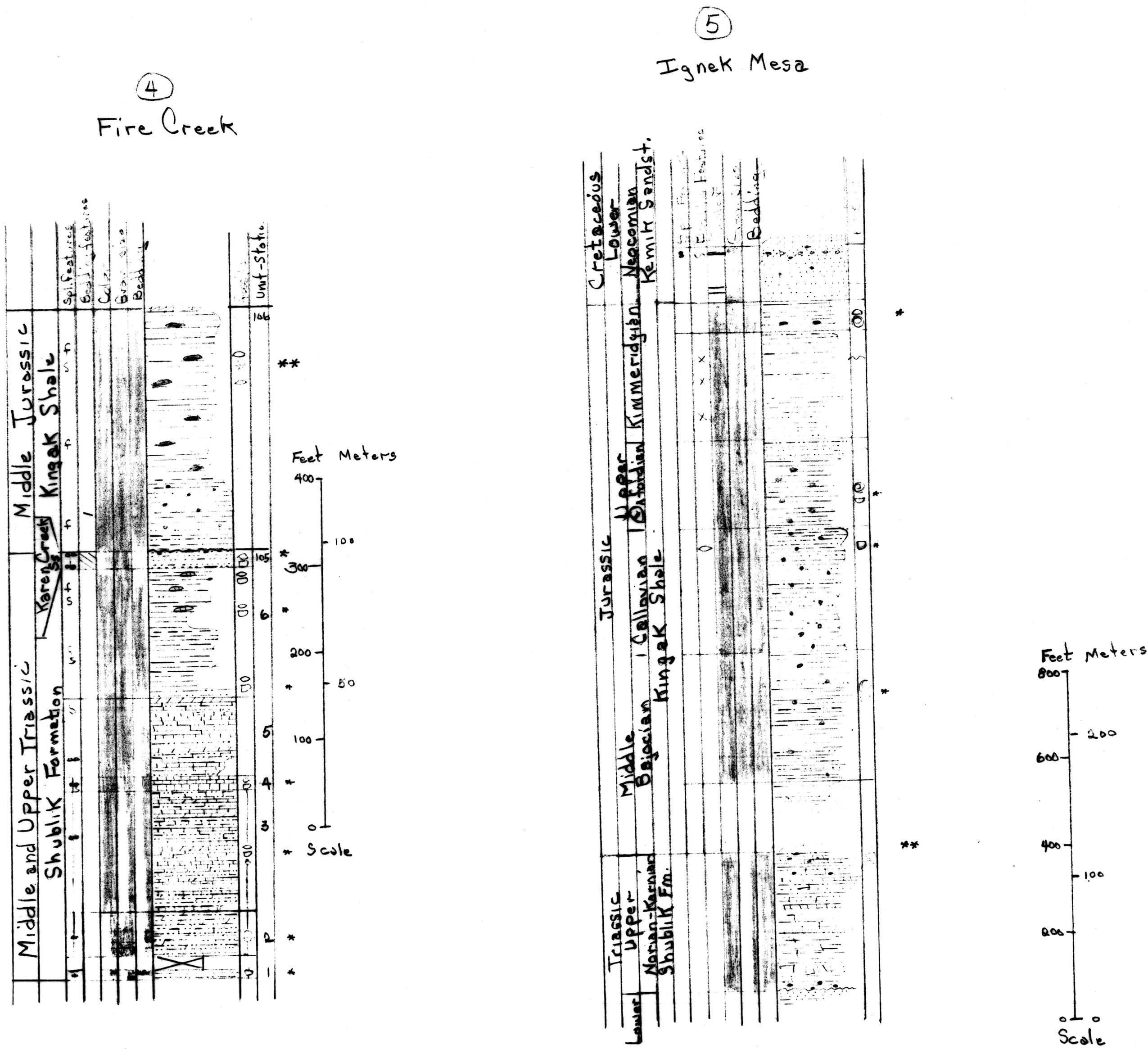


Location map showing year and station number for measured sections



MEASURED SECTIONS OF LATE PALEOZOIC AND MESOZOIC ROCKS , MOUNT MICHELSON QUADRANGLE, ALASKA

By
Robert L. Dettmerman

1984

This map is preliminary and has not been reviewed for conformity with U.S. Geological Survey editing standards and stratigraphic nomenclature.