

UNITED STATES DEPARTMENT OF THE INTERIOR
GEOLOGICAL SURVEY

PRELIMINARY GEOLOGIC MAP OF YUCCA MOUNTAIN
NYE COUNTY, NEVADA
WITH GEOLOGIC SECTIONS

By

ROBERT B. SCOTT AND JERRY BONK

Open-File Report 84-494

Prepared in cooperation with the
U.S. Department of Energy
(Interagency Agreement DE-AI08-78ET44802)

This map is preliminary and has not been reviewed for conformity with U.S. Geological Survey editorial standards and stratigraphic nomenclature.

Denver, Colorado
1984

**PRELIMINARY GEOLOGIC MAP OF YUCCA MOUNTAIN
NYE COUNTY, NEVADA**

by

Robert B. Scott and Jerry Bonk

DESCRIPTION OF MAP UNITS

[Color designations from E. N. Goddard and others, 1948, Rock-color chart: National Research Council, Washington, D.C. (reprinted by Geological Society of America, 1975)]

- QTac** **ALLUVIUM AND COLLUVIUM.** (0-45m)--stream, fan, and terrace deposits of sand, cobbles, and boulders, locally cemented by caliche. Locally includes eolian deposits. Boundary between QTac and bedrock drawn where interpolation between bedrock exposures is not feasible
- RHYOLITE OF FORTY MILE CANYON:**
- RHYOLITE OF PINNACLES RIDGE:**
- Tfpf** Lava flows. (0-75 m)--light-gray (N7) to dark-gray (N3) devitrified to vitrophyric lava flow; abundant phenocrysts of quartz, alkali feldspar, plagioclase, biotite, and magnetite
- Tfpp** Pyroclastic rocks. (0-45 m)--white (N9) to moderate-pink (5R 7/4) pyroclastic-fall and reworked tuff
- RHYOLITE OF COMB PEAK:**
- Tfcf** Lava flows. (0-100 m)--light-gray (N7) to grayish-pink (5R 8/2) devitrified and light-gray (N7) to black (N1) vitrophyric lava flow; phenocrysts of plagioclase, alkali feldspar, hornblende, quartz, magnetite, biotite, and sphene
- Tfcp** Pyroclastic rocks. (0-30 m)--white (N9) to moderate-pink (5R 7/4), locally zeolitized pyroclastic-fall and ash-flow tuff and tuff breccia
- RHYOLITE OF VENT PASS:**
- Tfvf** Lava flows. (0-60 m)--medium-light-gray (N6), moderate-pink (5R 7/4), and pale-red-purple (5RP 6/2) devitrified, and medium-gray (N5) to grayish-green (10GY 5/2) vitrophyric lava flow; partly brecciated and silicified; phenocrysts of alkali feldspar, plagioclase, hornblende, magnetite, and sphene
- Tfvp** Pyroclastic rocks. (0-8 m)--tuff breccia and zeolitized ash-fall and ash-flow tuff
- RHYOLITE OF BLACK GLASS CANYON:**
- Tfbf** Lava flows. (0-30 m)--medium-gray (N5) to brownish-gray (5YR 4/1), devitrified lava flows; phenocrysts of alkali feldspar, plagioclase, hornblende, and magnetite
- Tfbp** Pyroclastic rocks. (0-25 m)--tuff and tuff breccia

Tbd BASALT DIKES OF YUCCA MOUNTAIN:
 Fine-grained, olivine-bearing; occurs as thin dikes, locally with scoria and palagonite and possible vent breccia; commonly intruded along faults.

TIMBER MOUNTAIN TUFF:

RAINIER MESA MEMBER:

Tmrw Welded ash-flow tuff. (0-40+ m)--partially welded to moderately welded, rhyolitic, devitrified interior of a simple cooling unit of a pumiceous ash-flow tuff. Color varies from very light gray (N8) to pinkish gray (5YR 8/1). Phenocrysts form 15-20 percent of the rock and consist principally of alkali feldspar and quartz with sparse plagioclase and biotite. Cognate pumice fragments range in size from 0.2 to 3 cm

Tmrn Nonwelded ash-flow tuff. (0-75+ m)--vitric envelope at base and top and at lateral margins of the cooling unit described above. Color is grayish pink (5R 8/2) to grayish orange pink (10R 8/2). Cognate pumice fragments range in size from 0.2 to 2 cm. Phenocrysts as described above comprise only about 10 percent of the rock

bt BEDDED TUFF:
Pyroclastic rocks. (0-60 m)--including pyroclastic-fall tuffs, minor nonwelded ash-flow tuffs, and reworked tuffs

RHYOLITE OF WINDY WASH:

Twf Lava flows. (0-110 m)--light-gray (N7) to dark-gray (N3) devitrified to vitrophyric lava flows; abundant phenocrysts of quartz, alkali feldspar, plagioclase, biotite, and sphene

Twp Pyroclastic rocks. (0-15 m)--zeolitized pyroclastic-fall tuff, tuff breccias, and reworked tuffs

PAINTBRUSH TUFF:

TIVA CANYON MEMBER:

cu Undifferentiated. (90-140 m)--multiple-flow compound cooling unit of a compositionally zoned rhyolitic to quartz latitic ash-flow tuff. See description of zones below

ccr Caprock zone. (25+ m)--quartz-latitic upper part of the cooling unit that caps Yucca Mountain. This zone consists of five subzones, from top to bottom: (1) a moderate-orange-pink (10R 7/4) to moderate-reddish-orange (10R 6/6) nonwelded to partially welded glassy top that is eroded except where locally preserved on downthrown fault blocks; (2) a grayish-brown (5YR 3/2) densely welded vitrophyre locally developed; (3) a pale-brown (5YR 5/2) to moderate-brown (5YR 4/4) densely welded subzone; near the northern end of Yucca Mountain, fragments of the upper lithophysal zone as much as 30 cm in diameter (see description below) are included; (4) a pale-yellowish-brown (10YR 6/2) moderately to densely welded subzone; and (5) a light-gray (N7) to light-brownish-gray (5YR 6/1) moderately welded subzone. Phenocrysts compose 15 percent of the rock and include abundant alkali feldspar, sparse plagioclase, rare quartz, and common mafic phases; mafic phenocryst

PAINTBRUSH TUFF--Continued

TIVA CANYON MEMBER--Continued

content decreases downward (common biotite, and rare clinopyroxene and hornblende). Sphene is a rare but distinctive accessory mineral. All subzones contain at least two compositions of pumice; the more mafic is medium light gray (N6) (<5-cm diameter) and the more silicic is very light gray (N8) to white (N9) (<30-cm diameter). In the upper subzones (1, 2, and 3) the more mafic pumice predominates. Small (<5-cm diameter) highly oblate lithophysae form 15 percent of subzone 5. Zones 4 and 5 commonly are cliff formers

cuc Upper cliff zone. (0-11 m)--moderately to densely welded, devitrified, rhyolitic. Color is light gray (N7) to light brownish gray (5YR 6/1). Phenocryst content is 12-15 percent of the rock, and consists of abundant alkali feldspar, rare plagioclase, sparse biotite, and accessory sphene. Cognate pumice fragments range in size from 0.1 to 2 cm along foliation plane. This zone forms the base of the cliff under the caprock, contains 5 to 10 percent oblate lithophysae 10 to 50 cm in diameter, and has an exfoliated weathered surface

cul Upper lithophysal zone. (5-35 m)--moderately welded, devitrified, rhyolitic. Color is light gray (N7) to grayish pink (5R 8/2). Phenocryst content is 10-12 percent of the rock, and consists largely of abundant alkali feldspar, sparse biotite, and accessory sphene. Cognate pumice fragments range in size from 0.2 to 2.5 cm along foliation plane. Lithophysae are abundant (10-20 percent), 10 to 30 cm diameter, and are convolute and oblate with very light gray (N8) margins. Rock has an exfoliated weathered surface

cks Clinkstone zone and laterally equivalent zones. (0-55 m)--
clc the lower cliff (clc) is distinguished only
cgks by its cliff-forming character; the gray clinkstone
crks (cgks) and red clinkstone (crks) zones are distinguished
cuks only by color; the upper clinkstone (cuks) and the
cml lower clinkstone (clks) zones are distinguished by the
clks intervening middle lithophysal (cml) zone; the rounded step
crs (crs) zone is distinguished from other clinkstone zones by the presence of ledges. All these zones are moderately welded, devitrified, and rhyolitic. Color is light brownish gray (5YR 6/1) to light gray (N7) to pale red (10R 6/2). Phenocryst content, 8-12 percent of the rock, is largely abundant alkali feldspar and a trace of biotite and sphene. Cognate pumice fragments range in size from 0.2 to 2 cm along foliation planes. Conchoidal fractures, uniform textures, and sparse or no lithophysae characterize these zones

cll Lower lithophysal zone. (0-25 m)--moderately to densely welded, devitrified rhyolitic portion of the cooling unit. Color is pale red (5R 6/2) to grayish red (5R 4/2) with pinkish-gray (5YR 8/1) margins around lithophysae.

PAINTBRUSH TUFF--Continued

TIVA CANYON MEMBER--Continued

Phenocrysts form 6-8 percent of the rock and consist largely of abundant alkali feldspar and traces of biotite and sphene. Cognate pumice fragments range in size from 0.2 to 1.5 cm along foliation plane. Lithophysae are abundant (10-15 percent), small (1- to 5-cm diameter), and spherical to oblate. Weathering surface is characterized by exfoliation over most of the zone except for hackly fractures near the base

chl Lower lithophysal and hackly zones undifferentiated

ch Hackly zone. (2-26 m)--densely welded, devitrified rhyolitic. Color is grayish red (5R 4/2) to pale red (5R 6/2). Phenocrysts form 6-8 percent of the rock and consist largely of abundant alkali feldspar with a trace of biotite and accessory sphene. Cognate pumice fragments range in size from 0.2 to 2 cm along foliation plane. The rocks weather by breaking along irregular hackly fractures into pieces from 1 to 5 cm in diameter

cc Columnar zone. (11-31 m)--nonwelded to densely welded, rhyolitic, basal, partially glassy part of the cooling unit. Zone is generally characterized by columnar joints. Three subzones are present from top to bottom: A locally developed densely welded vitrophyre subzone, a moderately to densely welded subzone with prominent flattened pumice fragments, and a nonwelded to partially welded basal subzone. Color of the vitrophyre is dark gray (N3) to grayish black (N2); the flattened pumice subzone grades downward from blackish red (5R 2/2) to pale red (5R 6/2) to pale red (10R 6/2); the basal subzone grades from pale red (10R 6/2) to grayish orange (10YR 7/4). Phenocrysts form 5-8 percent of the rock and consist of abundant alkali feldspar with rare accessory minerals. Cognate pumice fragments range in size from 0.2 to 1.5 cm along foliation plane. The welded part of the zone is characterized by thin, shingle-like partings parallel to the foliation plane

bt **BEDDED TUFF:**

Pyroclastic rocks. (3 to 30 m)--vitric ash-fall tuffs, reworked tuffs, and thin nonwelded ash-flow tuffs. Colors vary widely, but are mostly white (N9) to pale yellowish orange (10YR 8/6) to light brown (5YR 6/4). Ash-fall tuffs are moderately to poorly bedded; reworked tuffs are well bedded and commonly crossbedded. Pumice content varies from 0 to 60 percent and phenocrysts are less than 5 percent of the rock. These units are interbedded with the ash-flow tuffs of the Yucca Mountain and Pah Canyon Members near their distal ends in southern Yucca Mountain

PAINTBRUSH TUFF--Continued

YUCCA MOUNTAIN MEMBER:

ym Ash-flow tuff. (0-60 m)--simple cooling unit, sparse
ymu phenocrysts of alkali feldspar and plagioclase;
ymn undifferentiated (ym); upper (ymu) zone, medium-light-gray
ym1 (N6), nonwelded to partially welded, glassy with some

PAINTBRUSH TUFF--Continued

YUCCA MOUNTAIN MEMBER--Continued

vapor-phase crystals; middle (ymm) zone, pinkish-gray (5YR 8/1), light-brownish-gray (5YR 6/1), and medium-light-gray (N6), densely welded, devitrified, sparse lithophysae (3-5 percent); lower (ym1) zone, light-gray (N7), partially welded to nonwelded, glassy

rz RHYOLITE FLOWS

bt BEDDED TUFF:

Lava flows. (0-25 m)--dark-gray (N3), vitrophyre
Pyroclastic rock. (0-40 m)--very light gray (N8),
pumiceous pyroclastic-fall tuff

PAINTBRUSH TUFF--Continued

pc PAH CANYON MEMBER:

pcu Ash-flow tuff. (0-90 m)--simple cooling unit;
pcm moderately abundant small pumice and lithic inclusions,
pcl phenocrysts of biotite, alkali feldspar, plagioclase, and
sparse quartz and clinopyroxene; undifferentiated upper
(pcu) zone, moderate-pink (5R 7/4), nonwelded, glassy;
middle (pcm) zone, grayish-orange-pink (5YR 7/2) to
moderate-orange-pink (5YR 8/4), moderately welded,
devitrified; lower (pcl) zone, very pale orange (10YR 8/2)
to pale-yellowish-brown (10YR 6/2), partially welded to
nonwelded, glassy or zeolitized

bt BEDDED TUFF:

Pyroclastic rocks. (0-25 m)--grayish-orange-pink (5YR 7/2)
to grayish-pink (5R 8/2) to pale-yellowish-brown (10YR
6/2), nonwelded, reworked tuff and ash-fall tuff

PAINTBRUSH TUFF--Continued

TOPOPAH SPRING MEMBER:

tu Undifferentiated. (45-130 m)--multiple-flow compound
cooling unit of a compositionally zoned rhyolitic to quartz
latitic ash-flow tuff. See description of zones below
tc Caprock zone. (4-8 m)--quartz-latitic upper part. Caprock
consists of three subzones, in downward order: A nonwelded
to partly welded, light-brown (5YR 6/4) to brownish-gray
(5YR 4/1) pumiceous tuff; a densely welded, black (N1) with
lenses of moderate-red (5YR 4/2) vitrophyre; and a pale-red
(5R 6/2) devitrified densely welded tuff. Phenocrysts form
about 15 percent of the vitrophyre and devitrified
subzones; alkali feldspar phenocrysts are common and some
plagioclase and biotite are present. This zone forms
cliffs
tr Rounded zone. (20± m)--rhyolitic, devitrified,
ttl moderately to densely welded. Color is light gray (N7) to
light brownish gray (5YR 6/1). Very light gray (N8), well-
flattened cognate pumice fragments are common. Phenocrysts
form 10 percent of the rock and consist primarily of alkali
feldspar, plagioclase, and rare biotite. The zone forms
rounded exfoliated slopes. Thin lithophysal (ttl) zone is
locally present as a lateral equivalent of the uppermost
rounded zone and is distinguished by 10-20 percent lobate
lithophysal cavities 1-3 cm in long dimension

PAINTBRUSH TUFF--Continued

TOPOPAH SPRING MEMBER--Continued

tr1	<u>Red lithophysal zone.</u> (10-45 m)--rhyolitic,
tu1	devitrified, moderately to densely welded,
t11	with laterally equivalent zones same as rounded zone
t1	above, except for pale-red (5R 6/2) color and for 5-15 percent convolute and oblate lithophysae 5 to 20 cm in diameter with pinkish-gray (5YR 8/1) margins; <u>upper lithophysal</u> (tu1) and <u>lower lithophysal</u> (t11) zones are distinguished by a light-gray (N7) color in both and by smaller diameter (<10 cm) and more spherical lithophysae in the lower zone; the <u>lithophysal</u> (t1) zone is distinguished by the absence of the rounded exfoliation slopes characteristic elsewhere
tn1	<u>Nonlithophysal zone</u> and laterally equivalent zones. (10-
tgn1	25 m)--rhyolitic, devitrified, moderately to densely
to	welded; distinguished by absence of lithophysal cavities
tb	and conchoidal-fractured weathered surfaces; phenocrysts
tob	of plagioclase, alkali feldspar, and biotite form less than
tobl	5 percent of the rock; the <u>gray nonlithophysal</u> (tgn1) zone
tob	is distinguished by a light-gray (N7) color; the <u>orange</u>
tbob	(to) zone is distinguished by a grayish-orange (10YR 7/4) color; the <u>brick</u> (tb) and <u>orange brick</u> (tob) zones are distinguished from one another by a pale-red (5R 6/2) color and a grayish-orange (10YR 7/4) color; the <u>orange brick lithophysal</u> (tobl) zone is distinguished from the orange brick zone by the presence of 2 percent lithophysal cavities; the <u>brownish-orange brick</u> (tbob) zone is distinguished by a grayish-orange-pink (5YR 7/2) color
tgr1	<u>Grayish-red lithophysal zone</u> and laterally equivalent
tor1	zones. (8-30 m)--rhyolitic, devitrified, moderately
tml	to densely welded. Color is pale red (10R 6/2);
tpbl	lithophysae have grayish-orange-pink (10R 8/2) margins. Phenocrysts form about 2 percent of the rock and consist largely of alkali feldspar and plagioclase. Lithophysae form 10-15 percent of the rock, are 5-15 cm in diameter and have oblate spheroidal shapes. Exfoliated weathered surfaces are common; the <u>orangish-red lithophysal</u> (tor1) zone is distinguished by a moderate-orange-pink (10R 7/4) to moderate-reddish-orange (10R 6/6) color; the <u>mottled lithophysal</u> (tml) zone is distinguished by mottling of pale-red (10R 6/2) and moderate-orange-pink (10R 7/4) colors; the <u>purplish-brown lithophysal</u> (tpbl), <u>reddish-brown brick</u> (trbb), and <u>brownish-orange lithophysal</u> (tbol) zones are distinguished by a grayish-red-purple (5RP 4/2) to light-brownish-gray (5YR 6/1) color, less than 2 percent lithophysal cavities, and a grayish-orange (10YR 7/4) to pale-brown (5YR 5/2) color, respectively
trbb	
tbol	
tm	<u>Mottled zone.</u> (9-20 m)--rhyolitic, devitrified, moderately to densely welded, 0 to less than 2 percent lithophysal cavities, mottled pale-red (10R 6/2) and moderate-orange-pink (10R 7/4); phenocrysts of plagioclase and alkali feldspar form less than 2 percent of the rock

PAINTBRUSH TUFF--Continued

TOPOPAH SPRING MEMBER--Continued

tv Vitrophyre zone. (0-15 m)--rhyolitic, glassy, moderately to densely welded, dark-gray (N3) to brownish-black (5YR 2/1); phenocrysts of plagioclase and alkali feldspar form less than 2 percent of the rock; locally vitrophyre is poorly developed

tpw Partially welded zone. (<4 m)--rhyolitic, glassy, nonwelded to partially welded, moderate-orange-pink (5YR 8/4) with black (N1) to brownish-gray (5YR 4/1) shards; phenocrysts of plagioclase and alkali feldspar form less than 2 percent of the rock, locally too thin to map

TUFFACEOUS BEDS OF CALICO HILLS:

Tht Pyroclastic rocks. (10-100 m)--rhyolitic, zeolitized, nonwelded ash-flow tuffs with minor reworked and ash-fall bedded tuffs, very pale orange (10YR 8/2) to grayish-yellow (5Y 8/4) to pale-greenish-yellow (10Y 8/2), less than 3 percent phenocrysts of alkali feldspar, plagioclase, quartz, and biotite

Thf Lava flows. (0-100 m)--rhyolitic, light-gray (N7), pale-purple (5P 6/2), and pale-pink (5 RP 8/2), devitrified, commonly brecciated and silicified, also light-gray (N7) to dark-gray (N3) to greenish-gray (5G 6/1) vitrophyre; phenocrysts of quartz, alkali feldspar, plagioclase, and sparse magnetite and biotite

Tha Autobrecciated lavas. (0-10 m)--rhyolitic, includes tuff breccias; rocks have colors and phenocryst mineralogies similar to ash-flow tuffs and lava flows

CRATER FLAT TUFF:

PROW PASS MEMBER:

Tcpp Ash-flow tuff. (15-200 m)--simple cooling unit;
Tcpm partially welded (Tcpp) zone of vapor-phase
Tcpu crystallization, medium-light-gray (N6); phenocrysts of plagioclase, alkali feldspar, quartz, orthopyroxene, biotite, and magnetite form about 8 percent of the rock; moderately welded (Tcpm) to nonwelded lower zone, devitrified, medium-light-gray (N6) to brownish-gray (5YR 4/1), same phenocrysts except about 12 percent of the rock; undifferentiated (Tcpu)

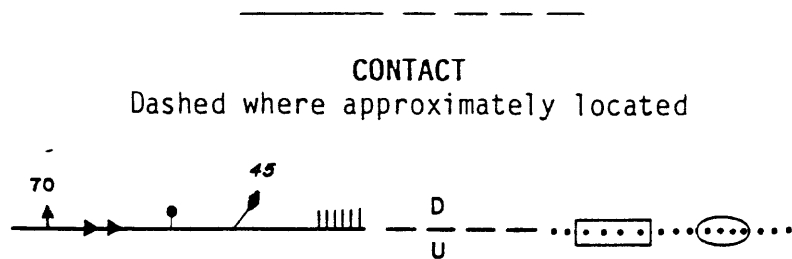
bt **BEDDED TUFF:**

Pyroclastic rock. (0-7 m)--ash-fall and reworked tuff

CRATER FLAT TUFF--Continued

BULLFROG MEMBER:

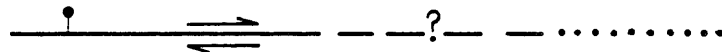
Tcb Ash-flow tuff. (30 to 150 m)--simple cooling unit; moderately to densely welded, devitrified, medium-light-gray (N6) to light-brownish-gray (5YR 6/1), phenocrysts of quartz, plagioclase, alkali feldspar, biotite, hornblende, and magnetite. Base of member unexposed in map area



CONTACT

Dashed where approximately located

Dashed where approximately located; queried where location uncertain, dotted where concealed; bar and ball on downthrown side, diamond shape showing trend and plunge of striations on slickensides, triangles showing tectonic breccia along fault; hachures indicate faults that cut alluvium, absence of hachures on fault traces separating bedrock and alluvium indicate alluvium deposited against fault scarps. D, downthrown side; U, upthrown side; rectangle over dots, location indicated by aeromagnetic anomalies; ellipses over dots or dashes, location indicated by electromagnetic surveys



FAULT, ARROW SHOWING DIRECTION AND DIP

Arrows showing direction of relative displacement dashed where approximately located; queried where doubtful, dotted where concealed; where ball and bar and strike-slip displacement arrows are both indicated, both types of movement are possible



TECTONIC BRECCIA

Not associated with planar discontinuities



FRACTURES

Trend observed on aerial photographs



FRACTURE SET

Strike of dominant near vertical fracture sets observed in the field




DIKE INTRUDED ALONG FAULT





Strike and Dip
of beds or
foliation in
welded tuffs




Horizontal Beds
or foliation


Strike and Dip
of vertical beds
or foliation


Strike and Dip
of flow banded foliation
in lava flows


Strike and Dip
of overturned beds
or foliation

USW G-1

Drill Hole

REFERENCES

- Christiansen, R. L., and Lipman, P. W., 1965, Geologic map of the Topopah Spring NW quadrangle, Nye County, Nevada: U.S. Geological Survey Geologic Quadrangle Map GQ-444, scale 1:24,000.
- Lipman, P. W., and McKay, E. J., 1965, Geologic map of the Topopah Spring SW quadrangle, Nye County, Nevada: U.S. Geological Survey Geologic Quadrangle Map GQ-439, scale 1:24,000.