

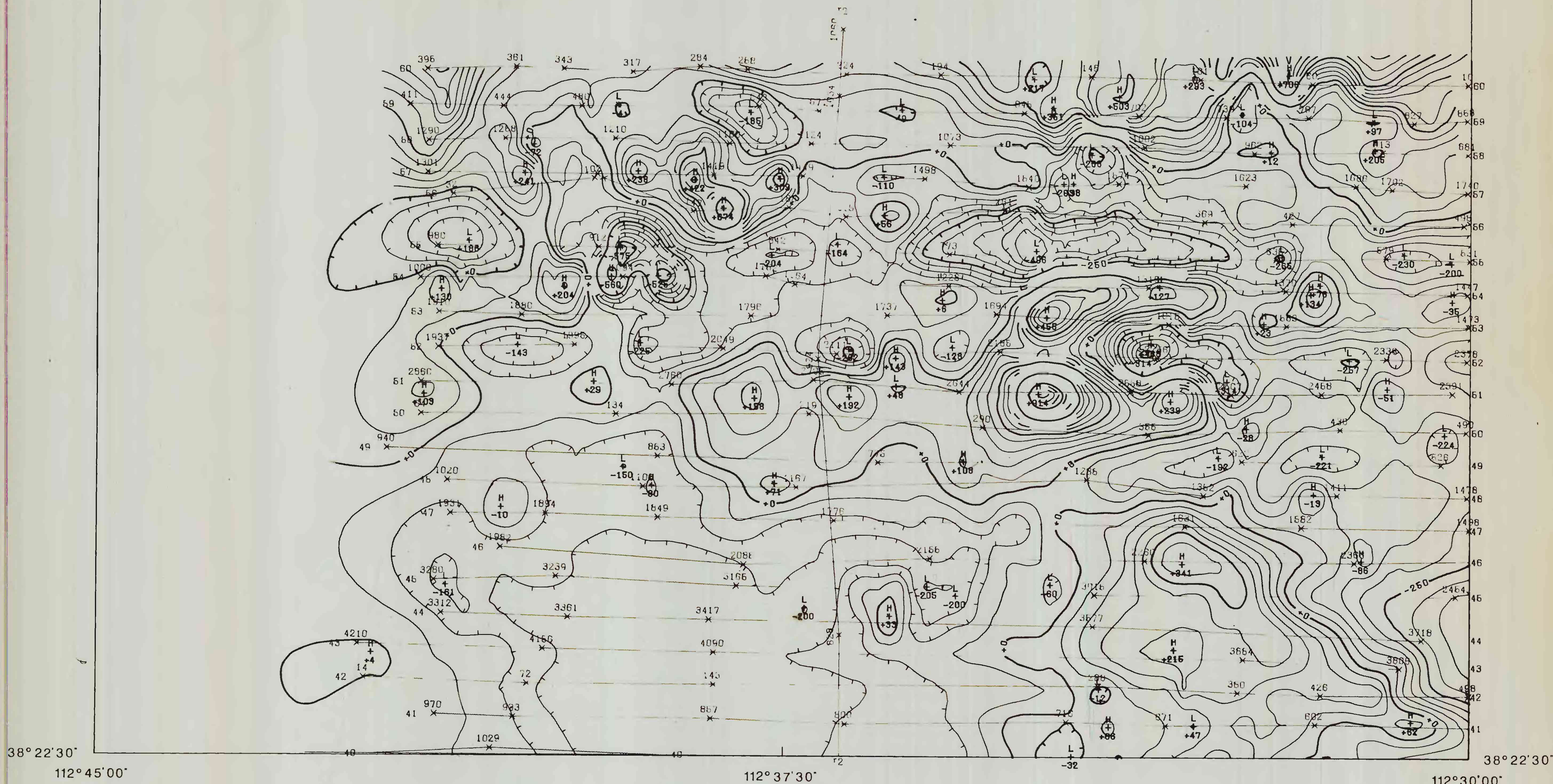
112°45'00"

112°37'30"

112°30'00"

38°30'00"

38°30'00"



EXPLANATION

Contour interval.....50 nt
Regional field removed...IGRF 1975 updated
Flight line spacing.....0.33 mile
Flight line direction.....E-W
Flight altitude.....400 feet above ground
Survey flown.....December 1980

Flown and compiled by:

High Life Helicopters and QEB, Inc.

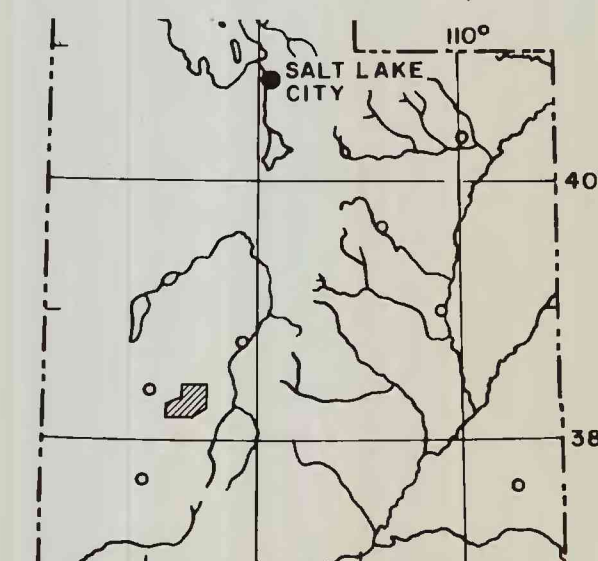
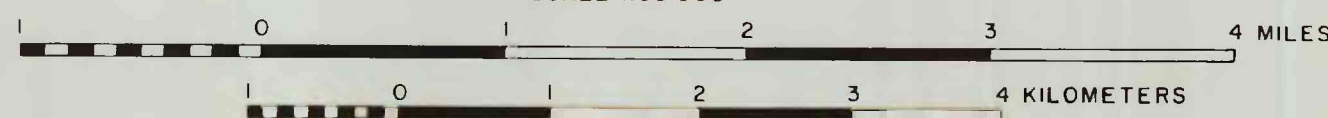
AEROMAGNETIC MAP OF THE BEAVER VALLEY AREA, UTAH

BY

U.S. GEOLOGICAL SURVEY

1985

SCALE 1:50 000



Index map of part of Utah
showing location of this study area

This map was prepared under contract
to the U.S. Geological Survey and has
not been reviewed for conformity with
USGS editorial standards. Opinions
and conclusions expressed herein do
not necessarily represent those of
the USGS.