

Department of the Interior
U.S. Geological Survey

Exploration drill cores in the Wisconsin magmatic terrane

by

Gene L. LaBerge

Geology Department, University of Wisconsin, Oshkosh
and U.S. Geological Survey, Reston, Virginia

Open-File Report 88-536

This report (map) is preliminary and has not been reviewed for conformity with U.S. Geological Survey editorial standards (and stratigraphic nomenclature).

1988

CONTENTS

Introduction.	1
Chippewa County Index Map	2
Chippewa County Core Descriptions	3
Clark County Index Map.	8
Clark County Core Descriptions.	9
Dunn County Core Descriptions	11
Florence County Index Map	12
Florence County Core Descriptions	13
Forest County Index Map	14
Forest County Core Descriptions	15
Jackson County Index Map.	20
Jackson County Core Descriptions.	21
Langlade County Index Map	30
Langlade County Core Descriptions	31
Lincoln County Index Map	33
Lincoln County Core Descriptions.	34
Marathon County Index Map	36
Marathon County Core Descriptions	37
Oconto County Index Map	39
Oconto County Core Descriptions	40
Oneida County Index Map	41
Oneida County Core Descriptions	42
Portage County Index Map.	44
Portage County Core Descriptions.	45
Price County Index Map	48
Price County Core Descriptions.	49
Rusk County Index Map	54
Rusk County Core Descriptions	55
Sawyer County Index Map	61
Sawyer County Core Descriptions	62
Taylor County Index Map	63
Taylor County Core Descriptions	64
Wood County Index Map	68
Wood County Core Descriptions	69

EXPLORATION DRILL CORES IN THE WISCONSIN MAGMATIC TERRANE

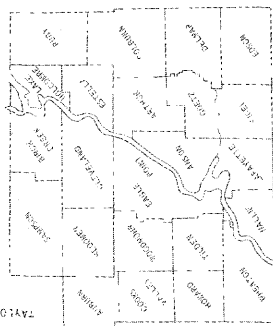
Gene L. LaBerge, Geology Department
University of Wisconsin-Oshkosh, Oshkosh
WI 54901, and U.S. Geological Survey

Hundreds of exploration holes have been drilled in northern Wisconsin by various companies in the search for mineral deposits in the Wisconsin magmatic terrane. Because the area is covered by thick glacial deposits, outcrops are extremely scarce over most of the magmatic terrane. Therefore, the drill cores provide almost the only information on the bedrock in large parts of northern Wisconsin. This information is helpful in interpreting aeromagnetic and gravity maps of the area and the tectonic environment of magmatic terrane of the Penokean fold belt in the southern Lake Superior region. However, because a majority of the cores are from exploration targets and presumably were drilled on magnetic and/or electromagnetic anomalies, the extent to which they are representative of the major rock types in the magmatic terrane is unknown.

Most of the drill cores have been donated to the State of Wisconsin, and have been catalogued and assigned a reference number by the Wisconsin Geological and Natural History Survey. The donated cores are presently housed at the State Core facility in Milwaukee, Wisconsin, where they are available for inspection and further study. Cores without systematic county numbers are still the property of the mining companies.

The following report is organized by county, with a county map showing the location of the cores. The logs as presented, are a very brief summary of the lithologies encountered. A complete list of catalogued drill cores that have been donated to the State is available from the Wisconsin Geological Survey.

MAY 27 1952
 15 JUN 1 1952



CHIPPewa CO.
DEPARTMENT OF TRANSPORTATION

SAVANNAH, GA. POLSALID

Figure 2

2324

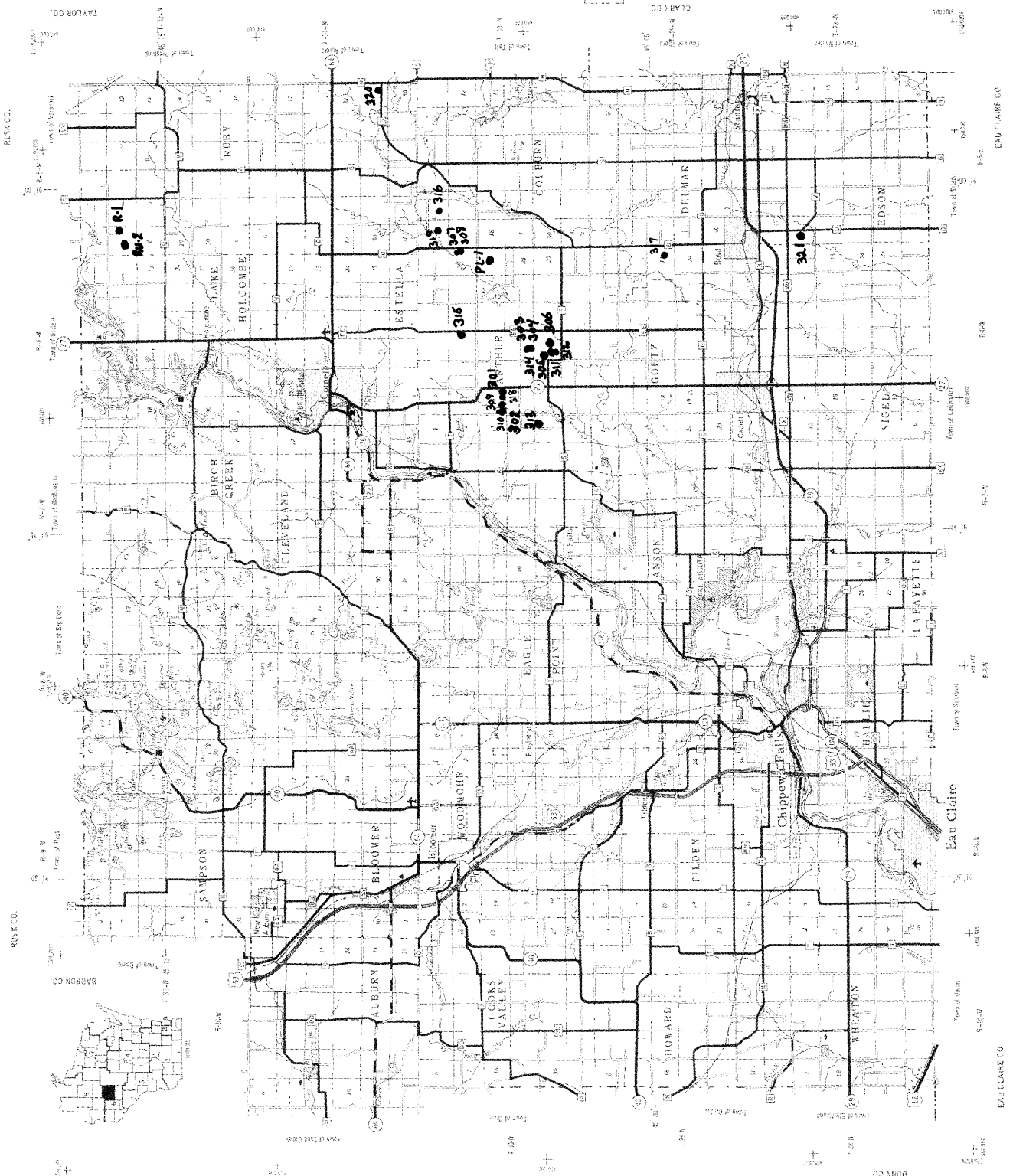
1074 1075

010000

Received on April 26, 1999

© 2000 Blackwell Science Ltd, *Journal of Internal Medicine* 247: 395–402

Abstract



CHIPPEWA COUNTY

<u>Core</u>	<u>Location</u>	<u>Location</u>
Ch-301	SE4SE4, Sec. 18, T. 30N., R6W.	111'-118' Coarse grained, irregularly layered amphibolite. Below 118' the rock is mainly a biotitic gneiss, with biotite and quartz-feldspar clots suggesting derivation from a felsic tuff. Graphitic, pyrrhotitic zones with volcanic fragments are present, some associated with quartz-oligoclase-biotite pegmatites.
Ch-302	SW4SW4, Sec. 18, T. 30N., R6W.	Vaguely banded granodiorite gneiss with zones of amphibolite. Banding and mottling suggests a volcanic protolith. Pyrrhotitic zones contain volcanic clasts. Garnets to 2 cm present locally. Granitic veins and dikes of red K-feldspar, albite-quartz are mainly undeformed. Brecciated, altered zones 450'-525' overlies a 20' red pegmatite. Below the pegmatite the core is sheared, altered, and locally well foliated.
Ch-303	SE4SW4, Sec. 21, T. 30N., R6W.	104'-290' Mainly a banded amphibolite with isocline hinges. Lighter color lensoidal patches to 2" may be flattened volcanic clasts. 290'-412' Pyrrhotitic zone (layering nearly parallel to core). 412'-490', Complexly folded amphibolite. 490'-615' Core is more felsic with mottling, banding, foliation, and local isoclinal.
Ch-304	SE4SE4, Sec. 21, T. 30N., R6W.	119'-325' Banded, mottled, complexly-folded amphibolite, with some felsic layers. 325'-550' Massive biotite schist with deformed garnets and two distinct foliations. 550'-654'

- Mottled, vaguely layered amphibolite containing garnetiferous, biotitic layers.
- Ch-305 SW4NW4, Sec.28, T.30N., R6W. 68'-358' Coarsely-recrystallized metabasalt w/weak foliation and random actinolitic amphiboles. Carbonate-rich seams may be pillow rinds; some zones appear amygdaloidal. Most of the core is layered,, 358'-380', Banded, mottled quartzofeldspathic gneiss (felsic tuff?) 380'-600', Layered, blotchy amphibolite with zones of quartzofeldspathic gneiss.
- Ch-306 NW4SE4, Sec.28, T.30N., R6W. 91'-250' Coarsely-recrystallized layered biotite schist (metagraywacke) w/granodiorite dikes. 250'-500' Mottled texture and actinolite-chlorite-biotite suggests intermediate mafic tuff. 500'-904'. Biotite schist w/quartz-feldspar dikes. Some zones are mostly chlorite with white lensoidal clots.
- Ch-307 SE4NE4, Sec.12, T.30N., R6W. 106'-600' Biotite schist w/prominent foliation and broad layering parallel to foliation. Several foliated quartz-feldspar-muscovite-garnet dikes cut the layering in the biotite schist. Garnets seem to be restricted to the dikes.
- Ch-308 SE4NE4, Sec.12, T.30N., R6W. 110'-140' Layered biotite schist w/foliated granitic dikes. 148'-170' Unmetamorphosed diabase dike. 170'-461' Layered biotite schist and gneiss numerous foliated granitic zones. Occassional isocline hinges. 461'-502' Mostly foliated quartz-K-feldspar-muscovite granite w/scattered xenoliths of mafic schist.
- Ch-309 SE4SW4, Sec.18, T.30N., R6W. 88'-704' Coarse-grained, banded mafic and felsic gneiss. Felsic zones are very lenticular,

contain "eyes" of qtz-feldspar, and are biotitic. Zones w/ 50-60% pyrrhotite and felsic "clots" are present at several horizons.

Ch-310 SW4SW4, Sec. 18, T. 30N., R6W.

113'-225' Interbedded amphibolite and quartzofeldspathic gneiss, w/granodiorite dikes cutting layering. 215'-226' Pyrrhotitic zone. '226-'614 Qtzofeldspathic gneiss w/quartz feldspar clasts in biotitic matrix (Probably a felsic tuff protolith).

Ch-311 NE4SW4, Sec. 28, T. 30N., R6W.

58'-223' Greenschist facies metagraywacke w/well-preserved primary features and weak foliation. Random actinolite and chlorite. 223'-500'. Abrupt break into more massive, mottled felsic/intermediate volcanic w/some garnetiferous, biotitic layers. 500'-694' more layered meta sediments w/quartz-feldspar dikes 4'-6' wide and pea-sized cordierite (?) porphyroblasts.

Ch-312 NE4SW4, Sec. 28, T. 30N., R6W.

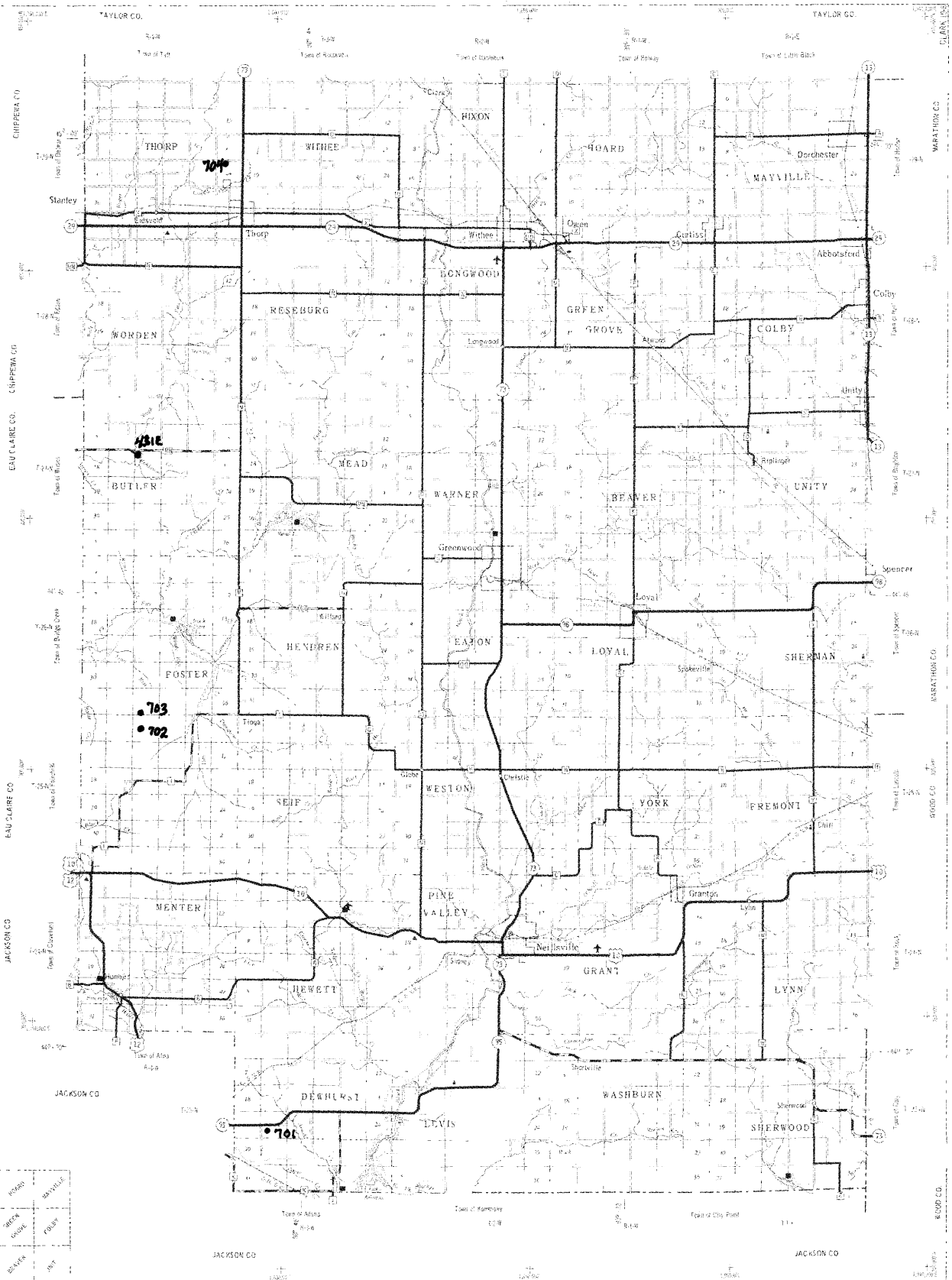
59'-418'. Banded amphibolite with numerous 1-5 cm epidote layers at various angles to core. Below 225' the core is more layered and more felsic with isoclinal hinges. Pyrrhotitic zone 340'-365'. 418'-654' Quartzofeldspathic gneiss w/little mica, but interbedded w/biotite schist w/garnets and possible staurolite.

Ch-313 NW4NE4, Sec. 25, T. 30N., R7W.

81'-180' Massive, coarse-grained mottled granodiorite w/vague layering and weak foliation. 180'-220' Pyrrhotitic amphibolite. 220'-524' Interbedded banded amphibolite and mottled, gneissic granodiorite. (Probably volcanic protoliths)

- Ch-314 SE4SW4, Sec. 21, T. 30N., R6W. 108'774' Mottled amphibole schist w/zones of mottled felsic rock and interbedded garnetiferous biotite schist. Foliated granitic dikes cut the layering. Appears to be upper greenschist grade.
- Ch-315 SE4NE4, Sec. 9, T. 30N., R6W. 138'-684' Amphibolite w/small and large scale compositional layering. Some layers are well-bedded, others have vague layering with mafic "clasts" to 5 cm. (Looks like a bedded mafic tuff).
- Ch-316 NE4SW4, Sec. 5, T. 30N., R5W. 108'407' Interbedded amphibolite and biotite schist w/prominent compositional layering. Some zones are mottled, suggesting derivation from a bedded tuff.
- Ch-317 NW4SE4, Sec. 13, T. 29N., R6W. 91'-165' Cambrian sandstone. 165'-260' Weathered interlayered mafic and felsic schists. 260'-265' Massive medium-grained pink granite. 265'-951' Interlayered amphibolite and mottled felsic gneiss with local complex folding cut by non-foliated pink granite dikes.
- Ch-318 SW4SE4, Sec. 18, T. 30N., R6W. 90'-694' Thickly-layered, medium- to coarse-grained amphibolite interlayered with vaguely foliated granodiorite gneiss. Quartz-albite-biotite pegmatite veins are common.
- Ch-319 NW4SE4, Sec. 6, T. 30N., R5W. 103'-500' Coarse-grained, banded amphibolite with isoclinal hinges. Some zones are breccias. Pyrrhotitic zones are common. 500'-516' Unmetamorphosed diabase dike.
- CH-320 NW4NE4SE4, Sec. 25, T. 31N., R5W. 59'-190' Serpentinite, talcose and foliated to 130'. Much carbonate veining cuts foliation to 180'. 180'-487' Interbedded greenschist facies

	intermediate/mafic tuff and graywacke. Some black, pyritic argillite zones.
Ch-321 SW4NE4, Sec. 7, T. 28N., R5W.	50'-510' Banded amphibolite and felsic gneiss w/highly contorted layering several pyrrhotitic layers. 510'-544' Metagabbro with pyroxene altered to hornblende.
PL-1 Center Sec. 13, T. 30N R6W	173'-423' Coarse-grained, foliated metagraywacke, w/biotite-quartz-feldspar and no index minerals. Several pyrrhotitic zones.
R-1 NE4SE4 Sec. 7, T32N R5W	123'-224' Fine-grained chlorite-actinolite-epidote. meta basalt w/some biotitic meta-chert. 224'-325' Fine grained felsic crystal-lithic tuff, 329'-405' Biotite-quartz-garnet-feldspar metagraywacke. Graphitic pyrrhotitic zone at 329'.
RU-2 NE4SW4 Sec. 7, T32N R5W	72'-252' Fine-grained, poorly-foliated chlorite-actinolite-epidote metabasalt. 252'-270' Pyrite-pyrrhotite-graphitic tuff. 270'-292' Basaltic tuff. 292'-427' Fine-grained felsic tuff w/scattered pyrrhotitic layers.



CIVIL TOWNS

THORP	KLICK	WILSON	HOARD	MAYVILLE
WHEEL	RESEBURG	LONGWOOD	GREEN GROVE	COLBY
WORDEN	MEAD	WARNER	BEAVER	UNITY
FOSTER	HENDREN	EASON	LOYAL	SHERMAN
SEIF	WESTON	YORK	FREMONT	
MENTER	PINE VALLEY	GRANT	LYNN	
JEWETT	WASHBURN	LEWIS	SHERWOOD	



TOWNSHIP NUMBERS

1	2	3	4	5	6	7	8	9	10	11	12	13	14	15	16	17	18	19	20	21	22	23	24	25	26	27	28	29	30	31	32	33	34	35	36	37	38	39	40	41	42	43	44	45	46	47	48	49	50	51	52	53	54	55	56	57	58	59	60	61	62	63	64	65	66	67	68	69	70	71	72	73	74	75	76	77	78	79	80	81	82	83	84	85	86	87	88	89	90	91	92	93	94	95	96	97	98	99	100
---	---	---	---	---	---	---	---	---	----	----	----	----	----	----	----	----	----	----	----	----	----	----	----	----	----	----	----	----	----	----	----	----	----	----	----	----	----	----	----	----	----	----	----	----	----	----	----	----	----	----	----	----	----	----	----	----	----	----	----	----	----	----	----	----	----	----	----	----	----	----	----	----	----	----	----	----	----	----	----	----	----	----	----	----	----	----	----	----	----	----	----	----	----	----	----	----	----	----	-----

STATES OF MISSOURI
COUNTY OF CLARK
TOWNSHIP OF CLARK
TOTAL POPULATION 714

CLARK CO.
DEPARTMENT OF TRANSPORTATION
DIVISION OF HIGHWAYS
STATE OFFICE BUREAU
JAN. 1975
SCALE 1" = 10 MILES
DATE OF MAP
JAN. 1975
BY: [Signature]
CHECKED BY: [Signature]

CLARK COUNTY

<u>Core</u>	<u>Location</u>	<u>Lithology</u>
Ck-431E	NW4NW4NW4, Sec.16, T.27N., R4W.	25'-29' Non-foliated coarse-grained hornblende/biotite quartz monzonite similar to Wolf River granite.
Ck-701	Center SW4, Sec.20, T.23N., R3W.	74'-504' Medium- to coarse-grained biotite-chlorite-quartz schist (with meta-graywacke) with good layering. Kink bands and tight folds are common in the meta-graywacke.
Ck-702	SE4SW4NW4, Sec.4, T.25N., R4W.	130'-850' Greenschist facies metagraywacke with interbedded graphitic/pyrite zones. Garnets at 524'. 850'-1000' Highly folded, contorted zone (large slump or <u>tectonic</u>). 1000'-1022' fault breccia zone with cavities lined by quartz crystals and pyrite. 1022'-1074' metagraywacke with much less graphite than above the breccia zone.
Ck-703	NE4SE4SW4, Sec.33, T.26N., R4W.	80'-180' Cambrian sandstone. 180'-415' Highly weathered low-grade metagraywacke. Weathering gradually decreases to 415'. 415'-800' Garnet-bearing metagraywacke w/little graphite. Scattered complexly deformed zones that may be slumps. Many garnets appear to be deformed. 800'-1080' many small-scale folds, some isoclinal, abundant garnets.
Ck-704	NE4NW4, Sec.24, T.29N., R4W.	0'-116' Cambrian sandstone. 116'-320' Coarse-grained,

well-foliated granodiorite
gneiss. 320-'522'
Granodiorite gneiss becomes
more layered and grades
into actinolitic (?)
amphibolite interbedded
w/felsic gneiss.
Fragmental texture is
prominent, Pyrrhotite-
bearing zones contain mafic
clasts. Looks like
interbedded intermediate
and mafic tuff.

DUNN COUNTY

<u>Core</u>	<u>Location</u>	<u>Lithology</u>
D-1	NW4NE4,Sec.21,T.26N.,R12W.	Metagabbro (amphibolite gneiss)

FLORENCE CO.

DEPARTMENT OF TRANSPORTATION

DIVISION OF HIGHWAYS
STATE OFFICE BUILDING
MARQUETTE, MICHIGAN

Corrected by
JAN. 1976

Control from U.S.S. Quartermaster
Based on Aerial Photographs

SCALE
0 1 2 MILES

2,300,000 L
+
2,300,000

Legend
State
County
Other Roads
Total Pop. Count

68
50
378
99

TOWNSHIP NUMBERING									
1	2	3	4	5	6	7	8	9	10
11	12	13	14	15	16	17	18	19	20
21	22	23	24	25	26	27	28	29	30
31	32	33	34	35	36	37	38	39	40

MARINETTE CO.

F-38-N

45° 45'

70° 00'

FLORENCE 19-7

MARINETTE CO.

FLORENCE 19-7

FLORENCE 19-7

FLORENCE 19-7

FLORENCE 19-7

FLORENCE 19-7

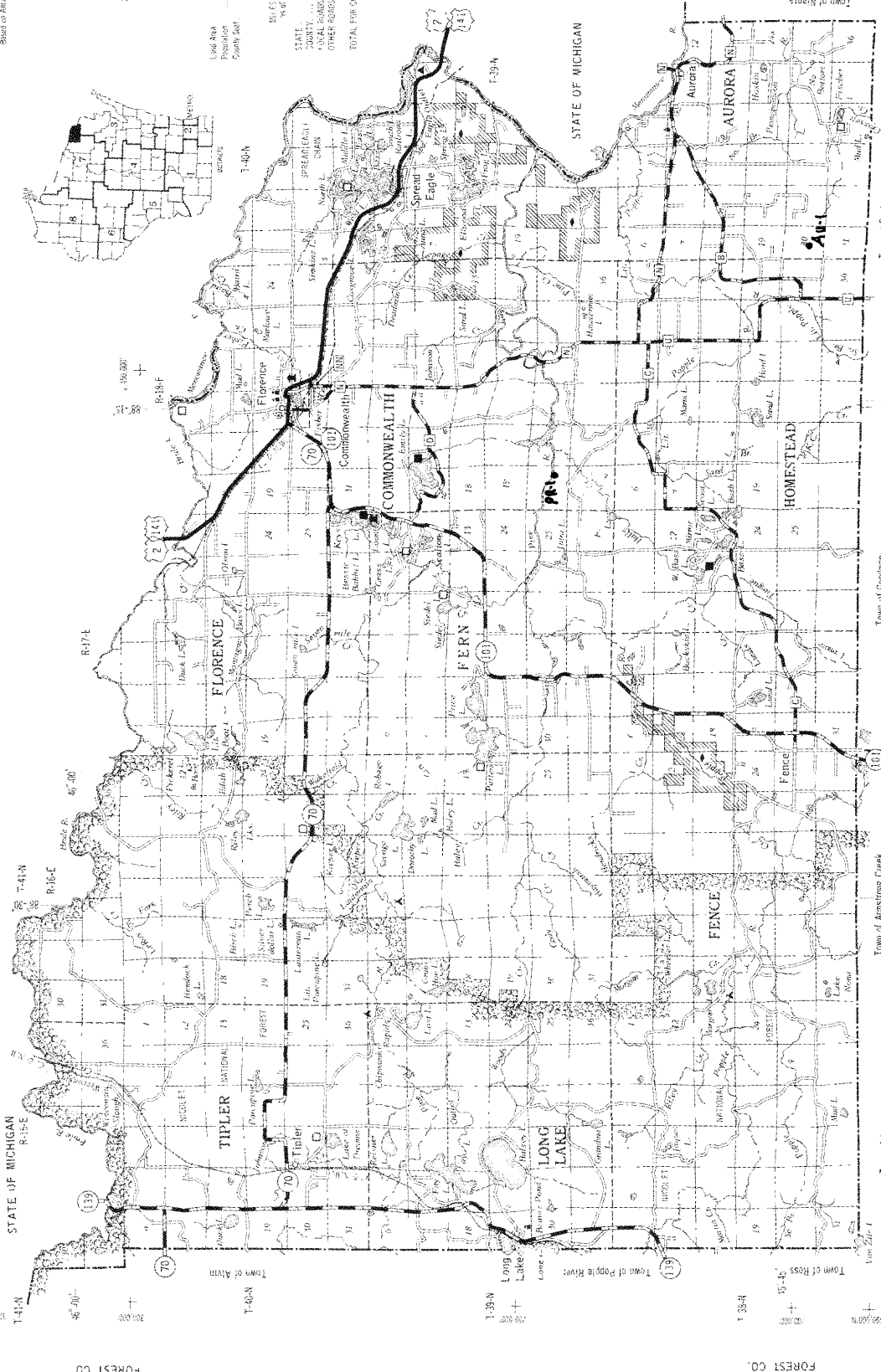
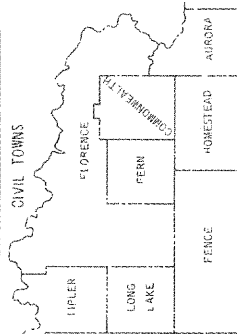
FLORENCE 19-7

FLORENCE 19-7

FLORENCE 19-7

FLORENCE 19-7

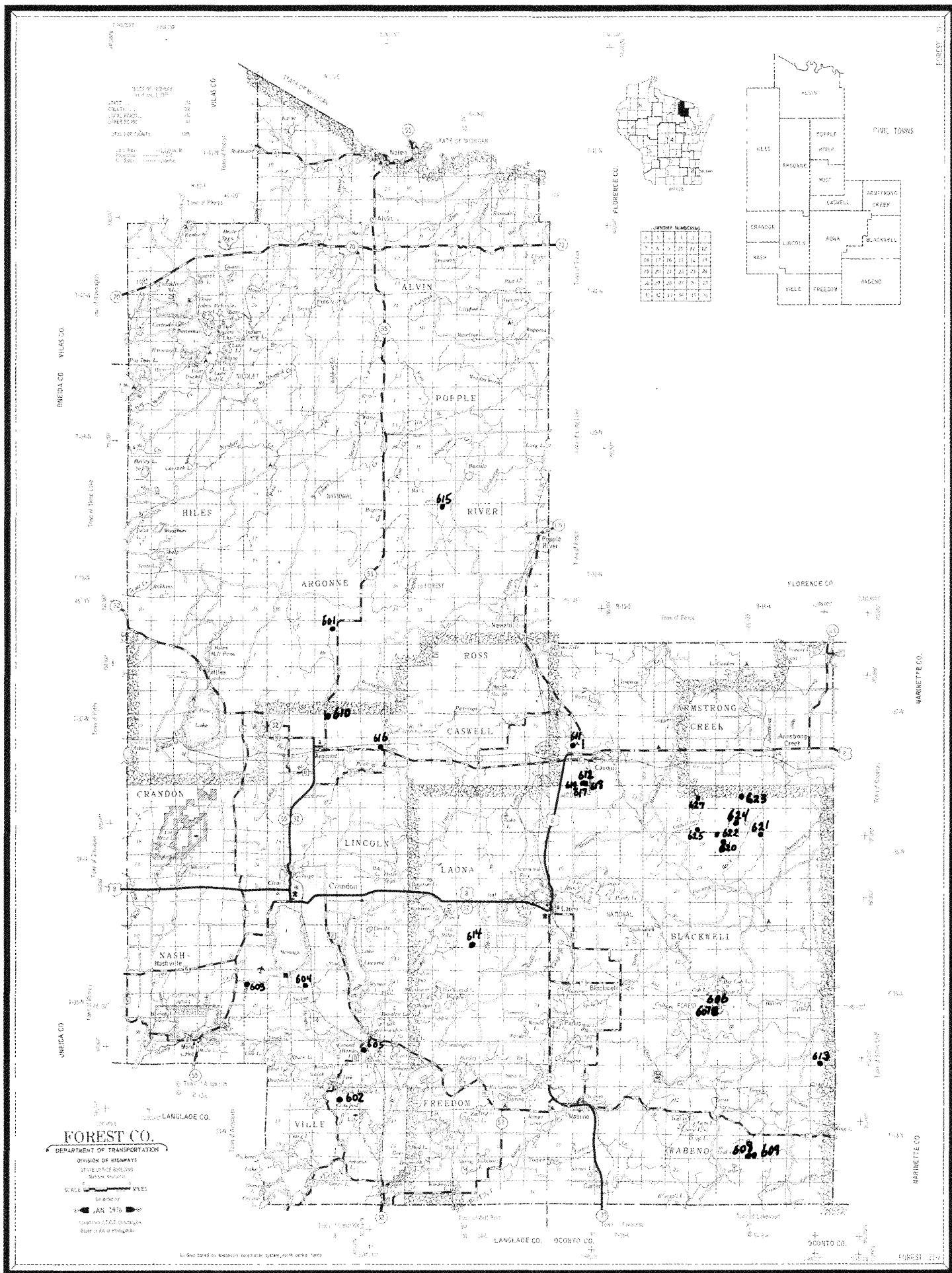
FLORENCE 19-7



FLORENCE 19-7

FLORENCE COUNTY

<u>Core</u>	<u>Location</u>	<u>Lithology</u>
PR-1	N/2SE4, Sec.30, T.39N., R18E.	16'-315' Upper greenschist (?) grade well-foliated quartz-biotite-feldspar metagraywacke w/graphitic sulfide horizons and cummingtonite quartz-graphite schist (lean Iron-Formation?). Several foliated metagabbro zones, some feldspar megacrysts.
AU-1	NE4, SW4, Sec.30, T.38N., R19E.	43'-466' Light apple green, fine grained, fractured serpentinite w/magnetite octahedra and talcose zones. Becomes darker green w/depth.



FOREST COUNTY

<u>Core</u>	<u>Location</u>	<u>Lithology</u>
Fr-601	Sec 3,T.37N.,R13E.	59'-406' Coarse metaperidotite with gabbroic zones. (Appears to be a layered mafic intrusion.) Xenoliths consist of biotite-garnet-quartz-plagioclase schist.
Fr-602	NW4SW4,Sec.10,T.34N.,R13E.	294'-694' Greenschist-facies well-bedded, intensely folded, graphitic metagraywacke. Some isoclinal hinges. Minor sulfides parallel to bedding.
Fr-603	NW4SW4,Sec.13,T.35N.,R12E.	153'-250'. Greenschist facies, massive, porphyritic andesite. Plagioclase phenocrysts 3-10 mm in aphanitic matrix. 250'-600' Interbedded fragmental andesite w/clasts to 10cm and massive porphyritic andesite flows. 600'-694' Well bedded turbidites.
Fr-604	NW4SE4,Sec.20,T.35N.,R13E.	248'-524' Alternating layers of massive porphyritic and fragmental andesite w/flattened clasts, w/some interbedded metagraywacke. Greenschist facies. Upper part of core is well foliated, lower portion has much less foliation.
Fr-605	SW4NW4,Sec.35,T.35N.,R13E.	240'-700' Mainly fragmental andesite w/flattened fragments interbedded w/massive porphyritic andesite (flows) and metagraywackes. Greenschist facies w/prominent foliation.
Fr-606	NE4SE4,Sec.19,T.35N.,R16E.	211'-400' Greenschist facies, well-foliated, black graphitic slate interbedded w/sandy or pebbly metagraywacke. Some zones have very flattened volcanic (?) clasts.
Fr-607	NE4SE4,Sec.19,T.35N.,R16E.	97'-475' Greenschist facies, fine grained actinolitic massive

- meta basalt w/amygdules and blotchy quartz-carbonate zones. 260'-375' Tuffaceous metagraywacke. 375'-475' Well-foliated intermediate to felsic tuff w/flattened clasts.
- Fr-608 SE4SW4, Sec.21, T.34N., R16E. 20'-211' Greenschist facies fine-grained, weakly-foliated, intermediate to felsic tuff. May be silicified tuff.
- Fr-609 SW4SE4, Sec.21, T.34N., R16E. 23'-285' Greenschist facies porphyritic and fragmental andesite grading downward into a felsic lapilli tuff in a gray, siliceous matrix.
- Fr-610 NW4NE4, Sec.20, T.37N., R13E. 185'-392' Very coarse-grained meta (?) peridotite w/very poikilitic pyroxene crystals to 2 cm surrounding cumulus olivine. (Harzburgite?). Zones of andesitic tuff and metagraywacke may be xenoliths. 388'-392' Massive granodiorite.
- Fr-611 SW4NW4, Sec.29, T.37N., R15E. 158'-605' Greenschist facies metagraywacke w/graphitic pyrite-pyrrhotite-chalcopyrite-sphalerite-bearing zones. The graywacke is interbedded w/weakly foliated massive porphyritic andesite.
- Fr-612 SW4SE4, Sec.32, T.37N., R15E. 110'-753'. Greenschist facies metagraywacke w/little slate. Generally quite siliceous. 600'-630' Zone of lapilli-sized chlorite-actinolite fragments. Generally weakly foliated.
- Fr-613 SE4SW4, Sec.36, T.35N., R16E. 167'-354' Greenschist facies, chlorite-actinolite andesitic tuff w/clasts to 10 cm and a crude layering. Massive porphyritic zones may be flows. 310'-354' silicified zone with stringers of sulfides.
- Fr-614 SW4SE4, Sec.4, T.35N., R14E. 20'-410' Greenschist facies thick-bedded, sandy, volcanogenic, tuffaceous

- graywacke. 340'-345' Highly deformed graphitic zone. 345'-400' Massive porphyritic amygdaloidal andesite.
- Fr-615 NE4NW4, Sec. 5, T. 38N., R14E. 110'-160' Coarse-grained marble w/interbedded actinolitic layers. 162'-168' Foliated pink granitic dike. 168'-195' Vuggy chlorite-pyrite zone. 240'-275' Massive pink foliated granite. 275'-350' Interbedded mafic and felsic gneiss. Generally an intimate mixture of granitic material, mafic gneiss, biotite schist and very epidotic zones.
- Fr-616 SE4NE4, Sec. 26, T. 37N., R13E. 39'-271' Very coarse-grained peridotite w/poikilitic pyroxenes to 3 cm enclosing \pm 5 mm olivine. Minor plagioclase in upper part of core. No apparent serpentinization.
- Fr-617 SW4SE4, Sec. 32, T. 37N., R15E. 36'-320' Very coarse-grained hornblende-rich meta(?) gabbro w/zones of hornblendite. Well-preserved igneous texture suggests that this is not deformed. 250'-320' Fine-grained amphibolite cut by scattered granitic veins. Granite veins also cut hornblendite.
- Fr-618 SW4SE4, Sec. 32, T. 37N., R15E. 39'-453' Very coarse-grained (crystals 2 cm x 6 cm) hornblende (meta?) gabbro w/veins and dikes (?) of gneissic granite. Mafic rock is locally pegmatitic. Some zones of fine-grained amphibolite w/granitic veins are present.
- Fr-619 SW4SE4, Sec. 32, T. 37N., R15E. 61'-442' Medium- to coarse-grained metagabbro with scattered granitic veins. Hornblende is main mafic mineral. Scattered sulfide-rich zones.

- Fr-620 SE4NW4,Sec.17,T.36N.,R16E. 194'-560' Upper greenschist facies fragmental intermediate volcanic rock w/interbedded garnetiferous biotite schist zones. Clasts are very flattened but foliation is weak. Siliceous-pyrrhotite-chalcopyrite zones.
- Fr-621 NE4NE4,Sec.16,T.36N.,R16E. 62'-336' Medium-grained, coarsely layered, weakly foliated garnetiferous rock. Garnets very lenticular. Some zones may contain sillimanite and staurolite. Pyrrhotitic zones at 270'-290'
- Fr-622 NW4NW4,Sec.17,T.36N.,R16E. 131'-624' Hard, medium to fine grained, siliceous intermediate (?) metavolcanic. Grades downward into massive porphyritic and fragmental andesite. Generally has little foliation. Appears to be a hornfels.
- Fr-623 SW4NW4,Sec.4,T.36N.,R16E. 113'-192 Greenschist facies, bedded andesitic crystal lithic tuff. 192'-198' metapyroxenite w/relict enstatite and olivine. 198'-662' Interbedded andesitic crystal-lithic lapilli tuff, massive porphyritic andesite and minor tuffaceous graywacke. 662'-762' Unmetamorphosed diabase dike.
- Fr-624 NE4SE4,Sec.8,T.36N.,R16E. 122'-478' Greenschist facies (actinolite-chlorite) intermediate volcanic interbedded with felsic volcanics and garnetiferous metagraywacke. Some felsic zones are very massive and featureless (flows?)
- Fr-625 SE4SW4,Sec.7,T.36N.,R16E. 132'-470' Fine-grained light gray porphyritic andesite (?) w/interbedded tuffaceous horizons. Probably greenschist facies.

Fr-626 NW4NW4, Sec. 27, T. 36N., R16E. 88'-422' Greenschist facies
weakly foliated, fine grained
felsic-intermediate tuff,
interbedded w/biotitic
metagraywacke.

JACKSON COUNTY

<u>Core</u>	<u>Location</u>	<u>Lithology</u>
Ja-101	SW4SE4, Sec. 26, T. 22N., R04W.	0'-128' Cambrian sandstone. 128'-197' Highly oxidized banded magnetite-chert iron-formation with minor chlorite schist layers (mafic tuff?). Greenschist facies.
Ja-102	NW4SE4, Sec. 18, T. 21N., R03W.	39'-105' Cambrian sandstone. 105'-194' Highly oxidized, hematitic, weathered, strongly foliated rock. Appears to be a mafic tuff with minor iron-formation. Greenschist facies with coarse chlorite
Ja-103	NE4SE4, Sec. 12, T. 21N., R03W.	104'-167' Highly oxidized and leached, strongly foliated coarse grained chlorite and muscovite schist. Minor chert-magnetite iron-formation. Much slickensides. Greenschist facies.
Ja-104	SE4SW4, Sec. 13, T. 21N., R04W.	47'-68' Cambrian sandstone 68'-105' Saprolitized granite with prominent foliation. 102'-145' Well foliated chlorite-epidote-actinolite-carbonate greenstone with interbedded magnetite-chert iron-formation.
Ja-105	NW4NE4, Sec. 24, T. 21N., R04W.	109'-167' Highly oxidized, strongly foliated chloritic schist with abundant qtz veins parallel to foliation. Greenschist facies.
Ja-106	SE4NE4, Sec. 3, T. 20N., R03W.	189'-255' Strongly foliated chlorite-quartz schist with possible flattened volcanic clasts preserved. Mineralogy is chlorite-actinolite-epidote-quartz. Minor cherty horizons. Greenschist facies.
Ja-107	SE4NE4, Sec. 5, T. 21N., R01W.	69'-133' Cambrian sandstone. 133'-180' Highly oxidized and

- weathered, coarse, well-foliated mafic (?) tuff with flattened clasts to 5 cm. 180'-240' Chloritic schist with epidotic zones. 240'-290' Metagraywacke.
- Ja-108 NE4NE4, Sec. 5, T. 21N., R01W. 156'-200' Highly weathered metagraywacke (?) with alternating sandy and finer grained layers. Chlorite-epidote is common and coarse biotite that is $\pm 30^\circ$ to bedding. 200'-210' Greenschist facies mafic tuff.
- Ja-109 NW4SW4, Sec. 13, T. 21N., R01W. 82'-165' Cambrian sandstone. 165'-225' Weathered coarse grained chlorite-biotite-schist. 225'-239' Felsic tuff with clasts to 5 cm. 239'-260' Coarse-grained actinolite (?) - bearing amphibolite with scattered felsic clots.
- Ja-110 NW4SW4, Sec. 26, T. 22N., R04W. 66'-143' Cambrian sandstone. 143'-181' Highly foliated chlorite-actinolite schist. 181'-261' Highly oxidized and weathered tuffaceous greenstone. Greenschist facies.
- Ja-111 SW4SE4, Sec. 26, T. 22N., R04W. 167'-272. Highly weathered, oxidized, well-foliated, coarse-grained chloritic greenstone. Less weathered zones look like foliated tuffaceous greenstone with highly flattened fragments.
- Ja-112 SE4SE4, Sec. 26, T. 22N., R04W. 56'-142' Cambrian sandstone. 142'-210' Highly weathered, oxidized, well foliated, coarse-grained schist. Less weathered zones are typical tuffaceous greenstone with quartz-feldspar "eyes" in a coarse chloritic matrix.
- Ja-113 SW4SE4, Sec. 25, T. 22N., R04W. 54'-120' Cambrian sandstone. 120'-239' Coarse-grained, well-foliated, chloritic greenstone. Clasts appear to be more felsic

and are highly flattened. Minor graphitic zones.

- Ja-114 NW4SW4, Sec. 25, T. 22N., R04W. 55'-141' Cambrian sandstone. 141'-200' Highly weathered, foliated, medium-grained chlorite-actinolite schist. Fresher (deeper) material appears to be a tuffaceous greenstone.
- Ja-115 SE4NE4, Sec. 11, T. 21N., R04W. 21'-85' Highly oxidized and leached hematite-chert iron-formation.
- Ja-116 SW4SW4, Sec. 8, T. 21N., R03W. 60'-90' Cambrian sandstone. 90'-100' Highly weathered, strongly foliated, coarse-grained chloritic greenstone. 100'-117' Well foliated, coarse muscovite schist--probably a felsic tuff.
- Ja-117 SW4NW4, Sec. 1, T. 22N., R01E. 17'-38' Saproilitized granite with mafic zones. 38'-60' Diorite/quartz-diorite with pink granite zones. Diorite has distinct foliated zones, but most of it appears isotropic.
- Ja-118 SW4SE4, Sec. 7, T. 21N., R03W. 110'-136' Cambrian sandstone. 136'-155' Fine-grained, weathered, chlorite schist with some epidote-rich zones.
- Ja-119 NW4SE4, Sec. 25, T. 22N., R04W. 15'-120' Cambrian sandstone. 120'-178' Coarse, strongly-foliated chloritic mafic tuff with some felsic zones. 178'-200' Felsic tuff with flattened clasts to 10 cm. 270'-285' Mainly chloritic mafic tuff.
- Ja-120 NW4NE4, Sec. 31, T. 22N., R03W. 38'-100' Highly oxidized cherty iron-formation. Becomes magnetic about 70', with minor foliated chlorite zones. 100'-120' Chloritic greenstone with quartz lenses and veins. 120'-265' Magnetite-chert iron-formation with interbedded mafic tuff.

- Ja-121 SE4NW4, Sec. 31, T. 22N., R03W. 71'-107' Highly weathered, coarse-grained chloritic schist. 107'-125' Coarse tuffaceous greenstone with felsic clasts to 10 cm. in a more chloritic matrix.
- Ja-122 SE4NW4, Sec. 31, T. 22N., R03W. 79'-175' Highly oxidized, green chloritic schist with interbedded laminated hematite-chert iron formation. Below oxidized zone the rock is a mafic tuff. Iron formation appears to be martite-rich.
- Ja-123 NW4NW4, Sec. 31, T. 22N., R03W. 23'-74' Cambrian sandstone. 74'-118' Coarse, highly foliated chlorite schist with weathered zones. 118'-154' Oxidized magnetite-chert iron-formation. 154'-177' Coarse, highly foliated chlorite-garnet schist. 177'-180' iron-formation. 180'-183' Chlorite schist.
- Ja-124 SE4SE4, Sec. 26, T. 22N., R04W. 54'-220' Cambrian sandstone. 220'-395' Highly weathered, coarse chlorite-actinolite-quartz schist. 396'-450' Oxidized magnetite-chert iron-formation 454'-464' Fine-grained, massive metadiabase. 464'-615' Layered, foliated greenstone with magnetite-chert iron formation 615'-718' Vaguely layered mafic schist w/graphitic sulfide zones.
- Ja-125 SE4NW4, Sec. 31, T. 22N., R03W. 29'-53' Cambrian sandstone. 53'-145' Highly weathered, foliated, coarse-grained chlorite-actinolite schist interbedded with magnetite-chert iron-formation.
- Ja-126 NW4SE4, Sec. 18, T. 21N., R03W. 52'-107' Cambrian sandstone. 107'-175' Highly weathered, foliated, coarse-grained chloritic greenstone. 175'-197' Fresh chlorite-actinolite schist with good clasts (tuff). 197'-204' Graphitic zone. 204'-249'

Graphitic sulfidic material with fragmental texture and chlorite-rich zones.

- Ja-127 NW4SE4, Sec. 24, T. 22N., R04W. 68'-110' Cambrian sandstone. 110'-120' Highly weathered, fine-grained, bedded chloritic schist. 120'-204' Fresh, fine-grained, well-bedded chloritic greenstone. Looks like bedded tuff. Core nearly parallel to bedding.
- Ja-128 SW4NE4, Sec. 24, T. 22N., R04W. 43'-100' Cambrian sandstone. 100'-173' Fine-grained, moderately foliated, chloritic mafic tuff. Mainly a massive rock w/scattered layered zones.
- Ja-129 SE4NW4, Sec. 31, T. 22N., R03W. 82'-109' Highly weathered, oxidized, coarse chlorite schist. 109'-203' Magnetite-chert iron-formation w/chloritic zones. 230'-252' Coarse-grained, foliated chloritic tuff w/flattened reddish clasts. 252'-256' Magnetite-chert iron-formation 256'-280' Coarse-grained felsic tuff. 280'-284' Magnetite-chert iron-formation 284'-291' Chloritic tuff. 291'-377' Magnetite-chert iron-formation 377'-481' Felsic to intermediate tuff w/clasts to 12 cm contains pale green amphibole.
- Ja-130 SE4Ne4, Sec. 11, T. 21N., R04W. 61'-129' Cambrian sandstone. 129'-210' Highly weathered, well-foliated, felsic tuff with flattened clasts to 3 cm. 210'-290' Chloritic mafic tuff with isocline hinges fairly common. 290'-320' Oxidized ferruginous chert w/minor graphite, 320'-440' Magnetite-chert iron-formation w/chlorite layers. Isoclines common, slickensides and breccia zones w/graphite zones. 440'-533' Strongly foliated, crenulated medium

	grained felsic tuff with clasts to 5 cm. clasts very flattened.
Ja-131 SE4SE4,Sec.15,T.21N.,R04W.	52'-55' Massive, red, biotitic non-foliated granite.
Ja-132 SE4SE4,Sec.15,T.21N.,R04W.	(Main St. Black River Falls) (No footage given. About 5 feet of core.) Foliated red granite.
Ja-133 SE4SE4,Sec.15,T.21N.,R04W.	(Main St. Black River Falls) (No footage given. About 5 feet of core.) Non-foliated red biotitic granite
Ja-134 SE4SE4,Sec.15,T.21N.,R04W.	(No footage given. About 5 feet of core.) Non-foliated red, biotitic granite
Ja-135 SE4SE4,Sec.25,T.22N.,R03W.	(No footage given. About 5 feet of core.) Non-foliated red biotitic granite
Ja-136 SE4SE4,Sec.5,T,22N.,R03W.	(East Main St., Black River Falls) (No footage given. About 5 feet of core.) Granite gneiss with isoclinal folds. Gneiss is very biotitic with prominent, thin layering.
Ja-131 SW4NE4,Sec.17,T.22N.,R03W	70'-281' Interbedded, coarsely crystalline, well-foliated mafic and felsic tuff, w/minor sulfides; chlorite/actinolite. 281'-298' Possible ultramafic. 298'-389' Bedded mafic tuff. 389'-563' Well-bedded, strongly foliated and flattened intermediate tuff or tuffaceous graywacke with graded bedding: rather chloritic.
Ja-132 SW4NE4,Sec.17,T.22N.,R3W	69'-122' Highly weathered, coarsely recrystallized, strongly foliated and flattened chlorite-actinolite "tuff" w/abundant felsic "eyes". 122'-185' Fairly fine grained chloritic bedded tuff w/flattened clasts to \pm 5 cm. Some zones have prominent isoclinal folds. 185'-550'

- Alternating massive & bedded mafic/intermediate tuff.
- Ja-133 SE4NE4, Sec. 17, T. 22N., R3W 18'-330' Coarse grained banded gneiss w/alternating granitic and mafic units like that at Arbutus dam. 330'-370' Thinly laminated, siliceous, lineated mylonite 370'-610'. Bedded chlorite-actinolite tuff w/flattened felsic clasts. Some pyrite-pyrrhotite-magnetite-chlorite.
- Ja-134 SW4NE4, Sec. , 17, T. 22N., R3W 50'-108' Highly weathered, oxidized chlorite schist. 108'-125' Fresh foliated, flattened chlorite-actinolite mafic tuff. 125'-137' Fine-grained metadiabase dike. 137'-220' Greenschist facies metagraywacke w/graded beds and slumps. 220'-347' Quartz-grunerite-magnetite iron-formation with graphitic and chloritic interbeds. 347'-502' Biotite-chlorite-actinolite bedded tuff.
- Ja-135 SE4NE4, Sec. 25, T. 22., R3W 150'-184' Highly weathered and oxidized, strongly foliated tuff (?) 184'-214' Highly carbonaceous felsic (?) tuff. 214'-242' Highly oxidized mafic (?) tuff w/cherty zones; highly contorted and foliated. 242'-248' Graphitic tuff w/flattened clasts to 3 cm. 248'-258 Highly oxidized zone. 258-291' Intermediate mafic tuff w/very flattened clasts and much slickensides. 291'-300' Graphitic tuff with greenish flattened clasts to 3 cm. 300'-380' Fine grained strongly foliated and flattened tuff w/clasts to 4 cm. minor cpy in cherty zones. 380'-396' Highly foliated, slickensided talc-serpentine rock. 396'-405' Graphitic tuff w/minor chalcophyrite-pyrite. 405'-450' Mainly serpentine w/little

foliation, but scattered brecciated zones.

Ja-136 SE4SE4, Sec. 5, T. 22., R3W

40'-73' Highly weathered strongly foliated felsic tuff
73'-101' Highly foliated chloritic schist. 101'-105' Fresh felsic tuff w/very flattened fragments. 105'-109' Highly foliated talc (?)--chlorite schist. 109'-113' Fresh felsic tuff w/much biotite and some hornblende, and a weak foliation. 113'-215' Massive non-foliated biotite-hornblende-quartz-plagioclase rock (looks intrusive). 215'-232' Foliated mafic tuff w/flattened clasts. 232'-318' Distinctly layered felsic/intermediate tuff w/foliation parallel to layering and w/graphite and pyrite/pyrrhotite/ 318'-340' Meta-diabase 340'-485 Intermediate/mafic tuff w/prominent fragments. Chlorite-actinolite-plagioclase-quartz much carbonate indicate greenschist facies. 485'-513' Interbedded intermediate and felsic tuff.

Ja-137 SW4SE4, Sec. 4, T. 22N., R03W.

70'-78' Weathered and oxidized metagabbro (?). 78'-232' Medium grained, non-foliated metagabbro or diorite. 232'-357' Foliated and flattened mafic tuff (chlorite-actinolite-quartz-carbonate). 357'-371' Medium grained pink granitoid with blotchy texture (dike?) 371'-392' Highly-foliated chloritic mafic tuff w/abundant irregular white quartz streaks. 392'-393' Foliated pink granite.

Ja-138 NE4NW4, Sec. 8, T. 22N., R03W.

90'-113' Highly weathered mafic schist. 113'-130' Coarse-grained chlorite-actinolite-biotite schist w/prominent foliation and complex folding. 130'-148' Massive, fine grained,

slightly foliated greenish black rock (sepiantinite?). 148'-342' Coarse, highly foliated chlorite-actinolite schist w/carbonate seams and minor pyrite/chalcopyrite. Looks like mafic tuff. 342'-365' Massive graywacke unit grading through a convolute-bedded layer into a highly graphitic zone. 365'-403' Coarse, foliated mafic tuff. 403'-511' Another turbiditic, graphitic zone w/highly contorted bedding in fine-grained zones. Graywacke shows little foliation and no obvious metamorphic minerals.

LANGLADE COUNTY

<u>Core</u>	<u>Location</u>	<u>Lithology</u>
La-601	NE4NW4, Sec. 35, T. 34N., R12E.	118'-503' Coarse grained (5-10 mm) foliated amphibolite grade, massive and mottled meta volcanic w/mafic and felsic layers. Some felsic layers are pyrrhotite-rich.
La-602	SE4NE4, Sec. 35, T. 34N., R12E.	104'-656' Mainly a coarse-grained pyroxenite w/± 1 cm enstatite (?) the main mineral. Phlogopite is common & plag. is minor. Some enstatite is poikilitic, w/olivine?. "Zones" or xenoliths of gneissic granitoid.
La-603	SW4SW4, Sec. 14, T. 33N., R12E.	105'-403' Weakly foliated, medium-grained, well-layered, epidote-actinolite-rich metasediments, w/biotite-rich zones and possible garnets. Upper greenschist facies(?).
La-604	SW4, Sec. 18, T. 33N., R12.	194'-543' Coarse-grained, mottled, banded granodiorite gneiss interbedded w/coarse-grained amphibolite. Layering and foliation are consistent throughout core. At 395' is a 2-foot quartz-feldspar porphyry dike.
La-605	NW4SW4, Sec. 18, T. 33N., R12E.	218'-721' Coarse grained, weakly foliated, granodiorite gneiss interlayered w/amphibolite. No garnets or other metamorphic minerals. 480'-510' Fine-grained porphyritic diabase dike.
La-606	SW4SW4, Sec. 14, T. 33N., R12E.	58'-503' Coarse grained, vaguely layered hornblende gneiss interlayered w/felsic gneiss. Blotchy texture suggests a tuffaceous volcanic protolith. Some relict garnets and local

chlorite suggest retrograde metamorphism.

La-607 SE4SW4, Sec. 36, T. 33N., R10E.

La-608 NW4SE4, Sec. 27, T. 33N., R10E.

278'-883' Medium-grained, well-foliated, crenulated, garnet-chlorite-muscovite biotite-quartz-feldspar schist w/prominent layering. There is a general lenticular mottling w/quartz feldspar "eyes" surrounded by micas.

La-609 SW4NW4, Sec. 10, T. 34N., R11E.

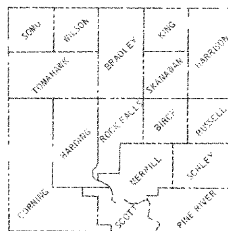
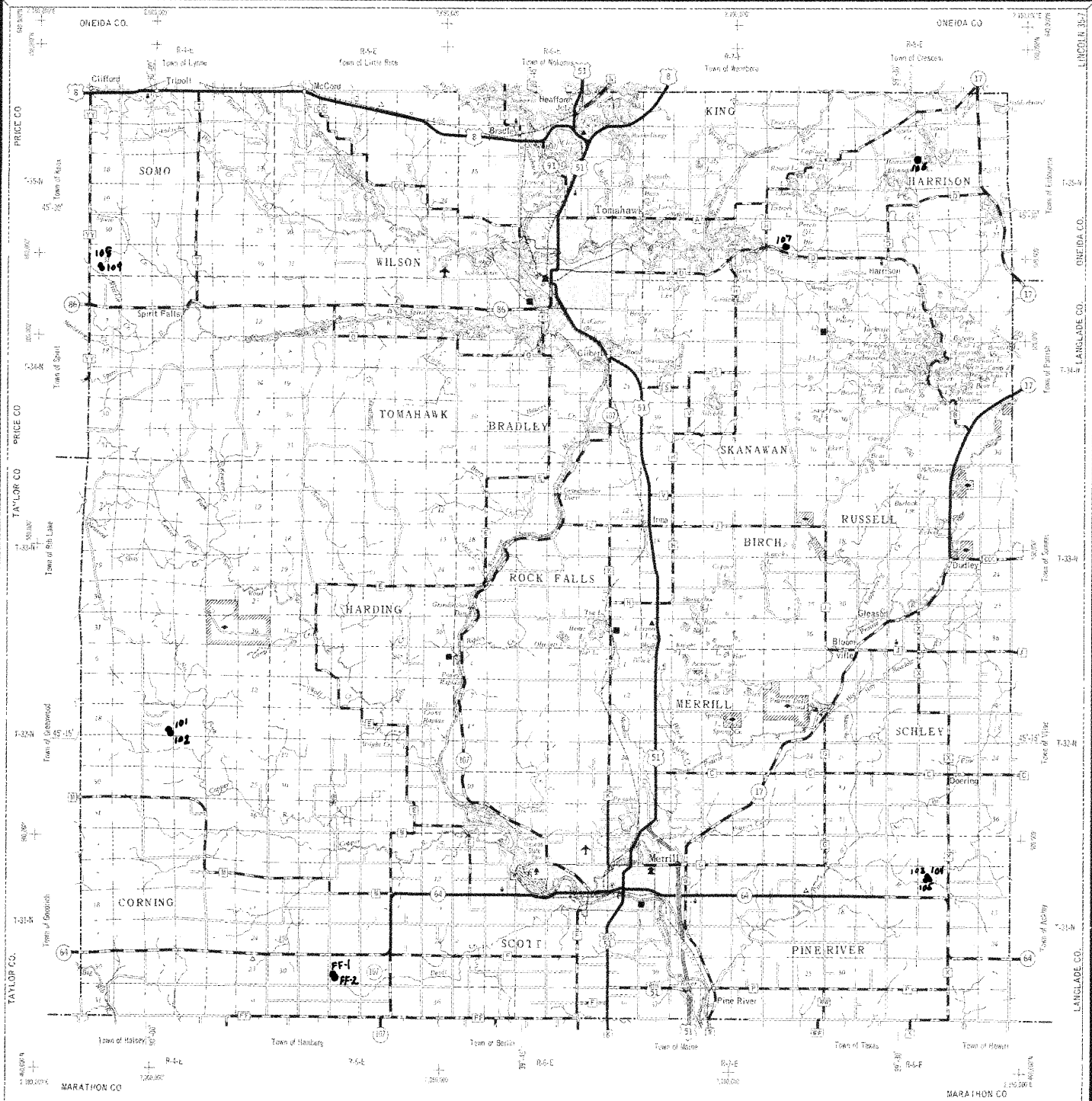
93'-674' Massive- to thin-bedded graywacke w/minor slumps in laminated units. No foliation or metamorphic minerals present. Some zones are very carbonaceous argillite. Many fractures healed w/carbonate.

LA-610 NE4NE4, Sec. 4, T. 32N., R9E.

55'-136' Foliated metagabbro w/mafic-rich and plagioclase-rich zones. 136'-449' Well-bedded, somewhat foliated metagraywacke w/prominent graded beds, some very graphitic, others tuffaceous. Biotite is the only visible metamorphic mineral present.

La-1402 NW4SE4, Sec. 34, T. 33N., R10E.

231'-849' Coarse-grained, well foliated muscovite-biotite-quartz-plagioclase-garnet-sillimanite schist w/graphic sulfide-bearing zones. Some zones are amphibolite. 626'-628' Massive, gray, granitoid dike.



CIVIL TOWNS

TOWNSHIP NUMBERING

1	2	3	4	5	6	7	8	9	10	11	12
13	14	15	16	17	18	19	20	21	22	23	24
25	26	27	28	29	30	31	32	33	34	35	36
37	38	39	40	41	42	43	44	45	46	47	48

Land Area
Plainsville
Co. Hwy

STATE OF WISCONSIN
COUNTY OF LINCOLN
LOCAL HIGHWAY
TOTAL HIGHWAY

1976
1975
1974
1973
1972
1971
1970
1969
1968
1967
1966
1965
1964
1963
1962
1961
1960
1959
1958
1957
1956
1955
1954
1953
1952
1951
1950
1949
1948
1947
1946
1945
1944
1943
1942
1941
1940
1939
1938
1937
1936
1935
1934
1933
1932
1931
1930
1929
1928
1927
1926
1925
1924
1923
1922
1921
1920
1919
1918
1917
1916
1915
1914
1913
1912
1911
1910
1909
1908
1907
1906
1905
1904
1903
1902
1901
1900
1899
1898
1897
1896
1895
1894
1893
1892
1891
1890
1889
1888
1887
1886
1885
1884
1883
1882
1881
1880
1879
1878
1877
1876
1875
1874
1873
1872
1871
1870
1869
1868
1867
1866
1865
1864
1863
1862
1861
1860
1859
1858
1857
1856
1855
1854
1853
1852
1851
1850
1849
1848
1847
1846
1845
1844
1843
1842
1841
1840
1839
1838
1837
1836
1835
1834
1833
1832
1831
1830
1829
1828
1827
1826
1825
1824
1823
1822
1821
1820
1819
1818
1817
1816
1815
1814
1813
1812
1811
1810
1809
1808
1807
1806
1805
1804
1803
1802
1801
1800

LINCOLN CO.
DEPARTMENT OF TRANSPORTATION
DIVISION OF HIGHWAYS
STATE OF WISCONSIN
Bureau, Madison

SCALE 1" = 1 MILE

JAN. 1976

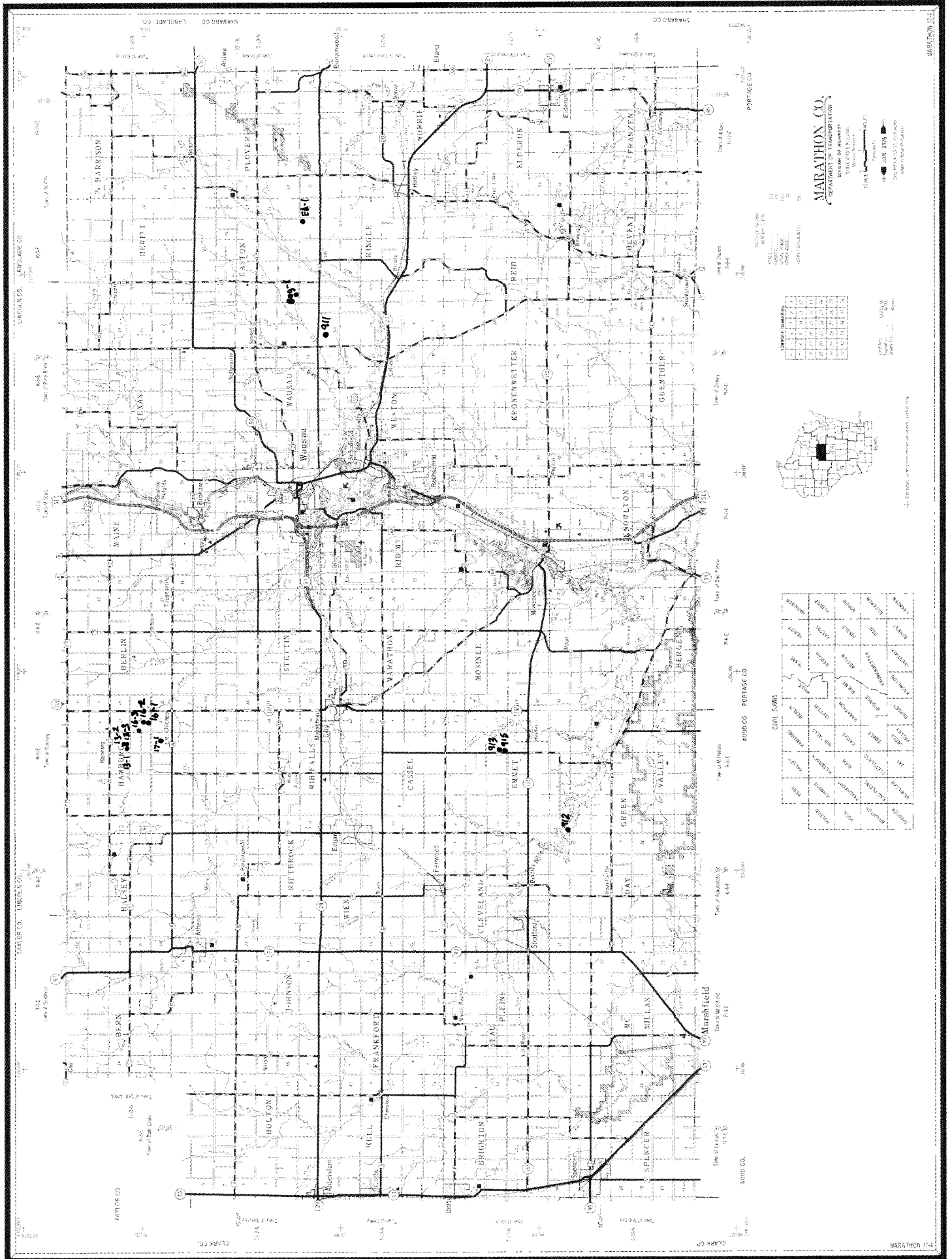
Revised from U.S.G.S. Topographic
Series of Aerial Photographs

LINCOLN 35-7

LINCOLN COUNTY

<u>Core</u>	<u>Location</u>	<u>Lithology</u>
Ln-101	SE4SE4, Sec. 16, T. 32N., R4E.	520'-540' Foliated quartzofeldspathic gneiss w/blotchy texture suggesting a volcanic protolith. Minor pyrrhotitic zones.
Ln-102	SE4SE4, Sec. 16, T. 32N., R4E.	0'-278' Greenschist grade metagraywacke w/prominent foliation parallel to layering. Some layers contain angular volcanic fragments.
Ln-103	SE4NW4, Sec. 10, T. 31N., R8E.	
Ln-104	SE4NW4, Sec. 10, T. 31N., R8E.	0-248' Highly metamorphosed, non-foliated felsic tuff w/clasts to at least 3 cm. Appears to be a hornfels.
Ln-105	SE4NW4, Sec. 10, T. 31N., R8E.	221'-607' Massive, non-foliated porphyritic (or porphyroblastic?) rock w/layered zones. Some layers contain wollastonite and grossularite. Generally a high grade hornfelsed graywacke.
Ln-106	NW4NW4, Sec. 15, T. 35N., R8E.	262'-453' Greenschist facies, fine-grained, massive, non-foliated pillowed (?) metabasalt. Mainly chlorite-actinolite quartz-carbonate mineralogy. Lower portion of core is brecciated.
Ln-107	SW4SE4, Sec. 26, T. 35N., R7E.	24'-128' Coarse grained (1 cm) non-foliated metagabbro.
Ln-108	NE4SW4, Sec. 31, T. 35N., R4E.	91'-310' Greenschist facies, foliated mafic volcanic. Mostly fragmental w/flattened clasts, but some massive pillowed (?) and porphyritic zones. 310'-403' Massive, slightly foliated rock with fine grained zones (Appears to be a meta-peridotite.)

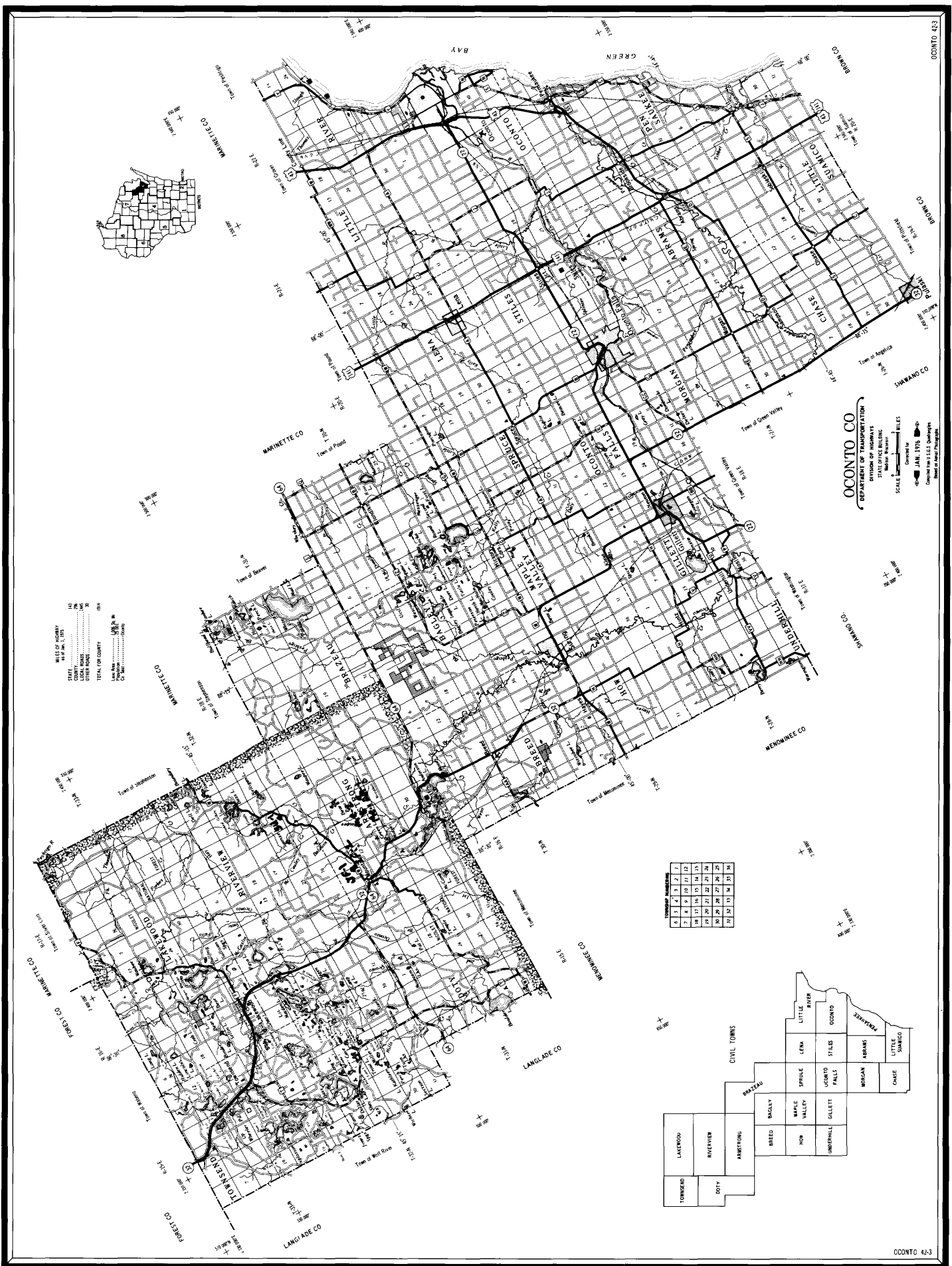
- Ln-109 NE4SW4, Sec. 31, T. 35N., R4E. 110'-235' Virtually non-foliated greenschist facies, massive, pillowed, amygdaloidal basalt. 235'-255' Actinolite-chlorite-rich bedded volcanogenic graywacke. 255'-287' Mottled vesicular (?) meta basalt, w/porphyritic zones w/hornblende phenocrysts.
- FF-1 NW4SW4, Sec. 28, T. 31N., R5E. 64'-586' Actinolite-chlorite-epidote schist (metabasalt) interbedded with layered biotite-quartz-feldspar-garnet schist (metagraywacke). Minor sulfides parallel to foliation.
- FF-2 NW4SW4, Sec, 28, T. 31N., R5E. 54'-630' Well-foliated biotite-muscovite-quartz-feldspar schist (metagraywacke) w/good graded beds preserved. Minor sulfides in slaty layers. Some interbedded chloritic zones.



	volcanics w/some massive, porphyritic beds, pyrite and pyrrhotite in matrix to some felsic clasts.
H-13-3 SW4SE4, Sec.14, T.30N., R5E.	69'-194' Greenschist facies, foliated felsic tuff or breccia w/interbedded chlorite-actinolite-quartz schist (andesite?). Pyrite in matrix to some felsic clasts.
H-16-1 SE4SW4, Sec.24, T.30N., R5E.	65'-551' Fine-grained, foliated greenschist facies, metagraywacke w/slate dominant. Biotite porphyroblasts. Some graphitic-pyritic horizons. Some interbedded felsic tuff.
H-16-2 NE4SW4, Sec.24, T.30N., R5E.	39'-517' Greenschist facies, felsic tuff interbedded with graywacke. Some of the volcanics are breccias, others are massive (flows?). Several graphitic pyritic and pyrrhotitic zones.
H-16-3 SW4NW4, Sec.24, T.30N., R5E	139'-363' Greenschist facies, foliated, fine-grained interbedded felsic and intermediate massive and fragmental volcanics.
H-17-1 SW4NE4, Sec 26, T.30N., R5E.	84'-317' Greenschist facies, foliated, fine-grained, interbedded metagraywacke and felsic and intermediate tuff. Several graphitic-pyritic horizons. A sheared metadiabase dike cuts sed.
EA-5 NE4NE4, Sec.35, T.29N., R9E.	18'-240'? Upper greenschist facies, foliated, sheared metabasalt w/much metadiabase. Disseminated pyrite-pyrrhotite-chalcopryrite is present in much of core.
Bag-1 SE4SW4, Sec.29, T.29N., R9E.	29'-282' Greenschist facies, fine-grained, green, granular metabasalt interbedded w/graphitic-pyritic slate.

MARATHON COUNTY

<u>Core</u>	<u>Location</u>	<u>Lithology</u>
Mr 911	SE4NE4W2, Sec. 6, T. 28N., R9E	31'-390' Greenschist facies, fine grained, vaguely layered, pyrrhotitic, felsic tuff grading downward into massive rhyolite w/wavy, discontinuous, layering that changes orientation markedly over 2-3 meter intervals. Interbedded metasediments contain garnets to 1 cm.
Mr 912	SW4SW4, Sec. 31, T. 27N., R5E	0'-176' Greenschist facies, weakly foliated chlorite-actinolite, mafic/intermediate tuff, w/sulfide-bearing zones.
Mr 913	NW4SW4, Sec. 14, T. 27N., R5E	0'-248' Greenschist facies, foliated, actinolite-quartz-biotite-plagioclase schist. Probably from mafic-intermediate tuff. Some zones contain pyrrhotite-chalcopyrite. Some zones are intensely crenulated and contorted.
Mr 915	NW4SW4, Sec. 14, T. 27N., R5E	Greenschist facies, foliated, actinolite-quartz-biotite-plagioclase-calcite schist derived from a mafic to intermediate volcanic w/interbedded tuff and massive, porphyritic flows. Some zones are highly crenulated and contorted.
H-13-1	SE4SW4, Sec. 14, T. 30N., R5E.	50'-363' Greenschist facies, well-foliated, interbedded, fragmental felsic and intermediate volcanics w/flattened fragments. Bedded graphitic, pyrrhotitic zones; some very siliceous.
H-13-2	SW4SE4, Sec. 14, T. 30N., R5E.	54'-257' Greenschist facies, foliated, brecciated, interbedded fragmental intermediate and felsic



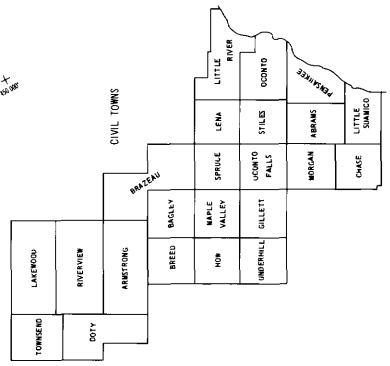
MILES OF HIGHWAY
as of Jan. 1, 1975

STATE	140
COUNTY	726
OTHER ROADS	30
TOTAL FOR COUNTY	936

Land Area: 1,000 sq. mi.
Population: 10,000

Township Numbers

4	5	6	7	8
9	10	11	12	13
14	15	16	17	18
19	20	21	22	23
24	25	26	27	28
29	30	31	32	33



OCANTO CO
DEPARTMENT OF LAND CONSERVATION
DIVISION OF LANDS
STATE OFFICE BUILDING
JAN. 1975
Control Time 1:15.5. Quilley
Drawn by: [illegible]

SCALE: 1 inch = 1 mile
Control Time 1:15.5. Quilley
Drawn by: [illegible]

OCONTO COUNTY

<u>Core Location</u>	<u>Lithology</u>
JF-1 SE4SE4, Sec. 2, T. 31N., R16E.	Fine-grained, non-foliated quartz-biotite metagraywacke w/several graphite-pyritic zones. Andalusite porphyroblasts are abundant in some layers. Hornfelsed graywacke.
ME-1 SE4NE4, Sec. 18, T. 31N., R17E.	54'-484' Fine-grained, non-foliated, quartz-biotite andalusite-garnet-hornfelsed metagraywacke w/graphitic-pyrrhotitic zones. Metagraywacke is cut by several unmetamorphosed pyroxene diabase dikes.
ME-2 SE4NE4, Sec. 18, T. 31N., R17E.	45'-124' Fine-grained, non-foliated, bedded, quartz-biotite-garnet-andalusite metagraywacke w/unmetamorphosed diabase dikes.
AR-1 NW4SE4, Sec. 17, T. 31N., R17E.	144'-403' Black, fine-grained, non-foliated, pyrrhotite-graphite-rich argillite w/graywacke and felsic tuff interbeds. Coarse pink and gray granitoid dikes cut the metasediments. The rock appears to be mainly a hornfels.
IF-1 SE4SE4, Sec. 2, T. 31N., R16E.	44'-198' Foliated quartz-biotite-feldspar metagraywacke. Deeper parts of core are non-foliated argillite and graywacke with andalusite porphyroblasts. Appears to be a hornfels.
SU-1 SW4SE4, Sec. 28, T. 32N., R17E.	45'-160' Greenschist facies, very fine grained, strongly foliated, interbedded mafic (actinolitic) and felsic tuff.

ONEIDA COUNTY

<u>Core Location</u>	<u>Lithology</u>
On-4A Sec.4,T.35N.,R11E.	Greenschist facies, weakly foliated basaltic greenstone. Interbedded massive and fragmental zones.
On-6 Sec.4,T.35N.,R11E.	Greenschist facies, fine-grained, weakly foliated felsic tuffs intruded by coarse metadiabase and diorite dikes.
On-8 Sec.9,T.35N.,R11E.	Greenschist facies, fine-grained, weakly foliated interbedded mafic and felsic tuffs. Felsic tuffs have clasts to 15 cm. Fragments are very flattened. Chlorite and sericite are common.
On-12 Sec.9,T.35N.,R11E.	Greenschist facies, fine-grained, weakly foliated, interbedded mafic and felsic tuffs and massive flows. Sulfides occur in the felsic tuffs.
On-13 Sec.9,T.35N.,R11E.	Greenschist facies. Alternating zones of coarse- and fine-grained mafic rocks w/numerous strongly foliated zones. Appears to be basalt flows w/mafic dikes cut by numerous shear zones.
On-111 SE4SE4,Sec.1,T.35N.,R9E.	93'-340' Greenschist facies, weakly foliated, Chlorite-actinolite-carbonate-quartz, thick-bedded tuffaceous metagraywacke. Deeper parts of core are more felsic tuff w/somewhat flattened clasts to \pm 7 cm.
On-112 SE4SW4,Sec.23,T.39N.,R10E.	125'-438' Coarse-grained, highly foliated and lineated, thick-banded amphibolite w/mottling suggesting a tuff protolith. 292'-322' Grunerite garnet-

- quartz-magnetite iron-formation w/actinolitic interbeds. 322'-362' Massive quartz-biotite schist. 362'-438' Interbedded amphibolite and biotite schist.
- On-114 NW4NE4, Sec. 1, T. 35N., R9E. 42'-322' Very fine-grained, weakly foliated greenschist facies, massive amygdaloidal metabasalt (probably pillow lava). Deeper levels are chloritic tuffaceous metagraywacke. 200'-230' Metadiabase.
- On-115 NW4NE4, Sec. 8, T. 35N., R9E. 51'-260' Greenschist facies, weakly foliated, interbedded massive (pillowed?) and fragmental metabasalt. 260'-398' Coarse, (1 cm) massive metagabbro.
- On-116 NW4NW4, Sec. 9, T. 35N., R9E. 76'-315' Greenschist facies, weakly foliated, massive amygdaloidal (pillowed?) metabasalt with tuffaceous zones w/clasts to 5 cm.
- On-117 NW4NW4, Sec. 9, T. 35N., R9E. 60'-320' Greenschist facies, weakly foliated, massive, metabasalt w/amygdaloid zones interbedded w/fragmental graphitic, sulfide-bearing metabasalt. Mainly pillow lavas.
- On-118 NW4NW4, Sec. 9, T. 35N., R9E. 45'-225' Greenschist facies, weakly foliated, massive, amygdaloidal metabasalt w/carbonate zones (pillow lava). Fragmental zones several feet thick may be interbedded tuff, or flow-top breccias.
- On-119 NW4NW4, Sec. 9, T. 35N., R9E. 60'-168' Greenschist facies, weakly foliated, fragmental andesitic (?) metavolcanics interbedded tuffaceous metagraywackes. 143'-168' Medium grained metadiabase.

PORTAGE COUNTY

Core Location

Lithology

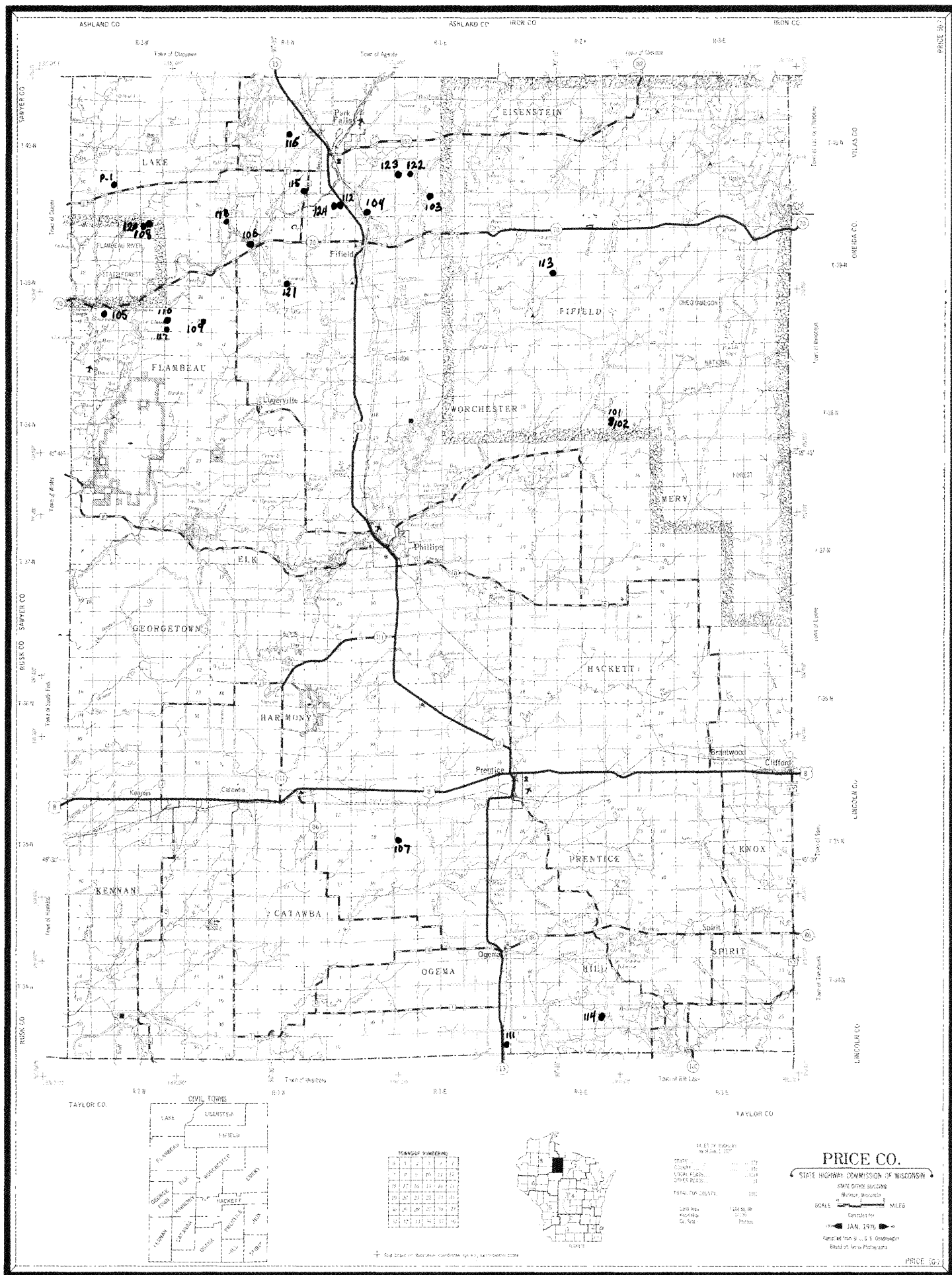
- Pt-1501 NW4NE4, Sec. 20, T. 24N., R. 7E. 50'-125' Mainly layered amphibolite with magnetite-pyrite bearing fragmental zones. 125'-165' Well-foliated biotite schist w/"eyes" of K-feldspar-quartz to 5 cm. (Looks like felsic tuff) 165'-222' Intermediate tuff. 222'-275' Felsic tuff with sulfide zones and abundant epidote. 275'-500' Banded mafic amphibolite. 500'-559' Felsic/intermediate tuff w/clasts to 5 cm, prominent layering. Some zones strongly magnetic w/some pyrite. 597'-622' Felsic tuff becomes very epidote- and chlorite-rich downward into an andesitic (?) tuff. 622'-763' Felsic tuff w/clasts to 5 cm.
- Pt-1502 SE4, Sec. 30, T. 24N., R. 6E. 10'-128' Metagraywacke interbedded with intermediate tuff. Little or no foliation. 128'-133' Pyrite-rich siliceous/chloritic zone. 133'-288' Sand-size intermediate tuff (or volcanogenic gw) w/vague layering and little foliation. 288'-295' Graphitic pyrite-pyrrhotite-chalcoppyrite zone, highly chloritized, but w/clasts visible. 298'-309. Intermediate tuff. 309'-326' Graphitic pyrite-pyrrhotite-chalcoppyrite zone w/much chlorite. 326'-450' Ultramafic rock w/foliated carbonate-veined margins and massive central zone. Many slickensided zones in serpentinite. In places the texture is pseudomorphed dunite. 450'-502' Massive, contorted mafic tuff.
- PT-1503 SE4, Sec. 30, T. 24N., R. 6E. 26'-260' Serpentinite. Highly fractured and vined serpentine

w/little talc. Scattered strongly foliated zones. Some massive zones have pseudomorphed-olivine textures. 260'-403' Fine-grained gray basaltic (?) tuff with foliated/flattened clasts visible on wetted surfaces.

- PT-1504 SE4, Sec. 30, T. 24N., R. 6E. 17'-148' Mainly black, massive serpentine w/variegated zones. 148'-440' Massive, unfoliated basalt or diabase. Much appears to be fragmental. Carbonate veins w/pyrite-pyrrhotite. 440'-453' Well foliated mafic tuff with flattened clasts.
- PT-1505 NW4NE4, Sec. 16, T. 24N., R. 6E. 78'-160' Massive mafic tuff w/vague layering and little foliation. 160'-170' Felsic tuff interbedded w/mafic layers. 170'-266' Felsic tuff w/some mafic zones. Matrix tends to be chloritic. 266'-553' Bedded mafic tuff w/zones of felsic tuff. Clasts flattened. Minor sulfides.
- PT-1506 SW4NE4NW4, Sec. 17, T. 24N., R. 7E. 19'-315' Fine-grained, weakly foliated massive and tuffaceous basalt. Actinolite needles are random. Alternating massive and breccia zones w/carbonate may be pillows. 315'-391' Mafic tuff w/scattered granite dikes. 391'-437' Medium grained unfoliated gray granodiorite. Greenstone may be hornfelsed.
- PT-1507 NW4NE4NW4, Sec. 17, T. 24N., R. 7E. 21'-210' Fine grained, non-foliated, mafic volcanic w/some fragmental zones. Chlorite-actinolite-epidote-quartz-minor biotite. 210'-483' Bedded tuff or volcanogenic graywacke interbedded w/mafic tuff. 483'-511' Pink granite pegmatite w/microcline xtals to 10 cm. intrusive into volcanics.

N/2NE4,Sec.18,T.25N.,R.6E. Talc-serpentine

- Pt-1 NE4NE4,Sec.22,T.25N.,R6E. 18'-282' Well-foliated biotite-chlorite-actinolite feldspar-quartz schist, with graphitic-sulfide zones. Mainly a mafic tuff w/some felsic zones, and some bedded (graywacke) zones.
- HO-1 SW4NE4,Sec.14,T.25N.,R6E. Weathered down to 52'. 52'-134' Biotitic, graphitic metagraywacke interbedded w/actinolite-chlorite mafic tuff. Soft-sediment deformation zones common. 134'-145' Meta diabase. 145'-324' Biotitic metagraywacke interbedded w/mafic tuff. Some sulfides.



PRICE COUNTY

<u>Core Location</u>	<u>Lithology</u>
Pr-101 NE4NW4,Sec.23,T.38N.,R2E.	160'-170' Well-foliated actinolite-chlorite schist w/little layering. 270'-330' Compositionally-layered amphibolite w/some garnetiferous biotitic zones. 330'-533' Qtz-biotite-garnet schist w/prominent layering.
Pr-102 NE4NW4,Sec.23,T.38N.,R2E.	71'-216' Well-layered actinolite-chlorite schist w/quartz feldspar or carbonate layers, some layers of recrystallized chert. 216'-603' Thin magnetite-chert iron-formations interbedded w/actinolite schist.
Pr-103 NW4NE4,Sec.33,T.40N.,R1E.	82'-124' Fresh diabase dike w/xenoliths(?) of porphyritic andesite and granodiorite gneiss. 124'-300 Garnetiferous quartz-biotite-feldspar schist w/biotite-rich and quartz-rich layering.
Pr-104 SE4SW4,Sec.31,T.40N.,R1E.	90'-402' Well-layered, foliated biotite-muscovite-sillimanite-garnet-quartz schist w/numerous thin granitic dikes. Some zones have crenulations and deformed garnets. Graphite occurs in zones throughout core.
Pr-105 SE4NW4,Sec.29,T.39N.,R2W.	169'-320' Coarse-grained, layered, biotite-quartz-plagioclase-sillimanite-garnet schist w/numerous non-foliated leucocratic, pink, pegmatitic granitic dikes. 320'-325' Fresh, fine-grained diabase dike. 325'-453' Garnetiferous biotite schist w/graphitic-pyritic zones and granitic dikes.
Pr-106 NW4NE4,Sec.8,T.39N.,R1W.	69'-95' Well-foliated, layered biotite-sillimanite-garnet-quartz-plagioclase schist. 95'-

- 118' Somewhat foliated coarse grained pink granite. 118'-323' Well-foliated coarse biotite-garnet-sillimanite-quartz-plagioclase schist w/minor granitic dikes. Some graphitic zones.
- Pr-107 NW4SW4, Sec.17, T.35N., R1E. 180'-220' Greenschist facies actinolite-chlorite schist from intermediate/mafic tuff w/some graphitic sulfide zones. 220'-421' Graywacke w/good graded beds, sandy to pebbly at base and very graphitic at top. At 317' is an Anthraxolite-bearing "graphitic" sulfide horizon. 421'-444' Very chloritic graywacke and mafic tuff.
- Pr-108 SW4NW4, Sec.3, T.39N., R2W. 119'-208' Weakly foliated gray medium grained quartz-monzonite w/polygonized quartz. Chilled contact at 208'. 208'-225' Pyrrhotitic layered biotite schist. 226'-235' Granitoid, as above. 235'-477' Mainly sillimanite-garnet-biotite-quartz-plagioclase schist w/numerous granitoid zones up to 6' feet thick.
- Pr-109 NW4SE4, Sec.25, T.39N., R2W. 119'-297' Medium-grained, gray weakly foliated biotite-bearing granite. Quartz not polygonized. 297'-650' Biotite-quartz schist w/compositional layering and scattered garnets and hornblende porphyroblasts. Schist is cut by numerous microcline-muscovite-quartz pegmatites.
- Pr-110 SW4NW4, Sec.26, T.39N., R2W. 155'-168' Well-foliated, banded biotite-garnet-sillimanite-quartz-plagioclase schist with microcline-muscovite-quartz granite dikes. 268'-298' Coarse non-foliated granite interlayered w/biotite schist. 298'-454' Undeformed red muscovite-microcline-quartz granite w/numerous muscovite-rich

- pegmatites alternating
w/biotite-muscovite quartz
schist w/minor graphitic
sulfides.
- PR-111 NE4SE4, Sec. 36, T. 34N., R1E. 160'-294' Massive, black fine-grained metabasalt w/common zones of \pm 5mm round mottling (amygdules?). Appears to be a pillow lava w/some interflow sediments. Fine actinolite suggests greenschist facies.
- Pr-112 SW4NW4, Sec. 36, T. 40N., R1W. 125'-304' Well-foliated, banded amphibolite and biotite-garnet-sillimanite-quartz-plagioclase schist cut by dikes of undeformed red microcline-quartz-muscovite-biotite granite w/scattered pegmatitic zones.
- PR-113 SE4SE4, Sec. 17, T. 39N., R2E. 139'-372' Serpentinite w/ \pm 1-2 mm round grains of serpentine pseudomorphs after olivine. Minor talcose zones. A major altered, broken, slickensided zone 240'-272' blue Mn oxides (?) coat fractures in deeper parts of hole.
- Pr-114 NE4SE4, Sec. 27, T. 34N., R2E. 243'-365' Fine grained, massive, non-foliated, felsic to intermediate tuff. Clasts not flattened. Some zones are andesitic crystal-lithic tuff. 361'-335' Sulfide zone (chalcopyrite-pyrrhotite) w/note of visible gold. 365'-440' Phaneritic rock-quartz diorite w/many mafic volcanic or ultramafic blocks 335'-365' Mainly felsic volcanics w/disseminated sulfides. Sub-greenschist facies, undeformed.
- Pr-115 SW4NW4, Sec. 15, T. 40N., R1W. 129'-350' Coarse-grained, strongly foliated banded muscovite-biotite-garnet-sillimanite-quartz-plagioclase schist w/minor sulfides.

Pr-116 SW4NW4, Sec. 26, T. 40N., R1W.	119'-303' Coarse-grained, well-foliated, banded, biotite-garnet-sillimanite-quartz-plagioclase schist cut by several undeformed granitic dikes.
Pr-117 SW4SW4, Sec. 26, T. 39N., R2W.	221'-604 Well-foliated, layered biotite-rich garnet-sillimanite-staurolite-quartz-plagioclase schist w/numerous granitic dikes and veins. Sillimanite is in lenticular clots as well as disseminated.
Pr-118 NW4NE4, Sec. 6, T. 39N., R1W.	130'-663' Interlayered amphibolite and biotite-garnet-sillimanite-quartz-plagioclase schist cut by numerous granitic veins and dikes. 322'-330 Metadiabase dike w/garnets.
PR-119 NW4NW4, Sec. 32, T. 40N., R. 2E.	
Pr-120 SW4NW4, Sec. 3, T. 39., R2W.	220'-403' Medium-grained biotite-sillimanite-garnet-quartz-plagioclase schist interbedded w/actinolitic (?) amphibolite.
Pr-121 SW4SW4, Sec. 15, T. 39N., R1W.	156'-361' Well-foliated, bedded biotite-chlorite schist and actinolite-chlorite schist. Graded beds in graywacke (biotitic) and flattened clasts in andesitic tuff are well preserved. 252'-320' Siliceous felsic tuff and breccia. 320'-361' Bedded chlorite-actinolite schist.
Pr-122 NW4NE4, Sec. 29, T. 40N., R1E.	119'-321' Coarse-grained biotite-garnet-staurolite-sillimanite-quartz-plagioclase schist w/prominent layering and a graphitic sulfide-bearing zone. Undeformed pink, leucocratic, pegmatitic granite dikes cut the schist.
Pr-123 NW4NW4, Sec. 29, T. 40N., R1E.	149'-303' Coarse-grained, well-foliated biotite-muscovite-

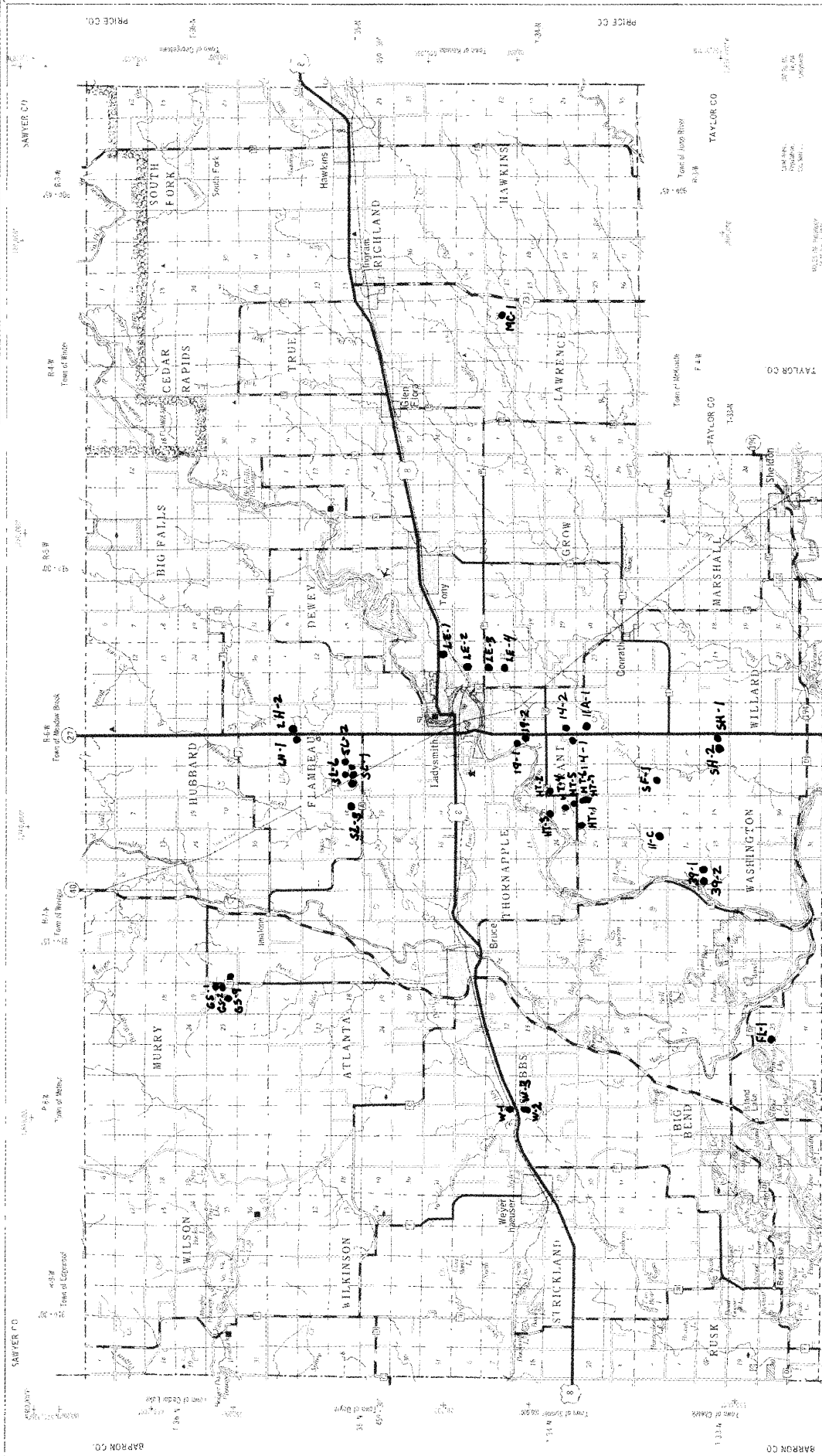
quartz-garnet-sillimanite schist interbedded w/amphibolite cut by undeformed leucocratic, pegmatitic granite. Pegmatites are muscovite-rich.

Pr-124 SW4NW4, Sec. 36, T. 40N., R1W.

139'-300' Coarse-grained, well-foliated biotite-muscovite-quartz-garnet-sillimanite schist w/zones of sulfides and graphite. Veins and dikes of red, leucocratic, undeformed granite cut the schist.

P-1 NE4SE4, Sec. 29, T. 40N., R1W.

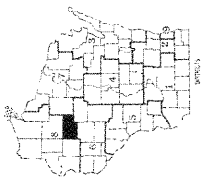
205'-600' Coarse-grained, well-foliated biotite-garnet-quartz-plagioclase-schist w/graphitic sulfide horizons and interbedded w/amphibolite. Numerous undeformed pink, leucocratic granite dikes cut the schist.



RUSK CO. DEPARTMENT OF TRANSPORTATION STATE OF TEXAS

TOWNSHIP NUMBERS

1	2	3	4	5	6	7	8	9	10	11	12	13	14	15	16
17	18	19	20	21	22	23	24	25	26	27	28	29	30	31	32



CIVIL TOWNS

Big Bend	Wilkinson	Strickland	Wilkerson	Strickland	Wilkerson	Strickland	Wilkerson	Strickland	Wilkerson	Strickland	Wilkerson	Strickland	Wilkerson	Strickland	Wilkerson
Big Bend	Wilkinson	Strickland	Wilkerson	Strickland	Wilkerson	Strickland	Wilkerson	Strickland	Wilkerson	Strickland	Wilkerson	Strickland	Wilkerson	Strickland	Wilkerson

CHIPPENAW CO.
R-5-B
Town of Big Bend
R-5-B

CHIPPENAW CO.
R-5-B
Town of Big Bend
R-5-B

CHIPPENAW CO.
R-5-B
Town of Big Bend
R-5-B

CHIPPENAW CO.
R-5-B
Town of Big Bend
R-5-B

CHIPPENAW CO.
R-5-B
Town of Big Bend
R-5-B

CHIPPENAW CO.
R-5-B
Town of Big Bend
R-5-B

CHIPPENAW CO.
R-5-B
Town of Big Bend
R-5-B

RUSK COUNTY

<u>Core Location</u>	<u>Lithology</u>
FL-1 W1/4 corner, Sec. 25, T. 33N., R8W.	191'-497' Mainly a highly graphitic argillite w/interbeds of bedded tuff or metagraywacke. Some zones are coarse felsic tuff breccia, others are conglomeratic. Sericite is dominant, but some zones are chlorite-actinolite. Locally garnetiferous.
GS-1 SE4NE4, Sec. 30, T. 36N., R7W.	20'-200' Highly foliated chlorite-actinolite-epidote schist w/ 20% pyrite. Mainly mafic tuff w/clasts to 3 cm. 200'- Sericite-chlorite schist w/crenulated cleavage and abundant pyrite cubes. Volcanic clasts to 3 cm are sericitic; matrix is more chloritic.
GS-2 NW4NE4, Sec. 30, T. 36N., R7W.	Greenschist grade intermediate/mafic tuffs and breccia w/pyrite common.
GS-3 SE4NE4, Sec. 30, T. 36N., R7W.	Greenschist grade intermediate/mafic tuffs and breccias w/pyrite common.
GS-9 NE4SW4, Sec. 30, T. 36N., R7W.	30'-640' Greenschist grade, well-foliated interbedded felsic and mafic tuffs w/cubes and thin seams of pyrite.
HT-1 NW4NW4, Sec. 30, T. 34N., R6W.	103'-165' Fine- to medium-grained pink granite, locally granophyric and w/cataclastic foliation. 165'-172' Metagraywacke. 172'-220' Well-foliated granitic gneiss. 224'-235' Metagraywacke w/blue quartz eyes. 240'-265' Well foliated granite. 265'-320' Quartz-eye schist and biotite schist. 320'-395' Banded granitic gneiss. 395'-764' Gray quartz monzonite w/some foliation.

HT-2 NW4NW4, Sec. 20, T. 34N., R6W.	243'-360' Greenschist facies, well-foliated intermediate/felsic crystal-lithic tuff. 360'-945' Foliated felsic tuff w/abundant blue quartz eyes. 945'-966' Highly sheared granite (?).
HT-3 NW4NW4, Sec. 20, T. 34N., R6W.	97'- Non-foliated medium to coarse grained, pink to gray biotite-quartz monzonite. (Appears to be post-tectonic).
HT-4 NW4SE4, Sec. 19, T. 34N., R6W	65'-100' Non-foliated medium- to coarse-grained biotite quartz monzonite.
HT-5 SW4SE4, Sec. 19, T. 34N., R6W	Non-foliated quartz monzonite as in HT-3 and HT-4
HT-6 NW4NE4, Sec. 30, T. 34N., R6W.	Non-foliated quartz monzonite as above. (Post tectonic pluton).
HT-7 SE4NE4, Sec. 30, T. 34N., R6W.	56'-105' Cambrian sandstone. 105'-220' Weathered, foliated andesitic tuff. 220'-257' Foliated blue quartz-feldspar porphyry.
LE-1 Center, Sec. 36, T. 35N., R6W.	160'-175' Non-foliated quartz-plagioclase. porphyry. 175'-414' Interlayered blue quartz-plagioclase porphyry and medium- to fine-grained quartz diorite.
LE-2 SW4NW4, Sec. 1, T. 34N., R6W.	252'-652' Fine-grained chlorite-sericite, porphyritic andesitic/dacitic tuff w/flattened clasts and good foliation.
LE-3 NW4NW4, Sec. 12, T. 34N., R6W.	170'-635' Greenschist facies, strongly foliated crystal-lithic andesitic tuff w/flattened clasts. (Rock appears to be altered to sericite-chlorite.)
LE-4 NW4SW4, Sec. 12, T. 34N., R6W.	111'-641' Greenschist facies, chlorite-sericite foliated crystal-lithic andesitic tuff w/minor disseminated pyrite.

LH-1 SW4SW4, Sec. 3, T. 35N., R6W.	61'-126' Laminated quartz-actinolite-biotite-chlorite schist. 126'-390' Quartz-magnetite-grunerite or quartz-hematite iron-formation w/actinolitic interbeds. 390'-402' Unmetamorphosed diabase dike.
LH-2 SE4SE4, Sec. 4, T. 35N., R6W.	34'-140' Laminated, banded gneiss/schist w/chlorite-biotite-quartz-feldspar-garnet mineralogy. 140'-310' Quartz-magnetite-grunerite iron-formation w/much interbedded quartz-actinolite-biotite-feldspar-schist. Amphiboles are very lineated. (tuffaceous iron-formation)
MC-1 NW4SE4, Sec. 11, T. 34N., R4W.	70'-280' Serpentinized peridotite-dunite w/oxidized, red serpentine. Well-preserved primary texture, although olivine is mostly serpentinized. At 230' is coarse amphibole after pyroxene (?). Relict olivine appears near the bottom of the hole.
SF-1 NE4SW4, Sec. 5, T. 33N., R6W.	91'-595' Greenschist facies highly foliated quartz-sericite schist derived from felsic tuff. Clasts to 7-10 cm are very flattened. Some interbedded metagraywacke. 595'-615' Siliceous, graphitic, sulfide-bearing felsic tuff.
SH-2 NW4SE4, Sec. 16, T. 33N., R6W.	90'-705' Fine grained, well-foliated sericite-quartz-feldspar schist derived from felsic tuff. Variable concentration of disseminated pyrite. Some zones contains flattened clasts.
SH-9 NW4SE4, Sec. 16, T. 33N., R6W	100'-470' Greenschist facies, fine-grained sericitic schist derived from felsic tuff. Some zones are quartz-eye tuffs, others are crystal-lithic

	lapilli tuffs. 470'-740' Tuff is more chloritic w/clasts to 7-10 cm. (andesitic?). 740'-1160' Tuff w/felsic clasts in more chloritic matrix. Some zones porphyritic.
SL-1 NE4SE4, Sec.17, T.35N., R6W.	184'-226' Fine-grained, green metadiabase. 226'-233' Very fine-grained, pinkish gray, strongly lineated, siliceous rock. 233'-304 Quartz-feldspar-biotite-pyrrhotite schist (metagraywacke?) 304'-313' Strongly lineated, fine-grained actinolitic rock w/isoclines, 313'-357' Sheared actinolitic metagabbro. 357'-445' Sheared, fine grained metabasalt w/siliceous sulfide-bearing zones.
SL-3 NE4SE4, Sec.18, T.35N., R6W.	113'-920' Alternating zones about 100' thick of actinolitic schist, commonly well-lineated in zones, and granophyric medium to coarse grained quartz-microcline-muscovite granite or quartz monzonite.
SL-4 NW4SE4, Sec.17, T.35N., R6W.	345'-565' Alternating zones of strongly lineated greenschist facies (chlorite-actinolite-epidote) metabasalt and quartz-biotite-feldspar metagraywacke w/pyrrhotite and chalcopyrite. Bottom of hole is foliated felsic feldspar-blue quartz. crystal tuff.
SL-5 NE4SW4, Sec.17, T.35N., R6W.	112'-397' Well-foliated and lineated biotite-quartz-feldspar metagraywacke (?) w/much very fine-grained gray to pink siliceous, streaky mylonite. 397'-478' Streaky, lineated, banded actinolitic-biotitic metabasalt (?).
SL-6 NE4SW4, Sec.17, T.35N., R6W,	112'-1202' Mainly a foliated, lineated metadiabase w/zones of unmetamorphosed diabase. These

	rocks cut a foliated greenschist grade felsic tuff w/blue quartz eyes and clasts to 3 cm.
T-7-1 NW4NW4, Sec.17, T.35N., R6W	48'-295' Well-foliated, layered muscovite-biotite schist with some chloritic layers. (metagraywacke)
W-1 SE4SE4, Sec.9, T.34N., R8W.	86'-137' Cambrian sandstone 137'-359' Highly foliated, kaolinized, sericitic pyritic white, altered felsic (?) volcanic. 359'-439' Unmetamorphosed diabase.
W-2 SE4NE4, Sec.16, T.34N., R8W.	125'-170' Well-foliated, fine-grained, white quartz-sericite-kaolinite schist w/quartz eyes and pyrite cubes (altered felsic volcanic).
W-3 SE4NE4, Sec.16, T.34N., R8W.	112'-142' Cambrian sandstone 142'-393' Well-foliated white quartz-sericite-kaolinite rock w/hematite casts after pyrite. Below 223' there is less kaolinite and more fine grained chloritic layers and pyrite. Quartz eyes are present suggesting volcanic rock.
11A-1 NW4NW4, Sec.27, T.34N., R6W.	105'-605' Non-foliated, fresh, fine-grained, massive, plagioclase-phyric felsic volcanic. 605'-630' Graphitic argillite. 630'-646' Tuff breccia w/felsic clasts in graphitic matrix. 646'-737' Interbedded graphitic argillite & felsic tuff. 737'-794' Welded felsic tuff. 794'-812' Porphyritic andesite flow. 812'-816' Welded (?) felsic tuff.
11C-1 NE4SW4, Sec.1, T.33N., R7W.	147'-228' Felsic crystal tuff, w/very graphitic quartz veins at 203'. 228'-397' Fresh, unmetamorphosed diabase dike w/altered margins. 397'-56' Black carbonaceous pyritic argillite. 556'-563' Coarse

	graywacke w/felsic volcanic clasts. 563'-612' Fine black to gray laminated argillite. 612'-641' Felsic crystal-lithic tuff quartz eyes.
14-1 SE4SE4, Sec. 21, T. 34N., R6W.	203'-254' Non-foliated quartz-feldspar crystal tuff. 254'-262' Black carbonaceous argillite. 262'-269' Serpentine w/slickensides. 269'-390' Fresh unmetamorphosed diabase. 390'-470' Black graphitic argillite, brecciated near diabase. 470'-479' Fresh diabase.
14-2 NW4SW4, Sec. 22, T. 34N., R6W.	Subgreenschist facies black argillite and felsic tuff cut by fresh, unmetamorphosed diabase dike (very similar to 14-1)
19-1 SE4NE4, Sec. 16, T. 34N., R6W.	129'-233' Fine-grained, foliated greenschist grade crystal-lithic andesitic tuff. 233'-600' Strongly foliated sericitic felsic tuff, some zones w/blue quartz eyes. Fragments flattened. Minor pyrite in some zones.
19-2 NE4NE4, Sec. 16, T. 34N., R6W.	163'-650' Foliated sericitic quartz eye tuff w/chloritic clots in matrix. 650'-801' Foliated actinolite-chlorite-epidote schist. 801'-1004' Foliated sericitic quartz-feldspar porphyry and tuff.
39-1 NW4NE4, Sec. 14, T. 33N., R7W.	171'-433' Fine grained, gray, porphyritic, unmetamorphosed diabase w/sheared margin. 433'-681' Very fine grained graphitic (?) pyritic argillite w/weal cleavage interbedded w/coarse graywacke. Local slumps.
39-2 NE4NW4, Sec. 14, T. 33N., R7W.	180'-243' Sericitic quartz-eye tuff or porphyry. 243'-734' Black graphitic argillite w/scattered pyritic layers interbedded w/thin felsic tuffs and coarse-grained graywacke.

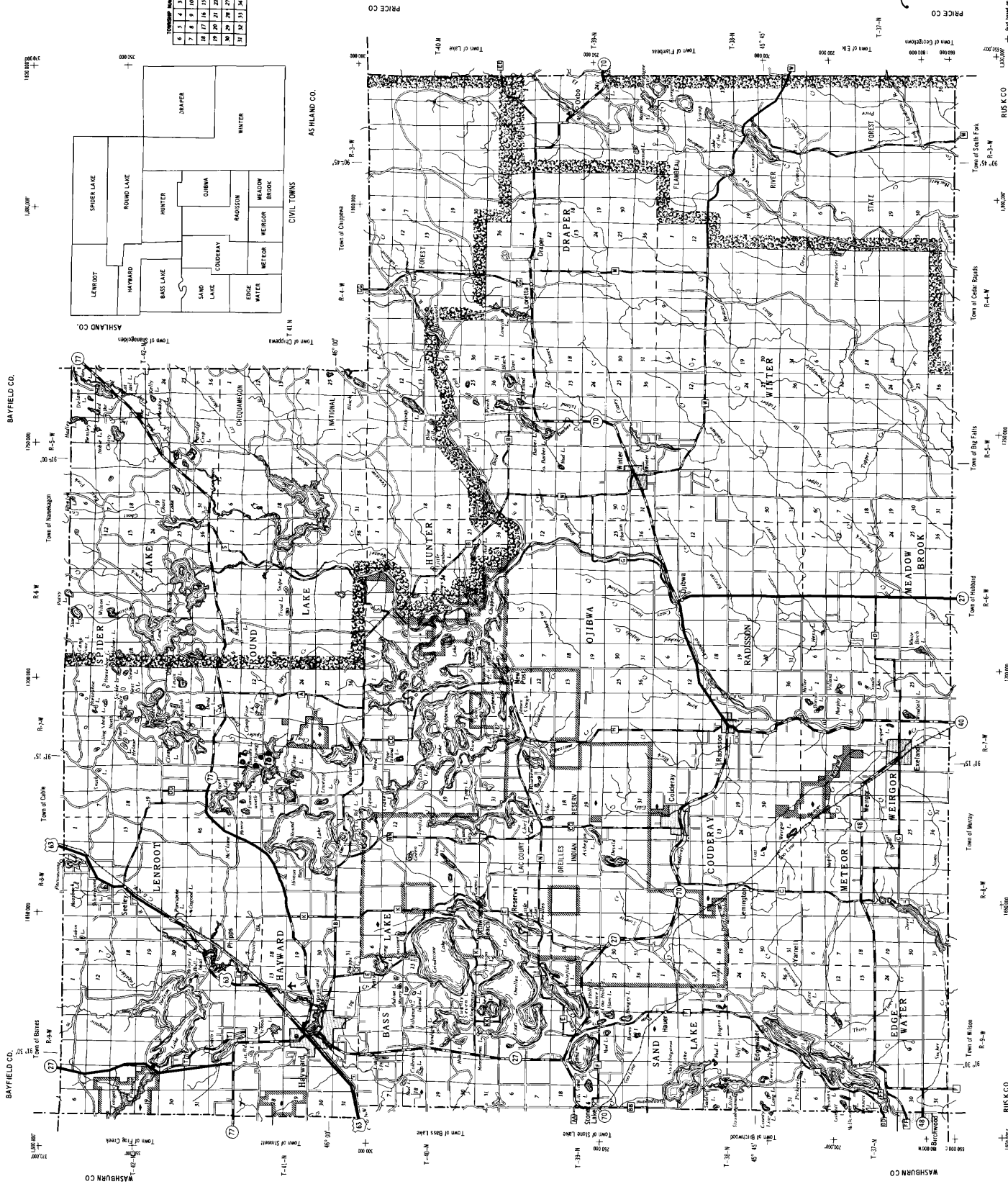


WILEY'S HIGHWAY
STATE HIGHWAY 123
LOCAL ROAD
OTHER ROAD
TOTAL FOR COUNTY 1483

POPULATION	1970	1980	1990	2000	2010
1	1	1	1	1	1
2	2	2	2	2	2
3	3	3	3	3	3
4	4	4	4	4	4
5	5	5	5	5	5
6	6	6	6	6	6
7	7	7	7	7	7
8	8	8	8	8	8
9	9	9	9	9	9
10	10	10	10	10	10
11	11	11	11	11	11
12	12	12	12	12	12
13	13	13	13	13	13
14	14	14	14	14	14
15	15	15	15	15	15
16	16	16	16	16	16
17	17	17	17	17	17
18	18	18	18	18	18
19	19	19	19	19	19
20	20	20	20	20	20
21	21	21	21	21	21
22	22	22	22	22	22
23	23	23	23	23	23
24	24	24	24	24	24
25	25	25	25	25	25
26	26	26	26	26	26
27	27	27	27	27	27
28	28	28	28	28	28
29	29	29	29	29	29
30	30	30	30	30	30
31	31	31	31	31	31
32	32	32	32	32	32
33	33	33	33	33	33
34	34	34	34	34	34
35	35	35	35	35	35
36	36	36	36	36	36
37	37	37	37	37	37
38	38	38	38	38	38
39	39	39	39	39	39
40	40	40	40	40	40
41	41	41	41	41	41
42	42	42	42	42	42
43	43	43	43	43	43
44	44	44	44	44	44
45	45	45	45	45	45
46	46	46	46	46	46
47	47	47	47	47	47
48	48	48	48	48	48
49	49	49	49	49	49
50	50	50	50	50	50
51	51	51	51	51	51
52	52	52	52	52	52
53	53	53	53	53	53
54	54	54	54	54	54
55	55	55	55	55	55
56	56	56	56	56	56
57	57	57	57	57	57
58	58	58	58	58	58
59	59	59	59	59	59
60	60	60	60	60	60
61	61	61	61	61	61
62	62	62	62	62	62
63	63	63	63	63	63
64	64	64	64	64	64
65	65	65	65	65	65
66	66	66	66	66	66
67	67	67	67	67	67
68	68	68	68	68	68
69	69	69	69	69	69
70	70	70	70	70	70
71	71	71	71	71	71
72	72	72	72	72	72
73	73	73	73	73	73
74	74	74	74	74	74
75	75	75	75	75	75
76	76	76	76	76	76
77	77	77	77	77	77
78	78	78	78	78	78
79	79	79	79	79	79
80	80	80	80	80	80
81	81	81	81	81	81
82	82	82	82	82	82
83	83	83	83	83	83
84	84	84	84	84	84
85	85	85	85	85	85
86	86	86	86	86	86
87	87	87	87	87	87
88	88	88	88	88	88
89	89	89	89	89	89
90	90	90	90	90	90
91	91	91	91	91	91
92	92	92	92	92	92
93	93	93	93	93	93
94	94	94	94	94	94
95	95	95	95	95	95
96	96	96	96	96	96
97	97	97	97	97	97
98	98	98	98	98	98
99	99	99	99	99	99
100	100	100	100	100	100

123.34 mi
123.34 mi
123.34 mi

SAWYER CO.
DEPARTMENT OF TRANSPORTATION
DIVISION OF HIGHWAYS
STATE OFFICE BUILDING
MILWAUKEE, WISCONSIN
SCALE 1" = 1 MILE
JAN. 1976
Copyright © 1976 by Sawyer Co.
Based on Aerial Photographs
Grid based on Wisconsin coordinate system, with corner points

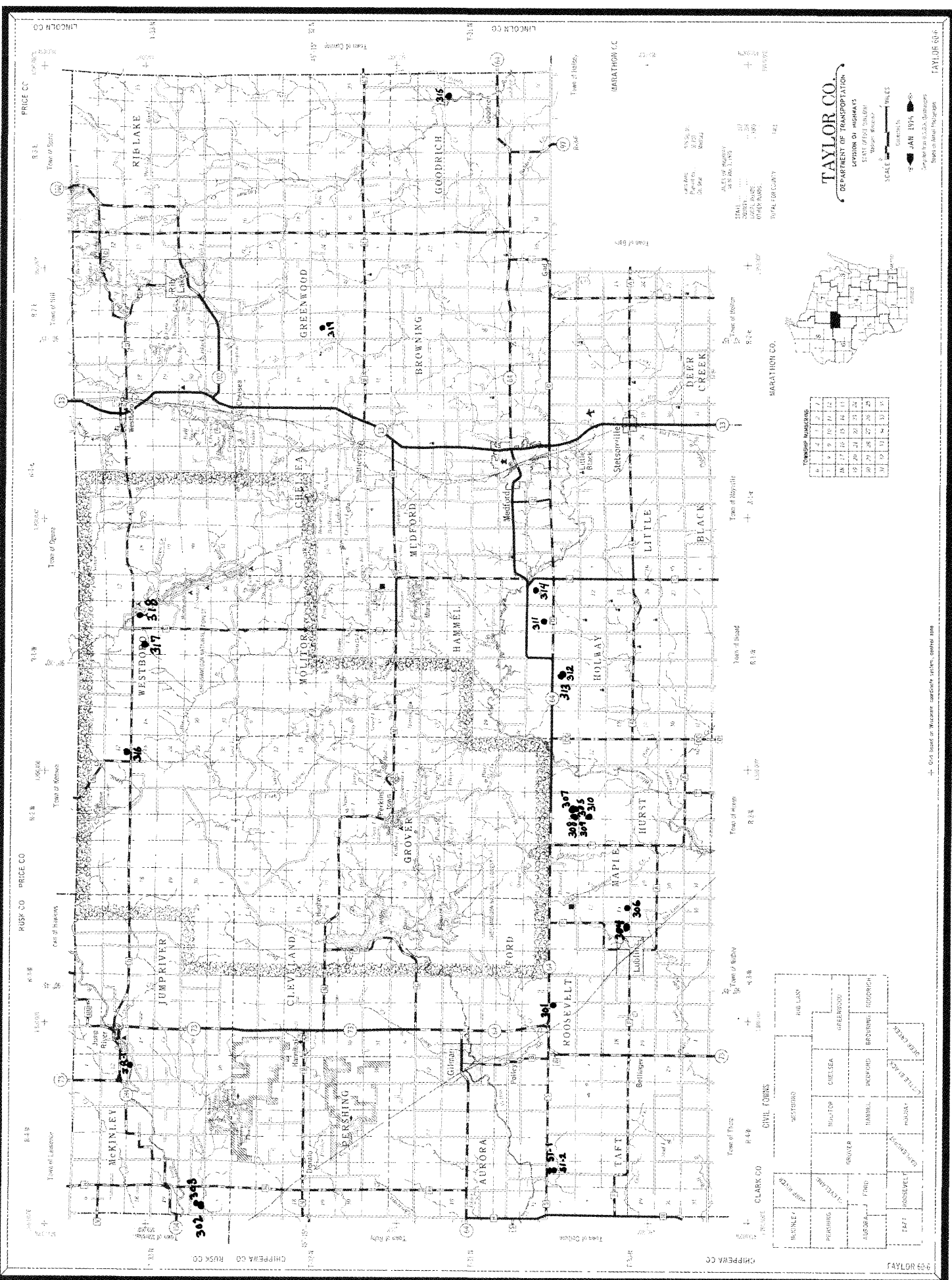


SAWYER COUNTY

Core Location

Lithology

SW-107 NWNWSW4, Sec.15, T.41N., R7W.	70'-250'. Highly contorted migmatitic gneiss and amphibolite with dikes of pink leucocratic granite with weak cataclastic (?) foliation.
SW-106 Center, SE4SW4, Sec.15, T.41N., R7W.	69'-250'. Massive diorite (hornblende and pink feldspar) cut by basaltic dikes. At 141' core enters pink biotitic granitic gneiss.



TAYLOR COUNTY

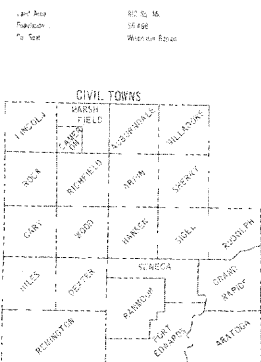
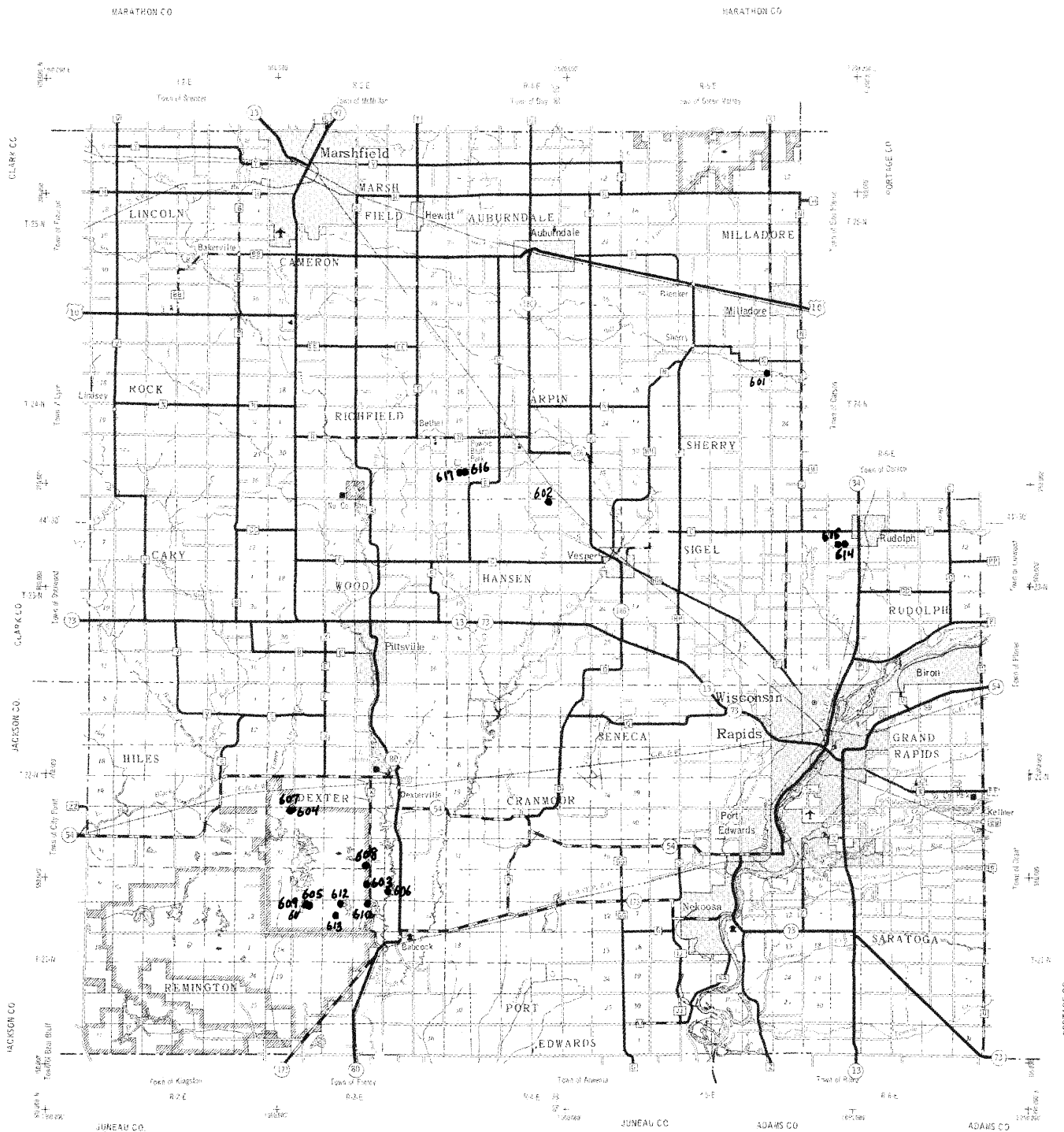
- TA-301 NE4NE4,Sec.5,T.30N.,R03W. 120'-446' Greenschist facies mafic/intermediate tuff with lapilli size fragments and a carbonate- rich matrix. Generally well-bedded w/well-preserved primary features.
- TA-302 SE4SW4,Sec.30,T.33N.,R4W. 130'-600' Greenschist facies, bedded, intermediate crystal-lithic lapilli tuff w/interbedded tuffaceous graywacke. Some zones have almost no foliation and equant clasts. Other zones are highly foliated and slickensided w/very flattened clasts and phenocrysts. 600'-628' Sheared, slickensided, unmetamorphosed diabase dike. 628'-692' Foliated, crenulated, graphitic pyritic graywacke and slate.
- TA-303 NE4SW4,Sec.30,T.33N.,R4W. 185-276' Greenschist facies, vaguely foliated and layered mafic tuff interbedded w/tuffaceous graywacke. 276'-426' Highly foliated slickensided zone. 420'-455' Highly sheared graphitic zone. 455'-597' Interbedded felsic (sericitic) and intermediate/mafic tuff w/flattened clasts.
- TA-304 SE4SE4SE4,Sec.14,T.30N.,R03W.89'-220' Very weathered, greenschist facies metagraywacke and mafic tuff w/pyrite. 220'-704' Bedded intermediate tuff w/considerable graphitic-pyrrhotitic matrix to clasts. Below 530' the core is finer grained and more prominently layered.
- TA-305 NE4SE4SW4,Sec.3,T.30N.,R02W. 104'-524' Well-foliated, chloritic bedded tuff interbedded w/volcanogenic graywacke w/scattered sulfide-bearing zones. Numerous small

- scale isoclinal folds. Well-preserved cross-bedding.
- TA-306 SW4SW4SE4, Sec. 13, T. 30N., R3W. 90'-503' Greenschist facies chloritic metagraywacke w/well-preserved primary features. Thin zones have complex folds. Graphitic zones. 375'-390' Garnetiferous zone.
- TA-307 SE4SW4, Sec. 3, T. 30N., R2W. 80'-274' Well-bedded greenschist facies metagraywacke. 274'-382' Unmetamorphosed diabase dike. 232'-487' Greenschist facies, chloritic metagraywacke w/minor sulfide zone at 390'-398'.
- TA-308 SW4SW4, Sec. 3, T. 30N., R2W. 79'-286' Greenschist facies turbidites w/some layers conglomeratic, some sandy, others graphitic slate. 286'-390' Unmetamorphosed diabase dike w/good chilled margins. 390'-473' Greenschist facies metagraywacke w/good graded bedding.
- TA-309 SE4SW4SW4, Sec. 3, T. 30N., R2W. 95'-508' Greenschist facies metagraywacke with numerous thin tightly folded horizons (slumps?) Some deformed zones are 20' thick and have crenulated cleavage.
- TA-310 NW4SW4NW4, Sec. 10, T. 30N., R02W. 71'-603' Greenschist facies, well-bedded metagraywacke interbedded w/intermediate tuff. Graphitic sulfidic tuff at 569'-587'.
- TA-311 SE4NE4SW4, Sec. 35, T. 31N., R01W. 135'-466' Bedded, chlorite-epidote rich tuff with volcanic clasts to 3 cm preserved in epidote. Graphitic sulfidic layers at 329'-340' and 360'-376'. Mainly a greenschist facies mafic bedded tuff.
- TA-312 SE4NE4NW4, Sec. 4, T. 30N., R1W. 151'-485' Greenschist facies (chlorite/actinolite) interbedded mafic/intermediate tuff and metagraywacke. Small

garnets are present in
sedimentary layers.

- TA-313 SE4NW4NW4, Sec. 4, T. 30N., R1W. 133'-735' Greenschist facies metagraywacke w/interbedded intermediate/mafic tuffs w/lapilli size clasts. Graphitic zones are 2' to 4' thick.
- TA-314 SW4SW4NE4, Sec. 36, T. 31N., R01W. 93'-140' Massive, fine-grained, non-foliated greenschist facies basaltic greenstone. 140'-180' Intermediate, bedded tuff w/very flattened clasts. Some zones have graphitic-sulfidic matrix to clasts. 180'-300' Diabase dike. 300'-400' Bedded felsic tuff, becoming coarser downward. 400'-521' Fine-grained, bedded andesitic tuff.
- TA-315 NW4NW4, Sec. 13, T. 31N., R3E. 0'-297' Well-foliated and layered, coarse-grained garnetiferous biotite schist. (Metagraywacke).
- TA-316 SE4NW4, Sec. 15, T. 33N., R1W. 213'-365' Highly-foliated, greenschist facies metagraywacke, with thick bedding. Fine layers are excellent phyllite, some with considerable graphite.
- TA-317 SE4SW4, Sec. 12, T. 33N., R1W. 139'-310' Greenschist-facies felsic tuff w/good foliation and flattened clasts, and some interbedded graywacke. 310'-318' Highly sheared, slickensided zone w/graphite. 318'-463' Moderately foliated chloritic metagraywacke.
- TA-318 Lot 11, Sec. 7, T. 33N., R1E. 200'-412' Greenschist facies, andesitic volcanic breccia w/somewhat foliated and flattened fragments to 10 cm. 412'-455' Graphitic, pyrrhotite-pyrite-chalcopyrite zone. 455'-472' Graywacke argillite w/excellent graded bedding. 472'-500' Andesitic lapilli tuff

		w/flattened fragments. 500'-505' Metagraywacke. 505'-523' Massive metabasaltic tuff or flow, w/plagioclase and pyroxene (now hornblende) phenocrysts.
TA-319	SE4NW4, Sec. 21, T. 32N., R2E.	160'-426' Fine-grained, turbiditic, chlorite-actinolite-rich metagraywacke. Minor sulfides disseminated throughout. Carbonate veins are common.
JR-1	NW4NE4, Sec. 13, T. 33N., R4W.	151'-280' Very fine-grained, well-foliated chlorite-actinolite-epidote schist (possible tuff). Local folded foliation. 280'-423' Very fine-grained sericitic felsic tuff w/minor pyrite-chalcopryrite.
SI-1	NW4NE4, Sec. 5, T. 30N., R4W.	137'-438' Quartz-biotite-chlorite-plagioclase-garnet metagraywacke-slate. Minor pyrrhotite-chalcopryrite along foliation. Some very siliceous zones.
SI-2	NW4NE4, Sec. 5, T. 30N., R4W.	120'-300' Highly sheared quartz-sericite schist w/chlorite-epidote zones and numerous quartz stringers. 300'-350' Foliated mafic volcanic. 350'-450' Well-foliated quartz-biotite-feldspar-garnet metagraywacke.



TOWNSHIP NUMBERING

1	2	3	4	5	6	7	8	9	10	11	12	13	14	15	16	17	18	19	20	21	22	23	24	25	26	27	28	29	30	31	32	33	34	35	36	37	38	39	40	41	42	43	44	45	46	47	48	49	50	51	52	53	54	55	56	57	58	59	60	61	62	63	64	65	66	67	68	69	70	71	72	73	74	75	76	77	78	79	80	81	82	83	84	85	86	87	88	89	90	91	92	93	94	95	96	97	98	99	100	101	102	103	104	105	106	107	108	109	110	111	112	113	114	115	116	117	118	119	120	121	122	123	124	125	126	127	128	129	130	131	132	133	134	135	136	137	138	139	140	141	142	143	144	145	146	147	148	149	150	151	152	153	154	155	156	157	158	159	160	161	162	163	164	165	166	167	168	169	170	171	172	173	174	175	176	177	178	179	180	181	182	183	184	185	186	187	188	189	190	191	192	193	194	195	196	197	198	199	200	201	202	203	204	205	206	207	208	209	210	211	212	213	214	215	216	217	218	219	220	221	222	223	224	225	226	227	228	229	230	231	232	233	234	235	236	237	238	239	240	241	242	243	244	245	246	247	248	249	250	251	252	253	254	255	256	257	258	259	260	261	262	263	264	265	266	267	268	269	270	271	272	273	274	275	276	277	278	279	280	281	282	283	284	285	286	287	288	289	290	291	292	293	294	295	296	297	298	299	300	301	302	303	304	305	306	307	308	309	310	311	312	313	314	315	316	317	318	319	320	321	322	323	324	325	326	327	328	329	330	331	332	333	334	335	336	337	338	339	340	341	342	343	344	345	346	347	348	349	350	351	352	353	354	355	356	357	358	359	360	361	362	363	364	365	366	367	368	369	370	371	372	373	374	375	376	377	378	379	380	381	382	383	384	385	386	387	388	389	390	391	392	393	394	395	396	397	398	399	400	401	402	403	404	405	406	407	408	409	410	411	412	413	414	415	416	417	418	419	420	421	422	423	424	425	426	427	428	429	430	431	432	433	434	435	436	437	438	439	440	441	442	443	444	445	446	447	448	449	450	451	452	453	454	455	456	457	458	459	460	461	462	463	464	465	466	467	468	469	470	471	472	473	474	475	476	477	478	479	480	481	482	483	484	485	486	487	488	489	490	491	492	493	494	495	496	497	498	499	500	501	502	503	504	505	506	507	508	509	510	511	512	513	514	515	516	517	518	519	520	521	522	523	524	525	526	527	528	529	530	531	532	533	534	535	536	537	538	539	540	541	542	543	544	545	546	547	548	549	550	551	552	553	554	555	556	557	558	559	560	561	562	563	564	565	566	567	568	569	570	571	572	573	574	575	576	577	578	579	580	581	582	583	584	585	586	587	588	589	590	591	592	593	594	595	596	597	598	599	600	601	602	603	604	605	606	607	608	609	610	611	612	613	614	615	616	617	618	619	620	621	622	623	624	625	626	627	628	629	630	631	632	633	634	635	636	637	638	639	640	641	642	643	644	645	646	647	648	649	650	651	652	653	654	655	656	657	658	659	660	661	662	663	664	665	666	667	668	669	670	671	672	673	674	675	676	677	678	679	680	681	682	683	684	685	686	687	688	689	690	691	692	693	694	695	696	697	698	699	700	701	702	703	704	705	706	707	708	709	710	711	712	713	714	715	716	717	718	719	720	721	722	723	724	725	726	727	728	729	730	731	732	733	734	735	736	737	738	739	740	741	742	743	744	745	746	747	748	749	750	751	752	753	754	755	756	757	758	759	760	761	762	763	764	765	766	767	768	769	770	771	772	773	774	775	776	777	778	779	780	781	782	783	784	785	786	787	788	789	790	791	792	793	794	795	796	797	798	799	800	801	802	803	804	805	806	807	808	809	810	811	812	813	814	815	816	817	818	819	820	821	822	823	824	825	826	827	828	829	830	831	832	833	834	835	836	837	838	839	840	841	842	843	844	845	846	847	848	849	850	851	852	853	854	855	856	857	858	859	860	861	862	863	864	865	866	867	868	869	870	871	872	873	874	875	876	877	878	879	880	881	882	883	884	885	886	887	888	889	890	891	892	893	894	895	896	897	898	899	900	901	902	903	904	905	906	907	908	909	910	911	912	913	914	915	916	917	918	919	920	921	922	923	924	925	926	927	928	929	930	931	932	933	934	935	936	937	938	939	940	941	942	943	944	945	946	947	948	949	950	951	952	953	954	955	956	957	958	959	960	961	962	963	964	965	966	967	968	969	970	971	972	973	974	975	976	977	978	979	980	981	982	983	984	985	986	987	988	989	990	991	992	993	994	995	996	997	998	999	1000	1001	1002	1003	1004	1005	1006	1007	1008	1009	1010	1011	1012	1013	1014	1015	1016	1017	1018	1019	1020	1021	1022	1023	1024	1025	1026	1027	1028	1029	1030	1031	1032	1033	1034	1035	1036	1037	1038	1039	1040	1041	1042	1043	1044	1045	1046	1047	1048	1049	1050	1051	1052	1053	1054	1055	1056	1057	1058	1059	1060	1061	1062	1063	1064	1065	1066	1067	1068	1069	1070	1071	1072	1073	1074	1075	1076	1077	1078	1079	1080	1081	1082	1083	1084	1085	1086	1087	1088	1089	1090	1091	1092	1093	1094	1095	1096	1097	1098	1099	1100	1101	1102	1103	1104	1105	1106	1107	1108	1109	1110	1111	1112	1113	1114	1115	1116	1117	1118	1119	1120	1121	1122	1123	1124	1125	1126	1127	1128	1129	1130	1131	1132	1133	1134	1135	1136	1137	1138	1139	1140	1141	1142	1143	1144	1145	1146	1147	1148	1149	1150	1151	1152	1153	1154	1155	1156	1157	1158	1159	1160	1161	1162	1163	1164	1165	1166	1167	1168	1169	1170	1171	1172	1173	1174	1175	1176	1177	1178	1179	1180	1181	1182	1183	1184	1185	1186	1187	1188	1189	1190	1191	1192	1193	1194	1195	1196	1197	1198	1199	1200	1201	1202	1203	1204	1205	1206	1207	1208	1209	1210	1211	1212	1213	1214	1215	1216	1217	1218	1219	1220	1221	1222	1223	1224	1225	1226	1227	1228	1229	1230	1231	1232	1233	1234	1235	1236	1237	1238	1239	1240	1241	1242	1243	1244	1245	1246	1247	1248	1249	1250	1251	1252	1253	1254	1255	1256	1257	1258	1259	1260	1261	1262	1263	1264	1265	1266	1267	1268	1269	1270	1271	1272	1273	1274	1275	1276	1277	1278	1279	1280	1281	1282	1283	1284	1285	1286	1287	1288	1289	1290	1291	1292	1293	1294	1295	1296	1297	1298	1299	1300	1301	1302	1303	1304	1305	1306	1307	1308	1309	1310	1311	1312	1313	1314	1315	1316	1317	1318	1319	1320	1321	1322	1323	1324	1325	1326	1327	1328	1329	1330	1331	1332	1333	1334	1335	1336	1337	1338	1339	1340	1341	1342	1343	1344	1345	1346	1347	1348	1349	1350	1351	1352	1353	1354	1355	1356	1357	1358	1359	1360	1361	1362	1363	1364	1365	1366	1367	1368	1369	1370	1371	1372	1373	1374	1375	1376	1377	1378	1379	1380	1381	1382	1383	1384	1385	1386	1387	1388	1389	1390	1391	1392	1393	1394	1395	1396	1397	1398	1399	1400	1401	1402	1403	1404	1405	1406	1407	1408	1409	1410	1411	1412	1413	1414	1415	1416	1417	1418	1419	1420	1421	1422	1423	1424	1425	1426	1427	1428	1429	1430	1431	1432	1433	1434	1435	1436	1437	1438	1439	1440	1441	1442	1443	1444	1445	1446	1447	1448	1449	1450	1451	1452	1453	1454	1455	1456	1457	1458	1459	1460	1461	1462	1463	1464	1465	1466
---	---	---	---	---	---	---	---	---	----	----	----	----	----	----	----	----	----	----	----	----	----	----	----	----	----	----	----	----	----	----	----	----	----	----	----	----	----	----	----	----	----	----	----	----	----	----	----	----	----	----	----	----	----	----	----	----	----	----	----	----	----	----	----	----	----	----	----	----	----	----	----	----	----	----	----	----	----	----	----	----	----	----	----	----	----	----	----	----	----	----	----	----	----	----	----	----	----	----	-----	-----	-----	-----	-----	-----	-----	-----	-----	-----	-----	-----	-----	-----	-----	-----	-----	-----	-----	-----	-----	-----	-----	-----	-----	-----	-----	-----	-----	-----	-----	-----	-----	-----	-----	-----	-----	-----	-----	-----	-----	-----	-----	-----	-----	-----	-----	-----	-----	-----	-----	-----	-----	-----	-----	-----	-----	-----	-----	-----	-----	-----	-----	-----	-----	-----	-----	-----	-----	-----	-----	-----	-----	-----	-----	-----	-----	-----	-----	-----	-----	-----	-----	-----	-----	-----	-----	-----	-----	-----	-----	-----	-----	-----	-----	-----	-----	-----	-----	-----	-----	-----	-----	-----	-----	-----	-----	-----	-----	-----	-----	-----	-----	-----	-----	-----	-----	-----	-----	-----	-----	-----	-----	-----	-----	-----	-----	-----	-----	-----	-----	-----	-----	-----	-----	-----	-----	-----	-----	-----	-----	-----	-----	-----	-----	-----	-----	-----	-----	-----	-----	-----	-----	-----	-----	-----	-----	-----	-----	-----	-----	-----	-----	-----	-----	-----	-----	-----	-----	-----	-----	-----	-----	-----	-----	-----	-----	-----	-----	-----	-----	-----	-----	-----	-----	-----	-----	-----	-----	-----	-----	-----	-----	-----	-----	-----	-----	-----	-----	-----	-----	-----	-----	-----	-----	-----	-----	-----	-----	-----	-----	-----	-----	-----	-----	-----	-----	-----	-----	-----	-----	-----	-----	-----	-----	-----	-----	-----	-----	-----	-----	-----	-----	-----	-----	-----	-----	-----	-----	-----	-----	-----	-----	-----	-----	-----	-----	-----	-----	-----	-----	-----	-----	-----	-----	-----	-----	-----	-----	-----	-----	-----	-----	-----	-----	-----	-----	-----	-----	-----	-----	-----	-----	-----	-----	-----	-----	-----	-----	-----	-----	-----	-----	-----	-----	-----	-----	-----	-----	-----	-----	-----	-----	-----	-----	-----	-----	-----	-----	-----	-----	-----	-----	-----	-----	-----	-----	-----	-----	-----	-----	-----	-----	-----	-----	-----	-----	-----	-----	-----	-----	-----	-----	-----	-----	-----	-----	-----	-----	-----	-----	-----	-----	-----	-----	-----	-----	-----	-----	-----	-----	-----	-----	-----	-----	-----	-----	-----	-----	-----	-----	-----	-----	-----	-----	-----	-----	-----	-----	-----	-----	-----	-----	-----	-----	-----	-----	-----	-----	-----	-----	-----	-----	-----	-----	-----	-----	-----	-----	-----	-----	-----	-----	-----	-----	-----	-----	-----	-----	-----	-----	-----	-----	-----	-----	-----	-----	-----	-----	-----	-----	-----	-----	-----	-----	-----	-----	-----	-----	-----	-----	-----	-----	-----	-----	-----	-----	-----	-----	-----	-----	-----	-----	-----	-----	-----	-----	-----	-----	-----	-----	-----	-----	-----	-----	-----	-----	-----	-----	-----	-----	-----	-----	-----	-----	-----	-----	-----	-----	-----	-----	-----	-----	-----	-----	-----	-----	-----	-----	-----	-----	-----	-----	-----	-----	-----	-----	-----	-----	-----	-----	-----	-----	-----	-----	-----	-----	-----	-----	-----	-----	-----	-----	-----	-----	-----	-----	-----	-----	-----	-----	-----	-----	-----	-----	-----	-----	-----	-----	-----	-----	-----	-----	-----	-----	-----	-----	-----	-----	-----	-----	-----	-----	-----	-----	-----	-----	-----	-----	-----	-----	-----	-----	-----	-----	-----	-----	-----	-----	-----	-----	-----	-----	-----	-----	-----	-----	-----	-----	-----	-----	-----	-----	-----	-----	-----	-----	-----	-----	-----	-----	-----	-----	-----	-----	-----	-----	-----	-----	-----	-----	-----	-----	-----	-----	-----	-----	-----	-----	-----	-----	-----	-----	-----	-----	-----	-----	-----	-----	-----	-----	-----	-----	-----	-----	-----	-----	-----	-----	-----	-----	-----	-----	-----	-----	-----	-----	-----	-----	-----	-----	-----	-----	-----	-----	-----	-----	-----	-----	-----	-----	-----	-----	-----	-----	-----	-----	-----	-----	-----	-----	-----	-----	-----	-----	-----	-----	-----	-----	-----	-----	-----	-----	-----	-----	-----	-----	-----	-----	-----	-----	-----	-----	-----	-----	-----	-----	-----	-----	-----	-----	-----	-----	-----	-----	-----	-----	-----	-----	-----	-----	-----	-----	-----	-----	-----	-----	-----	-----	-----	-----	-----	-----	-----	-----	-----	-----	-----	-----	-----	-----	-----	-----	-----	-----	-----	-----	-----	-----	-----	-----	-----	-----	-----	-----	-----	-----	-----	-----	-----	-----	-----	-----	-----	-----	-----	-----	-----	-----	-----	-----	-----	-----	-----	-----	-----	-----	-----	-----	-----	-----	-----	-----	-----	-----	-----	-----	-----	-----	-----	-----	-----	-----	-----	-----	-----	-----	-----	-----	-----	-----	-----	-----	-----	-----	-----	-----	-----	-----	-----	-----	-----	-----	-----	-----	-----	-----	-----	-----	-----	-----	-----	-----	-----	-----	-----	-----	-----	-----	-----	-----	-----	-----	-----	-----	-----	-----	-----	-----	-----	-----	-----	-----	-----	-----	-----	-----	-----	-----	-----	-----	-----	-----	-----	-----	-----	-----	-----	-----	-----	-----	-----	-----	-----	-----	-----	-----	-----	-----	-----	-----	-----	-----	-----	-----	-----	-----	-----	-----	-----	-----	-----	-----	-----	-----	-----	-----	-----	-----	-----	-----	-----	-----	-----	-----	-----	-----	-----	-----	-----	-----	-----	-----	-----	-----	-----	-----	-----	-----	-----	-----	-----	-----	-----	-----	-----	-----	-----	-----	-----	-----	-----	-----	-----	-----	-----	-----	-----	-----	-----	-----	-----	-----	-----	-----	-----	-----	-----	-----	-----	-----	-----	-----	-----	-----	-----	-----	-----	-----	-----	-----	-----	-----	-----	-----	-----	-----	-----	-----	-----	------	------	------	------	------	------	------	------	------	------	------	------	------	------	------	------	------	------	------	------	------	------	------	------	------	------	------	------	------	------	------	------	------	------	------	------	------	------	------	------	------	------	------	------	------	------	------	------	------	------	------	------	------	------	------	------	------	------	------	------	------	------	------	------	------	------	------	------	------	------	------	------	------	------	------	------	------	------	------	------	------	------	------	------	------	------	------	------	------	------	------	------	------	------	------	------	------	------	------	------	------	------	------	------	------	------	------	------	------	------	------	------	------	------	------	------	------	------	------	------	------	------	------	------	------	------	------	------	------	------	------	------	------	------	------	------	------	------	------	------	------	------	------	------	------	------	------	------	------	------	------	------	------	------	------	------	------	------	------	------	------	------	------	------	------	------	------	------	------	------	------	------	------	------	------	------	------	------	------	------	------	------	------	------	------	------	------	------	------	------	------	------	------	------	------	------	------	------	------	------	------	------	------	------	------	------	------	------	------	------	------	------	------	------	------	------	------	------	------	------	------	------	------	------	------	------	------	------	------	------	------	------	------	------	------	------	------	------	------	------	------	------	------	------	------	------	------	------	------	------	------	------	------	------	------	------	------	------	------	------	------	------	------	------	------	------	------	------	------	------	------	------	------	------	------	------	------	------	------	------	------	------	------	------	------	------	------	------	------	------	------	------	------	------	------	------	------	------	------	------	------	------	------	------	------	------	------	------	------	------	------	------	------	------	------	------	------	------	------	------	------	------	------	------	------	------	------	------	------	------	------	------	------	------	------	------	------	------	------	------	------	------	------	------	------	------	------	------	------	------	------	------	------	------	------	------	------	------	------	------	------	------	------	------	------	------	------	------	------	------	------	------	------	------	------	------	------	------	------	------	------	------	------	------	------	------	------	------	------	------	------	------	------	------	------	------	------	------	------	------	------	------	------	------	------	------	------	------	------	------	------	------	------	------	------	------	------	------	------	------	------	------	------	------	------	------	------	------	------	------	------	------	------	------	------	------	------	------	------	------	------	------	------	------	------	------	------	------	------	------	------	------	------	------	------	------	------	------	------	------	------	------	------	------	------	------	------

WOOD COUNTY

- WD-601 SE4SE4SE4, Sec. 11, T. 24N., R. 5E. 40'-65' Highly-foliated rock w/lensoidal granitic pods in a chloritic envelope (looks very sheared). 65'-275' Coarse felsic tuff w/foliated and flattened clasts to 5 cm in more chloritic matrix. Graphitic zones w/sulfides and silicified zones, some associated w/strongly chloritized zones.
- WD-602 NW4NE4NE4, Sec. 3, T. 23N., R. 4E. 30'-293' Interbedded mafic and felsic tuff with clasts to 5cm. Greenschist facies. Several graphitic, sulfide-bearing zones w/silicified zones. Bottom of hole is chloritic tuff w/10 cm fragments and abundant carbonate veining.
- WD-603 NE4SW4, Sec. 3, T. 21N., R. 3E. 108'-192' Mainly a thin bedded chlorite-sericite phyllite. Mainly a greenish color, but some zones are purplish.
- WD-604 NE4NE4, Sec. 30, T. 22N., R. 3E. 15'-68' Fine grained moderately foliated chlorite-actinolite-quartz schist with layering. Bedded mafic tuff or graywacke.
- WD-605 NW4NE4, Sec. 8, T. 21N., R. 3E. 43'-75' Highly weathered, oxidized chloritic saprolite. 75'-152' Coarse, well foliated chloritic-actinolitic greenstone interbedded w/thin mgt-cht I.F. 152'-167' Fine-grained oxidized pink granite. 167'-247' Mgt-cht I.F. lenses in chlorite-actinolite schist.
- WD-606 NW4SE4, Sec. 2, T. 21N., R. 3E. 13'-75' Highly weathered, oxidized fine-grained bedded rock. 75'-85' Fine grained black carbonaceous (not graphitic) argillite with weak foliation. 85'-114' Oxidized zones with pyritic, carbonaceous argillite.

- WD-607 NE4NE4, Sec. 30, T. 22N., R. 3E. 10'-68' Highly-weathered, oxidized laminated iron-formation. 68'-91' Well-bedded, strongly foliated, chlorite-actinolite schist. Probably a tuffaceous greenstone.
- WD-608 SE4SW4, Sec. 34, T. 22N., R. 3E. 40'-80' Highly weathered, foliated, chloritic schist. 80'-86' Fresh, foliated, flattened mafic tuff (chlorite-actinolite). 86'-102' Weathered well foliated tuffaceous greenstone. 102'-116' Somewhat foliated metadiabase. 116'-124' Coarse-grained mafic tuff.
- WD-609 NW4NE4, Sec. 8, T. 21N., R. 3E. 35'-102' Highly weathered, oxidized felsic/intermediate tuff. 102'-246' Interbedded felsic/intermediate tuff, highly foliated w/flattened clasts and coarse muscovite/chlorite and 1-2 meter beds of magnetite-chert iron-formation in lower part. 246'-276' Massive medium-grained pink granite w/chilled margins on lower contact. 276'-343' Interbedded mafic tuff and magnetite-chert iron-formation. 343'-347' Massive granite. 347'-557' Interbedded iron-formation, felsic and mafic tuff.
- WD-610 NE4NW4, Sec. 10, T. 21N., R. 3E. 60'-90' Highly weathered, oxidized, chloritic schist. 90'-197' Coarsely crystalline, well-foliated, actinolite-muscovite-quartz schist. Textures suggest andesitic meta-tuff.
- WD-611 NW4NE4, Sec. 8, T. 21N., R. 3E. 36'-131' Highly weathered and oxidized, well-foliated, coarse-grained chlorite-actinolite schist. 131'-341' Fine-grained homogenous pink granite w/zones of foliated, layered amphibolitic greenstone. 340'-441' Coarse muscovite-biotite schist w/abundant felsic "eyes"

- and layers of felsic gneiss, and foliated tonalite gneiss.
- WD-612 NW4NE4, Sec. 9, T. 21N., R. 3E. 30'-60' Cambrian sandstone 60'-70' Highly weathered, oxidized, coarse-grained, well-foliated chloritic schist. 70'-150' coarse grained, highly foliated, muscovite-quartz schist. Looks like felsic tuff w/little layering. 150'-170' Highly foliated chloritic schist. 170'-277' Magnetite-chert iron-formation w/thin interbeds of chlorite-actinolite schist.
- WD-613 SW4NW4, Sec. 9, T. 21N., R. 3E. 45'-147' Highly weathered, coarse-grained, foliated felsic tuff. 147'-210' Strongly foliated, flattened felsic "tuff" (or sheared granite) 210'-293' Interbedded mafic and felsic tuff. 293'-610' Banded magnetite-chert iron-formation with chlorite-actinolite schist zones.
- WD-614 SW4SW4NE4, Sec. 8, T. 23N., R. 6E. 29'-99' Serpentinite with numerous highly sheared horizons. Talcose patches in weathered zones. 99'-180' Bedded, foliated mafic tuff. 180'-310' Massively bedded mafic tuff w/graywacke interbeds. 310'-330' Highly foliated magnetitic serpentinite w/actinolite. 330'-420' Massive magnetitic serpentinite. 410'-596' Bedded mafic tuff w/graywacke interbeds.
- WD-615 SE4SE4NW4, Sec. 8, T. 23N., R. 6E. 20'-301' Serpentinite with numerous foliated and brecciated zones. Local concentrations of magnetite/chromite, and local carbonate. 301'-384' Bedded, fragmental mafic tuff w/some graywacke w/carbonate cemented breccias.
- WD-616 N2NE4, Sec. 31, T. 24N., R. 04E. 90'-212' Strongly foliated Intermediate/mafic tuff

interbedded siliceous zones.
 212'-235' Massive brecciated
 chert w/scattered layers of
 andesitic tuff. 235'-284' Mainly
 andesitic tuff w/scattered
 brecciated zones. 284'-290'
 Brecciated rehealed chert zone.
 290'-292' Graphite. 292'-320'
 Coarse felsic tuff w/5 cm clasts
 and silicified zones w/pyrite.
 320'-408' Cherty graphitic zone.
 (Appears to be a silicified tuff
 that was shattered and re-healed
 w/qtz) 408'-465' Very silicified
 graphitic felsic tuff.

WD-617 N2E1/4, Sec. 31, T. 24N., R04E. 40'-501' Alternating felsic tuff
 w/graphite and highly silicied,
 sulfide-bearing zones. Volcanic
 clasts to 8 cm. Cherty zones are
 commonly brecciated and re-
 healed (sinter?) w/pyrite-
 chalcopyrite-sphalerite and much
 associated graphite. Some zones
 are highly sericitized, others
 highly chloritic.