

Figure 1.--Composite potentiometric surface of the intermediate aquifer system

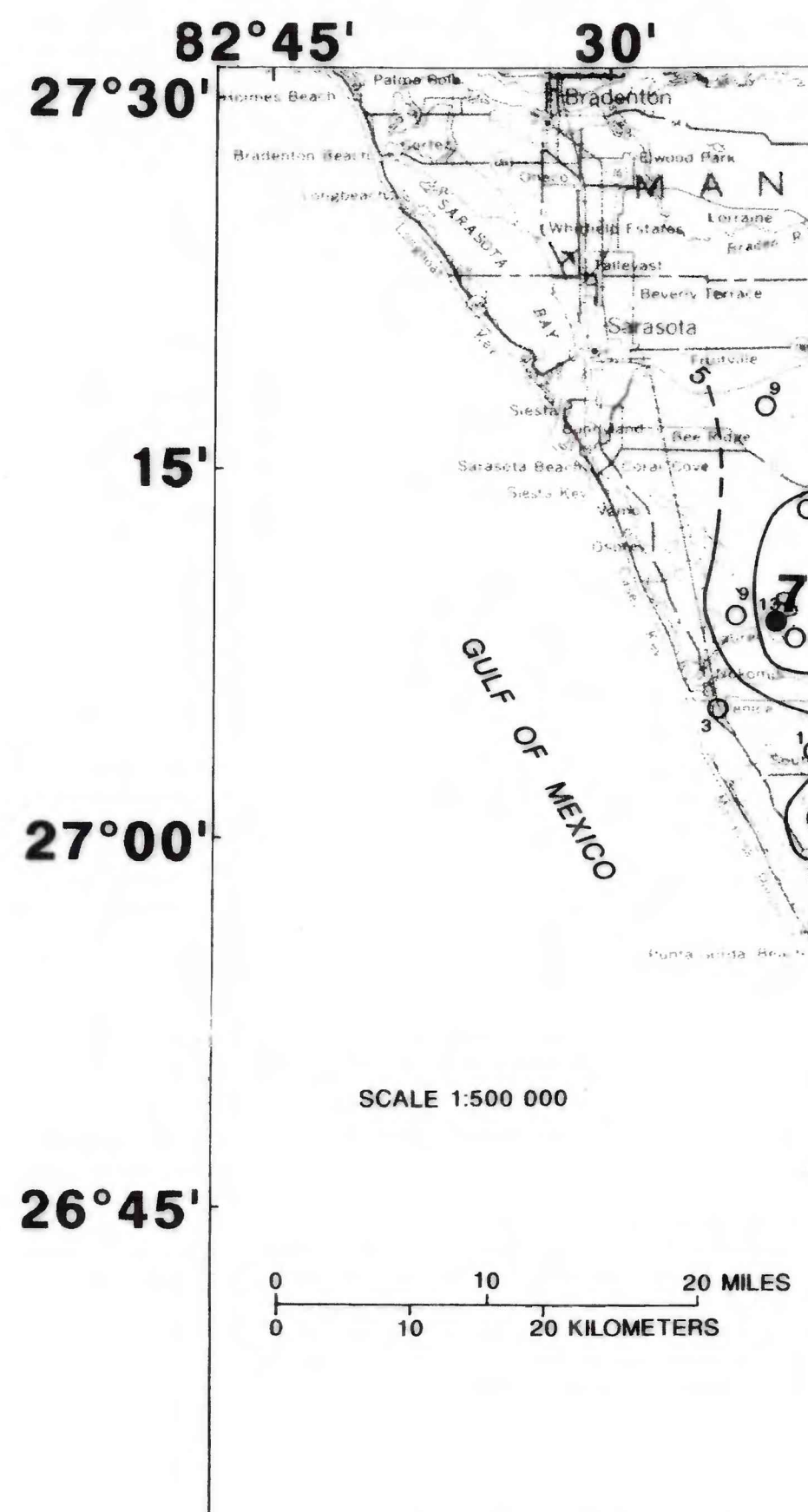
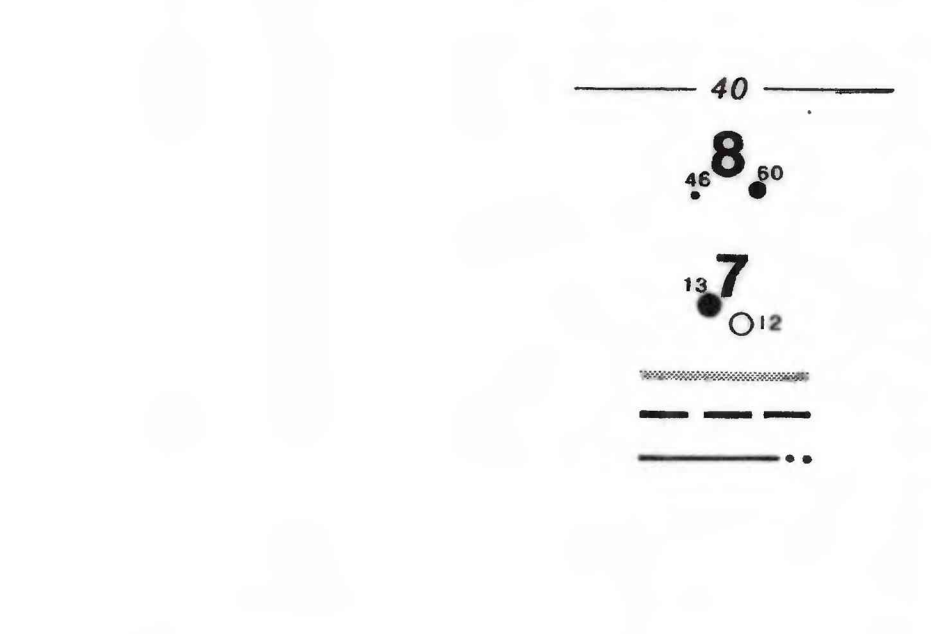
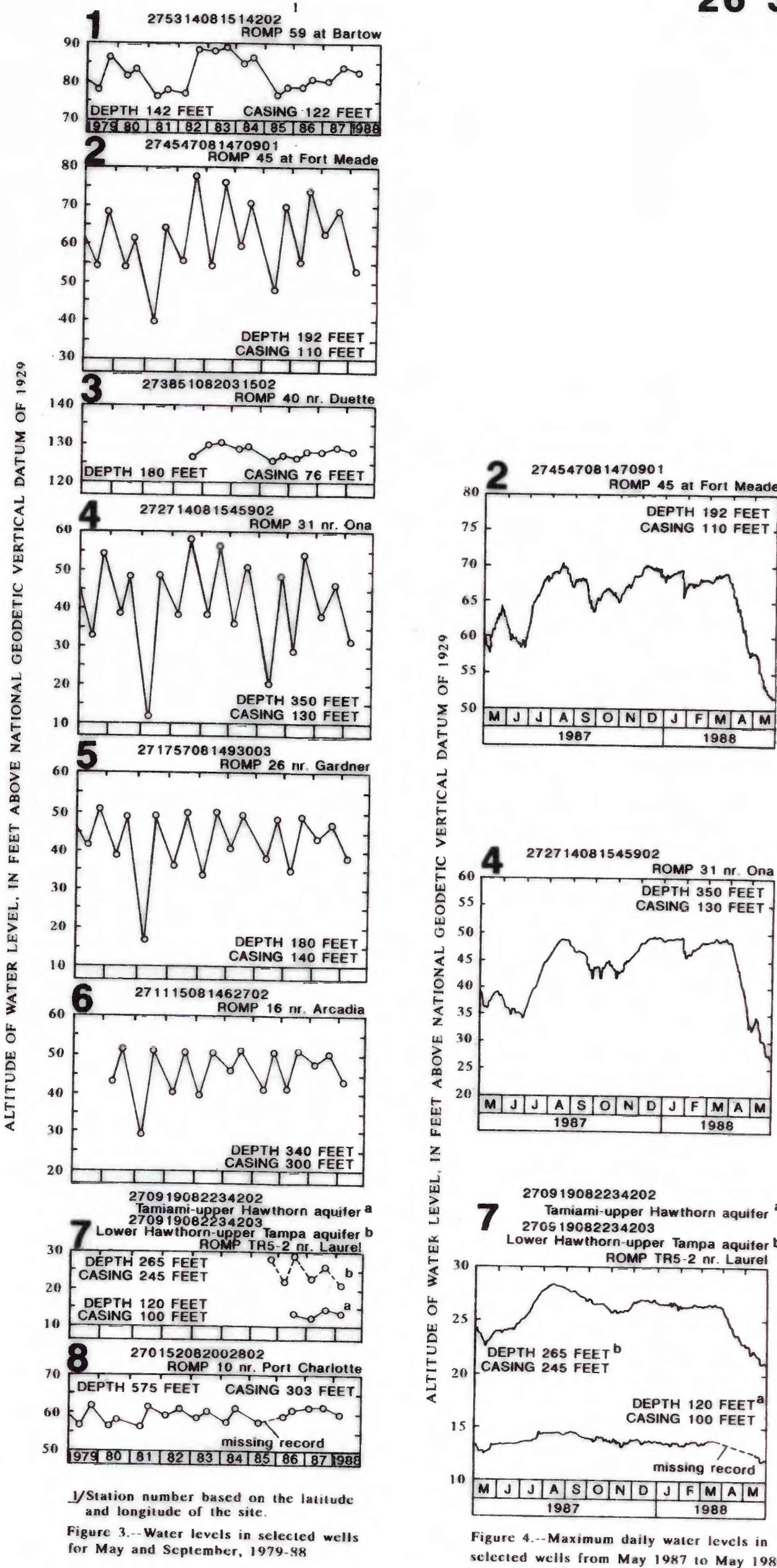


Figure 2.--Potentiometric surface of the Tamihi-upper Hawthorn aquifer

POTENTIOMETRIC SURFACE OF THE INTERMEDIATE AQUIFER SYSTEM, WEST-CENTRAL FLORIDA, MAY 1988

By
B.R. Lewelling

1989

Copies of this map can be purchased from
Book and Open-File Reports Section
U.S. Geological Survey
Box 25425
Denver, Colorado 80225