

APPROXIMATE WATER-LEVEL CHANGES IN WELLS COMPLETED IN THE CHICOT
AND EVANGELINE AQUIFERS, 1977-90 AND 1989-90, AND MEASURED
COMPACTION, 1973-DECEMBER 1989, IN THE HOUSTON-GALVESTON REGION,
TEXAS

BY: D. L. BARBIE, ET AL.

OPEN FILE REPORT 90-132

4 OVERSIZED SHEETS
3 PAGES TEXT

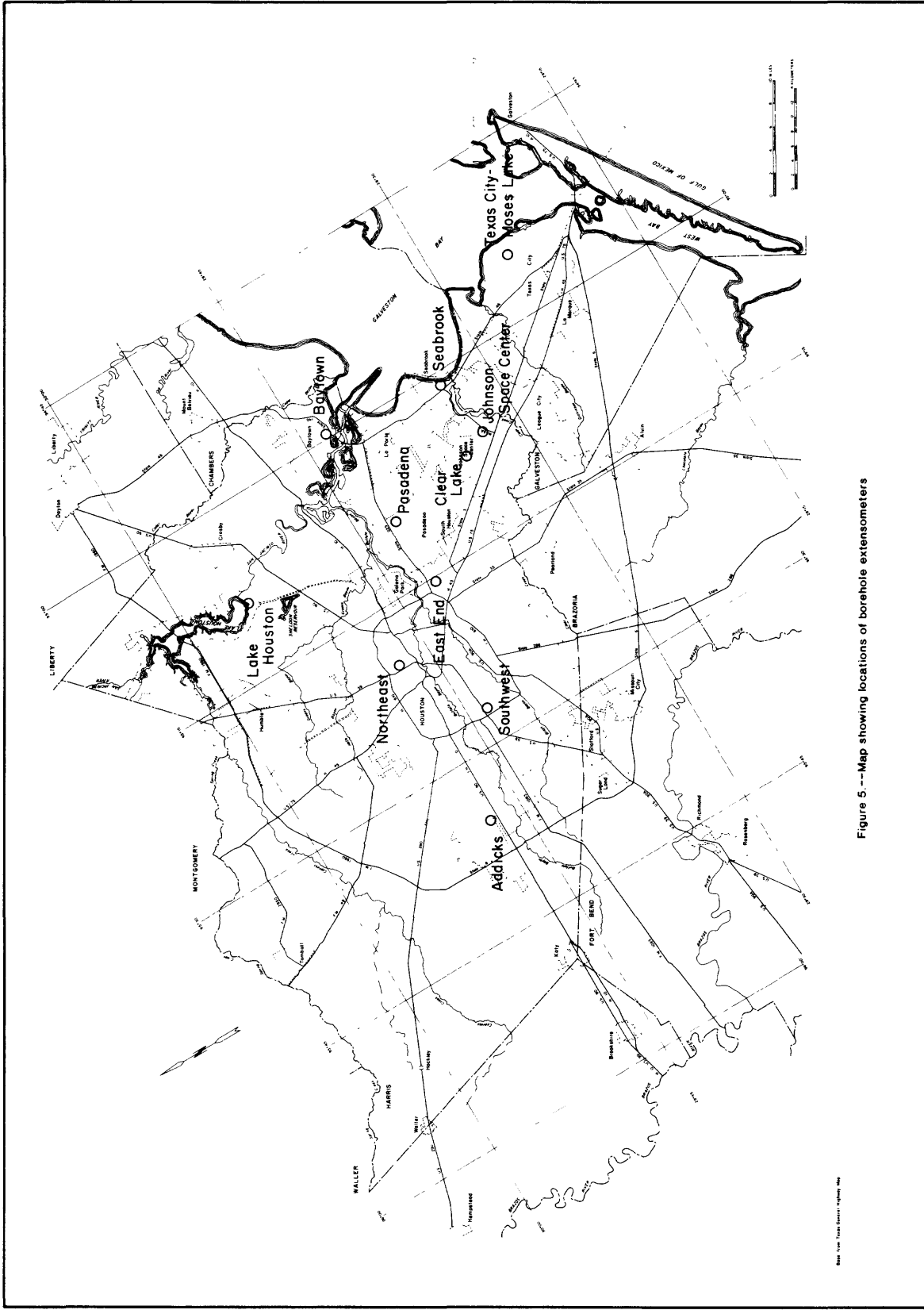


Figure 5.--Map showing locations of borehole extensometers

APPROXIMATE WATER-LEVEL CHANGES IN WELLS COMPLETED IN THE CHICOT AND EVANGELINE AQUIFERS, 1977-90 AND 1989-90,
AND MEASURED COMPACTION, 1973-DECEMBER 1989, IN THE HOUSTON-GALVESTON REGION, TEXAS

BY
DANA L. BARBIE, L.S. COPLIN, AND GLENN L. LOCKE
1990

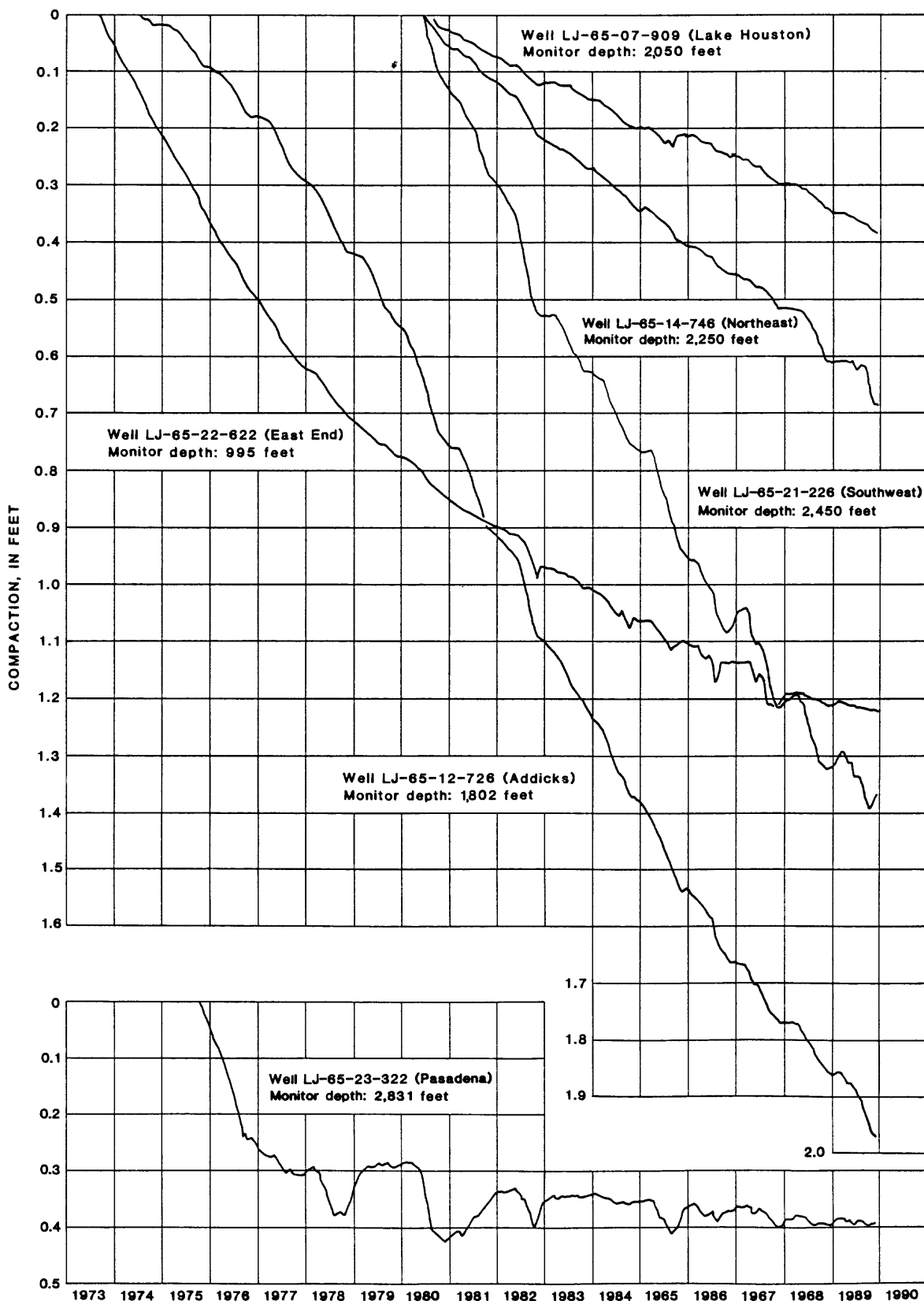


Figure 6.--Graphs showing measured compaction, 1973-December 1989.

APPROXIMATE WATER-LEVEL CHANGES IN WELLS COMPLETED IN THE CHICOT AND EVANGELINE AQUIFERS, 1977-90
AND 1989-90, AND MEASURED COMPACTION, 1973-DECEMBER 1989, IN THE HOUSTON-GALVESTON REGION, TEXAS

By

DANA L. BARBIE, L.S. COPLIN, AND GLENN L. LOCKE

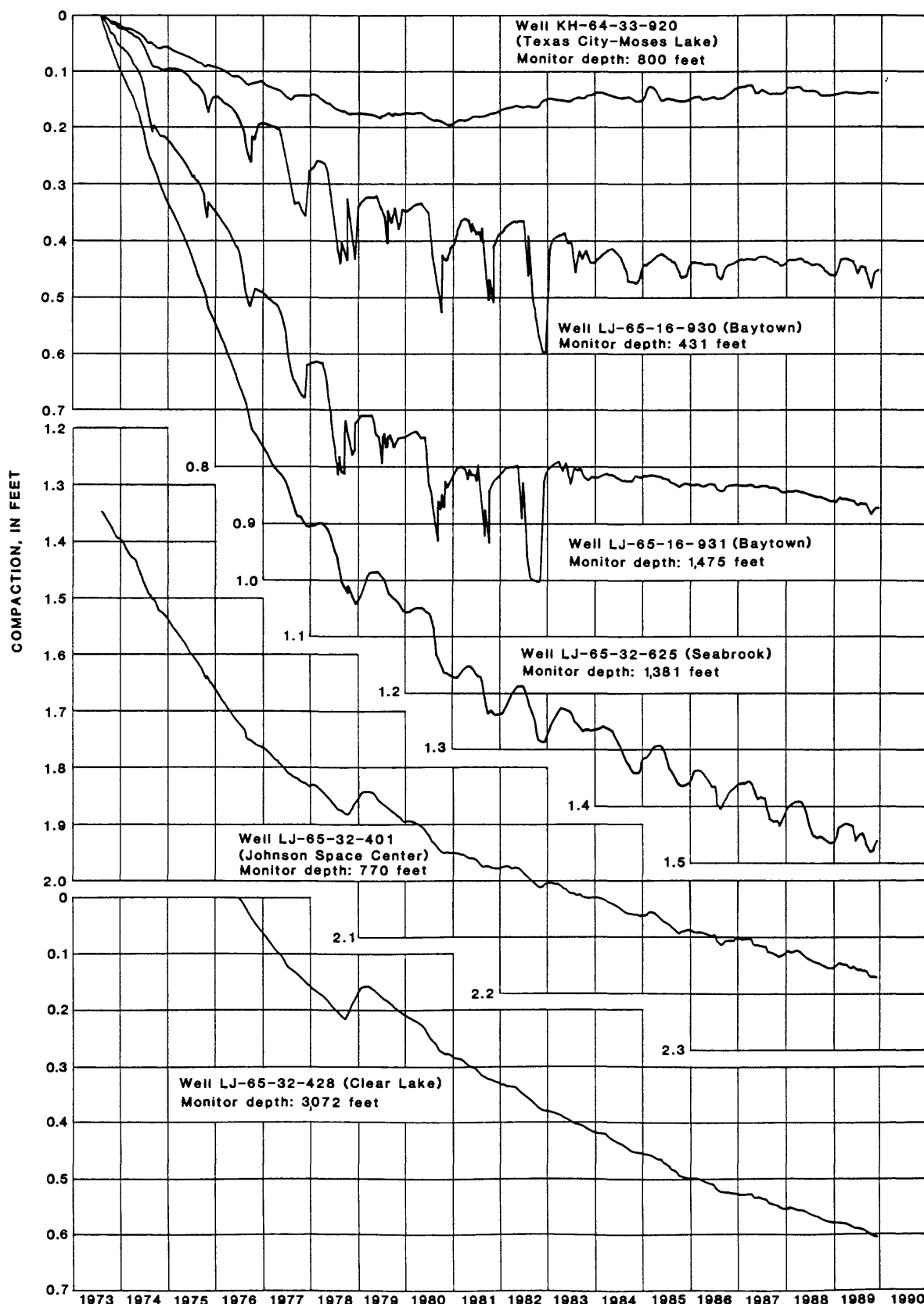


Figure 6.--Graphs showing measured compaction, 1973-December 1989, continued.

APPROXIMATE WATER-LEVEL CHANGES IN WELLS COMPLETED IN THE CHICOT AND EVANGELINE AQUIFERS, 1977-90
AND 1989-90, AND MEASURED COMPACTION, 1973-DECEMBER 1989, IN THE HOUSTON-GALVESTON REGION, TEXAS

By

DANA L. BARBIE, L.S. COPLIN, AND GLENN L. LOCKE