

PHYSICAL AND CHEMICAL DATA FOR GROUND WATER IN THE
MICHIGAN BASIN, 1986-89

By G.T. Dannemiller and M.A. Baltusis, Jr.

U.S. GEOLOGICAL SURVEY

Open-File Report 90-368

Michigan Basin Regional Aquifer-System Analysis

Lansing, Michigan
1990



U.S. DEPARTMENT OF THE INTERIOR
MANUEL LUJAN, JR., Secretary
U.S. GEOLOGICAL SURVEY
Dallas L. Peck, Director

For additional information
write to:

District Chief
U.S. Geological Survey
6520 Mercantile Way, Suite 5
Lansing, MI 48911

Copies of this report can
be purchased from:

U.S. Geological Survey
Books and Open-File Reports Section
Federal Center, Building 810
Box 25425
Denver, CO 80225-042

CONTENTS

	Page
Abstract	1
Introduction.....	1
Purpose and scope	1
Acknowledgments.....	5
Methods of data collection and analysis.....	5
Measurement and analysis at the well site	5
Sample preparation for major and minor elements	7
Sample preparation for stable and radioactive isotopes	7
Delta oxygen-18 and deuterium.....	7
Delta carbon-13	7
Delta sulfur-34	8
Carbon-14.....	8
Tritium.....	8
Uranium, radium-226, and radium-228/226	9
Selected references.....	9
Physical and chemical characteristics for ground water, by county.....	10

ILLUSTRATIONS

	Page
Figure 1. Map showing Michigan basin Regional Aquifer-System Analysis study area	2
2. Map showing geology of the Lower Peninsula of Michigan	3
3. Chart showing stratigraphic column of the study area	4

TABLES

Table 1. Methods of measuring and analyzing ground water at the well site	5
2-47. Physical and chemical characteristics for ground water in:	
2. Allegan County.....	11
3. Arenac County	13
4. Barry County	17
5. Bay County	20
6. Calhoun County	23
7. Clare County.....	27
8. Clinton County	30
9. Crawford County.....	33
10. Eaton County.....	36
11. Genesee County.....	41
12. Gladwin County	46
13. Gratiot County	49
14. Hillsdale County.....	53
15. Huron County.....	56
16. Ingham County.....	59
17. Ionia County	65
18. Iosco County.....	68
19. Isabella County.....	71
20. Jackson County	74
21. Kalamazoo County	79
22. Kalkaska County	81
23. Kent County.....	83
24. Lake County	86
25. Lapeer County.....	88
26. Livingston County	91
27. Manistee County	93
28. Mason County	95

TABLES--Continued

	Page
29. Mecosta County	97
30. Midland County	99
31. Missaukee County.....	105
32. Montcalm County	107
33. Muskegon County.....	110
34. Newaygo County	115
35. Oakland County	118
36. Oceana County.....	120
37. Ogemaw County.....	123
38. Osceola County	126
39. Oscoda County	128
40. Ottawa County	130
41. Roscommon County	133
42. Saginaw County.....	135
43. Sanilac County.....	142
44. Shiawassee County.....	145
45. Tuscola County.....	148
46. Washtenaw County	152
47. Wexford County	154

CONVERSION FACTORS AND ABBREVIATIONS

<u>Multiply</u>	<u>By</u>	<u>To obtain</u>
inch (in.)	2.54	centimeter (cm)
foot (ft)	0.3048	meter (m)
square mile (mi ²)	2.590	square kilometer (km ²)
gallon (gal)	3.785	liter (L)
pound (lb)	453.6	gram (g)

Specific conductance, water temperature, and chemical concentration are given in metric units. Specific conductance of water is expressed in microsiemens per centimeter ($\mu\text{S}/\text{cm}$) at 25 degrees Celsius ($^{\circ}\text{C}$). This unit is identical to micromhos per centimeter at 25 degrees Celsius, formerly used by the U.S. Geological Survey. Water temperature in degrees Fahrenheit ($^{\circ}\text{F}$) can be converted to degrees Celsius ($^{\circ}\text{C}$) by the following formula:

$$^{\circ}\text{C} = (^{\circ}\text{F} - 32) / 1.8$$

Chemical concentration in water is expressed in milligrams per liter (mg/L), micrograms per liter ($\mu\text{g}/\text{L}$), or picocuries per liter (pCi/L).

PHYSICAL AND CHEMICAL DATA FOR GROUND WATER IN THE MICHIGAN BASIN, 1986-89

By G.T. Dannemiller and M.A. Baltusis, Jr.

ABSTRACT

Ground-water samples were collected from 459 wells located in the Michigan basin as part of a Regional Aquifer-System Analysis. Data on the physical and chemical characteristics of 476 ground-water samples from these wells represent ground-water characteristics in the Berea Sandstone, Coldwater Shale, Marshall Sandstone, Michigan Formation, Bayport Limestone, Saginaw Formation, Grand River Formation, and glacial deposits. Ground-water samples were measured in the field for specific conductance, temperature, and alkalinity. Analyses of ground water for concentrations of dissolved oxygen, ferrous iron, total iron, and sulfide were also done in the field. Additional laboratory analysis provided data on eight major and 18 minor inorganic constituents. Twenty-one samples were analyzed for tritium, 140 samples were analyzed for carbon-13, and 19 samples were analyzed for carbon-14. The stable-isotope ratio of deuterium to hydrogen was determined for 408 samples; the ratio of oxygen-18 to oxygen-16 was determined for 433 samples; and the ratio of sulfur-34 to sulfur-32 was determined for 20 samples. Sixteen samples were analyzed for the unstable isotopes of uranium; 13 samples were analyzed for radium-226; and the ratio of radium-228 to radium-226 was determined for 13 samples.

INTRODUCTION

The Michigan basin Regional Aquifer-System Analysis (RASA) study area is contained entirely within the Michigan basin and covers approximately 29,000 mi² (square miles) of the Lower Peninsula of Michigan (fig. 1). The boundary of the study area has been defined as the contact between the Coldwater Shale and the overlying Marshall Sandstone (fig. 2). The area is underlain by consolidated sedimentary rocks and unconsolidated sediments of Mississippian age and younger, including the Berea Sandstone, Coldwater Shale, Marshall Sandstone, Michigan Formation, Bayport Limestone, Saginaw Formation, Grand River Formation, and glacial deposits. These sedimentary deposits and their stratigraphic relations are shown in figure 3.

Purpose and Scope

This report provides data from physical and chemical analyses of 476 ground-water samples collected from 459 wells in the Michigan basin. Ground-water samples were collected from wells tapping the aforementioned sedimentary deposits from May 1986 through July 1989.

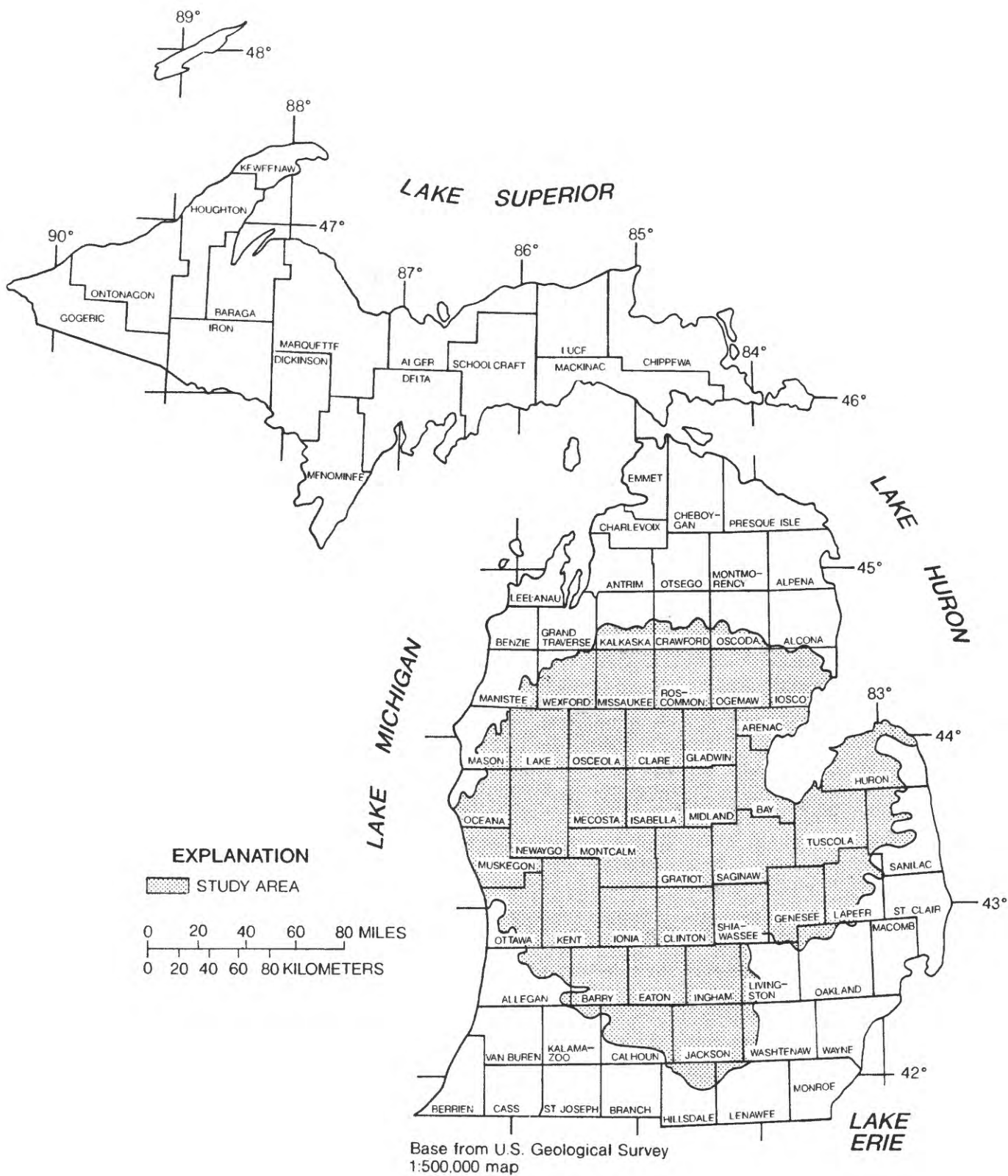
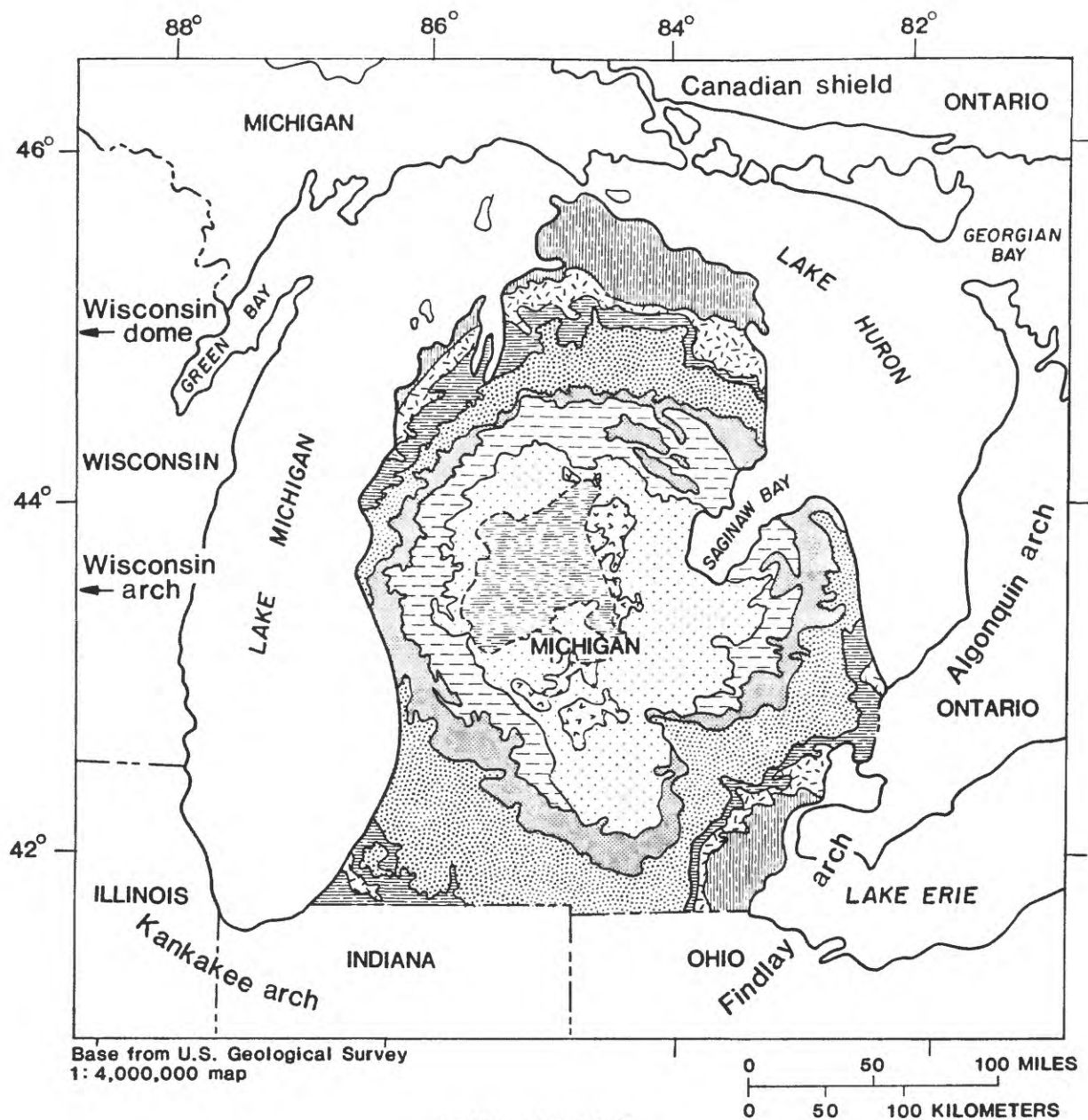


Figure 1.--Michigan basin Regional Aquifer-System Analysis study area.



EXPLANATION DESCRIPTION OF MAP UNITS

	Upper Jurassic rocks		Mississippian Coldwater and Sunbury Shales
	Pennsylvanian Grand River Formation		Mississippian and Devonian Berea, Sandstone, Bedford and Ellsworth Shales
	Pennsylvanian Saginaw Formation (includes Parma Sandstone Member)		Devonian Mississippian and Antrim Shale
	Mississippian Bayport Limestone and Michigan Formation		Devonian rocks, undifferentiated
	Mississippian Marshall Sandstone		

Figure 2.--Geology of the Lower Peninsula of Michigan. (Modified from H.M. Martin, 1955, fig. 11.)

Era	Period	Epoch	Glaciation	Stratigraphic Unit		Hydrogeologic Unit
Cenozoic	Quaternary	Holocene				Glacial drift aquifers
		Pleistocene	Wisconsin Illinoian Pre-Illinoian			
Mesozoic	Jurassic	Late		Unnamed red beds		Glacial till-red beds confining unit
Paleozoic	Pennsylvanian	Middle		Grand River Formation	Ionia, Eaton, and Woodville Sandstone Members	Grand River-Saginaw aquifer
		Early		Saginaw Formation	Parma Sandstone Member	
	Mississippian	Late		Grand Rapids Group	Bayport Limestone Michigan Formation	Bayport-Michigan confining unit
				Marshall Sandstone	Napoleon Sandstone Member	Marshall aquifer
	Mississippian and Devonian	Early		Coldwater Shale		Coldwater-Antrim confining unit
				Sunbury Shale Berea Sandstone	Eastern Michigan	
				Ellsworth Shale Bedford Shale	Western Michigan Eastern Michigan	
				Antrim Shale		

Figure 3.--Stratigraphic column of the study area. (Modified from Michigan Department of Conservation, 1964.)

Acknowledgments

The authors thank the Michigan Department of Natural Resources for providing access to water-well logs and other geologic data, and all municipalities and individuals who allowed access to wells and provided additional well information.

METHODS OF DATA COLLECTION AND ANALYSIS

Sites for ground-water sampling were selected on the basis of well location, depth, open interval, pumping equipment, aquifer type, and lithology. Most ground-water samples were collected from domestic and municipal wells for which detailed driller's logs were available.

Measurement and Analysis at the Well Site

At each site, specific conductance, pH, and temperature of ground water were measured and concentrations of dissolved oxygen, alkalinity, sulfide, total iron, and ferrous iron were determined (tables 2 through 47). Before measurements were made and samples were collected, wells were pumped until temperature and specific conductance remained constant. The wellhead was inspected to ensure that chemical treatments such as chlorine, phosphate, or fluoride were not introduced into raw-water samples. The methods and equipment used for these measurements and analyses are listed in table 1.

Table 1.--Methods of measuring and analyzing ground water at the well site

Property or constituent	Measurement or analytical method
Temperature, in degrees Celsius	Recorded during specific-conductance measurement by use of thermistor in specific-conductance probe. Probe calibrated with a certified mercury thermometer (Wood, 1976, p. 10).
Specific conductance, in microsiemens per centimeter at 25 degrees Celsius	Specific-conductance meter calibrated with standards obtained from U.S. Geological Survey (USGS) National Water Quality Laboratory. Results were temperature corrected by use of the following correction factor, where temperature (T) is measured in degrees Celsius:

$$\text{correction factor} = 1 + \frac{1}{[0.2(T-25)]}$$

Table 1.--Methods of measuring and analyzing ground water at the well site--Continued

Property or constituent	Measurement or analytical method
pH	pH meter calibrated with two standard solutions (pH 4.00 and 7.00). Sample water kept at its original temperature during measurement by means of a water bath.
Alkalinity (bicarbonate), in milligrams per liter	Potentiometric titration with 0.01639N H ₂ SO ₄ through end inflection points. Centroid of the inflection point was graphically determined (Stumm and Morgan, 1981). Sample water kept at its original temperature during measurement by means of a water bath.
Dissolved oxygen, in milligrams per liter	Azide modification of Winkler method used (Hach Chemical Co., 1987) ^a . Sample kept from exposure to the atmosphere during collection. The sample bottle was filled by submerging it in a water bath of sample water, filling the bottle from a hose connected to the well pump, and capping the bottle while it was still submerged.
Ferrous iron (Fe ²⁺), in micrograms per liter	1, 10-phenanthroline method used (Hach Chemical Co., 1987). Sample kept from exposure to atmosphere before analysis by collecting it from the well's discharge line with a syringe.
Total iron (Fe), in micrograms per liter	Ferrozine method used (Hach Chemical Co., 1987).
Sulfide (S ²⁻), in milligrams per liter	Methylene blue method used (Hach Chemical Co., 1987). Sample kept from exposure to atmosphere before analysis by collecting it from the well's discharge line with a syringe.

^a Use of firm and trade names in this report is for identification only and does not constitute endorsement by the U.S. Geological Survey.

Sample Preparation for Major and Minor Elements

Ground-water samples were analyzed for 8 major and 18 minor inorganic constituents. The samples were filtered through a membrane (Geotech filter) using a pore size of $0.45\ \mu\text{m}$ (micrometer). Discharge from the well pump was diverted into the filter through a continuous flow line, which minimized exposure of the sampled water to the atmosphere. Water samples were preserved according to methods described in Brown and others (1970) and Skougstad and others (1978). Samples were analyzed by the U.S. Geological Survey National Water Quality Laboratory.

Sample Preparation for Stable and Radioactive Isotopes

Ground-water samples were analyzed for the stable isotopes of oxygen, hydrogen, carbon, and sulfur. Samples from several wells were also analyzed for the radioactive isotopes of carbon, hydrogen, uranium, radium-226, and radium-228/226.

Delta Oxygen-18 and Deuterium

Delta oxygen-18 values were determined for 433 samples and delta deuterium ratios were determined for 408 samples. Unfiltered ground-water samples were collected in 0.12-L (liter) glass bottles and preserved with mercuric chloride tablets. A small volume of air was left in the bottle to allow for expansion during shipping to the USGS Stable Isotope Laboratory. A modified technique of Epstein and Mayeda (1953) was used to analyze for oxygen isotopes. A semiautomatic deuterium mass spectrometer was used to analyze for deuterium. The zinc-water reaction techniques of Kendall and Coplen (1985) were used for the analysis. Delta oxygen and deuterium are expressed as the relative difference in parts per thousand (per mil) between the ratio in a sample and the ratio in a standard (Standard Mean Ocean Water, SMOW). Analytical results for delta oxygen and deuterium are plus or minus 0.15 and 2.0 per mil, respectively, with a probability range of 0.68.

Delta Carbon-13

Delta carbon-13 values were determined for 140 samples. Samples were collected by filling a 1-L glass bottle to about 90-percent capacity with unfiltered ground water. Fifty milliliter (mL) of ammoniacal strontium chloride reagent was added to precipitate the carbonate as strontium carbonate for laboratory analysis. The bottle was then capped and sealed with electrical tape.

The ammoniacal strontium chloride reagent was made by dissolving 453 g (grams) of reagent-grade strontium chloride hexahydrate ($\text{SrCl}_2 \cdot 6\text{H}_2\text{O}$) with 1,812 g of reagent-grade concentrated ammonium hydroxide (NH_4OH). The solution was allowed to remain undisturbed for 2 days before the clear solution was decanted into a glass reagent bottle for use in the field (L.N. Plummer, U.S. Geological Survey, oral commun., 1987).

Samples were sent to Global Geochemistry Corporation for analysis. The laboratory filtered the strontium carbonate precipitate, reacted the carbonate with 100 percent phosphoric acid for 16 hours, and collected 4 cm³ (cubic centimeters) of gas to be analyzed by a mass spectrometer. Analytical results for delta carbon-13 is plus or minus 0.5 per mil with a probability range of 0.68. The standard used for calibration was National Bureau of Standards number 20.

Delta Sulfur-34

Delta sulfur-34 values were determined for 20 samples. A 10-L unfiltered water sample was collected at each site for the purpose of precipitating all of the sulfur as barium sulfate. This was done by acidifying the sample with hydrochloric acid to a pH of 2 to 3 and adding an excess amount of barium chloride. After the precipitate settled over a period of several hours, it was decanted with the use of a peristaltic pump into four 1-L glass bottles. They were then shipped to the Global Geochemical Corporation where the samples were further prepared for analysis at the University of Calgary. The reporting level is plus or minus 0.2 per mil. The standard reference used for calculation as the zero point is troilite of the Canyon Diablo iron meteorite.

Carbon-14

The percentage of active carbon-14 was determined for 19 samples by the analysis of a strontium carbonate precipitated from the ground water. The precipitate was formed in a 250-L inverted pyramid-shaped stainless-steel tank under a nitrogen-gas atmosphere to prevent contamination by atmospheric carbon dioxide gas. At the bottom of the tank was attached a 2-L sample bottle to collect the precipitate. The pH of the water sample in the tank was raised with the addition of a sodium hydroxide solution, thus converting bicarbonate species to carbonate species. A strontium chloride solution was then added to form the strontium carbonate precipitate. The sodium hydroxide and strontium chloride solutions were also prepared in a nitrogen-gas atmosphere (L.N. Plummer, U.S. Geological Survey, oral commun., 1987).

The sample of precipitate was sent to Krueger Laboratory, where the precipitate was reacted with potassium permanganate, to minimize sulfur interference, then cryogenically frozen. Radiometric measurement was made by use of a flow-proportioned counter for 1,300 minutes per sample. Error summation included the sum of errors from background carbon, a standard, and the counter. The reporting level is plus or minus 0.7 percent of active carbon reported.

Tritium

Tritium concentration was determined for 21 samples. At each site 1-L of unfiltered sample water was collected in a glass bottle for tritium analysis. No beta-particle emitters such as watches with luminous dials, were near the samples during collection. Tritium was analyzed at the U.S.

Geological Survey National Water Quality Laboratory, by the gas counting enrichment method with a level of detection of 2.5 pCi/L.

Uranium, Radium-226, and Radium-228/226

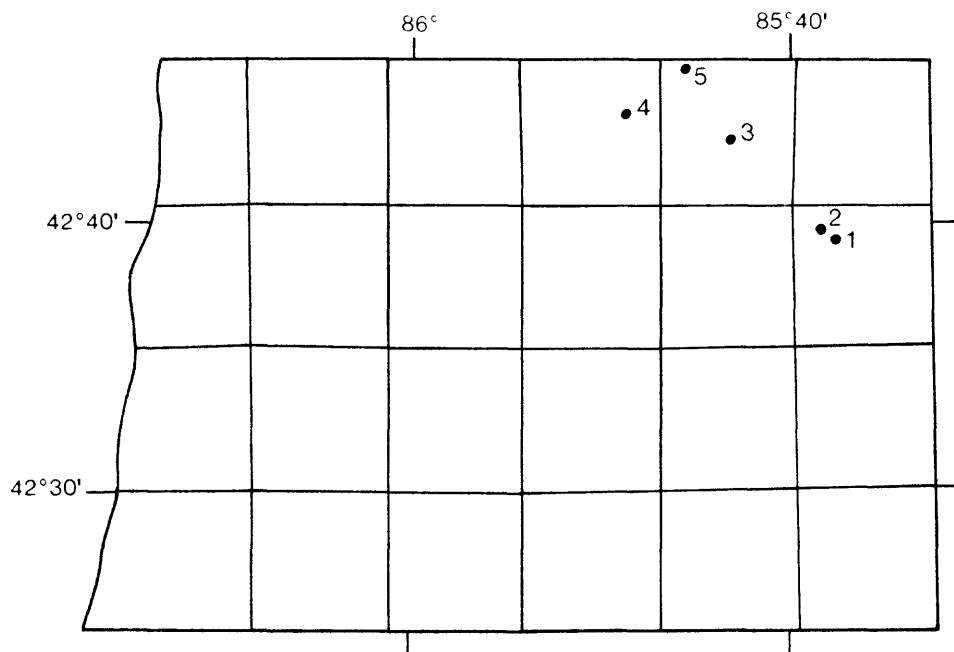
Uranium concentration was determined for 16 samples, radium-226 concentration for 13 samples, and radium-228/226 concentration for 13 samples. Four, 1-L plastic bottles were filled with unfiltered sample water and sent to the U.S. Geological National Water Quality Laboratory for analysis. The reported detection limit for uranium, radium-226, and radium-228/226 is 0.01 $\mu\text{g/L}$, 0.02 pCi/L, and 1.0 pCi/L, respectively.

SELECTED REFERENCES

- Brown, Eugene, Skougstad, M.W., and Fishman, M.J., 1970, Methods for collection and analysis of water samples for dissolved minerals and gases: U.S. Geological Survey Techniques of Water-Resources Investigations, Book 5, Chapter A1, 42 p.
- Epstein, S., and Mayeda, T., 1953, Variations in 18-O content of waters from natural sources: *Geochimica et Cosmochimica Acta*, v. 27, p. 213.
- Hach Chemical Company, 1987, Water analysis handbook: Loveland, CO, 438 p.
- Kendall, Carol, and Coplen, T.B., 1985, Multi-sample conversion of water to hydrogen by zinc for stable isotope determination: *Analytical Chemistry*, v. 57, no. 7, p. 1437-1440.
- Mandle, R.J., 1986, Plan of study for the Regional Aquifer-Systems Analysis of the Michigan Basin: U.S. Geological Survey Open-File Report 86-494, 23 p.
- Martin, H.M., 1955, A revision of the Centennial Geologic Map of Michigan, Martin, H.M. and Straight, M.T., compilers, An Index of Michigan Geology: Michigan Department of Conservation, Geological Survey Division Publication 50, p. 10-11.
- Michigan Department of Natural Resources, 1964, Stratigraphic succession in Michigan, Chart 1.
- Skougstad, M.W., Fishman, M.J., Friedman, L.C., Erdman, D.E., and Duncan, S.S., 1978, Methods for analysis of inorganic substances in water and fluvial sediments: U.S. Geological Survey Open-File Report 78-679, 159 p.
- Stumm, Werner, and Morgan, J.J., 1981, Aquatic chemistry: New York, John Wiley and Sons, 583 p.
- Wood, W.W., 1976, Guidelines for collection and field analysis of ground-water samples for selected unstable constituents: U.S. Geological Survey Techniques of Water-Resources Investigations, Book 1, Chapter D2, 24 p.

**PHYSICAL AND CHEMICAL CHARACTERISTICS FOR
GROUND WATER, BY COUNTY**

Allegan County



EXPLANATION

●¹ SAMPLED WELL AND NUMBER

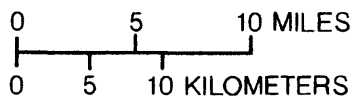


Table 2.--Physical and chemical characteristics for ground water in Allegan County

[Analyses by U.S. Geological Survey. Geologic unit: 112SDGV, sand and gravel; 337MRSL, Marshall Sandstone. Units of measure: $\mu\text{S}/\text{cm}$, microsiemens per centimeter at 25 degrees Celsius; $^{\circ}\text{C}$, degrees Celsius; mg/L , milligrams per liter; $\mu\text{g}/\text{L}$, micrograms per liter. --, no analysis made; <, less than. Alkalinity determined by use of the fixed-endpoint titration method on whole-water samples]

Well number	Latitude	Longitude	Date	Geo-logic unit	Depth of well, total (feet)	Specific conductance ($\mu\text{S}/\text{cm}$)	pH (standard units)	Temperature water ($^{\circ}\text{C}$)	Oxygen, dissolved (mg/L)
1	42°39'50"N	85°38'00"W	5-27-87	112SDGV	131	621	7.15	11.0	4.1
2	42°40'18"N	85°38'54"W	5-27-87	337MRSL	251	563	7.39	12.0	.3
3	42°43'32"N	85°43'33"W	5-27-87	337MRSL	100	621	7.65	13.0	.1

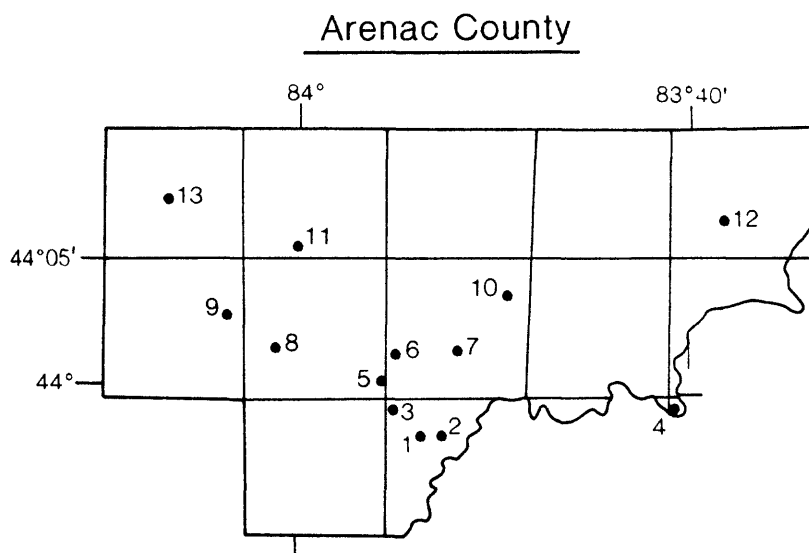
Table 2.--Physical and chemical characteristics for ground water in Allegan County--Continued

Well number	Latitude	Longitude	Date	Geologic unit	Depth of well, total (feet)	Specific conductance ($\mu\text{S}/\text{cm}$)	pH (standard units)	Temperature water ($^{\circ}\text{C}$)	Oxygen, dissolved (mg/L)
4	42°44'25"N	85°47'00"W	8-25-86	337MRSL	200	547	7.30	12.5	2.1
5	42°46'04"N	85°45'56"W	6-27-88	337MRSL	330	551	7.61	11.5	.1

Well number	Calcium, dissolved (mg/L as Ca)	Magnesium, dissolved (mg/L as Mg)	Sodium, dissolved (mg/L as Na)	Potassium, dissolved (mg/L as K)	Alkalinity, field (mg/L as CaCO_3)	Sulfide, total (mg/L as S)	Sulfate, dissolved (mg/L as SO_4)	Chloride, dissolved (mg/L as Cl)	Fluoride, dissolved (mg/L as F)	Bromide, dissolved (mg/L as Br)
1	82	28	5.9	1.2	264	--	33	15	0.20	0.060
2	77	28	4.2	1.0	250	--	33	13	.20	.043
3	62	25	32	2.4	250	--	21	36	.50	.11
4	75	30	3.8	.90	306	<0.5	24	.90	.20	.038
5	80	31	3.2	.80	324	<.02	28	.80	.30	.019

Well number	Silica, dissolved (mg/L as SiO_2)	Solids, residue at 180 $^{\circ}\text{C}$, dissolved (mg/L)	Nitrogen, nitrite, dissolved (mg/L as N)	Nitrogen, NO_2+NO_3 , dissolved (mg/L as N)	Nitrogen, ammonia, dissolved (mg/L as N)	Aluminum, dissolved ($\mu\text{g}/\text{L}$ as Al)	Arsenic, dissolved ($\mu\text{g}/\text{L}$ as As)	Barium, dissolved ($\mu\text{g}/\text{L}$ as Ba)	Boron, dissolved ($\mu\text{g}/\text{L}$ as B)	Iron, dissolved ($\mu\text{g}/\text{L}$ as Fe)
1	12	347	--	--	--	<10	<1	86	30	5
2	16	326	--	--	--	<10	3	160	<10	320
3	16	342	--	--	--	<10	<1	48	130	710
4	16	318	<0.010	<0.100	0.070	<10	3	--	10	910
5	14	324	--	--	--	<10	1	80	10	870

Well number	Iron, ferrous, dissolved ($\mu\text{g}/\text{L}$ as Fe)	Lithium, dissolved ($\mu\text{g}/\text{L}$ as Li)	Manganese, dissolved ($\mu\text{g}/\text{L}$ as Mn)	Strontium, dissolved ($\mu\text{g}/\text{L}$ as Sr)	Zinc, dissolved ($\mu\text{g}/\text{L}$ as Zn)	H-2/H-1 stable isotope ratio, (per mil)	O-18/O-16 stable isotope ratio, (per mil)	Carbon, organic, dissolved (mg/L as C)
1	<20	14	17	98	20	-66.5	-10.10	0.8
2	320	14	53	160	23	-67.5	-10.30	.9
3	680	21	330	2,800	39	-65.5	-9.80	1.1
4	--	10	24	110	430	-68.0	-10.50	.5
5	800	12	27	110	53	--	-10.85	1.9



EXPLANATION

●¹ SAMPLED WELL AND NUMBER

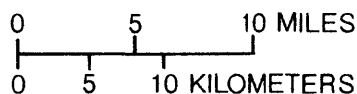


Table 3.--Physical and chemical characteristics for ground water in Arenac County

[Analyses by U.S. Geological Survey. Geologic unit: 112SDGV, sand and gravel; 324SGNW, Saginaw Formation; 333MCGN, Michigan Formation; 337MRSL, Marshall Sandstone. Units of measure: $\mu\text{S}/\text{cm}$, microsiemens per centimeter at 25 degrees Celsius; $^{\circ}\text{C}$, degrees Celsius; mg/L , milligrams per liter; $\mu\text{g}/\text{L}$, micrograms per liter; pCi/L , picocuries per liter. --, no analysis made; <, less than. Alkalinity determined by use of the fixed-endpoint titration method on whole-water samples]

Well number	Latitude	Longitude	Date	Geo-logic unit	Depth of well, total (feet)	Specific conductance ($\mu\text{S}/\text{cm}$)	pH (stand-ard units)	Temperature water ($^{\circ}\text{C}$)	Oxygen, dis-solved (mg/L)
1	43°58'59"N	83°54'17"W	7-27-88	337MRSL	320	3,060	7.41	11.0	0.2
2	43°59'00"N	83°53'17"W	7-23-86	324SGNW	133	2,220	7.29	10.5	6.7

Table 3.--Physical and chemical characteristics for ground water in Arenac County--Continued

Well number	Latitude	Longitude	Date	Geologic unit	Depth of well, total (feet)	Specific conductance ($\mu\text{S}/\text{cm}$)	pH (standard units)	Temperature water ($^{\circ}\text{C}$)	Oxygen, dissolved (mg/L)
3	43°59'51"N	83°55'38"W	7-07-88	333MCGN	115	2,430	7.22	12.0	0.2
4	44°00'00"N	83°40'44"W	7-23-86	337MRS�	257	1,710	7.26	11.5	.5
5	44°00'53"N	83°56'10"W	6-01-88	333MCGN	225	1,520	7.66	12.5	0
6	44°01'57"N	83°55'30"W	6-01-88	324SGNW	80	546	7.33	11.0	.1
7	44°02'08"N	83°52'26"W	6-01-88	324SGNW	106	1,390	7.52	11.0	0
8	44°02'14"N	84°01'38"W	9-11-86	112SDGV	44	698	7.10	10.5	7.9
9	44°03'28"N	84°04'05"W	9-11-86	112SDGV	55	328	7.66	10.5	1.2
10	44°04'08"N	83°50'05"W	7-28-86	337MRS�	300	1,080	7.24	11.5	.9
11	44°05'55"N	84°00'28"W	7-23-86	333MCGN	432	1,100	7.30	10.5	1.1
12	44°06'52"N	83°39'04"W	7-27-88	337MRS�	470	2,710	7.04	11.0	0
13	44°07'38"N	84°07'05"W	7-28-86	112SDGV	90	528	7.80	10.5	1.3

Well number	Calcium, dissolved (mg/L as Ca)	Magnesium, dissolved (mg/L as Mg)	Sodium, dissolved (mg/L as Na)	Potassium, dissolved (mg/L as K)	Alkalinity, field (mg/L as CaCO_3)	Sulfide, total (mg/L as S)	Sulfate, dissolved (mg/L as SO_4)	Chloride, dissolved (mg/L as Cl)	Fluoride, dissolved (mg/L as F)	Bromide, dissolved (mg/L as Br)
1	75	18	550	6.9	259	<0.02	230	770	0.50	0.39
2	150	35	370	9.5	191	<.5	590	500	.90	1.2
3	140	41	330	9.0	248	--	270	530	.40	1.4
4	110	13	230	4.2	272	<.5	150	330	.60	.75
5	43	9.5	290	4.6	312	.07	130	280	.70	.82
6	55	20	41	2.1	283	.025	36	18	.60	.062
7	95	29	190	5.7	257	.03	550	32	.70	.079
8	95	22	27	2.7	313	<.5	29	36	.10	.070
9	40	15	16	1.1	195	<.5	3.4	.90	.60	<.010
10	150	28	65	3.5	242	<.5	310	88	.50	.25
11	120	23	77	2.8	292	<.5	270	30	.60	.070
12	390	36	450	5.6	166	<.02	1,000	670	.40	1.4
13	57	21	36	1.5	209	<.5	150	3.3	.70	.034

Table 3.--Physical and chemical characteristics for ground water in Arenac County--Continued

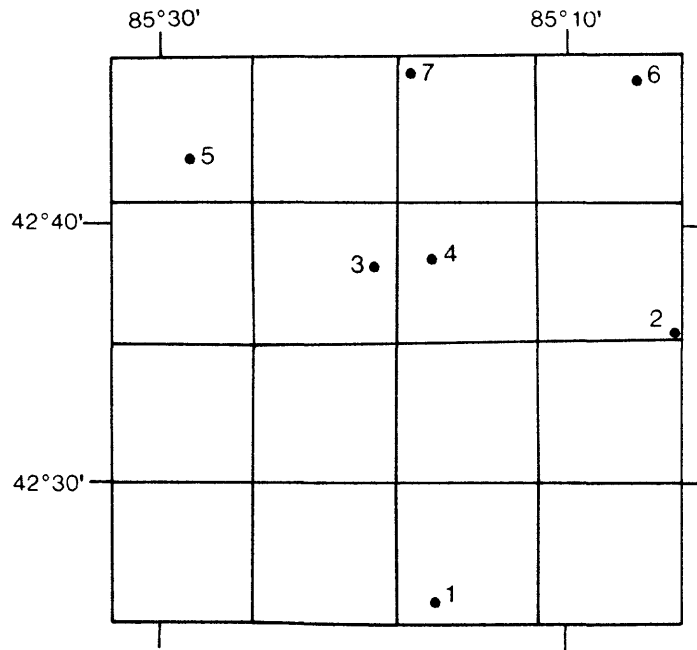
Well number	Silica, dissolved (mg/L as SiO ₂)	Solids, residue at 180 °C, dissolved (mg/L)	Nitrogen, nitrite, dissolved (mg/L as N)	Nitrogen, NO ₂ +NO ₃ , dissolved (mg/L as N)	Nitrogen, ammonia, dissolved (mg/L as N)	Aluminum, dissolved (μg/L as Al)	Arsenic, dissolved (μg/L as As)	Barium, dissolved (μg/L as Ba)	Boron, dissolved (μg/L as B)	Copper, dissolved (μg/L as Cu)
1	8.0	1,800	--	--	--	<10	<1	<100	600	--
2	6.2	1,820	--	0.120	1.20	<10	<1	--	3,200	--
3	6.6	1,520	--	--	--	<10	<1	<100	1,600	1
4	11	1,020	--	.180	.590	<10	<1	--	580	--
5	6.7	929	--	--	--	<10	<1	17	600	<1
6	14	325	--	--	--	<10	2	95	280	<1
7	8.0	1,040	--	--	--	<10	<1	9	1,300	1
8	9.5	408	<0.010	1.50	.030	10	<1	--	40	--
9	15	208	<.010	<.100	.230	<10	5	--	50	--
10	12	838	--	<.100	.470	<10	<1	--	340	--
11	11	672	--	.230	.410	<10	<1	--	370	--
12	11	2,780	--	--	--	30	1	<100	500	--
13	13	383	--	<.100	.270	<10	13	--	110	--

Well number	Iron, dissolved (μg/L as Fe)	Iron, ferrous, dissolved (μg/L as Fe)	Lead, dissolved (μg/L as Pb)	Lithium, dissolved (μg/L as Li)	Manganese, dissolved (μg/L as Mn)	Strontium, dissolved (μg/L as Sr)	Zinc, dissolved (μg/L as Zn)	Radium-226, dissolved, radon method (pCi/L)	Radium-228, dissolved (pCi/L as Ra-228)	Uranium, natural dissolved (μg/L as U)
1	370	--	--	30	15	1,700	80	--	--	--
2	340	--	--	60	40	11,000	50	--	--	--
3	750	700	<5	80	37	4,000	500	--	--	--
4	650	--	--	23	7	1,300	<3	--	--	--
5	1,200	1,100	<5	19	1	990	7	--	--	--
6	670	650	<5	17	31	860	46	--	--	--
7	1,800	1,600	17	39	50	4,600	5	0.67	<1.0	0.04
8	6	--	--	11	2	110	18	--	--	--
9	470	--	--	8	18	580	110	--	--	--
10	890	--	--	6	20	1,900	760	--	--	--
11	1,900	--	--	19	21	2,100	11	--	--	--
12	2,000	1,900	--	20	56	2,900	1,900	--	--	--
13	680	--	--	<4	10	1,400	11	--	--	--

Table 3.--Physical and chemical characteristics for ground water in Arenac County--Continued

Well number	C-13/ C-12 stable- isotope ratio, (per mil)	H-2/ H-1 stable- isotope ratio, (per mil)	O-18/ O-16 stable- isotope ratio, (per mil)	Carbon, organic, dis- solved (mg/L as C)
1	--	-79.0	-11.50	--
2	-13.10	-73.5	-10.80	0.3
3	--	--	--	--
4	--	-72.0	-10.50	.7
5	--	--	--	--
6	--	--	--	--
7	--	--	--	--
8	--	-67.5	-10.40	1.2
9	-12.80	-64.0	-9.80	6.0
10	--	-67.5	-10.00	2.1
11	--	-65.5	-10.00	2.2
12	--	--	-15.35	--
13	--	-68.5	-10.30	1.9

Barry County



EXPLANATION

●¹ SAMPLED WELL AND NUMBER

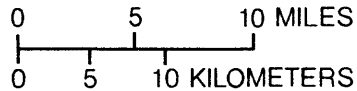


Table 4.--Physical and chemical characteristics for ground water in Barry County

[Analyses by U.S. Geological Survey. Geologic unit: 112GRVL, gravel; 112SAND, sand; 112SDGV, sand and gravel; 333MCGN, Michigan Formation; 337MRSL, Marshall Sandstone. Units of measure: $\mu\text{S}/\text{cm}$, microsiemens per centimeter at 25 degrees Celsius; $^{\circ}\text{C}$, degrees Celsius; mg/L , milligrams per liter; $\mu\text{g}/\text{L}$, micrograms per liter. --, no analysis made; <, less than. Alkalinity determined by use of the fixed-endpoint titration method on whole-water samples]

Well number	Latitude	Longitude	Date	Geologic unit	Depth of well, total (feet)	Specific conductance ($\mu\text{S}/\text{cm}$)	pH (stand-ard units)	Temperature water ($^{\circ}\text{C}$)	Oxygen, dissolved (mg/L)
1	42°26'29"N	85°16'52"W	8-07-86	112GRVL	68	422	7.46	12.0	2.4
2	42°36'17"N	85°05'04"W	5-18-87	112GRVL	56	680	7.19	14.0	.3

Table 4.--Physical and chemical characteristics for ground water in Barry County--Continued

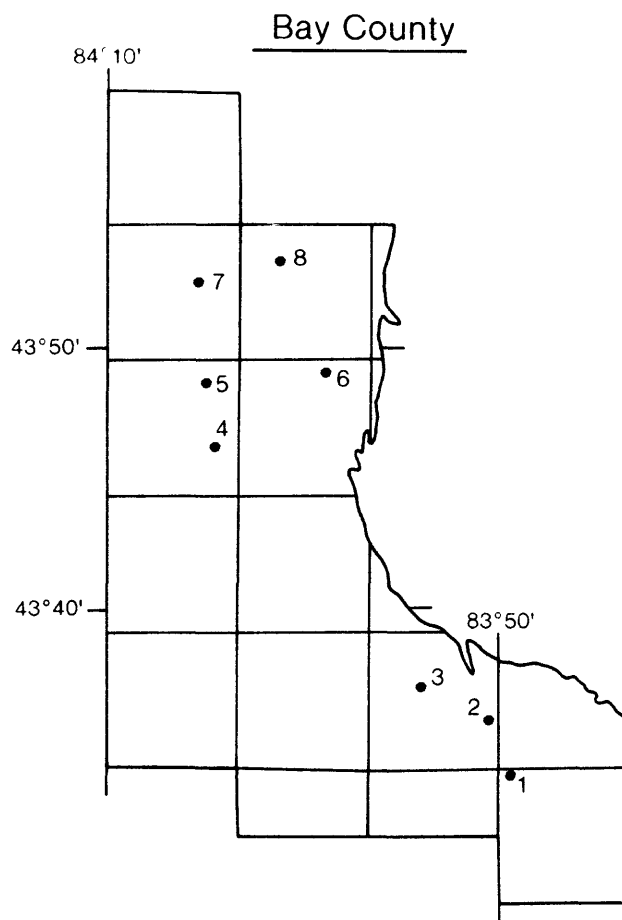
Well number	Latitude	Longitude	Date	Geologic unit	Depth of well, total (feet)	Specific conductance ($\mu\text{S}/\text{cm}$)	pH (standard units)	Temperature water ($^{\circ}\text{C}$)	Oxygen, dissolved (mg/L)
3	42°38'48"N	85°19'59"W	5-20-87	112SAND	127	577	7.34	12.0	0.8
4	42°39'02"N	85°17'15"W	7-15-86	337MRS	339	535	7.39	11.0	.3
5	42°42'48"N	85°29'10"W	7-15-86	112SDGV	75	591	7.50	10.5	3.3
6	42°45'35"N	85°06'58"W	7-21-86	333MCGN	290	769	7.22	13.0	.4
7	42°46'00"N	85°18'25"W	7-15-86	112SDGV	50	593	7.41	11.0	.5

Well number	Calcium, dissolved (mg/L as Ca)	Magnesium, dissolved (mg/L as Mg)	Sodium, dissolved (mg/L as Na)	Potassium, dissolved (mg/L as K)	Alkalinity, field (mg/L as CaCO_3)	Sulfide, total (mg/L as S)	Sulfate, dissolved (mg/L as SO_4)	Chloride, dissolved (mg/L as Cl)	Fluoride, dissolved (mg/L as F)	Bromide, dissolved (mg/L as Br)
1	58	18	2.6	0.80	204	<0.5	29	6.5	0.20	0.028
2	94	26	17	3.9	304	--	33	28	.20	.035
3	78	26	3.9	.60	210	--	34	41	.20	.063
4	72	24	12	2.0	285	<.5	17	6.0	.20	.021
5	83	28	5.6	1.0	252	<.5	45	19	<.10	.035
6	110	36	7.5	1.1	324	<.5	61	42	.20	.048
7	88	29	5.4	1.0	304	<.5	48	6.3	.10	.024

Well number	Silica, dissolved (mg/L as SiO_2)	Solids, residue at 180 $^{\circ}\text{C}$, dissolved (mg/L)	Nitrogen, NO_2+NO_3 , dissolved (mg/L as N)	Nitrogen, ammonia, dissolved (mg/L as N)	Aluminum, dissolved ($\mu\text{g}/\text{L}$ as Al)	Arsenic, dissolved ($\mu\text{g}/\text{L}$ as As)	Barium, dissolved ($\mu\text{g}/\text{L}$ as Ba)	Boron, dissolved ($\mu\text{g}/\text{L}$ as B)	Iron, dissolved ($\mu\text{g}/\text{L}$ as Fe)	Iron, ferrous, dissolved ($\mu\text{g}/\text{L}$ as Fe)
1	13	240	0.110	<0.010	<10	<1	--	10	150	--
2	15	400	--	--	<10	3	150	50	1,300	1,200
3	17	287	--	--	<10	2	53	10	880	810
4	17	314	<.100	.320	<10	<1	--	70	530	--
5	12	366	5.20	.050	<10	<1	--	20	19	--
6	19	464	<.100	.110	20	3	--	10	1,700	--
7	16	380	<.100	.090	<10	6	--	10	2,100	--

Table 4.--Physical and chemical characteristics for ground water in Barry County--Continued

Well number	Lithium, dis- solved ($\mu\text{g/L}$ as Li)	Manga- nese, dis- solved ($\mu\text{g/L}$ as Mn)	Stron- tium, dis- solved ($\mu\text{g/L}$ as Sr)	Zinc, dis- solved ($\mu\text{g/L}$ as Zn)	H-2/ H-1 stable- isotope ratio, (per mil)	O-18/ O-16 stable- isotope ratio, (per mil)	Carbon, organic, dis- solved (mg/L as C)
1	4	25	46	76	-65.0	-9.90	1.2
2	10	130	230	<3	-61.5	-9.20	2.8
3	12	47	79	56	-67.0	-10.10	.8
4	12	17	1,300	11	-61.5	-9.20	1.1
5	8	2	110	6	-67.0	-10.20	.6
6	12	45	140	14	-64.5	-9.70	1.4
7	9	46	360	13	-66.0	-9.90	1.1



EXPLANATION

●¹ SAMPLED WELL AND NUMBER

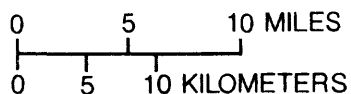


Table 5.--Physical and chemical characteristics for ground water in Bay County

[Analyses by U.S. Geological Survey. Geologic unit: 324SGNW, Saginaw Formation. Units of measure: $\mu\text{S}/\text{cm}$, microsiemens per centimeter at 25 degrees Celsius; $^{\circ}\text{C}$, degrees Celsius; mg/L , milligrams per liter; $\mu\text{g}/\text{L}$, micrograms per liter; pCi/L , picocuries per liter. --, no analysis made, <, less than. Alkalinity determined by use of the fixed-endpoint titration method on whole-water samples]

Well number	Latitude	Longitude	Date	Geo-logic unit	Depth of well, total (feet)	Specific conductance ($\mu\text{S}/\text{cm}$)	pH (stand-ard units)	Temperature water ($^{\circ}\text{C}$)	Oxygen, dis-solved (mg/L)
1	43°34'16"N	83°48'45"W	6-30-88	324SGNW	100	2,890	7.67	12.5	0.2
2	43°36'13"N	83°49'59"W	11-16-87	324SGNW	95	3,300	--	14.0	--
"	"	"	5-26-88	"	"	3,370	8.03	12.0	0

Table 5.--Physical and chemical characteristics for ground water in Bay County--Continued

Well number	Latitude	Longitude	Date	Geologic unit	Depth of well, total (feet)	Specific conductance ($\mu\text{S}/\text{cm}$)	pH (standard units)	Temperature water ($^{\circ}\text{C}$)	Oxygen, dissolved (mg/L)
3	43°37'33"N	83°53'40"W	11-16-87	324SGNW	87	1,800	--	16.5	--
4	43°46'42"N	84°04'42"W	7-07-88	324SGNW	381	1,350	7.55	10.0	0.4
5	43°49'10"N	84°05'08"W	7-16-87	324SGNW	200	1,090	7.64	13.0	0
6	43°49'30"N	83°58'37"W	11-16-87	324SGNW	82	5,500	--	15.0	--
7	43°53'01"N	84°05'28"W	7-16-87	324SGNW	150	928	7.73	11.5	.4
8	43°53'48"N	84°01'06"W	7-16-87	324SGNW	240	1,780	7.60	11.5	0

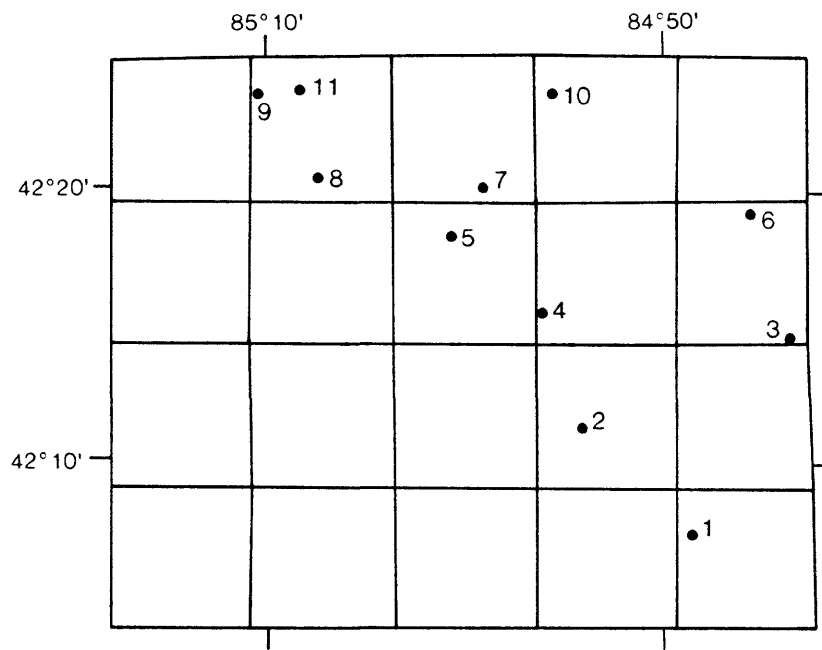
Well number	Calcium, dissolved (mg/L as Ca)	Magnesium, dissolved (mg/L as Mg)	Sodium, dissolved (mg/L as Na)	Potassium, dissolved (mg/L as K)	Alkalinity, field (mg/L as CaCO_3)	Sulfide, total (mg/L as S)	Sulfate, dissolved (mg/L as SO_4)	Chloride, dissolved (mg/L as Cl)	Fluoride, dissolved (mg/L as F)	Bromide, dissolved (mg/L as Br)
1	150	43	420	9.1	129	--	660	520	0.80	1.1
2	--	--	--	--	--	--	--	--	--	--
"	200	68	420	4.4	114	0.035	900	590	.80	1.1
3	--	--	--	--	--	--	--	--	--	--
4	51	16	220	4.4	200	--	100	270	.30	.82
5	98	34	92	4.4	206	<.02	280	100	.30	.31
6	--	--	--	--	--	--	--	--	--	--
7	100	32	50	2.7	179	<.02	370	4.2	.60	.018
8	240	68	85	2.9	137	.07	920	36	.50	.11

Well number	Silica, dissolved (mg/L as SiO_2)	Solids, residue at 180 $^{\circ}\text{C}$, dissolved (mg/L)	Aluminum, dissolved ($\mu\text{g}/\text{L}$ as Al)	Arsenic, dissolved ($\mu\text{g}/\text{L}$ as As)	Barium, dissolved ($\mu\text{g}/\text{L}$ as Ba)	Boron, dissolved ($\mu\text{g}/\text{L}$ as B)	Iron, dissolved ($\mu\text{g}/\text{L}$ as Fe)	Iron, ferrous, dissolved ($\mu\text{g}/\text{L}$ as Fe)	Lithium, dissolved ($\mu\text{g}/\text{L}$ as Li)	Manganese, dissolved ($\mu\text{g}/\text{L}$ as Mn)
1	7.5	1,920	<10	1	<100	830	740	670	40	57
2	--	--	--	--	--	--	--	--	--	--
"	12	2,330	<10	11	<100	480	1,200	850	40	160
3	--	--	--	--	--	--	--	--	--	--
4	7.6	798	<10	<1	27	450	220	210	39	12
5	7.8	739	<10	<1	12	440	500	490	39	22
6	--	--	--	--	--	--	--	--	--	--
7	11	682	<10	<1	10	280	500	480	24	36
8	13	1,530	10	<1	44	120	1,700	1,600	38	97

Table 5.--Physical and chemical characteristics for ground water in Bay County--Continued

Well number	Strontium, dissolved ($\mu\text{g/L}$ as Sr)	Zinc, dissolved ($\mu\text{g/L}$ as Zn)	Tritium, total (pCi/L)	C-13/C-12 stable-isotope ratio, (per mil)	Carbon-14 (percent modern)	H-2/H-1 stable-isotope ratio, (per mil)	O-18/O-16 stable-isotope ratio, (per mil)	S-34/S-32 stable-isotope ratio, (per mil)	Carbon, organic, dissolved (mg/L as C)
1	4,900	400	--	--	--	--	-14.30	--	3.4
2	--	--	--	--	--	-89.5	-12.70	--	--
"	4,800	140	<2.5	-13.00	<1.5	--	--	15.80	2.0
3	--	--	--	--	--	-99.5	-13.90	--	--
4	810	7	--	--	--	--	-15.15	--	1.1
5	1,400	380	--	-12.70	--	-109.5	-15.70	--	2.1
6	--	--	--	--	--	-103.0	-14.60	--	--
7	2,400	460	--	--	--	-65.0	-9.60	--	2.7
8	4,200	290	--	-10.70	--	-78.0	-11.10	--	3.7

Calhoun County



EXPLANATION

●¹ SAMPLED WELL AND NUMBER

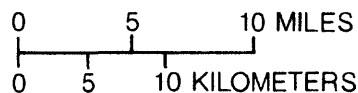


Table 6.--Physical and chemical characteristics for ground water in Calhoun County

[Analyses by U.S. Geological Survey. Geologic unit: 112SAND, sand; 112SDGV, sand and gravel; 324SGNW, Saginaw Formation; 337MRSL, Marshall Sandstone. Units of measure: $\mu\text{S}/\text{cm}$, microsiemens per centimeter at 25 degrees Celsius; $^{\circ}\text{C}$, degrees Celsius; mg/L , milligrams per liter; $\mu\text{g}/\text{L}$, micrograms per liter; pCi/L , picocuries per liter. --, no analysis made; <, less than. Alkalinity determined by use of the fixed-endpoint titration method on whole-water samples]

Well number	Latitude	Longitude	Date	Geo-logic unit	Depth of well, total (feet)	Specific conductance ($\mu\text{S}/\text{cm}$)	pH (standard units)	Temperature water ($^{\circ}\text{C}$)	Oxygen, dissolved (mg/L)
1	42°08'11"N	84°49'08"W	7-09-86	337MRSL	144	618	7.23	11.0	1.0
2	42°12'09"N	84°54'37"W	6-27-88	337MRSL	330	578	7.33	12.0	.4

Table 6.--Physical and chemical characteristics for ground water in Calhoun County--Continued

Well number	Latitude	Longitude	Date	Geo-logic unit	Depth of well, total (feet)	Specific conductance ($\mu\text{S}/\text{cm}$)	pH (standard units)	Temperature water ($^{\circ}\text{C}$)	Oxygen, dissolved (mg/L)
3	42°15'16"N	84°44'15"W	7-14-86	337MRSL	254	630	7.32	12.0	0.3
4	42°16'15"N	84°56'50"W	7-22-86	337MRSL	100	550	7.24	11.0	.2
"	"	"	5-10-88	"	"	527	--	11.5	--
5	42°19'08"N	85°01'24"W	7-22-86	112SAND	102	823	7.10	12.0	.2
6	42°19'59"N	84°46'27"W	7-22-86	112SDGV	52	440	7.37	12.5	.1
7	42°20'51"N	84°59'48"W	7-22-86	112SDGV	54	801	7.24	14.0	1.0
8	42°21'12"N	85°07'56"W	5-15-87	337MRSL	149	561	7.43	12.0	1.1
9	42°24'15"N	85°10'57"W	6-27-88	337MRSL	140	594	7.55	13.0	.3
10	42°24'25"N	84°56'23"W	5-12-87	324SGNW	60	749	7.32	11.0	.1
11	42°24'25"N	85°08'53"W	5-15-87	112SAND	106	645	7.23	11.0	1.3

Well number	Calcium, dissolved (mg/L as Ca)	Magnesium, dissolved (mg/L as Mg)	Sodium, dissolved (mg/L as Na)	Potassium, dissolved (mg/L as K)	Alkalinity, field (mg/L as CaCO_3)	Sulfide, total (mg/L as S)	Sulfate, dissolved (mg/L as SO_4)	Chloride, dissolved (mg/L as Cl)	Fluoride, dissolved (mg/L as F)	Bromide, dissolved (mg/L as Br)
1	73	24	38	2.0	290	<0.5	4.5	48	0.20	0.15
2	81	23	15	1.1	288	--	17	21	.30	.059
3	95	27	7.8	1.2	270	<.5	41	27	.20	.057
4	79	22	5.8	.90	221	<.5	61	24	.10	.040
"	--	--	--	--	--	.02	--	--	--	--
5	92	31	36	2.3	394	<.5	60	84	.20	.033
6	67	18	3.1	.60	326	<.5	24	4.8	.20	.017
7	130	37	9.2	1.7	262	<.5	110	20	.10	.054
8	78	23	8.0	.90	241	--	43	20	.10	.10
9	92	28	4.3	.90	270	<.02	66	8.0	.30	<.010
10	110	31	9.5	2.3	300	--	69	34	.20	.090
11	85	28	6.2	.80	311	--	54	16	.10	.045

Well number	Silica, dissolved (mg/L as SiO_2)	Solids, residue at 180 $^{\circ}\text{C}$, dissolved (mg/L)	Nitrogen, NO_2+NO_3 , dissolved (mg/L as N)	Nitrogen, ammonia, dissolved (mg/L as N)	Aluminum, dissolved ($\mu\text{g}/\text{L}$ as Al)	Arsenic, dissolved ($\mu\text{g}/\text{L}$ as As)	Barium, dissolved ($\mu\text{g}/\text{L}$ as Ba)	Boron, dissolved ($\mu\text{g}/\text{L}$ as B)	Iron, dissolved ($\mu\text{g}/\text{L}$ as Fe)	Iron, ferrous, dissolved ($\mu\text{g}/\text{L}$ as Fe)
1	17	367	<0.100	0.210	<10	3	--	110	480	--
2	15	351	--	--	<10	<1	110	50	2,200	1,900

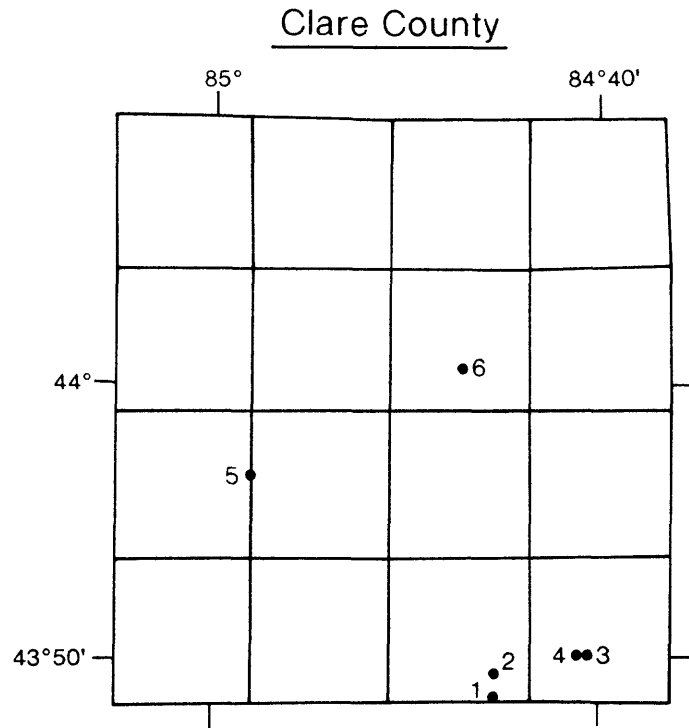
Table 6.--Physical and chemical characteristics for ground water in Calhoun County--Continued

Well number	Silica, dissolved (mg/L as SiO ₂)	Solids, residue at 180 °C, dissolved (mg/L)	Nitrogen, NO ₂ +NO ₃ , dissolved (mg/L as N)	Nitrogen, ammonia, dissolved (mg/L as N)	Aluminum, dissolved (μg/L as Al)	Arsenic, dissolved (μg/L as As)	Barium, dissolved (μg/L as Ba)	Boron, dissolved (μg/L as B)	Iron, dissolved (μg/L as Fe)	Iron, ferrous, dissolved (μg/L as Fe)
3	14	387	<0.100	0.070	<10	2	--	20	700	--
4	13	343	<.100	.050	<10	1	--	10	610	--
"	--	--	--	--	--	--	--	--	--	--
5	13	546	2.40	.110	<10	<1	--	30	14	--
6	16	270	<.100	.100	<10	7	--	<10	2,100	--
7	12	573	<.100	.070	<10	1	--	20	1,900	--
8	14	324	--	--	<10	2	140	10	490	--
9	12	361	--	--	<10	1	120	<10	23	<20
10	14	460	--	--	<10	2	85	60	1,300	1,100
11	16	353	--	--	<10	<1	240	10	63	<20

Well number	Lithium, dissolved (μg/L as Li)	Manganese, dissolved (μg/L as Mn)	Strontium, dissolved (μg/L as Sr)	Zinc, dissolved (μg/L as Zn)	Tritium, total (pCi/L)	C-13/C-12 stable isotope ratio, (per mil)	Carbon-14 (percent modern)	H-2/H-1 stable isotope ratio, (per mil)	O-18/O-16 stable isotope ratio, (per mil)	S-34/S-32 stable isotope ratio, (per mil)
1	12	22	320	8	--	--	--	-58.0	-9.10	--
2	12	48	140	<3	--	--	--	--	-9.45	--
3	8	46	110	5	--	--	--	-63.5	-9.80	--
4	10	62	79	6	--	--	--	-63.5	-9.60	--
"	--	--	--	--	75	-11.60	60.9	--	--	6.52
5	9	310	120	47	--	--	--	-62.0	-9.70	--
6	7	37	68	73	--	-12.40	--	-64.0	-9.70	--
7	11	170	110	190	--	--	--	-64.0	-9.70	--
8	11	69	120	19	--	-12.90	--	-63.0	-9.70	--
9	13	15	77	7	--	--	--	--	-10.15	--
10	20	44	340	25	--	--	--	-60.5	-9.40	--
11	11	40	90	290	--	-11.60	--	-63.5	-9.80	--

Table 6.--Physical and chemical characteristics for ground water in Calhoun County--Continued

Well number	Carbon, organic, dis- solved (mg/L as C)
1	0.8
2	6.0
3	.5
4	.9
"	--
5	1.0
6	2.1
7	1.0
8	1.1
9	2.2
10	1.6
11	.9



EXPLANATION

●¹ SAMPLED WELL AND NUMBER

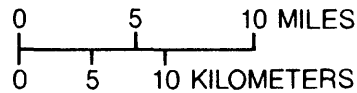


Table 7.--Physical and chemical characteristics for ground water in Clare County

[Analyses by U.S. Geological Survey. Geologic unit: 112SAND, sand; 112SDGV, sand and gravel; 324SGNW, Saginaw Formation. Units of measure: $\mu\text{S/cm}$, microsiemens per centimeter at 25 degrees Celsius; $^{\circ}\text{C}$, degrees Celsius; mg/L , milligrams per liter; $\mu\text{g/L}$, micrograms per liter. --, no analysis made; <, less than. Alkalinity determined by use of the fixed-endpoint titration method on whole-water samples]

Well number	Latitude	Longitude	Date	Geo-logic unit	Depth of well, total (feet)	Specific conductance ($\mu\text{S/cm}$)	pH (stand-ard units)	Temperature water ($^{\circ}\text{C}$)	Oxygen, dis-solved (mg/L)
1	43°49'03"N	84°46'06"W	8-04-86	112SDGV	89	1,010	7.26	10.5	0
2	43°50'22"N	84°46'06"W	6-24-87	112SDGV	163	398	7.77	11.0	0
3	43°51'04"N	84°41'10"W	7-02-87	324SGNW	728	37,500	7.05	10.0	0

Table 7.--Physical and chemical characteristics for ground water in Clare County--Continued

Well number	Latitude	Longitude	Date	Geo-logic unit	Depth of well, total (feet)	Specific conductance ($\mu\text{S}/\text{cm}$)	pH (standard units)	Temperature water ($^{\circ}\text{C}$)	Oxygen, dissolved (mg/L)
4	43°51'04"N	84°41'11"W	7-09-87	112SAND	63	--	--	--	--
5	43°57'30"N	84°58'46"W	6-24-87	112SAND	68	347	7.71	10.5	4.7
6	44°01'18"N	84°47'48"W	8-04-86	112SDGV	212	340	7.39	9.5	.8

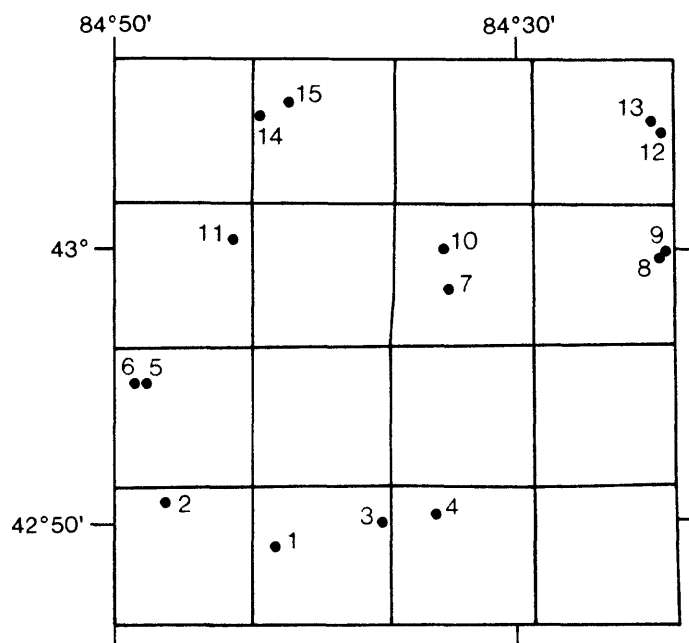
Well number	Calcium, dissolved (mg/L as Ca)	Magnesium, dissolved (mg/L as Mg)	Sodium, dissolved (mg/L as Na)	Potassium, dissolved (mg/L as K)	Alkalinity, field (mg/L as CaCO_3)	Sulfide, total (mg/L as S)	Sulfate, dissolved (mg/L as SO_4)	Chloride, dissolved (mg/L as Cl)	Fluoride, dissolved (mg/L as F)	Bromide, dissolved (mg/L as Br)
1	140	35	31	2.3	346	<0.5	270	41	0.30	0.21
2	33	15	36	1.5	200	.05	32	.90	.90	<.010
3	910	250	7,700	53	165	.04	1,400	13,000	.30	26
4	--	--	--	--	--	--	--	--	--	--
5	53	16	2.2	.50	314	--	18	1.2	.10	<.010
6	48	15	3.0	.60	181	<.5	11	2.2	<.10	.026

Well number	Silica, dissolved (mg/L as SiO_2)	Solids, residue at 180 $^{\circ}\text{C}$, dissolved (mg/L)	Nitrogen, NO_2+NO_3 , dissolved (mg/L as N)	Nitrogen, ammonia, dissolved (mg/L as N)	Aluminum, dissolved ($\mu\text{g}/\text{L}$ as Al)	Arsenic, dissolved ($\mu\text{g}/\text{L}$ as As)	Barium, dissolved ($\mu\text{g}/\text{L}$ as Ba)	Boron, dissolved ($\mu\text{g}/\text{L}$ as B)	Iron, dissolved ($\mu\text{g}/\text{L}$ as Fe)
1	13	715	<0.100	0.240	<10	3	--	70	1,400
2	12	241	--	--	<10	13	100	150	240
3	11	24,300	--	--	<10	1	200	2,200	5,600
4	--	--	--	--	--	--	--	--	--
5	9.8	209	--	--	<10	<1	13	<10	6
6	12	189	<.100	.050	<10	1	--	<10	250

Table 7.--Physical and chemical characteristics for ground water in Clare County--Continued

Well number	Iron, ferrous, dis- solved ($\mu\text{g/L}$ as Fe)	Lithium, dis- solved ($\mu\text{g/L}$ as Li)	Manga- nese, dis- solved ($\mu\text{g/L}$ as Mn)	Stron- tium, dis- solved ($\mu\text{g/L}$ as Sr)	Zinc, dis- solved ($\mu\text{g/L}$ as Zn)	C-13/ C-12 stable- isotope ratio, (per mil)	H-2/ H-1 stable- isotope ratio, (per mil)	O-18/ O-16 stable- isotope ratio, (per mil)	Carbon, organic, dis- solved (mg/L as C)
1	--	14	120	1,100	13	-13.50	-69.0	-10.20	3.0
2	200	10	20	990	310	--	-69.5	-10.30	4.8
3	3,800	140	270	8,600	90	-13.00	-66.0	-9.80	.8
4	--	--	--	--	--	--	-66.0	-9.95	--
5	<20	7	1	44	17	--	-72.5	-10.80	8.2
6	--	<4	26	47	15	--	-74.5	-10.90	.8

Clinton County



EXPLANATION

●¹ SAMPLED WELL AND NUMBER

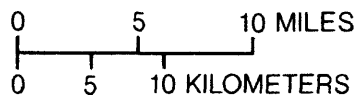


Table 8.--Physical and chemical characteristics for ground water in Clinton County

[Analyses by U.S. Geological Survey. Geologic unit: 112GRVL, gravel; 112SDCL, sand and clay; 112SDGV, sand and gravel; 324SGNW, Saginaw Formation. Units of measure: $\mu\text{S}/\text{cm}$, microsiemens per centimeter at 25 degrees Celsius; $^{\circ}\text{C}$, degrees Celsius; mg/L , milligrams per liter; $\mu\text{g}/\text{L}$, micrograms per liter. --, no analysis made; <, less than. Alkalinity determined by use of the fixed-endpoint titration method on whole-water samples]

Well number	Latitude	Longitude	Date	Geologic unit	Depth of well, total (feet)	Specific conductance ($\mu\text{S}/\text{cm}$)	pH (standard units)	Temperature water ($^{\circ}\text{C}$)	Oxygen, dissolved (mg/L)
1	42°49'37"N	84°42'14"W	4-30-87	324SGNW	200	660	7.14	11.0	0.1
2	42°51'15"N	84°47'55"W	8-06-86	324SGNW	305	557	7.39	11.5	.7

Table 8.--Physical and chemical characteristics for ground water in Clinton County--Continued

Well number	Latitude	Longitude	Date	Geo-logic unit	Depth of well, total (feet)	Specific conductance ($\mu\text{S}/\text{cm}$)	pH (stand-ard units)	Temperature water ($^{\circ}\text{C}$)	Oxygen, dis-solved (mg/L)
3	42°50'32"N	84°36'56"W	8-06-86	324SGNW	155	505	7.49	11.0	1.5
4	42°50'48"N	84°34'10"W	7-07-86	324SGNW	462	556	7.21	11.5	.2
5	42°55'45"N	84°49'02"W	8-06-86	112GRVL	95	904	7.11	12.0	.1
6	42°55'45"N	84°49'05"W	5-11-87	324SGNW	355	642	7.61	12.0	.2
7	42°59'11"N	84°33'34"W	7-07-86	112SDGV	170	456	7.51	12.5	.3
8	43°00'17"N	84°22'47"W	5-08-87	112SDGV	46	617	7.78	12.5	7.4
9	43°00'22"N	84°22'26"W	5-08-87	324SGNW	345	627	7.27	12.0	.4
10	43°00'39"N	84°33'41"W	7-07-86	324SGNW	501	610	7.30	12.0	.3
11	43°00'56"N	84°44'25"W	5-11-87	112GRVL	150	893	7.51	11.0	.2
12	43°04'56"N	84°22'50"W	5-08-87	112SDGV	79	825	7.51	11.0	.8
13	43°05'18"N	84°23'16"W	5-08-87	324SGNW	400	1,110	7.43	12.5	1.4
14	43°05'40"N	84°43'06"W	6-13-88	324SGNW	410	588	7.30	13.5	.1
15	43°06'04"N	84°41'35"W	5-18-87	112SDCL	177	554	7.62	11.5	4.0

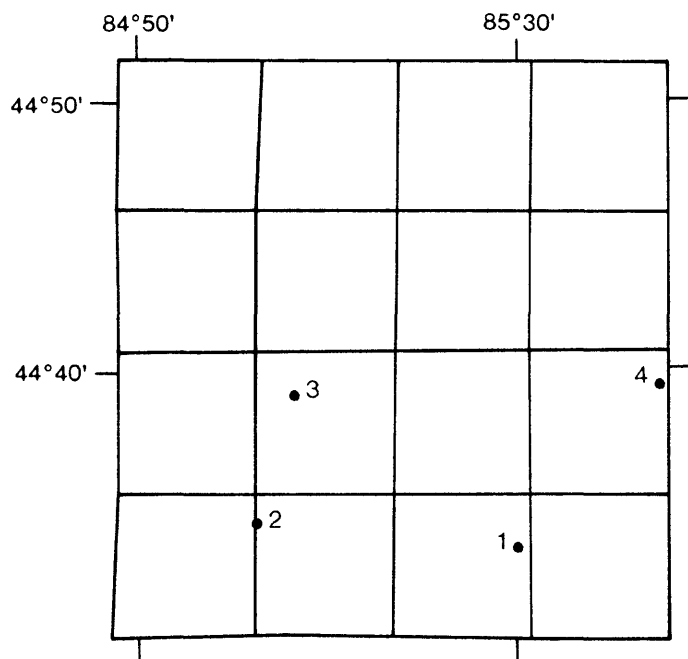
Well number	Calcium, dis-solved (mg/L as Ca)	Magne-sium, dis-solved (mg/L as Mg)	Sodium, dis-solved (mg/L as Na)	Potas-sium, dis-solved (mg/L as K)	Alka-linity, field (mg/L as CaCO_3)	Sulfide, total (mg/L as S)	Sulfate, dis-solved (mg/L as SO_4)	Chlo-ride, dis-solved (mg/L as Cl)	Fluo-ride, dis-solved (mg/L as F)	Bromide, dis-solved (mg/L as Br)
1	85	33	6.8	1.8	520	--	2.3	1.1	0.60	0.029
2	69	32	13	2.2	316	<0.5	8.4	1.2	.60	.013
3	62	24	20	1.6	283	<.5	4.8	1.3	.70	.014
4	71	26	11	2.6	297	<.5	17	2.6	.40	.026
5	120	43	11	1.8	358	<.5	120	20	.20	.073
6	78	32	12	1.8	362	--	10	1.5	.50	.033
7	38	25	33	2.2	229	<.5	17	6.3	1.2	.028
8	72	25	26	2.5	254	--	58	15	.30	.080
9	73	25	27	2.4	281	--	52	15	.30	.093
10	59	29	41	2.2	293	<.5	42	13	.50	.088
11	70	49	45	2.6	423	--	67	3.8	.70	.078
12	87	33	25	2.1	291	--	74	40	.70	.14
13	110	27	79	5.8	260	--	99	160	.40	.61
14	95	32	3.9	.90	308	<.02	68	3.9	.30	.042
15	72	22	4.9	.70	222	--	30	7.8	.20	.037

Table 8.--Physical and chemical characteristics for ground water in Clinton County--Continued

Well number	Silica, dissolved (mg/L as SiO ₂)	Solids, residue at 180 °C, dissolved (mg/L)	Nitrogen, NO ₂ +NO ₃ , dissolved (mg/L as N)	Nitrogen, ammonia, dissolved (mg/L as N)	Aluminum, dissolved (µg/L as Al)	Arsenic, dissolved (µg/L as As)	Barium, dissolved (µg/L as Ba)	Boron, dissolved (µg/L as B)	Iron, dissolved (µg/L as Fe)
1	13	360	--	--	<10	<1	110	60	660
2	18	316	<0.100	0.270	<10	6	--	70	530
3	17	281	<.100	.250	<10	<1	--	130	230
4	9.3	324	<.100	.290	<10	<1	--	210	430
5	15	553	<.100	.070	<10	1	--	30	4,100
6	15	344	--	--	<10	<1	120	100	560
7	17	266	<.100	.360	<10	15	--	190	250
8	10	364	--	--	10	<1	72	210	21
9	11	363	--	--	<10	1	75	210	430
10	12	374	<.100	.240	<10	<1	--	360	280
11	19	508	--	--	<10	17	67	310	930
12	16	451	--	--	<10	6	110	90	900
13	8.8	689	--	--	<10	1	38	470	570
14	14	382	--	--	<10	<1	42	<10	420
15	12	301	--	--	<10	<1	58	20	7

Well number	Iron, ferrous, dissolved (µg/L as Fe)	Lithium, dissolved (µg/L as Li)	Manganese, dissolved (µg/L as Mn)	Strontium, dissolved (µg/L as Sr)	Zinc, dissolved (µg/L as Zn)	C-13/C-12 stable-isotope ratio, (per mil)	H-2/H-1 stable-isotope ratio, (per mil)	O-18/O-16 stable-isotope ratio, (per mil)	Carbon, organic, dissolved (mg/L as C)
1	600	37	15	460	54	--	-64.0	-9.50	1.5
2	--	18	10	820	660	--	-60.0	-9.30	1.5
3	--	16	190	710	610	--	-62.0	-9.50	1.6
4	--	30	15	890	12	--	-57.5	-8.70	1.4
5	--	9	91	240	24	--	-63.0	-9.80	1.6
6	400	20	16	550	31	--	-61.5	-9.40	1.7
7	--	14	10	1,400	17	--	-65.0	-9.90	.9
8	--	33	3	1,100	26	-12.10	-66.5	-9.70	1.1
9	400	31	17	1,200	15	-12.90	-67.0	-9.60	1.1
10	--	32	14	810	11	-14.20	-62.0	-9.50	1.0
11	850	28	16	1,500	25	--	-56.0	-8.70	1.4
12	--	24	61	1,300	12	--	-66.5	-9.90	1.4
13	550	58	14	3,000	12	-13.40	-83.5	-12.00	.7
14	--	13	68	91	11	--	-66.0	-9.85	1.4
15	<20	12	<1	130	9	--	-67.5	-10.20	.7

Crawford County



EXPLANATION

●¹ SAMPLED WELL AND NUMBER

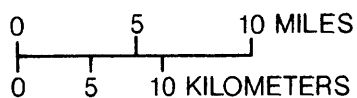


Table 9.--Physical and chemical characteristics for ground water in Crawford County

[Analyses by U.S. Geological Survey. Geologic unit: 112SAND, sand; 112SDGV, sand and gravel; 337MRS�, Marshall Sandstone. Units of measure: $\mu\text{S}/\text{cm}$, microsiemens per centimeter at 25 degrees Celsius; $^{\circ}\text{C}$, degrees Celsius; mg/L , milligrams per liter; $\mu\text{g}/\text{L}$, micrograms per liter. --, no analysis made; <, less than. Alkalinity determined by use of the fixed-endpoint titration method on whole-water samples]

Well number	Latitude	Longitude	Date	Geo-logic unit	Depth of well, total (feet)	Specific conductance ($\mu\text{S}/\text{cm}$)	pH (standard units)	Temperature water ($^{\circ}\text{C}$)	Oxygen, dissolved (mg/L)
1	44°34'06"N	84°30'30"W	6-27-89	337MRS�	480 ^a	3,110	6.95	12.0	0.2
2	44°35'23"N	84°44'18"W	7-14-87	112SDGV	122	334	7.67	10.0	10.5
3	44°40'00"N	84°42'16"W	8-27-86	112SDGV	210	338	7.67	9.0	5.7
4	44°40'12"N	84°23'23"W	7-15-87	112SAND	122	304	7.95	10.0	.4

Table 9.--Physical and chemical characteristics for ground water in Crawford County--Continued

Well number	Calcium, dissolved (mg/L as Ca)	Magnesium, dissolved (mg/L as Mg)	Sodium, dissolved (mg/L as Na)	Potassium, dissolved (mg/L as K)	Alkalinity, field (mg/L as CaCO ₃)	Sulfide, total (mg/L as S)	Sulfate, dissolved (mg/L as SO ₄)	Chloride, dissolved (mg/L as Cl)	Fluoride, dissolved (mg/L as F)	Bromide, dissolved (mg/L as Br)
1	180	39	390	8.0	158	<0.02	250	730	0.40	2.4
2	60	11	1.2	.40	181	--	11	1.1	<.10	.012
3	48	12	4.0	.60	168	<.5	4.8	5.3	<.10	.052
4	35	12	16	.80	181	.02	7.7	3.2	.30	.012

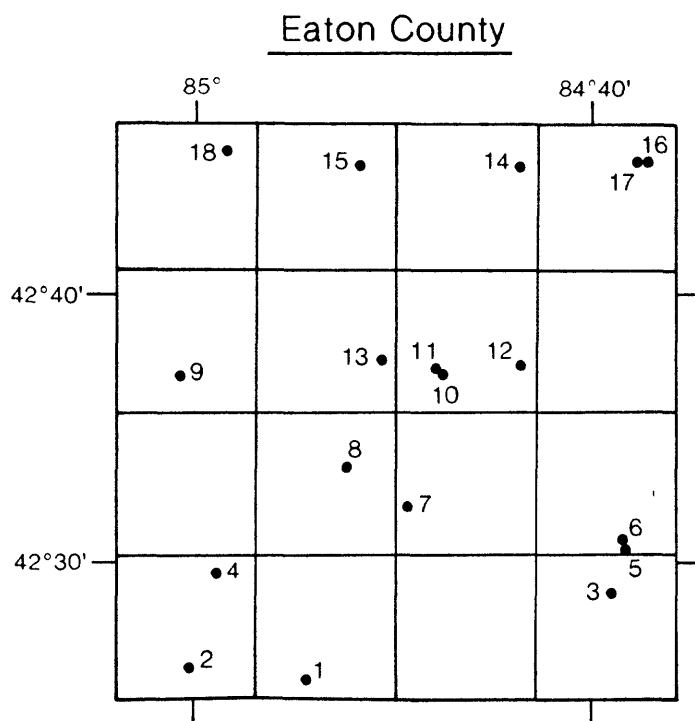
Well number	Silica, dissolved (mg/L as SiO ₂)	Solids, residue at 180 °C, dissolved (mg/L)	Nitrogen, nitrite, dissolved (mg/L as N)	Nitrogen, NO ₂ +NO ₃ , dissolved (mg/L as N)	Nitrogen, ammonia, dissolved (mg/L as N)	Aluminum, dissolved (μg/L as Al)	Arsenic, dissolved (μg/L as As)	Barium, dissolved (μg/L as Ba)	Boron, dissolved (μg/L as B)	Copper, dissolved (μg/L as Cu)
1	11	1,930	--	--	--	<10	<1	<100	350	2
2	8.0	200	--	--	--	<10	<1	9	20	--
3	11	181	<0.010	0.310	<0.010	<10	<1	--	10	--
4	13	177	--	--	--	<10	8	19	30	--

Well number	Iron, dissolved (μg/L as Fe)	Iron, ferrous, dissolved (μg/L as Fe)	Lead, dissolved (μg/L as Pb)	Lithium, dissolved (μg/L as Li)	Manganese, dissolved (μg/L as Mn)	Strontium, dissolved (μg/L as Sr)	Zinc, dissolved (μg/L as Zn)	C-13/C-12 stable isotope ratio, (per mil)	H-2/H-1 stable isotope ratio, (per mil)	O-18/O-16 stable isotope ratio, (per mil)
1	860	--	1	30	68	3,600	80	-16.70	-92.5	-13.15
2	<3	<20	--	7	<1	39	150	--	-83.5	-12.40
3	<3	--	--	5	<1	72	7	--	-79.0	-12.00
4	58	20	--	<4	15	250	200	--	-77.0	-11.50

Table 9.--Physical and chemical characteristics for ground water in Crawford County--Continued

Well number	S-34/ S-32 stable- isotope ratio, (per mil)	Carbon, organic, dis- solved (mg/L as C)
1	24.90	--
2	--	1.2
3	--	.4
4	--	1.4

^a Depth represents top
of sampled interval.



EXPLANATION

●¹ SAMPLED WELL AND NUMBER

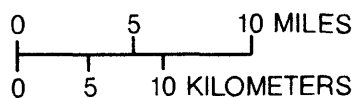


Table 10.--Physical and chemical characteristics for ground water in Eaton County

[Analyses by U.S. Geological Survey. Geologic unit: 112GRVL, gravel; 112SDGV, sand and gravel; 112SDCL, sand and clay; 324SGNW, Saginaw Formation; 333MCGN, Michigan Formation; 337MRSL, Marshall Sandstone. Units of measure: $\mu\text{S}/\text{cm}$, microsiemens per centimeter at 25 degrees Celsius; $^{\circ}\text{C}$, degrees Celsius; mg/L , milligrams per liter; $\mu\text{g}/\text{L}$, micrograms per liter; pCi/L , picocuries per liter. --, no analysis made; <, less than. Alkalinity determined by use of the fixed-endpoint titration method on whole-water samples]

Well number	Latitude	Longitude	Date	Geo-logic unit	Depth of well, total (feet)	Specific conductance ($\mu\text{S}/\text{cm}$)	pH (standard units)	Temperature water ($^{\circ}\text{C}$)	Oxygen, dissolved (mg/L)
1	42°26'24"N	84°55'10"W	7-10-86	324SGNW	230	1,360	6.99	11.5	1.3
2	42°26'53"N	85°00'58"W	8-07-86	333MCGN	280	1,400	7.33	11.0	.6

Table 10.--Physical and chemical characteristics for ground water in Eaton County--Continued

Well number	Latitude	Longitude	Date	Geo-logic unit	Depth of well, total (feet)	Specific conductance ($\mu\text{S}/\text{cm}$)	pH (standard units)	Temperature water ($^{\circ}\text{C}$)	Oxygen, dissolved (mg/L)
3	42°28'32"N	84°39'44"W	6-16-88	337MRS	410	1,060	7.47	13.0	0
4	42°30'11"N	84°59'42"W	5-12-87	333MCGN	160	643	7.45	13.0	.2
5	42°31'03"N	84°39'02"W	7-10-86	324SGNW	280	911	7.26	10.5	.6
6	42°31'27"N	84°39'12"W	7-10-86	112SDGV	69	816	7.15	10.0	.1
7	42°32'44"N	84°50'05"W	7-08-86	112GRVL	113	581	7.30	10.0	.4
8	42°34'07"N	84°53'10"W	5-11-88	324SGNW	100	568	--	11.5	--
"	"	"	5-12-87	"	"	593	7.63	11.5	.3
9	42°37'30"N	85°01'35"W	7-10-86	112SDCL	183	661	7.47	10.5	.7
10	42°37'35"N	84°48'28"W	6-29-88	324SGNW	120	672	7.55	12.0	.3
11	42°37'37"N	84°48'37"W	6-27-88	337MRS	556 ^a	6,830	7.41	12.5	0
"	"	"	"	"	486 ^a	5,810	7.45	12.5	.2
12	42°37'49"N	84°44'26"W	7-08-86	324SGNW	200	1,100	6.90	11.5	.1
13	42°38'02"N	84°51'23"W	6-07-88	337MRS	500	1,720	7.66	12.0	.4
14	42°45'06"N	84°44'29"W	7-07-86	324SGNW	360	634	7.26	12.0	.8
15	42°45'07"N	84°52'36"W	6-20-88	333MCGN	535	546	7.42	13.5	.6
16	42°45'19"N	84°38'24"W	7-07-86	324SGNW	440	821	7.09	11.0	1.0
17	42°45'19"N	84°38'29"W	6-15-87	324SGNW	441	870	7.12	12.0	4.0
18	42°45'39"N	84°59'12"W	7-21-86	112SDGV	175	606	7.32	11.0	.6

Well number	Calcium, dissolved (mg/L as Ca)	Magnesium, dissolved (mg/L as Mg)	Sodium, dissolved (mg/L as Na)	Potassium, dissolved (mg/L as K)	Alkalinity, field (mg/L as CaCO_3)	Sulfide, total (mg/L as S)	Sulfate, dissolved (mg/L as SO_4)	Chloride, dissolved (mg/L as Cl)	Fluoride, dissolved (mg/L as F)	Bromide, dissolved (mg/L as Br)
1	170	50	77	3.7	394	<0.5	120	230	0.20	0.16
2	68	24	210	6.3	314	<.5	89	240	.30	.90
3	82	28	110	13	291	.02	99	150	.30	.46
4	84	31	8.9	4.7	350	--	19	1.3	.40	.045
5	150	30	12	3.9	271	<.5	260	17	.20	.032
6	130	31	18	2.7	352	<.5	98	39	.30	.075
7	86	21	7.3	2.2	254	<.5	58	20	.10	.031
8	--	--	--	--	--	--	--	--	--	--
"	82	28	5.4	1.0	282	--	34	5.7	.30	.042
9	92	34	6.8	1.2	347	<.5	36	7.2	.20	.038
10	98	37	7.7	3.1	381	<.02	8.0	1.2	.50	.021
11	220	62	1,200	17	191	<.02	350	2,000	.50	9.6
"	190	50	980	15	192	<.02	380	1,600	.50	7.3

Table 10.--Physical and chemical characteristics for ground water in Eaton County--Continued

Well number	Calcium, dissolved (mg/L as Ca)	Magnesium, dissolved (mg/L as Mg)	Sodium, dissolved (mg/L as Na)	Potassium, dissolved (mg/L as K)	Alkalinity, field (mg/L as CaCO ₃)	Sulfide, total (mg/L as S)	Sulfate, dissolved (mg/L as SO ₄)	Chloride, dissolved (mg/L as Cl)	Fluoride, dissolved (mg/L as F)	Bromide, dissolved (mg/L as Br)
12	160	51	28	2.5	455	<0.5	160	72	0.10	0.17
13	70	20	310	6.9	391	<.02	630	58	1.2	.25
14	78	27	20	2.3	320	<.5	32	9.6	.40	.065
15	50	23	55	3.1	356	<.02	6.8	1.9	.60	.018
16	110	35	17	1.2	352	<.5	63	33	.30	.19
17	110	38	16	1.3	398	--	80	29	.30	.095
18	87	30	6.0	1.1	321	<.5	33	7.5	.30	<.010

Well number	Silica, dissolved (mg/L as SiO ₂)	Solids, residue at 180 °C, dissolved (mg/L)	Nitrogen, NO ₂ +NO ₃ , dissolved (mg/L as N)	Nitrogen, ammonia, dissolved (mg/L as N)	Aluminum, dissolved (μg/L as Al)	Arsenic, dissolved (μg/L as As)	Barium, dissolved (μg/L as Ba)	Boron, dissolved (μg/L as B)	Iron, dissolved (μg/L as Fe)	Iron, ferrous, dissolved (μg/L as Fe)
1	15	965	<0.100	0.160	<10	<1	--	80	1,800	--
2	9.5	805	<.100	.550	<10	2	--	790	400	--
3	7.1	655	--	--	20	<1	29	1,700	890	890
4	14	369	--	--	<10	<1	130	360	2,600	1,700
5	9.3	665	<.100	.200	<10	<1	--	360	590	--
6	11	569	<.100	.280	10	2	--	60	2,800	--
7	9.3	370	.210	.060	<10	<1	--	20	71	--
8	--	--	--	--	--	--	--	--	--	--
"	18	348	--	--	<10	7	100	10	400	300
9	19	397	<.100	.220	<10	3	--	20	1,100	--
10	5.0	405	--	--	<10	<1	150	70	550	520
11	7.9	4,500	--	--	<10	5	<100	2,200	1,600	1,100
"	8.4	3,630	--	--	<10	5	<100	2,100	1,400	1,100
12	15	809	<.100	.130	<10	2	--	30	2,000	--
13	8.9	1,400	--	--	<10	4	41	4,400	340	170
14	13	372	<.100	.190	<10	1	--	240	440	--
15	13	331	--	--	<10	5	170	550	700	--
16	17	511	<.100	.220	<10	3	--	40	1,100	--
17	18	500	--	--	<10	3	130	30	1,100	1,000
18	19	357	<.100	.130	10	10	--	20	1,200	--

Table 10.--Physical and chemical characteristics for ground water in Eaton County--Continued

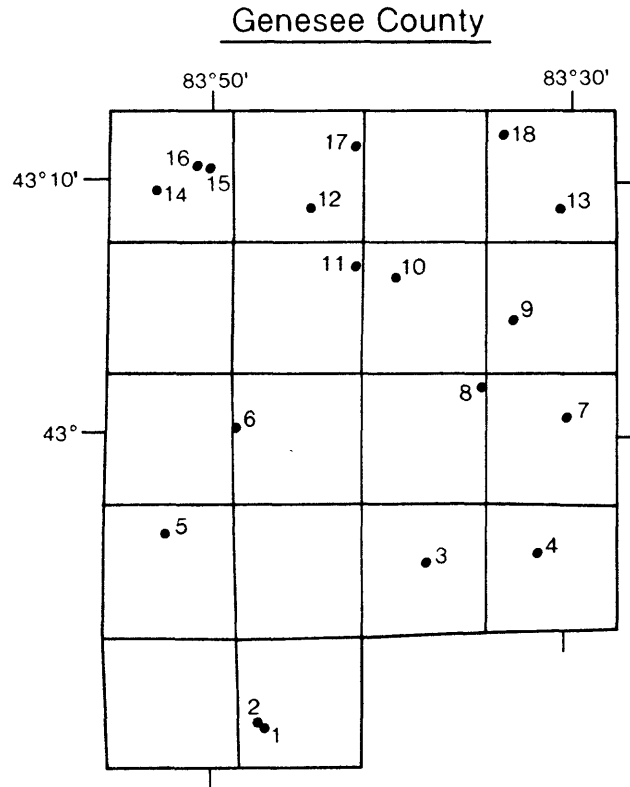
Well number	Lithium, dissolved ($\mu\text{g/L}$ as Li)	Manganese, dissolved ($\mu\text{g/L}$ as Mn)	Strontium, dissolved ($\mu\text{g/L}$ as Sr)	Zinc, dissolved ($\mu\text{g/L}$ as Zn)	Tritium, total (pCi/L)	Radium-226, dissolved, radon method (pCi/L)	Radium-228, dissolved (pCi/L as Ra-228)	Uranium, natural dissolved ($\mu\text{g/L}$ as U)	C-13/C-12 stable-isotope ratio, (per mil)	Carbon-14 (percent modern)
1	16	140	240	19	--	--	--	--	-14.10	--
2	33	11	1,800	31	--	--	--	--	--	--
3	39	23	3,500	26	--	--	--	--	--	--
4	24	28	1,100	55	--	--	--	--	--	--
5	20	110	1,900	11	--	--	--	--	--	--
6	12	260	200	26	--	--	--	--	-13.90	--
7	11	350	120	19	--	--	--	--	-12.60	--
8	--	--	--	--	4.5	--	--	--	-12.50	60.2
"	17	98	120	80	--	--	--	--	--	--
9	14	32	620	20	--	--	--	--	--	--
10	34	15	400	8	<2.5	0.97	1.3	0.01	-13.50	65.9
11	100	50	7,200	130	<2.5	4.5	11	.16	-14.10	1.4
"	90	48	6,200	100	<2.5	4.3	8.3	.03	-13.80	2.6
12	15	77	160	12	--	--	--	--	-12.60	--
13	55	10	830	44	--	--	--	--	--	--
14	25	13	420	13	--	--	--	--	--	--
15	20	9	850	490	--	--	--	--	--	--
16	18	41	230	20	--	--	--	--	-13.20	--
17	21	53	220	16	--	--	--	--	--	--
18	11	25	150	9	--	--	--	--	-13.80	--

Well number	H-2/H-1 stable-isotope ratio, (per mil)	O-18/O-16 stable-isotope ratio, (per mil)	S-34/S-32 stable-isotope ratio, (per mil)	Carbon, organic, dissolved (mg/L as C)
1	-61.5	-9.50	--	1.5
2	-56.0	-8.80	--	1.3
3	--	-9.25	--	1.1
4	-60.5	-9.20	--	1.4
5	-64.5	-9.80	--	1.5
6	-59.0	-9.10	--	12
7	-61.0	-9.30	--	5.3
8	--	--	-2.70	--
"	-62.5	-9.50	--	1.3
9	-61.5	-9.50	--	1.3

Table 10.--Physical and chemical characteristics for ground water in Eaton County--Continued

Well number	H-2/ H-1 stable- isotope ratio, (per mil)	O-18/ O-16 stable- isotope ratio, (per mil)	S-34/ S-32 stable- isotope ratio, (per mil)	Carbon, organic, dis- solved (mg/L as C)
10	-55.9	-8.90	6.10	4.4
11	-53.5	-8.20	20.20	1.7
"	-54.0	-8.15	19.90	2.8
12	-61.5	-9.50	--	1.7
13	--	-8.80	--	1.4
14	-60.0	-9.40	--	1.2
15	--	-8.90	--	1.2
16	-61.5	-9.40	--	1.8
17	-63.0	-9.50	--	2.6
18	-61.0	-9.30	--	2.6

^a Depth represents top of sampled interval.



EXPLANATION

●¹ SAMPLED WELL AND NUMBER

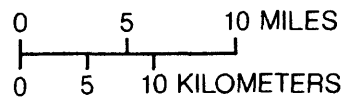


Table 11.--Physical and chemical characteristics for ground water in Genesee County

[Analyses by U.S. Geological Survey. Geologic unit: 112GRVL, gravel; 112SDGV, sand and gravel; 324SGNW, Saginaw Formation; 333MCGN, Michigan Formation; 337MRS�, Marshall Sandstone. Units of measure: $\mu\text{S}/\text{cm}$, microsiemens per centimeter at 25 degrees Celsius; $^{\circ}\text{C}$, degrees Celsius; mg/L , milligrams per liter; $\mu\text{g}/\text{L}$, micrograms per liter; pCi/L , picocuries per liter. --, no analysis made; <, less than. Alkalinity determined by use of the fixed-endpoint titration method on whole-water samples]

Well number	Latitude	Longitude	Date	Geo-logic unit	Depth of well, total (feet)	Specific conductance ($\mu\text{S}/\text{cm}$)	pH (stand-ard units)	Temper-ature water ($^{\circ}\text{C}$)	Oxygen, dis-solved (mg/L)
1	42°49'00"N	83°47'02"W	6-02-87	112SDGV	96	574	7.27	12.5	0.2
2	42°49'06"N	83°47'15"W	6-02-87	324SGNW	187	518	7.47	12.5	.3

Table 11.--Physical and chemical characteristics for ground water in Genesee County--Continued

Well number	Latitude	Longitude	Date	Geologic unit	Depth of well, total (feet)	Specific conductance ($\mu\text{S}/\text{cm}$)	pH (standard units)	Temperature water ($^{\circ}\text{C}$)	Oxygen, dissolved (mg/L)
3	42°55'41"N	83°37'30"W	8-28-86	324SGNW	307	1,120	7.16	11.5	0.8
4	42°56'11"N	83°32'02"W	6-02-87	324SGNW	162	567	7.39	12.5	.1
5	42°56'42"N	83°52'46"W	8-19-87	324SGNW	175	11,300	7.70	11.0	.9
6	43°01'03"N	83°49'03"W	6-15-88	324SGNW	305	1,480	8.66	13.0	.2
7	43°01'41"N	83°30'28"W	8-14-86	333MCGN	278	959	7.55	10.5	.8
8	43°02'50"N	83°35'10"W	7-07-87	324SGNW	180	1,410	7.94	12.5	.4
9	43°05'28"N	83°33'33"W	6-03-87	112SDGV	110	530	7.40	12.0	0
10	43°07'10"N	83°40'08"W	6-23-88	324SGNW	320	537	7.73	12.0	.4
11	43°07'30"N	83°42'25"W	5-18-88	324SGNW	292	1,360	8.33	17.0	.3
12	43°09'53"N	83°45'00"W	7-07-87	112GRVL	140	370	7.80	13.0	0
13	43°10'00"N	83°31'05"W	8-14-86	324SGNW	415	680	7.45	11.0	3.2
14	43°10'25"N	83°53'32"W	5-07-87	112SDGV	77	605	7.54	12.0	1.0
15	43°11'27"N	83°50'40"W	6-30-88	324SGNW	140	406	7.93	15.5	.3
16	43°11'30"N	83°51'16"W	6-07-88	337MRS�	484 ^a	151,000	6.96	26.0	0
"	"	"	"	324SGNW	333 ^a	165,000	6.88	16.0	0
"	"	"	"	"	209 ^a	43,700	7.09	15.0	0
17	43°12'27"N	83°42'33"W	7-07-87	324SGNW	182	309	8.03	12.0	.4
18	43°12'50"N	83°34'18"W	8-14-86	112SDGV	114	512	7.55	15.0	.6

Well number	Calcium, dissolved (mg/L as Ca)	Magnesium, dissolved (mg/L as Mg)	Sodium, dissolved (mg/L as Na)	Potassium, dissolved (mg/L as K)	Alkalinity, field (mg/L as CaCO_3)	Sulfide, total (mg/L as S)	Sulfate, dissolved (mg/L as SO_4)	Chloride, dissolved (mg/L as Cl)	Fluoride, dissolved (mg/L as F)	Bromide, dissolved (mg/L as Br)
1	76	30	20	1.7	298	--	24	29	0.60	0.044
2	72	30	11	1.8	288	0.05	26	13	.50	.025
3	85	34	96	2.4	363	<.5	48	150	.60	.25
4	70	30	18	2.3	330	<.02	10	22	.90	.042
5	34	15	2,500	13	604	<.02	63	3,700	.70	15
6	.69	.23	300	1.0	427	--	110	110	1.9	.22
7	61	20	110	2.5	333	<.5	27	130	.70	.18
8	20	7.2	290	3.2	288	--	100	260	2.2	.45
9	62	27	21	1.1	278	.04	15	10	.80	.030
10	28	13	83	1.7	253	<.02	45	12	1.6	.069
11	52	11	210	2.5	201	<.02	240	180	1.4	.36
12	41	15	24	1.3	192	--	4.8	1.2	.80	<.010
13	46	18	77	2.9	295	<.5	25	65	1.0	.12

Table 11.--Physical and chemical characteristics for ground water in Genesee County--Continued

Well number	Calcium, dis-solved (mg/L as Ca)	Magne-sium, dis-solved (mg/L as Mg)	Sodium, dis-solved (mg/L as Na)	Potas-sium, dis-solved (mg/L as K)	Alka-linity, field (mg/L as CaCO ₃)	Sulfide, total (mg/L as S)	Sulfate, dis-solved (mg/L as SO ₄)	Chlo-ride, dis-solved (mg/L as Cl)	Fluo-ride, dis-solved (mg/L as F)	Bromide, dis-solved (mg/L as Br)
14	67	22	26	1.6	260	<0.02	54	10	0.40	<0.010
15	34	13	42	1.7	218	<.02	16	5.0	.90	.022
16	3,100	780	34,000	100	108	.04	3,500	55,000	.10	110
"	3,000	730	30,000	20	118	.03	3,500	55,000	.10	110
"	1,200	220	8,000	20	211	<.02	1,900	16,000	.50	30
17	21	8.6	40	1.8	144	--	1.4	1.1	1.6	<.010
18	66	25	13	1.5	336	<.5	5.1	--	.60	.026

Well number	Silica, dis-solved (mg/L as SiO ₂)	Solids, residue at 180 °C, dis-solved (mg/L)	Nitro-gen, nitrite, dis-solved (mg/L as N)	Nitro-gen, NO ₂ +NO ₃ , dis-solved (mg/L as N)	Nitro-gen, ammonia, dis-solved (mg/L as N)	Alum-inum, dis-solved (µg/L as Al)	Arsenic, dis-solved (µg/L as As)	Barium, dis-solved (µg/L as Ba)	Boron, dis-solved (µg/L as B)	Iron, dis-solved (µg/L as Fe)
1	19	369	--	--	--	<10	19	94	60	1,100
2	19	329	--	--	--	<10	13	100	40	660
3	8.0	672	<0.010	<0.100	0.210	<10	5	--	360	620
4	16	334	--	--	--	<10	17	62	90	560
5	22	6,550	--	--	--	<10	<1	100	3,500	1,600
6	6.5	796	--	--	--	<10	<1	4	3,800	6
7	8.5	521	--	<.100	.270	<10	5	--	450	300
8	9.1	842	--	--	--	10	4	31	970	67
9	18	306	--	--	--	<10	14	150	130	600
10	10	330	--	--	--	<10	10	39	540	73
11	7.9	840	--	--	--	<10	1	180	1,500	810
12	15	225	--	--	--	<10	6	150	120	1,700
13	8.5	385	--	<.100	.260	10	1	--	700	150
14	16	345	--	--	--	<10	6	240	200	1,100
15	13	244	--	--	--	<10	23	41	290	250
16	120	98,700	--	--	--	150	2	200	5,200	11,000
"	13	98,300	--	--	--	1400	14	200	5,000	7,800
"	7.8	27,500	--	--	--	110	3	100	2,900	2,500
17	11	189	--	--	--	<10	29	25	340	210
18	17	267	--	<.100	.320	<10	5	--	110	1,400

Table 11.--Physical and chemical characteristics for ground water in Genesee County--Continued

Well number	Iron, ferrous, dissolved ($\mu\text{g/L}$ as Fe)	Lithium, dissolved ($\mu\text{g/L}$ as Li)	Manganese, dissolved ($\mu\text{g/L}$ as Mn)	Strontium, dissolved ($\mu\text{g/L}$ as Sr)	Zinc, dissolved ($\mu\text{g/L}$ as Zn)	Tritium, total (pCi/L)	Radium-226, dissolved, radon method (pCi/L)	Radium-228, dissolved (pCi/L as Ra-228)	Uranium, natural dissolved ($\mu\text{g/L}$ as U)	C-13/C-12 stable-isotope ratio, (per mil)
1	--	14	25	760	13	--	--	--	--	--
2	620	12	24	430	27	--	--	--	--	--
3	--	25	18	2,500	9	--	--	--	--	-13.70
4	550	15	16	750	11	--	--	--	--	--
5	150	150	140	1,300	10	--	--	--	--	-13.50
6	<20	13	1	21	34	--	--	--	--	--
7	--	24	22	6,100	12	--	--	--	--	--
8	--	20	20	1,100	9	--	--	--	--	-12.70
9	580	15	11	720	15	--	--	--	--	--
10	--	13	5	790	8	--	--	--	--	--
11	500	33	24	3,000	31	<2.5	--	--	--	-11.30
12	--	9	16	530	34	--	--	--	--	-13.40
13	--	20	10	1,800	5	--	--	--	--	-13.10
14	950	10	360	850	52	--	--	--	--	--
15	--	12	18	840	5	<2.5	0.59	<1.0	0.06	-13.70
16	7,500	1,400	--	63,000	610	--	140	150	.26	-19.10
"	5,400	1,400	340	58,000	1,800	--	140	160	.40	-18.30
"	400	340	290	21,000	200	<2.5	--	--	--	-12.90
17	--	13	26	410	14	--	--	--	--	-16.70
18	--	12	19	530	34	--	--	--	<.40	--

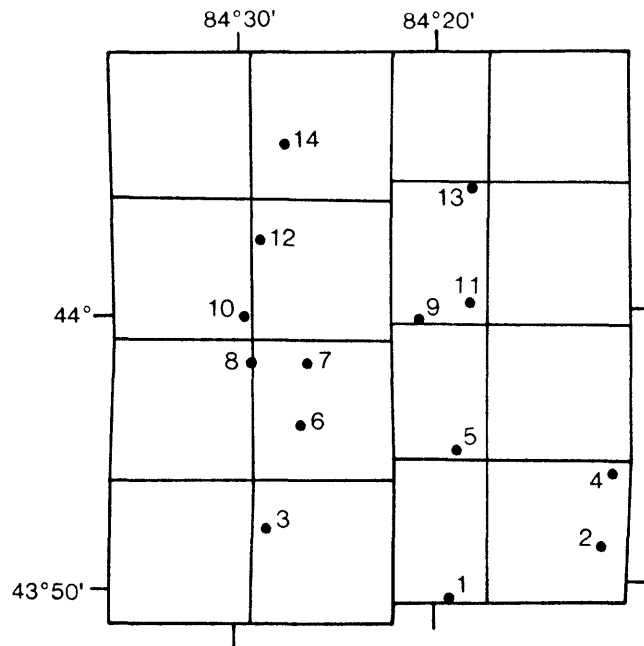
Well number	Carbon-14 (percent modern)	H-2/H-1 stable-isotope ratio, (per mil)	O-18/O-16 stable-isotope ratio, (per mil)	S-34/S-32 stable-isotope ratio, (per mil)	Carbon, organic, dissolved (mg/L as C)
1	--	-61.5	-8.80	--	1.4
2	--	-66.0	-9.90	--	1.2
3	--	-64.5	-9.90	--	.6
4	--	-69.5	-10.10	--	.7
5	--	-88.5	-12.70	--	4.1
6	--	--	-11.20	--	.9
7	--	-64.0	-9.30	--	1.0
8	--	-63.5	-9.20	--	1.0
9	--	-68.5	-10.00	--	1.1
10	--	--	-10.40	--	1.8

Table 11.--Physical and chemical characteristics for ground water in Genesee County--Continued

Well number	Carbon- 14 (percent modern)	H-2/ H-1 stable- isotope ratio, (per mil)	O-18/ O-16 stable- isotope ratio, (per mil)	S-34/ S-32 stable- isotope ratio, (per mil)	Carbon, organic, dis- solved (mg/L as C)
11	19.6	-66.5	-9.80	28.70	1.0
12	--	-67.0	-9.80	--	1.6
13	--	-76.5	-11.60	--	1.6
14	--	-63.0	-9.30	--	4.5
15	29.8	-63.4	-9.35	26.30	4.0
16	--	-51.5	-7.75	16.70	--
"	--	-53.5	-7.85	17.40	--
"	<2.9	-70.4	-10.55	15.90	--
17	--	-65.0	-9.70	--	2.2
18	--	-65.5	-9.80	--	2.1

^a Depth represents top of sampled interval.

Gladwin County



EXPLANATION

●¹ SAMPLED WELL AND NUMBER

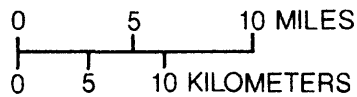


Table 12.--Physical and chemical characteristics for ground water in Gladwin County

[Analyses by U.S. Geological Survey. Geologic unit: 112SAND, sand; 112SDGV, sand and gravel; 324SGNW, Saginaw Formation. Units of measure: $\mu\text{S/cm}$, microsiemens per centimeter at 25 degrees Celsius; $^{\circ}\text{C}$, degrees Celsius; mg/L , milligrams per liter; $\mu\text{g/L}$, micrograms per liter. --, no analysis made; <, less than. Alkalinity determined by use of the fixed-endpoint titration method on whole-water samples]

Well number	Latitude	Longitude	Date	Geo-logic unit	Depth of well, total (feet)	Specific conductance ($\mu\text{S/cm}$)	pH (stand-ard units)	Temper-ature water ($^{\circ}\text{C}$)	Oxygen, dis-solved (mg/L)
1	43°49'45"N	84°19'28"W	9-10-86	112SDGV	132	944	7.76	11.0	1.5
2	43°52'11"N	84°11'42"W	9-10-86	324SGNW	202	852	7.90	11.0	2.4
3	43°52'54"N	84°28'47"W	8-06-86	112SDGV	89	887	7.20	10.0	2.6

Table 12.--Physical and chemical characteristics for ground water in Gladwin County--Continued

Well number	Latitude	Longitude	Date	Geo-logic unit	Depth of well, total (feet)	Specific conductance (μ S/cm)	pH (standard units)	Temperature water ($^{\circ}$ C)	Oxygen, dissolved (mg/L)
4	43°54'49"N	84°11'14"W	9-10-86	112SDGV	133	918	7.70	11.5	1.4
5	43°55'41"N	84°19'09"W	9-10-86	324SGNW	235	2,140	7.60	10.0	1.0
6	43°56'39"N	84°27'10"W	7-07-88	324SGNW	540	3,080	7.10	12.0	0
7	43°58'49"N	84°26'48"W	8-20-86	112SAND	58	1,580	7.65	11.0	.8
8	43°58'52"N	84°29'34"W	8-04-86	324SGNW	577	892	7.31	9.5	1.7
9	44°00'28"N	84°21'02"W	9-11-86	324SGNW	300	640	--	10.5	.8
10	44°00'34"N	84°30'00"W	8-25-86	112SDGV	95	465	7.23	10.5	1.2
11	44°01'06"N	84°18'29"W	9-11-86	112SDGV	75	218	--	9.0	1.9
12	44°03'22"N	84°29'11"W	8-25-86	112SDGV	79	250	7.60	9.0	4.0
13	44°05'15"N	84°18'24"W	6-29-88	324SGNW	465	2,630	7.39	11.0	.1
14	44°06'50"N	84°28'00"W	8-25-86	112SDGV	57	400	7.60	9.5	1.2

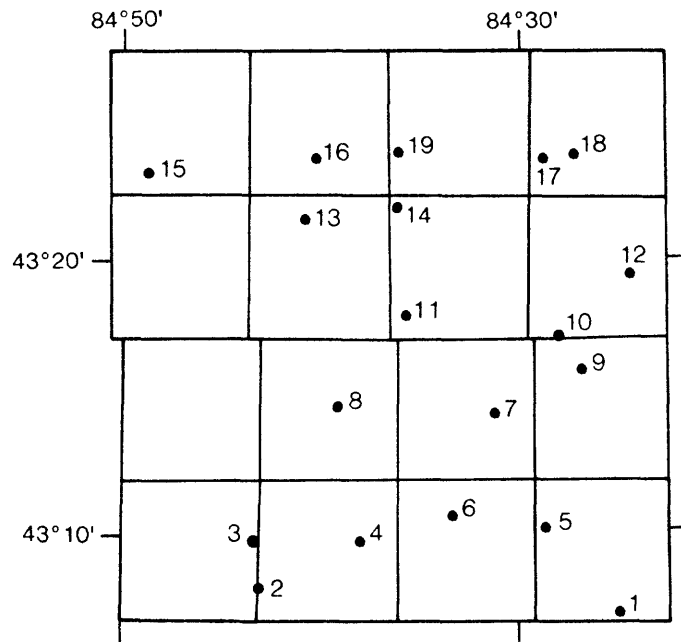
Well number	Calcium, dissolved (mg/L as Ca)	Magnesium, dissolved (mg/L as Mg)	Sodium, dissolved (mg/L as Na)	Potassium, dissolved (mg/L as K)	Alkalinity, field (mg/L as CaCO_3)	Sulfide, total (mg/L as S)	Sulfate, dissolved (mg/L as SO_4)	Chloride, dissolved (mg/L as Cl)	Fluoride, dissolved (mg/L as F)	Bromide, dissolved (mg/L as Br)
1	60	22	110	2.3	141	<.5	160	140	1.0	0.31
2	33	13	150	5.8	165	<.5	290	8.1	.70	.039
3	130	33	110	2.9	313	<.5	190	180	.30	.37
4	90	28	72	2.1	192	<.5	360	1.9	1.2	<.010
5	150	40	380	5.8	150	<.5	1,200	31	.60	.65
6	150	37	520	7.1	173	.04	1,000	370	.60	.78
7	240	66	53	3.6	104	.02	790	6.5	.40	.026
8	110	23	54	3.6	251	<.5	320	12	.60	.076
9	57	16	59	3.1	171	<.5	140	29	.40	.061
10	82	31	140	1.9	343	<.5	55	7.7	.30	.018
11	29	7.0	4.4	.70	142	<.5	17	1.8	.20	<.010
12	58	29	24	1.8	249	<.5	79	1.0	.60	.020
13	310	68	240	10	182	<.02	1,500	44	.50	.13
14	56	16	8.2	1.1	214	<.5	19	1.2	.30	.017

Table 12.--Physical and chemical characteristics for ground water in Gladwin County--Continued

Well number	Silica, dissolved (mg/L as SiO ₂)	Solids, residue at 180 °C, dissolved (mg/L)	Nitrogen, nitrite, dissolved (mg/L as N)	Nitrogen, NO ₂ +NO ₃ , dissolved (mg/L as N)	Nitrogen, ammonia, dissolved (mg/L as N)	Aluminum, dissolved (μg/L as Al)	Arsenic, dissolved (μg/L as As)	Barium, dissolved (μg/L as Ba)	Boron, dissolved (μg/L as B)	Iron, dissolved (μg/L as Fe)
1	12	600	<0.010	<0.100	0.580	<10	6	--	230	390
2	6.6	788	<.010	<.100	.910	<10	<1	--	2,100	46
3	11	835	--	.620	.250	<10	2	--	240	510
4	13	676	<.010	<.100	.450	<10	2	--	280	1,000
5	9.5	1,820	<.010	<.100	1.10	<10	<1	--	540	770
6	6.7	2,180	--	--	--	<10	<1	<100	970	1,600
7	14	1,420	--	<.100	.920	<10	8	--	290	1,400
8	8.4	648	--	<.100	.490	<10	<1	--	340	500
9	7.5	416	<.010	<.100	.400	<10	<1	--	360	310
10	12	360	.090	<.100	.810	<10	2	47	60	46
11	12	145	<.010	<.100	.060	<10	<1	--	<10	44
12	15	375	.010	<.100	<.050	<10	16	36	80	580
13	7.1	2,390	--	--	--	<10	<1	<100	1,800	3,800
14	11	232	.090	<.100	<.050	<10	5	89	40	650

Well number	Iron, ferrous, dissolved (μg/L as Fe)	Lithium, dissolved (μg/L as Li)	Manganese, dissolved (μg/L as Mn)	Strontium, dissolved (μg/L as Sr)	Zinc, dissolved (μg/L as Zn)	C-13/C-12 stable-isotope ratio, (per mil)	H-2/H-1 stable-isotope ratio, (per mil)	O-18/O-16 stable-isotope ratio, (per mil)	Carbon, organic, dissolved (mg/L as C)
1	--	18	14	1,900	170	--	-64.5	-10.10	1.6
2	--	53	35	560	160	--	-102.5	-14.40	.3
3	--	17	66	1,400	9	--	-65.0	-9.50	1.8
4	--	18	19	2,100	17	--	-61.5	-9.70	2.5
5	--	40	50	4,300	190	--	-79.5	-11.70	.8
6	1,300	50	30	5,400	20	--	-71.5	-10.60	.7
7	--	31	64	3,700	94	--	-71.5	-10.60	1.0
8	--	27	24	2,100	10	--	-85.0	-12.30	.9
9	--	22	13	1,400	43	-11.50	-74.0	-10.85	.2
10	--	9	130	610	36	--	-66.5	-10.00	1.2
11	--	5	27	190	64	-11.90	-70.5	-10.35	2.0
12	--	9	9	1,100	27	--	-67.5	-10.10	1.5
13	3,800	40	89	7,100	70	--	--	-13.10	3.0
14	--	6	32	320	37	--	-70.0	-10.40	1.5

Gratiot County



EXPLANATION

●¹ SAMPLED WELL AND NUMBER

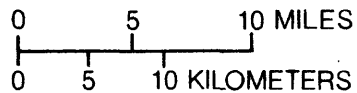


Table 13.--Physical and chemical characteristics for ground water in Gratiot County

[Analyses by U.S. Geological Survey. Geologic unit: 112GRVL, gravel; 112SAND, sand; 112SDGV, sand and gravel; 321GDRV, Grand River Formation; 324SGNW, Saginaw Formation. Units of measure: $\mu\text{S}/\text{cm}$, microsiemens per centimeter at 25 degrees Celsius; $^{\circ}\text{C}$, degrees Celsius; mg/L , milligrams per liter; $\mu\text{g}/\text{L}$, micrograms per liter. --, no analysis made; <, less than. Alkalinity determined by use of the fixed-endpoint titration method on whole-water samples]

Well number	Latitude	Longitude	Date	Geo-logic unit	Depth of well, total (feet)	Specific conductance ($\mu\text{S}/\text{cm}$)	pH (standard units)	Temperature water ($^{\circ}\text{C}$)	Oxygen, dissolved (mg/l)
1	43°07'55"N	84°25'03"W	7-30-86	324SGNW	203	783	7.24	12.0	0
2	43°08'51"N	84°43'40"W	6-14-88	321GDRV	420	1,360	7.68	13.5	0

Table 13.--Physical and chemical characteristics for ground water in Gratiot County--Continued

Well number	Latitude	Longitude	Date	Geo-logic unit	Depth of well, total (feet)	Specific conductance ($\mu\text{S}/\text{cm}$)	pH (standard units)	Temperature water ($^{\circ}\text{C}$)	Oxygen, dissolved (mg/l)
3	43°10'29"N	84°43'46"W	7-24-86	112SDGV	70	658	7.31	12.0	1.2
4	43°10'32"N	84°38'26"W	8-19-86	112SDGV	114	495	7.40	10.5	.5
5	43°11'06"N	84°28'55"W	5-11-87	324SGNW	305	1,550	7.26	12.0	.4
6	43°11'26"N	84°33'39"W	7-29-86	324SGNW	383	1,910	7.91	11.0	.6
7	43°15'13"N	84°31'26"W	8-19-86	112SDGV	127	1,390	7.38	11.0	.1
8	43°15'23"N	84°39'35"W	8-19-86	112SDGV	182	303	8.25	12.5	1.3
9	43°16'49"N	84°26'54"W	7-24-86	324SGNW	200	818	7.40	11.5	2.3
10	43°18'02"N	84°28'10"W	8-19-86	324SGNW	403	552	7.59	11.0	.9
11	43°18'49"N	84°36'10"W	7-29-86	324SGNW	605	576	7.63	12.0	.8
12	43°20'22"N	84°24'34"W	8-21-86	112SDGV	83	495	7.70	11.0	1.2
13	43°22'19"N	84°41'16"W	7-30-86	112SAND	105	755	7.42	11.5	0
14	43°22'42"N	84°36'33"W	7-30-86	324SGNW	565	1,920	6.82	11.5	.3
15	43°24'01"N	84°49'22"W	6-14-88	324SGNW	554	1,040	7.70	13.5	0
16	43°24'30"N	84°40'45"W	8-21-86	112SAND	44	532	7.38	12.0	.9
17	43°24'33"N	84°28'59"W	7-29-86	324SGNW	480	1,110	7.41	11.5	.9
18	43°24'41"N	84°27'25"W	7-29-86	112GRVL	158	533	7.51	16.5	2.1
19	43°24'45"N	84°36'28"W	8-21-86	112SDGV	219	931	7.50	11.0	.3

Well number	Calcium, dissolved (mg/L as Ca)	Magnesium, dissolved (mg/L as Mg)	Sodium, dissolved (mg/L as Na)	Potassium, dissolved (mg/L as K)	Alkalinity, field (mg/L as CaCO_3)	Sulfide, total (mg/L as S)	Sulfate, dissolved (mg/L as SO_4)	Chloride, dissolved (mg/L as Cl)	Fluoride, dissolved (mg/L as F)	Bromide, dissolved (mg/L as Br)
1	80	27	70	3.0	286	<0.5	110	75	0.60	0.40
2	140	34	130	3.3	199	.02	420	150	.30	.50
3	97	32	20	1.1	281	<.5	85	51	.40	.045
4	65	26	12	1.3	337	<.5	8.3	.90	.40	.013
5	120	29	160	2.2	197	--	330	190	.50	.26
6	190	45	190	4.0	230	<.5	370	370	.30	.98
7	260	38	57	1.9	173	<.5	740	3.0	.60	.043
8	15	9.7	45	1.5	175	<.5	6.9	2.9	1.0	.027
9	96	21	66	1.5	278	<.5	190	50	.60	.068
10	49	19	50	1.4	281	<.5	60	8.9	.60	.033
11	62	23	33	1.6	324	<.5	59	9.6	.60	<.010
12	43	20	44	1.8	240	<.5	59	4.5	.80	<.010
13	110	27	23	1.7	288	<.5	150	4.9	.40	.024
14	190	54	140	5.1	581	<.5	99	280	<.10	.33

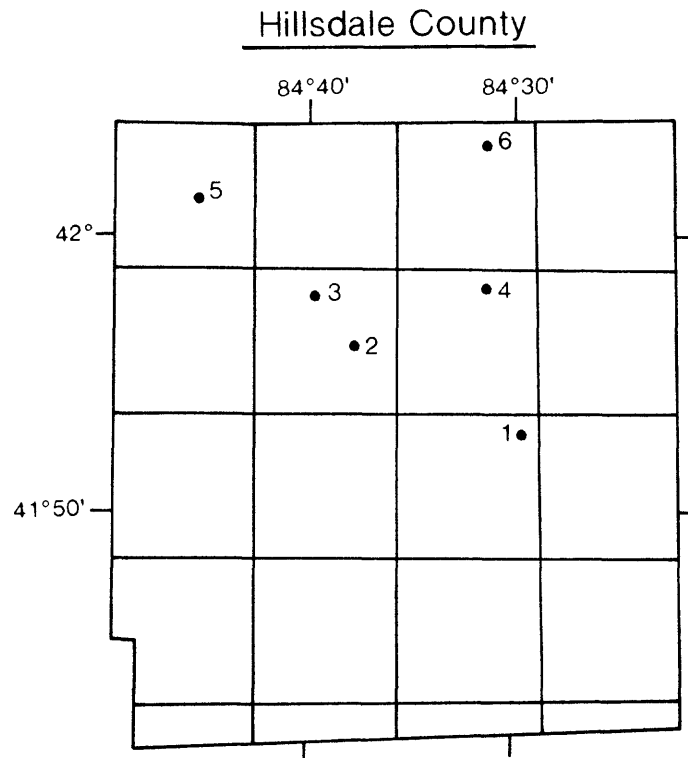
Table 13.--Physical and chemical characteristics for ground water in Gratiot County--Continued

Well number	Calcium, dissolved (mg/L as Ca)	Magnesium, dissolved (mg/L as Mg)	Sodium, dissolved (mg/L as Na)	Potassium, dissolved (mg/L as K)	Alkalinity, field (mg/L as CaCO ₃)	Sulfide, total (mg/L as S)	Sulfate, dissolved (mg/L as SO ₄)	Chloride, dissolved (mg/L as Cl)	Fluoride, dissolved (mg/L as F)	Bromide, dissolved (mg/L as Br)
15	140	29	79	2.2	239	<0.02	360	34	0.40	0.090
16	74	25	7.4	1.3	315	<.5	19	5.6	.70	.032
17	140	32	60	1.9	195	<.5	400	33	.20	.098
18	64	24	25	1.4	325	<.5	32	4.2	.70	.022
19	110	29	61	1.7	227	<.5	240	51	.40	.12

Well number	Silica, dissolved (mg/L as SiO ₂)	Solids, residue at 180 °C, dissolved (mg/L)	Nitrogen, NO ₂ +NO ₃ , dissolved (mg/L as N)	Nitrogen, ammonia, dissolved (mg/L as N)	Aluminum, dissolved (μg/L as Al)	Arsenic, dissolved (μg/L as As)	Barium, dissolved (μg/L as Ba)	Boron, dissolved (μg/L as B)	Iron, dissolved (μg/L as Fe)	Iron, ferrous, dissolved (μg/L as Fe)
1	11	598	<0.100	0.260	<10	3	--	590	700	--
2	8.9	1,020	--	--	<10	<1	10	340	2,000	2,000
3	18	470	.100	.170	<10	13	--	20	950	--
4	19	294	<.100	.190	<10	14	--	50	530	--
5	14	987	--	--	<10	3	14	260	600	--
6	9.1	1,330	<.100	.460	<10	<1	--	340	3,100	--
7	17	1,310	<.100	.500	<10	5	--	180	3,000	--
8	11	194	<.100	.310	<10	9	--	180	41	--
9	13	538	<.100	.360	<10	<1	--	80	290	--
10	14	338	<.100	.280	<10	4	--	170	540	--
11	16	350	<.100	.350	10	6	--	100	580	--
12	16	325	<.100	.530	<10	4	--	190	670	--
13	16	499	<.100	.430	<10	4	--	100	1,700	--
14	14	1,180	3.70	.100	<10	<1	--	130	320	--
15	17	815	--	--	<10	2	37	300	2,100	1,800
16	20	--	<.100	.150	<10	12	--	30	790	--
17	12	814	<.100	.360	20	<1	--	180	760	--
18	18	325	<.100	.350	<10	14	--	100	730	--
19	15	624	<.100	.420	<10	<1	--	170	790	--

Table 13.--Physical and chemical characteristics for ground water in Gratiot County--Continued

Well number	Lithium, dis- solved ($\mu\text{g/L}$ as Li)	Manga- nese, dis- solved ($\mu\text{g/L}$ as Mn)	Stron- tium, dis- solved ($\mu\text{g/L}$ as Sr)	Zinc, dis- solved ($\mu\text{g/L}$ as Zn)	Uranium, natural dis- solved ($\mu\text{g/L}$ as U)	C-13/ C-12 stable- isotope ratio, (per mil)	H-2/ H-1 stable- isotope ratio, (per mil)	O-18/ O-16 stable- isotope ratio, (per mil)	Carbon, organic, dis- solved (mg/L as C)
1	41	13	1,500	58	--	--	-83.0	-12.00	0.9
2	50	43	2,100	<3	--	--	-67.0	-9.75	1.3
3	11	21	230	260	--	--	-66.0	-10.10	2.1
4	13	96	500	92	--	--	-64.5	-9.80	1.2
5	41	22	780	7	--	-13.40	-75.5	-11.00	1.5
6	50	60	1,600	40	--	--	-80.0	-11.80	1.4
7	31	67	1,300	30	--	-13.10	--	--	2.5
8	6	6	450	94	--	-12.40	-65.0	-9.90	3.0
9	23	10	630	320	<0.40	--	-70.5	-10.40	1.6
10	24	15	520	130	--	--	--	--	1.8
11	13	21	710	26	--	--	--	--	3.6
12	12	14	950	41	--	--	-62.0	-9.50	2.7
13	12	44	960	25	--	-13.50	-65.0	-9.80	1.2
14	15	190	820	310	--	-15.00	-68.0	-10.10	3.7
15	29	42	1,400	390	--	--	-65.0	-9.90	1.3
16	12	10	480	19	--	-13.30	-64.5	-9.60	1.2
17	36	15	1,800	45	--	--	-71.5	-10.60	.9
18	13	10	870	50	--	-14.00	-63.5	-9.60	2.0
19	20	54	1,100	15	--	--	-66.0	-9.95	1.4



EXPLANATION

●¹ SAMPLED WELL AND NUMBER

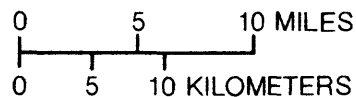


Table 14.--Physical and chemical characteristics for ground water in Hillsdale County

[Analyses by U.S. Geological Survey. Geologic unit: 112SDGV, sand and gravel; 337MRSL, Marshall Sandstone. Units of measure: $\mu\text{S/cm}$, microsiemens per centimeter at 25 degrees Celsius; $^{\circ}\text{C}$, degrees Celsius; mg/L , milligrams per liter; $\mu\text{g/L}$, micrograms per liter. --, no analysis made; <, less than. Alkalinity determined by use of the fixed-endpoint titration method on whole-water samples]

Well number	Latitude	Longitude	Date	Geo - logic unit	Depth of well, total (feet)	Specific conductance ($\mu\text{S/cm}$)	pH (stand-ard units)	Temperature water ($^{\circ}\text{C}$)	Oxygen, dis-solved (mg/L)
1	41°53'29"N	84°29'45"W	5-14-87	112SDGV	128	572	7.56	11.5	0
2	41°56'40"N	84°37'58"W	5-14-87	112SDGV	83	560	7.39	13.0	.2
3	41°58'24"N	84°39'49"W	7-09-86	112SDGV	80	721	--	11.0	.1

Table 14.--Physical and chemical characteristics for ground water in Hillsdale County--Continued

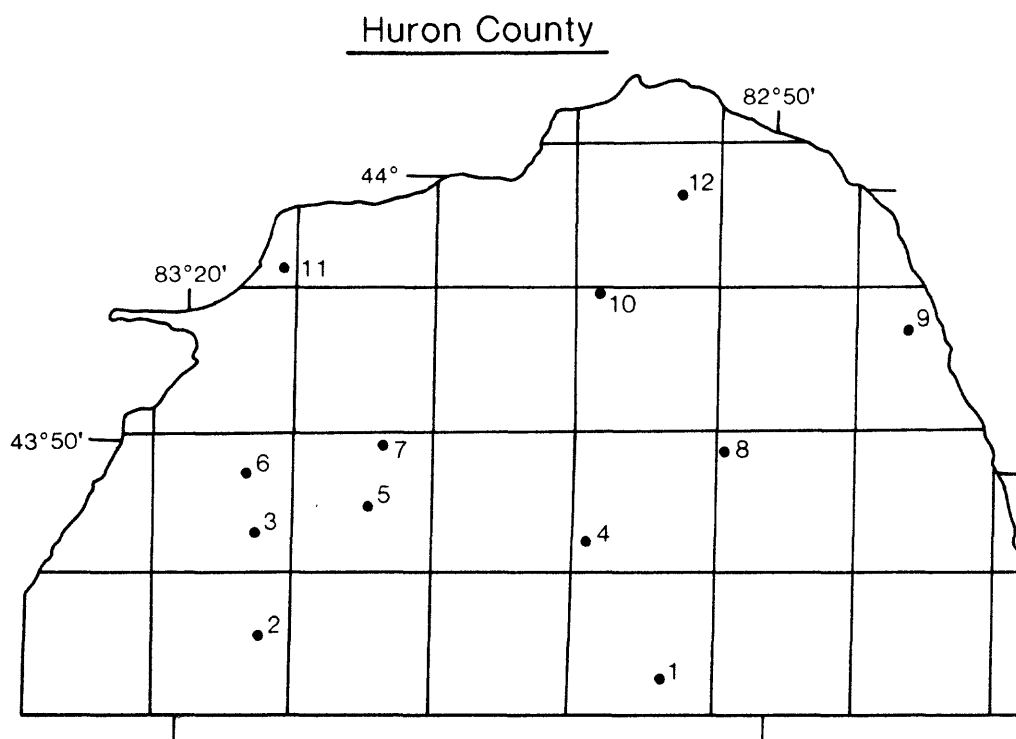
Well number	Latitude	Longitude	Date	Geo - logic unit	Depth of well, total (feet)	Specific conductance (μ S/cm)	pH (standard units)	Temperature water ($^{\circ}$ C)	Oxygen, dissolved (mg/L)
4	41°58'43"N	84°31'34"W	5-14-87	337MRS	115	560	7.26	13.0	0.1
5	42°01'57"N	84°45'41"W	7-09-86	112SDGV	63	609	7.20	10.5	1.0
6	42°03'53"N	84°31'28"W	6-16-88	337MRS	120	556	7.59	11.0	0

Well number	Calcium, dissolved (mg/L as Ca)	Magnesium, dissolved (mg/L as Mg)	Sodium, dissolved (mg/L as Na)	Potassium, dissolved (mg/L as K)	Alkalinity, field (mg/L as CaCO_3)	Sulfide, total (mg/L as S)	Sulfate, dissolved (mg/L as SO_4)	Chloride, dissolved (mg/L as Cl)	Fluoride, dissolved (mg/L as F)	Bromide, dissolved (mg/L as Br)
1	73	24	8.2	1.0	277	0.04	28	1.2	0.70	0.030
2	77	19	11	1.2	199	--	66	21	.10	.040
3	120	34	12	1.5	392	<.5	59	22	.20	.054
4	79	21	2.7	.70	217	--	56	7.2	.20	.053
5	100	28	5.5	1.5	268	<.5	82	18	.10	.033
6	87	26	3.6	.70	289	.02	40	12	.20	.037

Well number	Silica, dissolved (mg/L as SiO_2)	Solids, residue at 180 $^{\circ}$ C, dissolved (mg/L)	Nitrogen, NO_2+NO_3 , dissolved (mg/L as N)	Nitrogen, ammonia, dissolved (mg/L as N)	Aluminum, dissolved (μ g/L as Al)	Arsenic, dissolved (μ g/L as As)	Barium, dissolved (μ g/L as Ba)	Boron, dissolved (μ g/L as B)	Iron, dissolved (μ g/L as Fe)	Iron, ferrous, dissolved (μ g/L as Fe)
1	17	321	--	--	<10	18	320	30	2,400	2,200
2	9.4	332	--	--	<10	2	85	40	1,400	1,300
3	13	486	<0.100	0.080	<10	4	--	30	1,100	--
4	16	327	--	--	<10	10	230	<10	3,100	2,200
5	9.7	417	2.10	.050	<10	<1	--	<10	89	--
6	9.1	311	--	--	<10	1	11	<10	120	90

Table 14.--Physical and chemical characteristics for ground water in Hillsdale County--Continued

Well number	Lithium, dis- solved (µg/L as Li)	Manga- nese, dis- solved (µg/L as Mn)	Stron- tium, dis- solved (µg/L as Sr)	Zinc, dis- solved (µg/L as Zn)	C-13/ C-12 stable- isotope ratio, (per mil)	H-2/ H-1 stable- isotope ratio, (per mil)	O-18/ O-16 stable- isotope ratio, (per mil)	Carbon, organic, dis- solved (mg/L as C)
1	14	23	4,800	57	--	-61.0	-9.20	1.6
2	10	76	110	38	--	-60.0	-8.90	1.5
3	12	120	190	13	--	-60.5	-9.30	1.1
4	10	36	130	17	--	-62.0	-9.50	1.5
5	9	35	98	8	-11.30	-58.5	-9.40	1.2
6	9	55	120	26	--	--	-9.45	.8



EXPLANATION

●¹ SAMPLED WELL AND NUMBER

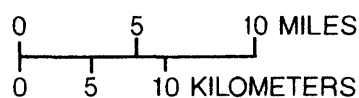


Table 15.--Physical and chemical characteristics for ground water in Huron County

[Analyses by U.S. Geological Survey. Geologic unit: 333MCGN, Michigan Formation; 337MRSL, Marshall Sandstone. Units of measure: $\mu\text{S}/\text{cm}$, microsiemens per centimeter at 25 degrees Celsius; $^{\circ}\text{C}$, degrees Celsius; mg/L , milligrams per liter; $\mu\text{g}/\text{L}$, micrograms per liter. --, no analysis made; <, less than. Alkalinity determined by use of the fixed-endpoint titration method on whole-water samples]

Well number	Latitude	Longitude	Date	Geologic unit	Depth of well, total (feet)	Specific conductance ($\mu\text{S}/\text{cm}$)	pH (standard units)	Temperature water ($^{\circ}\text{C}$)	Oxygen, dissolved (mg/L)
1	43°42'44"W	82°55'34"W	6-10-87	337MRSL	380	650	7.48	11.5	0.2
2	43°43'40"W	83°16'15"W	6-08-87	337MRSL	225	852	7.62	11.0	.3
3	43°47'31"W	83°16'40"W	6-22-88	337MRSL	260	844	7.48	12.0	.3

Table 15.--Physical and chemical characteristics for ground water in Huron County--Continued

Well number	Latitude	Longitude	Date	Geo-logic unit	Depth of well, total (feet)	Specific conductance ($\mu\text{S}/\text{cm}$)	pH (standard units)	Temperature water ($^{\circ}\text{C}$)	Oxygen, dissolved (mg/L)
4	43°47'40"N	82°59'44"W	8-11-86	337MRS	252	495	7.40	9.5	6.5
5	43°48'40"N	83°10'53"W	6-04-87	333MCGN	175	542	7.38	11.0	.4
6	43°49'38"N	83°17'17"W	8-12-86	333MCGN	230	1,530	7.42	10.0	1.2
7	43°50'49"N	83°10'19"W	6-22-88	337MRS	216	509	7.54	12.5	.1
8	43°51'08"N	82°52'55"W	6-10-87	337MRS	82	605	7.44	11.5	.5
9	43°55'40"N	82°43'37"W	8-11-86	337MRS	100	6,780	7.56	12.0	1
10	43°56'33"N	82°59'33"W	8-12-86	333MCGN	115	508	7.50	13.0	1.1
11	43°57'10"N	83°15'45"W	8-12-86	337MRS	237	911	7.52	10.5	.5
12	44°00'19"N	82°55'37"W	8-12-86	337MRS	44	529	7.37	12.0	1.7

Well number	Calcium, dissolved (mg/L as Ca)	Magnesium, dissolved (mg/L as Mg)	Sodium, dissolved (mg/L as Na)	Potassium, dissolved (mg/L as K)	Alkalinity, field (mg/L as CaCO_3)	Sulfide, total (mg/L as S)	Sulfate, dissolved (mg/L as SO_4)	Chloride, dissolved (mg/L as Cl)	Fluoride, dissolved (mg/L as F)	Bromide, dissolved (mg/L as Br)
1	67	24	44	2.4	248	--	30	57	0.60	0.078
2	78	21	140	2.9	268	--	90	190	.70	.25
3	90	22	95	2.4	274	<0.02	86	110	.80	.16
4	--	--	--	--	235	<.5	--	--	--	.033
5	73	23	24	1.9	334	--	23	3.2	.40	.012
6	110	21	190	3.3	274	<.5	200	230	.80	.36
7	63	18	32	1.7	286	<0.02	28	7.6	.60	.021
8	65	19	57	2.0	278	--	18	65	.80	.11
9	130	57	1,300	11	138	<.5	330	2,400	1.0	2.5
10	71	18	17	1.7	245	<.5	36	6.0	.50	<.010
11	78	19	92	1.8	232	<.5	140	84	.70	.11
12	89	21	2.1	.70	219	<.5	76	5.0	.10	<.010

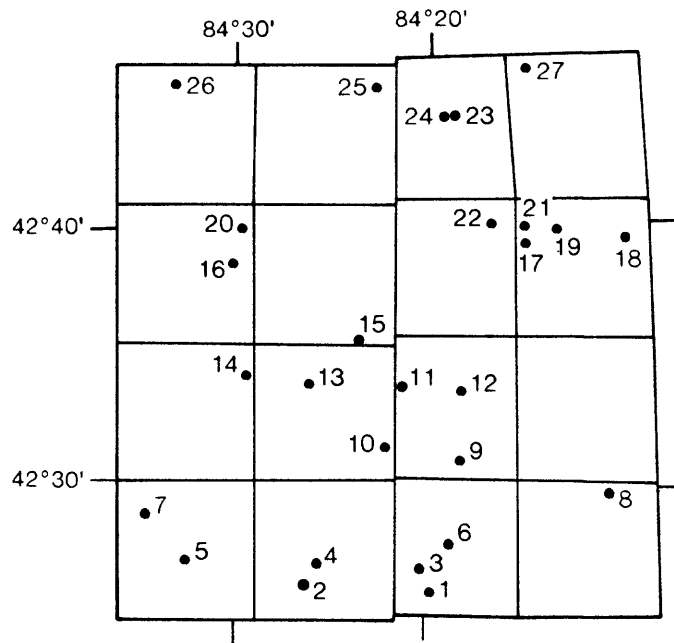
Well number	Silica, dissolved (mg/L as SiO_2)	Solids, residue at 180 $^{\circ}\text{C}$, dissolved (mg/L)	Nitrogen, NO_2+NO_3 , dissolved (mg/L as N)	Nitrogen, ammonia, dissolved (mg/L as N)	Aluminum, dissolved ($\mu\text{g}/\text{L}$ as Al)	Arsenic, dissolved ($\mu\text{g}/\text{L}$ as As)	Barium, dissolved ($\mu\text{g}/\text{L}$ as Ba)	Boron, dissolved ($\mu\text{g}/\text{L}$ as B)	Iron, dissolved ($\mu\text{g}/\text{L}$ as Fe)	Iron, ferrous, dissolved ($\mu\text{g}/\text{L}$ as Fe)
1	14	385	--	--	<10	33	140	170	290	290
2	12	676	--	--	<10	6	31	450	530	530

Table 15.--Physical and chemical characteristics for ground water in Huron County--Continued

Well number	Silica, dissolved (mg/L as SiO ₂)	Solids, residue at 180 °C, dissolved (mg/L)	Nitrogen, NO ₂ +NO ₃ , dissolved (mg/L as N)	Nitrogen, ammonia, dissolved (mg/L as N)	Aluminum, dissolved (μg/L as Al)	Arsenic, dissolved (μg/L as As)	Barium, dissolved (μg/L as Ba)	Boron, dissolved (μg/L as B)	Iron, dissolved (μg/L as Fe)	Iron, ferrous, dissolved (μg/L as Fe)
3	12	580	--	--	<10	1	29	420	420	380
4	--	--	<0.100	0.140	--	3	--	250	--	--
5	13	335	--	--	<10	<1	120	290	300	250
6	11	925	<.100	.270	<10	<1	--	670	460	--
7	12	310	--	--	<10	1	91	270	220	210
8	15	396	--	--	<10	9	160	100	820	--
9	7.3	4,600	<.100	1.10	--	4	--	1,500	610	--
10	12	273	<.100	.230	<10	1	--	180	200	--
11	11	556	<.100	.180	<10	2	--	450	440	--
12	9.3	326	<.100	.060	<10	4	--	10	1,500	--

Well number	Lithium, dissolved (μg/L as Li)	Manganese, dissolved (μg/L as Mn)	Strontium, dissolved (μg/L as Sr)	Zinc, dissolved (μg/L as Zn)	C-13/C-12 stable isotope ratio, (per mil)	H-2/H-1 stable isotope ratio, (per mil)	O-18/O-16 stable isotope ratio, (per mil)	Carbon, organic, dissolved (mg/L as C)
1	25	35	740	11	--	-70.0	-10.30	2.3
2	25	14	1,800	8	--	-68.5	-10.20	1.4
3	20	10	1,500	35	--	--	-10.25	1.3
4	--	--	--	<10	--	-68.0	-10.40	2.0
5	20	11	940	10	--	-66.0	-9.20	2.1
6	27	9	1,900	53	-13.50	-67.0	-10.30	1.4
7	16	8	740	14	--	--	-9.70	1.6
8	19	28	590	13	--	-74.0	-11.10	1.3
9	110	110	5,400	20	-15.10	-69.0	-10.40	.6
10	17	23	960	13	--	-66.5	-10.20	2.5
11	24	10	1,100	21	-13.00	-79.0	-11.60	1.4
12	9	310	65	160	-14.80	-69.5	-10.60	2.9

Ingham County



EXPLANATION

●¹ SAMPLED WELL AND NUMBER

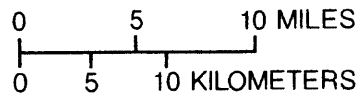


Table 16.--Physical and chemical characteristics for ground water in Ingham County

[Analyses by U.S. Geological Survey. Geologic unit: 112GRVL, gravel; 112SDGV, sand and gravel; 324SGNW, Saginaw Formation; 333MCGN, Michigan Formation; 337MRSL, Marshall Sandstone. Units of measure: μ S/cm, microsiemens per centimeter at 25 degrees Celsius; °C, degrees Celsius; mg/L, milligrams per liter; μ g/L, micrograms per liter; pCi/L, picocuries per liter. --, no analysis made; <, less than. Alkalinity determined by use of the fixed-endpoint titration method on whole-water samples]

Well number	Latitude	Longitude	Date	Geo-logic unit	Depth of well, total (feet)	Specific conductance (μ S/cm)	pH (standard units)	Temperature water (°C)	Oxygen, dissolved (mg/L)
1	42°26'46"N	84°20'40"W	5-25-88	324SGNW	150	877	7.03	12.0	--
2	42°27'00"N	84°27'00"W	6-26-86	324SGNW	178	867	--	11.0	1.3

Table 16.--Physical and chemical characteristics for ground water in Ingham County--Continued

Well number	Latitude	Longitude	Date	Geo-logic unit	Depth of well, total (feet)	Specific conductance (μ S/cm)	pH (standard units)	Temperature water ($^{\circ}$ C)	Oxygen, dissolved (mg/L)
3	42°27'42"N	84°21'04"W	5-25-88	324SGNW	207	492	7.37	11.5	0
4	42°27'51"N	84°26'20"W	6-26-86	112SDGV	54	747	--	12.5	.6
5	42°28'02"N	84°32'58"W	7-14-88	324SGNW	660	5,900	7.26	14.0	0
6	42°28'34"N	84°19'36"W	5-26-88	324SGNW	100	792	7.44	13.0	0
7	42°29'42"N	84°35'00"W	6-30-86	324SGNW	110	491	--	11.5	.3
8	42°30'31"N	84°11'23"W	6-21-88	337MRSL	315	449	7.43	13.0	.1
9	42°31'43"N	84°19'03"W	5-19-87	324SGNW	100	468	7.60	12.0	.4
10	42°32'14"N	84°22'45"W	6-26-86	112SDGV	61	464	7.05	12.0	.7
11	42°32'15"N	84°21'57"W	6-26-86	324SGNW	125	409	7.09	10.5	.8
12	42°34'26"N	84°19'00"W	7-14-88	333MCGN	765	7,990	7.26	15.5	0
13	42°34'41"N	84°26'43"W	7-21-86	324SGNW	218	555	7.27	12.5	.8
14	42°34'58"N	84°29'46"W	6-25-86	324SGNW	170	512	7.59	12.0	1.5
15	42°36'08"N	84°24'13"W	3-10-87	324SGNW	250	2,340	7.83	10.0	0
16	42°39'21"N	84°30'31"W	6-23-86	324SGNW	78	629	7.16	12.0	1.5
17	42°39'32"N	84°15'56"W	5-24-88	324SGNW	175	562	7.48	11.5	.7
18	42°40'02"N	84°14'00"W	5-04-87	324SGNW	201	720	7.22	11.0	0
19	42°40'26"N	84°14'07"W	6-06-88	324SGNW	182	660	7.96	13.0	.6
20	42°40'29"N	84°30'09"W	6-20-86	324SGNW	160	589	7.47	11.0	1.6
21	42°40'30"N	84°15'44"W	5-24-88	324SGNW	175	525	7.48	12.5	.5
22	42°40'40"N	84°17'29"W	6-26-86	324SGNW	220	600	7.55	10.5	.2
23	42°44'40"N	84°19'20"W	6-27-86	324SGNW	375	505	7.58	12.0	1
24	42°44'40"N	84°19'21"W	6-27-86	112GRVL	36	461	6.70	13.5	.5
25	42°45'33"N	84°23'24"W	6-24-86	112SDGV	36	414	7.71	11.0	1.2
26	42°45'49"N	84°33'58"W	6-30-86	324SGNW	490	652	7.25	12.0	.3
27	42°46'30"N	84°15'45"W	6-15-88	337MRSL	418	1,070	8.10	14.0	0

Well number	Calcium, dissolved (mg/L as Ca)	Magnesium, dissolved (mg/L as Mg)	Sodium, dissolved (mg/L as Na)	Potassium, dissolved (mg/L as K)	Alkalinity, field (mg/L as CaCO_3)	Sulfide, total (mg/L as S)	Sulfate, dissolved (mg/L as SO_4)	Chloride, dissolved (mg/L as Cl)	Fluoride, dissolved (mg/L as F)	Bromide, dissolved (mg/L as Br)
1	140	47	11	1.0	370	<0.02	71	71	0.30	0.065
2	160	24	5.3	1.6	308	<.5	220	3.8	.30	<.010
3	89	17	5.7	2.6	293	<.02	51	.90	.50	.012
4	110	37	7.4	.70	424	<.5	59	26	.10	.049
5	310	77	820	30	241	.07	230	1,600	.30	11

Table 16.--Physical and chemical characteristics for ground water in Ingham County--Continued

Well number	Calcium, dissolved (mg/L as Ca)	Magnesium, dissolved (mg/L as Mg)	Sodium, dissolved (mg/L as Na)	Potassium, dissolved (mg/L as K)	Alkalinity, field (mg/L as CaCO ₃)	Sulfide, total (mg/L as S)	Sulfate, dissolved (mg/L as SO ₄)	Chloride, dissolved (mg/L as Cl)	Fluoride, dissolved (mg/L as F)	Bromide, dissolved (mg/L as Br)
6	99	30	42	1.0	264	0.8	54	120	0.20	0.38
7	80	22	3.5	.80	220	<.5	42	5.0	.10	<.010
8	68	14	12	4.7	221	<.02	47	1.2	.70	.015
9	64	19	6.3	.90	224	--	18	8.1	.20	<.010
10	72	22	4.8	.80	274	<.5	19	1.2	.30	.013
11	65	17	3.9	.80	246	<.5	4.1	.80	.20	<.010
12	490	120	1,400	13	149	.02	460	2,900	.50	17
13	87	26	10	1.6	300	<.5	28	15	.30	.010
14	80	26	3.1	.90	302	<.5	14	1.2	.20	<.010
15	10	4.2	550	5.2	755	<.5	58	320	1.1	3.2
16	99	31	5.7	1.1	320	<.5	60	12	.20	--
17	71	24	33	5.6	347	<.02	<.20	.90	.30	.017
18	100	33	12	2.1	414	--	57	28	.30	.056
19	12	57	160	4.2	445	<.02	7.5	9.4	.90	.022
20	77	26	3.7	1.6	312	<.5	5.9	1.7	.40	<.010
21	77	28	11	7.1	335	<.02	7.3	1.4	.50	.016
22	43	15	76	3.7	322	<.5	19	4.3	.40	.028
23	12	3.6	130	2.7	372	<.5	.20	2.3	1.1	.013
24	74	20	3.4	1.0	304	<.5	22	9.4	.20	<.010
25	57	19	6.2	1.3	231	<.5	19	1.0	.40	--
26	86	26	13	2.2	300	<.5	26	20	.40	.028
27	10	3.2	230	2.5	504	<.02	43	50	1.2	.12
Well number	Silica, dissolved (mg/L as SiO ₂)	Solids, residue at 180 °C, dissolved (mg/L)	Nitrogen, NO ₂ +NO ₃ , dissolved (mg/L as N)	Nitrogen, ammonia, dissolved (mg/L as N)	Aluminum, dissolved (μg/L as Al)	Arsenic, dissolved (μg/L as As)	Barium, dissolved (μg/L as Ba)	Boron, dissolved (μg/L as B)	Copper, dissolved (μg/L as Cu)	Iron, dissolved (μg/L as Fe)
1	16	578	--	--	<10	2	91	10	<1	660
2	13	618	<0.100	0.250	<10	<1	--	60	--	690
3	11	325	--	--	<10	<1	47	320	<1	1,700
4	15	487	<.100	.040	<10	1	--	<10	--	1,800
5	9.2	3,620	--	--	<10	<1	<100	1,800	--	860
6	16	520	--	--	<10	2	140	10	<1	2,400
7	15	315	<.100	.150	<10	3	--	20	--	3,300
8	6.7	274	--	--	<10	4	110	1,900	--	360

Table 16.--Physical and chemical characteristics for ground water in Ingham County--Continued

Well number	Silica, dis-solved (mg/L as SiO ₂)	Solids, residue at 180 °C, dis-solved (mg/L)	Nitro-gen, NO ₂ +NO ₃ , dis-solved (mg/L as N)	Nitro-gen, ammonia, dis-solved (mg/L as N)	Alum-inum, dis-solved (µg/L as Al)	Arsenic, dis-solved (µg/L as As)	Barium, dis-solved (µg/L as Ba)	Boron, dis-solved (µg/L as B)	Copper, dis-solved (µg/L as Cu)	Iron, dis-solved (µg/L as Fe)
9	16	281	--	--	<10	2	110	20	--	850
10	17	288	<0.100	0.200	<10	1	--	30	--	1,500
11	15	255	<.100	.430	<10	6	--	20	--	360
12	9.7	5,750	--	--	10	<1	200	1,100	--	2,300
13	14	364	<.100	.230	<10	<1	--	80	--	290
14	16	298	<.100	.090	<10	2	--	20	--	700
15	6.8	1,440	--	--	<10	<1	200	6,400	--	80
16	16	426	--	--	<10	4	--	10	--	2,100
17	14	627	--	--	<10	<1	24	810	<1	25
18	18	438	--	--	<10	8	200	90	--	770
19	7.1	463	--	--	<10	<1	500	2,500	<1	69
20	13	306	--	--	<10	2	--	60	--	710
21	8.0	332	--	--	<10	<1	260	670	<1	750
22	9.3	360	<.100	.270	<10	<1	--	1,100	--	370
23	6.9	384	<.100	.210	<10	<1	--	2,500	--	32
24	15	300	<.100	.100	<10	2	--	20	--	2,500
25	17	249	--	--	<10	22	--	40	--	660
26	12	356	--	.240	<10	<1	--	170	--	510
27	6.9	621	--	--	<10	<1	120	2,300	--	67

Well number	Iron, ferrous, dis-solved (µg/L as Fe)	Lead, dis-solved (µg/L as Pb)	Lithium, dis-solved (µg/L as Li)	Manga-nese, dis-solved (µg/L as Mn)	Stron-tium, dis-solved (µg/L as Sr)	Zinc, dis-solved (µg/L as Zn)	Radium-226, dis-solved, radon method (pCi/L)	Radium-228, dis-solved (pCi/L as Ra-228)	Uranium, natural dis-solved (µg/L as U)	C-13/C-12 stable-isotope ratio, (per mil)
1	510	<5	20	160	150	47	0.64	<1.0	0.41	--
2	--	--	17	24	3,200	14	--	--	--	--
3	1,400	<5	14	22	2,200	10	--	--	--	--
4	--	--	11	88	100	63	--	--	--	--
5	800	--	170	45	11,000	50	--	--	--	--
6	1,700	<5	13	75	140	37	--	--	--	--
7	--	--	9	24	120	140	--	--	--	--
8	310	--	12	17	2,500	49	--	--	--	--
9	700	--	12	19	180	95	--	--	--	--
10	--	--	11	24	190	150	--	--	--	--

Table 16.--Physical and chemical characteristics for ground water in Ingham County--Continued

Well number	Iron, ferrous, dissolved ($\mu\text{g/L}$ as Fe)	Lead, dissolved ($\mu\text{g/L}$ as Pb)	Lithium, dissolved ($\mu\text{g/L}$ as Li)	Manganese, dissolved ($\mu\text{g/L}$ as Mn)	Strontium, dissolved ($\mu\text{g/L}$ as Sr)	Zinc, dissolved ($\mu\text{g/L}$ as Zn)	Radium-226, dissolved, radon method (pCi/L)	Radium-228, dissolved (pCi/L as Ra-228)	Uranium, natural dissolved ($\mu\text{g/L}$ as U)	C-13/C-12 stable isotope ratio, (per mil)
11	--	--	10	6	170	17	--	--	--	--
12	--	--	90	100	23,000	110	--	--	--	--
13	--	--	15	22	260	<3	--	--	--	--
14	--	--	10	23	86	15	--	--	--	--
15	--	--	60	240	330	20	--	--	--	-11.20
16	--	--	10	35	100	25	--	--	--	--
17	--	<5	41	5	1,500	10	0.71	1.5	<0.01	--
18	600	--	5	15	320	8	--	--	--	--
19	60	<5	23	2	390	25	--	--	--	--
20	--	--	17	17	520	32	--	--	--	--
21	710	<5	41	16	1,400	150	--	--	--	--
22	--	--	34	5	950	10	--	--	--	--
23	--	--	23	7	220	32	--	--	--	--
24	--	--	10	97	89	130	--	--	--	-12.70
25	--	--	8	11	520	55	--	--	--	-11.90
26	--	--	24	24	750	20	--	--	--	--
27	40	--	17	4	310	22	--	--	--	--

Well number	H-2/H-1 stable isotope ratio, (per mil)	O-18/O-16 stable isotope ratio, (per mil)	Carbon, organic, dissolved (mg/L as C)
1	--	--	--
2	-62.5	-9.50	2.0
3	--	--	--
4	-62.5	-9.80	1.0
5	-54.0	-8.20	.8
6	--	--	--
7	-63.0	-9.70	3.7
8	--	-9.70	.7
9	-63.5	-9.70	2.2
10	-64.0	-9.70	11
11	--	--	4.9
12	-54.5	-8.35	1.1

Table 16.--Physical and chemical characteristics for ground water in Ingham County--Continued

Well number	H-2/ H-1 stable- isotope ratio, (per mil)	O-18/ O-16 stable- isotope ratio, (per mil)	Carbon, organic, dis- solved (mg/L as C)
13	-62.0	-9.60	1.8
14	-62.5	-9.70	2.5
15	-58.5	-8.80	.8
16	-60.5	-9.10	2.4
17	--	--	--
18	-63.5	-9.70	1.6
19	--	--	--
20	-58.5	-9.20	2.0
21	--	--	--
22	-59.0	-9.30	1.2
23	-60.0	-9.10	.7
24	-60.0	-8.90	3.8
25	-66.0	-9.80	1.6
26	-61.5	-9.20	1.9
27	--	-9.95	.7

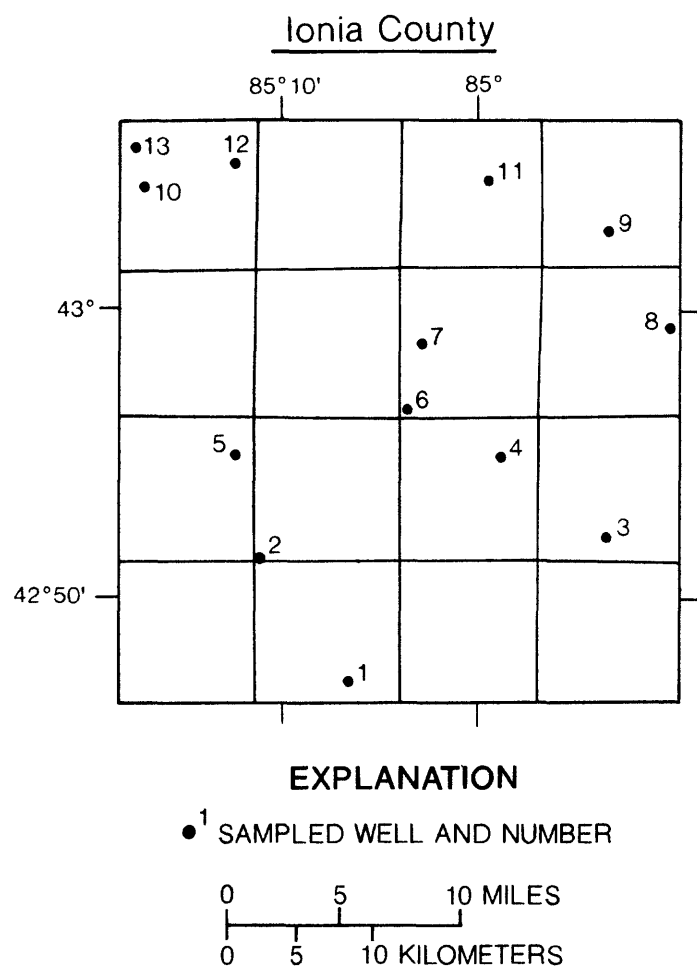


Table 17.--Physical and chemical characteristics for ground water in Ionia County

[Analyses by U.S. Geological Survey. Geologic unit: 112CLAY, clay; 112GRVL, gravel; 112SAND, sand; 112SDGV, sand and gravel; 321GDRV, Grand River Formation; 324PARM, Parma Sandstone; 324SGNW, Saginaw Formation; 333MCGN, Michigan Formation. Units of measure: $\mu\text{S}/\text{cm}$, microsiemens per centimeter at 25 degrees Celsius; $^{\circ}\text{C}$, degrees Celsius; mg/L , milligrams per liter; $\mu\text{g}/\text{L}$, micrograms per liter. --, no analysis made; <, less than. Alkalinity determined by use of the fixed-endpoint titration method on whole-water samples]

Well number	Latitude	Longitude	Date	Geologic unit	Depth of well, total (feet)	Specific conductance ($\mu\text{S}/\text{cm}$)	pH (standard units)	Temperature water ($^{\circ}\text{C}$)	Oxygen, dissolved (mg/L)
1	42°47'26"N	85°07'15"W	7-21-86	112SDGV	96	564	7.37	11.0	0.1
2	42°51'44"N	85°11'54"W	6-09-88	333MCGN	560	2,600	7.32	11.5	0

Table 17.--Physical and chemical characteristics for ground water in Ionia County--Continued

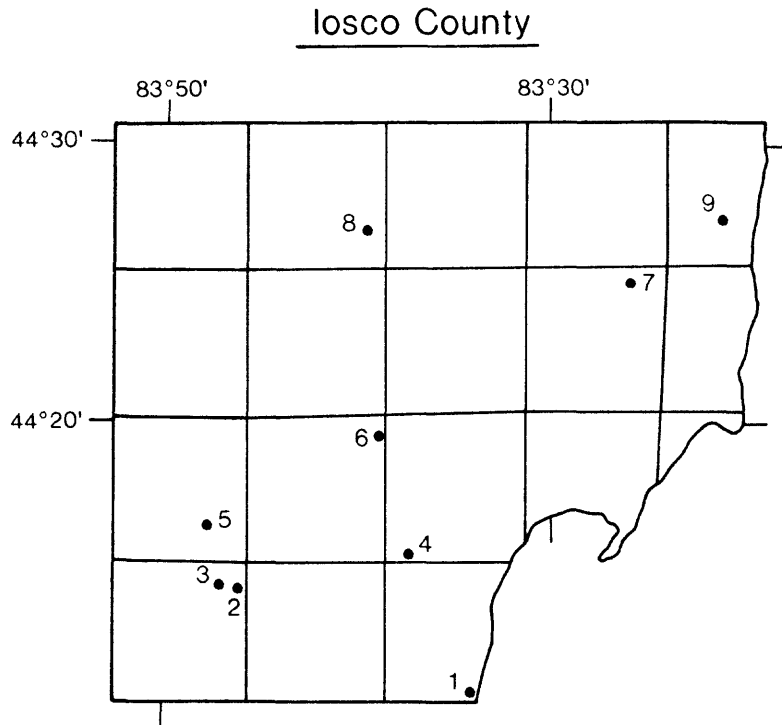
Well number	Latitude	Longitude	Date	Geo-logic unit	Depth of well, total (feet)	Specific conductance (μ S/cm)	pH (standard units)	Temperature water ($^{\circ}$ C)	Oxygen, dissolved (mg/L)
3	42°52'36"N	84°54'15"W	5-12-86	324PARM	645	22,400	7.08	13.5	0
4	42°55'30"N	84°59'42"W	5-18-87	324SGNW	245	601	7.47	11.0	.2
5	42°55'33"N	85°13'10"W	5-28-87	112SDGV	118	464	7.21	11.0	4.2
6	42°57'18"N	85°04'31"W	7-20-88	333MCGN	453	691	7.19	14.0	0
7	42°59'30"N	85°03'45"W	7-24-86	112SDGV	150	617	7.24	9.5	.1
8	43°00'11"N	84°51'03"W	7-02-86	321GDRV	485	551	7.39	13.0	.4
9	43°03'43"N	84°54'10"W	6-17-88	324SGNW	450	774	7.53	13.5	1.2
10	43°05'16"N	85°17'51"W	5-28-87	112SAND	222	479	7.47	12.0	1.9
11	43°05'28"N	85°00'17"W	7-20-88	333MCGN	478	2,700	7.45	12.0	.4
12	43°06'08"N	85°13'10"W	5-28-87	112GRVL	180	478	7.48	11.0	.4
13	43°06'37"N	85°18'16"W	6-09-88	112CLAY	462	540	7.52	12.0	4.0

Well number	Calcium, dissolved (mg/L as Ca)	Magnesium, dissolved (mg/L as Mg)	Sodium, dissolved (mg/L as Na)	Potassium, dissolved (mg/L as K)	Alkalinity, field (mg/L as CaCO_3)	Sulfide, total (mg/L as S)	Sulfate, dissolved (mg/L as SO_4)	Chloride, dissolved (mg/L as Cl)	Fluoride, dissolved (mg/L as F)	Bromide, dissolved (mg/L as Br)
1	82	29	7.3	1.1	308	<0.5	28	6.7	0.30	0.018
2	510	30	190	11	325	.05	1,300	170	.60	.90
3	1,200	240	5,400	69	107	--	1,900	11,000	.40	53
4	73	29	9.4	1.0	314	.025	11	1.1	.40	.012
5	69	24	4.4	.60	304	--	33	4.7	.20	.021
6	120	32	29	3.2	379	.13	190	8.1	.40	.038
7	91	27	5.8	1.6	273	<.5	58	22	.20	.042
8	76	29	16	1.9	333	<.5	5.9	9.3	.50	.060
9	120	37	40	3.4	367	<.02	160	21	.40	.11
10	70	23	9.5	.80	268	--	<5.0	1.3	.40	<.010
11	530	97	91	5.6	143	<.02	1,800	42	.90	.17
12	69	21	9.5	.60	212	--	33	19	.10	.089
13	74	27	8.2	1.2	240	--	32	17	.20	.097

Table 17.--Physical and chemical characteristics for ground water in Ionia County--Continued

Well number	Silica, dissolved (mg/L as SiO ₂)	Solids, residue at 180 °C, dissolved (mg/L)	Nitrogen, NO ₂ +NO ₃ , dissolved (mg/L as N)	Nitrogen, ammonia, dissolved (mg/L as N)	Aluminum, dissolved (μg/L as Al)	Arsenic, dissolved (μg/L as As)	Barium, dissolved (μg/L as Ba)	Boron, dissolved (μg/L as B)	Iron, dissolved (μg/L as Fe)	Iron, ferrous, dissolved (μg/L as Fe)
1	17	346	<0.100	0.130	10	5	--	20	1,100	--
2	12	2,410	--	--	<10	1	<100	1,100	1,600	--
3	6.6	19,400	--	--	20	<1	--	6,800	3,400	--
4	18	320	--	--	<10	3	120	50	890	850
5	13	280	--	--	<10	<1	38	20	6	<20
6	9.8	583	--	--	<10	<1	17	210	6,300	2,800
7	10	356	<.100	.060	<10	1	--	20	910	--
8	17	338	<.100	.310	10	<1	--	60	780	--
9	12	590	--	--	<10	<1	19	140	3,200	2,400
10	20	286	--	--	<10	<1	90	40	990	750
11	21	2,820	--	--	<10	3	<100	710	860	--
12	14	286	--	--	<10	1	38	20	260	250
13	12	341	--	--	<10	<1	25	20	21	<20

Well number	Lithium, dissolved (μg/L as Li)	Manganese, dissolved (μg/L as Mn)	Strontium, dissolved (μg/L as Sr)	Zinc, dissolved (μg/L as Zn)	H-2/H-1 stable isotope ratio, (per mil)	O-18/O-16 stable isotope ratio, (per mil)	Carbon, organic, dissolved (mg/L as C)
1	11	55	190	9	-60.5	-9.50	1.2
2	50	19	4400	700	--	-9.15	1.1
3	500	320	27,000	70	-54.0	-8.00	--
4	16	25	420	24	-61.5	-9.30	1.6
5	6	1	110	<3	-65.5	-10.10	.9
6	29	56	1,600	8	--	--	--
7	9	100	80	15	-66.0	-10.10	1.7
8	18	29	610	17	-60.0	-9.30	2.2
9	36	67	1,500	16	--	--	1.4
10	6	57	540	28	-67.0	-10.20	1.4
11	80	90	8,600	1,800	--	--	--
12	5	47	110	<3	-66.0	-10.10	.8
13	6	<1	61	110	--	-10.10	1.0



EXPLANATION

●¹ SAMPLED WELL AND NUMBER

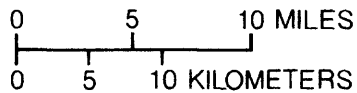


Table 18.--Physical and chemical characteristics for ground water in Iosco County

[Analyses by U.S. Geological Survey. Geologic unit: 112SAND, sand; 333MCGN, Michigan Formation; 337MRSL, Marshall Sandstone. Units of measure: $\mu\text{S}/\text{cm}$, microsiemens per centimeter at 25 degrees Celsius; $^{\circ}\text{C}$, degrees Celsius; mg/L , milligrams per liter; $\mu\text{g}/\text{L}$, micrograms per liter; pCi/L , picocuries per liter. --, no analysis made; <, less than. Alkalinity determined by use of the fixed-endpoint titration method on whole-water samples]

Well number	Latitude	Longitude	Date	Geo-logic unit	Depth of well, total (feet)	Specific conductance ($\mu\text{S}/\text{cm}$)	pH (stand-ard units)	Temper-ature water ($^{\circ}\text{C}$)	Oxygen, dis-solved (mg/L)
1	44°10'35"N	83°33'40"W	7-16-87	333MCGN	450	2,560	7.49	14.0	0.3
2	44°14'30"N	83°46'55"W	8-05-86	333MCGN	43	633	7.30	11.0	7.4

Table 18.--Physical and chemical characteristics for ground water in Iosco County--Continued

Well number	Latitude	Longitude	Date	Geo-logic unit	Depth of well, total (feet)	Specific conductance ($\mu\text{S}/\text{cm}$)	pH (standard units)	Temperature water ($^{\circ}\text{C}$)	Oxygen, dissolved (mg/L)
3	44°14'35"N	83°48'05"W	8-05-86	333MCGN	290	1,500	7.47	10.0	0.7
4	44°15'48"N	83°38'08"W	7-07-88	337MRS�	340	2,620	7.21	10.5	.3
5	44°16'39"N	83°48'38"W	7-27-88	337MRS�	397	1,340	7.35	11.5	0
6	44°20'00"N	83°39'40"W	7-16-87	337MRS�	295	402	7.89	12.0	0
7	44°25'30"N	83°26'42"W	7-15-87	112SAND	92	309	8.45	10.0	.5
8	44°27'20"N	83°40'24"W	7-15-87	337MRS�	110	1,440	8.08	10.0	.4
9	44°27'44"N	83°21'51"W	5-19-86	337MRS�	190	--	--	--	--
"	"	"	"	"	"	7,150	7.70	10.0	--

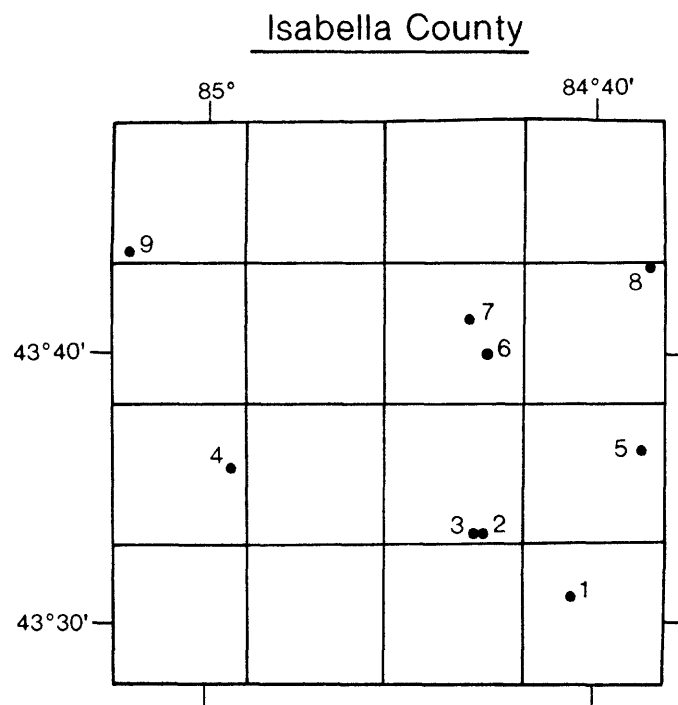
Well number	Calcium, dissolved (mg/L as Ca)	Magnesium, dissolved (mg/L as Mg)	Sodium, dissolved (mg/L as Na)	Potassium, dissolved (mg/L as K)	Alkalinity, field (mg/L as CaCO_3)	Sulfide, total (mg/L as S)	Sulfate, dissolved (mg/L as SO_4)	Chloride, dissolved (mg/L as Cl)	Fluoride, dissolved (mg/L as F)	Bromide, dissolved (mg/L as Br)
1	120	14	390	3.6	254	0.02	250	570	0.60	0.76
2	100	22	11	1.1	362	<.5	56	36	.10	.038
3	110	14	180	3.0	164	<.5	160	270	.40	.65
4	240	42	310	3.9	146	<.02	660	480	.50	.99
5	110	16	170	2.6	181	<.02	250	210	.40	.48
6	42	13	34	2.0	165	.025	88	2.3	.90	.015
7	31	11	16	.70	147	.02	2.5	24	.60	.055
8	55	17	220	2.9	255	.02	98	310	.50	1.3
9	--	--	--	--	--	--	--	--	--	--
"	170	82	1,200	8.7	--	--	56	2,500	.80	--

Well number	Silica, dissolved (mg/L as SiO_2)	Solids, residue at 180 $^{\circ}\text{C}$, dissolved (mg/L)	Nitrogen, NO_2+NO_3 , dissolved (mg/L as N)	Nitrogen, ammonia, dissolved (mg/L as N)	Aluminum, dissolved ($\mu\text{g}/\text{L}$ as Al)	Arsenic, dissolved ($\mu\text{g}/\text{L}$ as As)	Barium, dissolved ($\mu\text{g}/\text{L}$ as Ba)	Boron, dissolved ($\mu\text{g}/\text{L}$ as B)	Iron, dissolved ($\mu\text{g}/\text{L}$ as Fe)	Iron, ferrous, dissolved ($\mu\text{g}/\text{L}$ as Fe)
1	9.9	1,460	--	--	<10	<1	100	460	430	430
2	6.9	400	0.130	0.050	<10	<1	--	60	16	--
3	14	883	<.100	.550	<10	<1	--	180	450	--
4	11	1,840	--	--	<10	2	<100	530	1,000	1,000
5	12	874	--	--	10	<1	12	200	810	--
6	12	273	--	--	<10	1	32	270	780	710

Table 18.--Physical and chemical characteristics for ground water in Iosco County--Continued

Well number	Silica, dissolved (mg/L as SiO ₂)	Solids, residue at 180 °C, dissolved (mg/L)	Nitrogen, NO ₂ +NO ₃ , dissolved (mg/L as N)	Nitrogen, ammonia, dissolved (mg/L as N)	Aluminum, dissolved (μg/L as Al)	Arsenic, dissolved (μg/L as As)	Barium, dissolved (μg/L as Ba)	Boron, dissolved (μg/L as B)	Iron, dissolved (μg/L as Fe)	Iron, ferrous, dissolved (μg/L as Fe)
7	12	174	--	--	<10	<1	19	20	210	200
8	9.9	820	--	--	<10	<2	51	520	23	--
9	--	--	--	--	--	--	--	--	--	--
"	8.3	4,180	<0.100	1.80	--	--	--	--	810	--

Well number	Lithium, dissolved (μg/L as Li)	Manganese, dissolved (μg/L as Mn)	Strontium, dissolved (μg/L as Sr)	Zinc, dissolved (μg/L as Zn)	Tritium, total (pCi/L)	C-13/C-12 stable-isotope ratio, (per mil)	H-2/H-1 stable-isotope ratio, (per mil)	O-18/O-16 stable-isotope ratio, (per mil)	Carbon, organic dissolved (mg/L as C)
1	20	12	1,200	300	--	-12.60	-99.5	-14.20	1.4
2	7	1	330	65	--	--	-79.0	-11.50	1.9
3	15	20	990	130	--	-13.50	-79.0	-11.90	1.1
4	30	25	3	840	--	--	--	-12.10	.8
5	13	19	1,100	98	--	--	--	-11.75	--
6	9	22	560	190	--	--	-70.5	-10.40	1.8
7	<4	11	370	44	--	-13.80	-75.5	-11.20	1.6
8	<24	110	1,600	4	--	-10.50	-76.0	-11.20	1.4
9	--	--	--	--	--	--	-119.5	-17.00	--
"	--	150	--	--	<200	--	--	--	1.1



EXPLANATION

●¹ SAMPLED WELL AND NUMBER

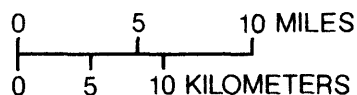


Table 19.--Physical and chemical characteristics for ground water in Isabella County

[Analyses by U.S. Geological Survey. Geologic unit: 112GRVL, gravel; 112SAND, sand; 112SDGV, sand and gravel; 321GDRV, Grand River Formation; 324SGNW, Saginaw Formation. Units of measure: $\mu\text{S}/\text{cm}$, microsiemens per centimeter at 25 degrees Celsius; $^{\circ}\text{C}$, degrees Celsius; mg/L , milligrams per liter; $\mu\text{g}/\text{L}$, micrograms per liter; pCi/L , picocuries per liter. --, no analysis made; <, less than. Alkalinity determined by use of the fixed-endpoint titration method on whole-water samples]

Well number	Latitude	Longitude	Date	Geologic unit	Depth of well, total (feet)	Specific conductance ($\mu\text{S}/\text{cm}$)	pH (standard units)	Temperature water ($^{\circ}\text{C}$)	Oxygen, dissolved (mg/L)
1	43°31'46"N	84°41'33"W	6-22-87	112GRVL	151	493	7.44	11.0	0
2	43°34'07"N	84°46'05"W	8-04-86	321GDRV	504	755	7.43	12.5	1.5

Table 19.--Physical and chemical characteristics for ground water in Isabella County--Continued

Well number	Latitude	Longitude	Date	Geologic unit	Depth of well, total (feet)	Specific conductance ($\mu\text{S}/\text{cm}$)	pH (stand-ard units)	Temperature water ($^{\circ}\text{C}$)	Oxygen, dis-solved (mg/L)
3	43°34'07"N	84°46'06"W	8-04-86	112SDGV	102	675	7.29	11.0	0.3
4	43°36'32"N	84°59'18"W	6-22-87	112SDGV	199	359	7.66	12.0	--
5	43°37'14"N	84°37'57"W	6-03-87	324SGNW	525	9,620	6.82	17.0	10.4
6	43°40'47"N	84°46'02"W	5-25-88	324SGNW	575	3,720	7.42	16.0	0
7	43°42'00"N	84°47'02"W	6-22-87	112SAND	153	1,310	7.60	14.0	0
8	43°43'58"N	84°37'33"W	6-29-88	321GDRV	430	5,560	7.42	11.0	0
9	43°44'30"N	85°04'38"W	6-22-87	112SAND	137	352	7.77	12.0	0

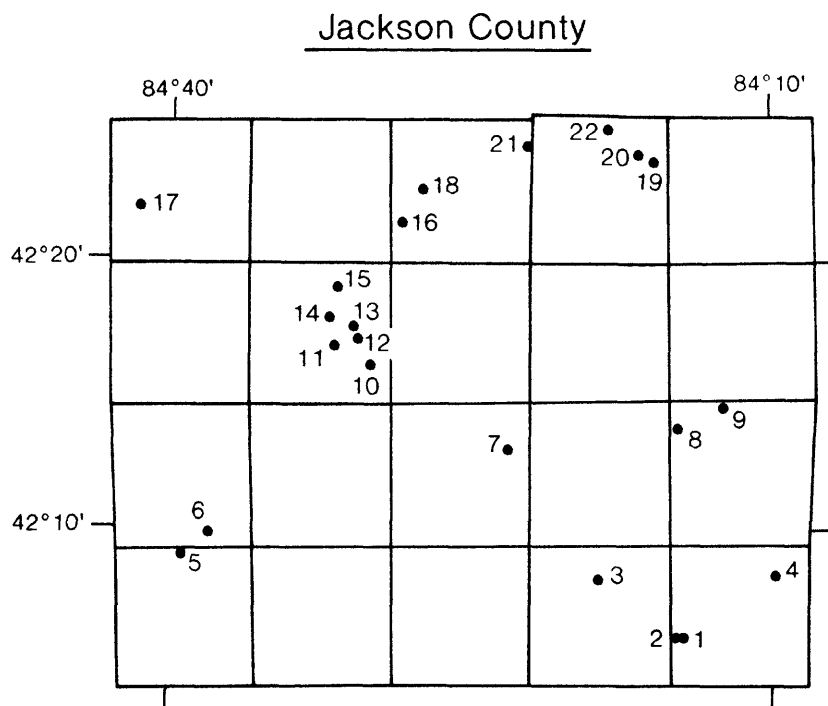
Well number	Calcium, dis-solved (mg/L as Ca)	Magne-sium, dis-solved (mg/L as Mg)	Sodium, dis-solved (mg/L as Na)	Potas-sium, dis-solved (mg/L as K)	Alka-linity, field (mg/L as CaCO_3)	Sulfide, total (mg/L as S)	Sulfate, dis-solved (mg/L as SO_4)	Chlo-ride, dis-solved (mg/L as Cl)	Fluo-ride, dis-solved (mg/L as F)	Bromide, dis-solved (mg/L as Br)
1	72	23	8.9	1.3	450	0.03	8.6	0.80	0.40	<0.010
2	84	27	35	1.9	261	<.5	100	25	.40	.10
3	96	31	14	1.6	304	<.5	68	23	.30	.14
4	56	16	2.3	.70	356	<.02	20	3.1	.10	<.010
5	490	94	1,100	20	200	--	450	2,600	.30	9.1
6	220	46	630	12	121	.03	1,600	330	.40	.74
7	150	45	74	2.7	160	--	510	44	.40	.13
8	460	94	670	5.0	152	.02	1,200	1,100	.40	3.5
9	47	15	9.0	.90	186	.05	6.8	.70	.20	<.010

Well number	Silica, dis-solved (mg/L as SiO_2)	Solids, residue at 180 $^{\circ}\text{C}$, dis-solved (mg/L)	Nitro-gen, NO_2+NO_3 , dis-solved (mg/L as N)	Nitro-gen, ammonia, dis-solved (mg/L as N)	Alum-inum, dis-solved ($\mu\text{g}/\text{L}$ as Al)	Arsenic, dis-solved ($\mu\text{g}/\text{L}$ as As)	Barium, dis-solved ($\mu\text{g}/\text{L}$ as Ba)	Boron, dis-solved ($\mu\text{g}/\text{L}$ as B)	Iron, dis-solved ($\mu\text{g}/\text{L}$ as Fe)	Iron, ferrous, dis-solved ($\mu\text{g}/\text{L}$ as Fe)
1	18	293	--	--	<10	8	79	20	1,300	1,100
2	16	457	<0.100	0.310	<10	1	--	80	300	--
3	16	441	<.100	.250	<10	7	--	40	1,400	--
4	13	218	--	--	<10	3	21	<10	140	120
5	7.5	5,130	--	--	<10	<1	<100	630	1,700	--
6	18	2,920	--	--	<10	<1	<100	1,600	3,200	910
7	14	978	--	--	<10	2	22	170	710	--
8	14	3,880	--	--	<10	<1	<100	220	2,800	2,400
9	14	200	--	--	<10	6	49	20	750	680

Table 19.--Physical and chemical characteristics for ground water in Isabella County--Continued

Well number	Lithium, dissolved ($\mu\text{g/L}$ as Li)	Manganese, dissolved ($\mu\text{g/L}$ as Mn)	Strontium, dissolved ($\mu\text{g/L}$ as Sr)	Zinc, dissolved ($\mu\text{g/L}$ as Zn)	Tritium, total (pCi/L)	C-13/C-12 stable-isotope ratio, (per mil)	Carbon-14 (percent modern)	H-2/H-1 stable-isotope ratio, (per mil)	O-18/O-16 stable-isotope ratio, (per mil)	S-34/S-32 stable-isotope ratio, (per mil)
1	11	36	390	8	--	--	--	-65.5	-9.90	--
2	15	9	990	9	--	-13.90	--	-65.5	-9.90	--
3	9	51	470	16	--	-13.00	--	-66.0	-10.00	--
4	9	35	51	75	--	--	--	-69.0	-10.30	--
5	340	77	13,000	20	--	-11.30	--	-68.0	-10.30	--
6	120	31	1,900	20	<2.5	-9.60	<1.4	-80.9	-11.60	15.40
7	31	73	2,900	11	--	-12.60	--	-67.5	-10.30	--
8	50	140	7,300	1,500	--	--	--	-70.5	-10.40	--
9	9	26	220	37	--	-12.30	--	-69.0	-10.50	--

Well number	Carbon, organic, dissolved (mg/L as C)
1	4.3
2	1.4
3	2.3
4	4.2
5	.7
6	.7
7	3.7
8	2.9
9	3.7



EXPLANATION

●¹ SAMPLED WELL AND NUMBER

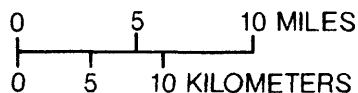


Table 20.--Physical and chemical characteristics for ground water in Jackson County

[Analyses by U.S. Geological Survey. Geologic unit: 112GRVL, gravel; 112SAND, sand; 112SDGV, sand and gravel; 324SGNW, Saginaw Formation; 337MRSL, Marshall Sandstone. Units of measure: $\mu\text{S}/\text{cm}$, microsiemens per centimeter at 25 degrees Celsius; $^{\circ}\text{C}$, degrees Celsius; mg/L , milligrams per liter; $\mu\text{g}/\text{L}$, micrograms per liter; pCi/L , picocuries per liter. --, no analysis made; <, less than. Alkalinity determined by use of the fixed-endpoint titration method on whole-water samples]

Well number	Latitude	Longitude	Date	Geologic unit	Depth of well, total (feet)	Specific conductance ($\mu\text{S}/\text{cm}$)	pH (stand-ard units)	Temperature water ($^{\circ}\text{C}$)	Oxygen, dissolved (mg/L)
1	42°06'40"N	84°14'48"W	5-21-87	337MRSL	40	764	7.08	11.0	0.5
2	42°06'40"N	84°14'49"W	5-21-87	337MRSL	131	707	6.75	12.0	.7

Table 20.--Physical and chemical characteristics for ground water in Jackson County--Continued

Well number	Latitude	Longitude	Date	Geo-logic unit	Depth of well, total (feet)	Specific conductance ($\mu\text{S}/\text{cm}$)	pH (standard units)	Temperature water ($^{\circ}\text{C}$)	Oxygen, dissolved (mg/L)
3	42°08'46"N	84°19'00"W	5-13-87	337MRS	65	1,010	7.66	11.0	0
4	42°08'47"N	84°10'06"W	5-13-87	337MRS	72	593	7.59	12.0	.2
5	42°09'48"N	84°39'50"W	7-14-86	112SAND	54	495	7.33	15.5	2.3
6	42°10'29"N	84°38'23"W	7-14-86	337MRS	100	559	7.11	11.0	2.8
"	"	"	"	"	"	--	--	--	--
7	42°13'34"N	84°23'09"W	7-09-86	337MRS	385	858	7.24	11.0	1.7
8	42°14'23"N	84°15'01"W	7-31-86	324SGNW	104	451	7.45	12.0	1.0
9	42°15'05"N	84°12'48"W	5-13-87	337MRS	78	904	7.03	11.0	.1
10	42°16'39"N	84°30'26"W	6-06-88	324SGNW	170	540	7.34	12.0	0
11	42°17'20"N	84°32'15"W	5-26-88	324SGNW	110	533	7.37	13.0	.5
12	42°17'34"N	84°31'01"W	6-06-88	324SGNW	100	554	7.32	12.0	0
13	42°18'01"N	84°31'14"W	5-27-88	324SGNW	140	525	7.44	12.5	0
14	42°18'24"N	84°32'24"W	5-27-88	324SGNW	175	681	7.32	11.0	.1
15	42°19'30"N	84°32'02"W	5-26-88	324SGNW	125	535	7.40	13.0	0
16	42°21'59"N	84°28'50"W	7-31-86	112SDGV	95	636	7.18	11.5	.6
17	42°22'38"N	84°42'01"W	7-14-86	324SGNW	245	1,010	7.05	11.0	.1
18	42°23'10"N	84°27'43"W	5-12-87	324SGNW	145	531	7.33	13.0	.1
19	42°24'11"N	84°16'13"W	7-31-86	112SDGV	37	590	7.30	13.0	1.9
20	42°24'30"N	84°17'05"W	7-31-86	324SGNW	213	1,020	6.91	13.0	.3
21	42°24'52"N	84°22'29"W	7-31-86	112GRVL	44	515	7.33	12.0	1.4
22	42°25'24"N	84°18'33"W	6-21-88	337MRS	393	675	7.20	12.0	0

Well number	Calcium, dissolved (mg/L as Ca)	Magnesium, dissolved (mg/L as Mg)	Sodium, dissolved (mg/L as Na)	Potassium, dissolved (mg/L as K)	Alkalinity, field (mg/L as CaCO_3)	Sulfide, total (mg/L as S)	Sulfate, dissolved (mg/L as SO_4)	Chloride, dissolved (mg/L as Cl)	Fluoride, dissolved (mg/L as F)	Bromide, dissolved (mg/L as Br)
1	110	27	17	1.6	302	--	49	33	0.30	0.070
2	98	25	130	1.5	309	0.03	56	35	.40	.021
3	95	27	58	1.4	211	.06	53	150	.20	.077
4	77	30	1.7	0.80	230	--	53	6.7	.10	.028
5	100	27	8.7	1.0	294	<.5	41	13	.20	.072
6	86	20	5.9	1.0	245	<.5	23	14	.20	.037
"	--	--	--	--	--	--	--	--	--	--
7	120	32	48	3.0	300	<.5	120	71	.20	.12
8	69	18	4.1	1.1	294	<.5	27	3.9	.20	.028
9	100	28	31	1.8	270	--	72	67	.20	.052

Table 20.--Physical and chemical characteristics for ground water in Jackson County--Continued

Well number	Calcium, dissolved (mg/L as Ca)	Magnesium, dissolved (mg/L as Mg)	Sodium, dissolved (mg/L as Na)	Potassium, dissolved (mg/L as K)	Alkalinity, field (mg/L as CaCO ₃)	Sulfide, total (mg/L as S)	Sulfate, dissolved (mg/L as SO ₄)	Chloride, dissolved (mg/L as Cl)	Fluoride, dissolved (mg/L as F)	Bromide, dissolved (mg/L as Br)
10	83	28	4.9	3.2	383	<0.02	22	6.6	0.40	<0.010
11	80	25	3.5	5.0	304	<.02	27	2.4	.30	.025
12	90	23	6.3	1.7	302	<.02	56	3.6	.30	.026
13	55	25	38	7.8	353	.08	6.2	4.2	.40	.036
14	110	31	4.9	2.4	337	<.02	81	17	.30	.045
15	86	23	5.2	0.90	253	.03	56	15	.30	.030
16	100	28	3.7	1.0	294	<.5	69	12	.10	.047
17	140	42	34	2.8	416	<.5	90	83	.20	.11
18	80	23	2.6	1.0	275	.06	38	2.1	.20	.039
19	85	28	15	1.4	327	<.5	59	19	.20	.029
20	180	34	17	4.6	295	<.5	360	5.7	.30	.022
21	81	24	4.5	0.80	229	<.5	68	10	.10	.033
22	120	32	5.6	1.5	341	<.02	85	3.7	.20	.021

Well number	Silica, dissolved (mg/L as SiO ₂)	Solids, residue at 180 °C, dissolved (mg/L)	Nitrogen, NO ₂ +NO ₃ , dissolved (mg/L as N)	Nitrogen, ammonia, dissolved (mg/L as N)	Aluminum, dissolved (µg/L as Al)	Arsenic, dissolved (µg/L as As)	Barium, dissolved (µg/L as Ba)	Boron, dissolved (µg/L as B)	Copper, dissolved (µg/L as Cu)	Iron, dissolved (µg/L as Fe)
1	16	442	--	--	<10	9	150	50	--	1,100
2	16	831	--	--	50	16	100	50	--	990
3	15	531	--	--	<10	4	250	<10	--	2,100
4	8.6	330	--	--	<10	<1	33	10	--	980
5	14	383	0.710	0.050	<10	<1	--	10	--	270
6	14	317	1.60	.070	<10	1	--	20	--	74
"	--	--	--	--	--	--	--	--	--	--
7	15	594	<.100	.220	<10	3	--	200	--	790
8	15	257	<.100	.100	<10	12	--	30	--	630
9	13	520	--	--	<10	4	190	50	--	1,200
10	16	336	--	--	<10	1	130	130	<1	700
11	12	279	--	--	<10	<1	81	440	1	540
12	14	363	--	--	<10	2	86	90	1	2,600
13	8.7	321	--	--	<10	<1	340	1,000	1	440
14	12	426	--	--	<10	<1	210	70	1	890
15	14	343	--	--	<10	1	9	10	<1	820
16	15	409	<.100	.060	<10	2	--	10	--	1,300

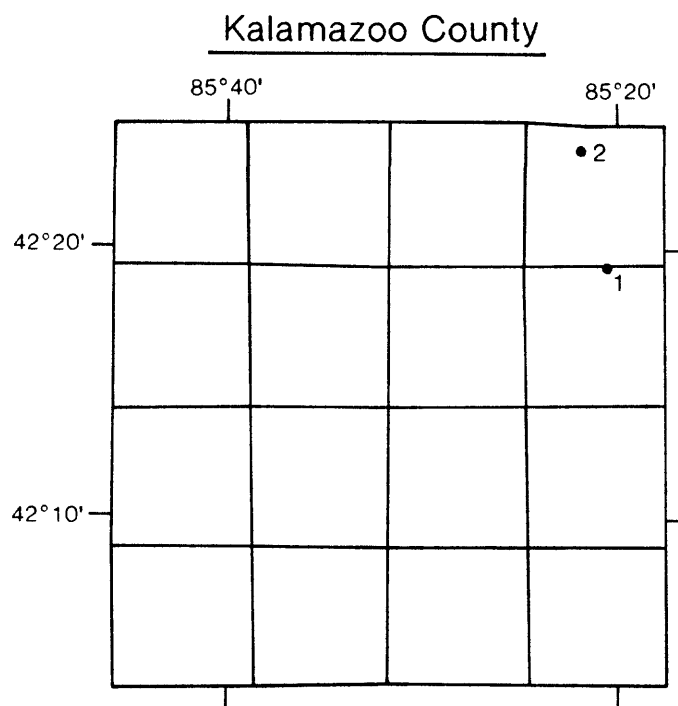
Table 20.--Physical and chemical characteristics for ground water in Jackson County--Continued

Well number	Silica, dis-solved (mg/L as SiO ₂)	Solids, residue at 180 °C, dis-solved (mg/L)	Nitro-gen, NO ₂ +NO ₃ , dis-solved (mg/L as N)	Nitro-gen, ammonia, dis-solved (mg/L as N)	Alum-inum, dis-solved (µg/L as Al)	Arsenic, dis-solved (µg/L as As)	Barium, dis-solved (µg/L as Ba)	Boron, dis-solved (µg/L as B)	Copper, dis-solved (µg/L as Cu)	Iron, dis-solved (µg/L as Fe)
17	16	662	<0.100	0.110	<10	2	--	50	--	1,000
18	15	332	--	--	<10	4	99	20	--	1,100
19	16	370	<.100	.080	<10	4	--	40	--	470
20	9.3	803	<.100	.430	<10	<1	--	500	--	750
21	12	343	<.100	.040	<10	1	--	<10	--	920
22	20	470	--	--	20	4	230	50	--	690

Well number	Iron, ferrous, dis-solved (µg/L as Fe)	Lead, dis-solved (µg/L as Pb)	Lithium, dis-solved (µg/L as Li)	Manga-nese, dis-solved (µg/L as Mn)	Stron-tium, dis-solved (µg/L as Sr)	Zinc, dis-solved (µg/L as Zn)	Radium-226, dis-solved, radon method (pCi/L)	Radium-228, dis-solved (pCi/L as Ra-228)	Uranium, natural dis-solved (µg/L as U)	C-13/C-12 stable-isotope ratio, (per mil)
1	1,000	--	20	91	740	6	--	--	--	-12.30
2	<20	--	17	120	1,200	37	--	--	--	-11.50
3	2,000	--	14	70	180	15	--	--	--	-11.50
4	1,100	--	12	150	84	7	--	--	--	--
5	--	--	7	33	90	84	--	--	--	--
6	--	--	8	64	92	15	--	--	--	--
"	--	--	--	--	--	--	--	--	--	--
7	--	--	15	36	1,000	18	--	--	--	--
8	--	--	7	9	300	29	--	--	--	--
9	1,100	--	13	33	400	9	--	--	--	--
10	700	<5	18	27	490	3	--	--	--	--
11	--	6	30	15	350	120	0.48	1.2	<0.01	--
12	1,700	<5	12	100	230	<3	--	--	--	--
13	440	<5	19	8	1,100	<3	--	--	--	--
14	830	<5	19	52	290	7	--	--	--	--
15	--	<5	10	30	87	<3	--	--	--	--
16	--	--	10	49	110	6	--	--	--	--
17	--	--	16	150	150	<3	--	--	--	-12.10
18	1,000	--	13	48	110	12	--	--	--	--
19	--	--	10	34	160	9	--	--	--	-12.30
20	--	--	22	24	5,500	53	--	--	--	-13.90
21	--	--	7	46	73	60	--	--	--	-10.80
22	690	--	17	17	440	19	--	--	--	--

Table 20.--Physical and chemical characteristics for ground water in Jackson County--Continued

Well number	H-2/ H-1 stable- isotope ratio, (per mil)	O-18/ O-16 stable- isotope ratio, (per mil)	Carbon, organic, dis- solved (mg/L as C)
1	--	--	1.2
2	-61.5	-9.40	1.4
3	--	--	1.2
4	-63.5	-9.60	.5
5	-64.5	-10.00	.5
6	-62.0	-9.40	1.8
"	-61.5	-9.40	--
7	-59.5	-9.20	2.0
8	-65.0	-10.00	1.0
9	-65.0	-9.90	.9
10	--	--	--
11	--	--	--
12	--	--	--
13	--	--	--
14	--	--	--
15	--	--	--
16	-64.0	-9.80	1.3
17	-64.0	-9.70	.8
18	-64.0	-9.70	.8
19	-68.0	-10.10	.7
20	-59.5	-9.20	1.6
21	-65.5	-10.20	.9
22	--	-10.00	1.0



EXPLANATION

●¹ SAMPLED WELL AND NUMBER

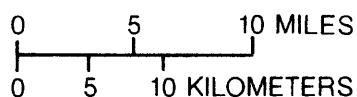


Table 21.--Physical and chemical characteristics for ground water in Kalamazoo County

[Analyses by U.S. Geological Survey. Geologic unit: 112SDGV, sand and gravel. Units of measure: μ S/cm, microsiemens per centimeter at 25 degrees Celsius; °C, degrees Celsius; mg/L, milligrams per liter; μ g/L, micrograms per liter. --, no analysis made; <, less than. Alkalinity determined by use of the fixed-endpoint titration method on whole-water samples]

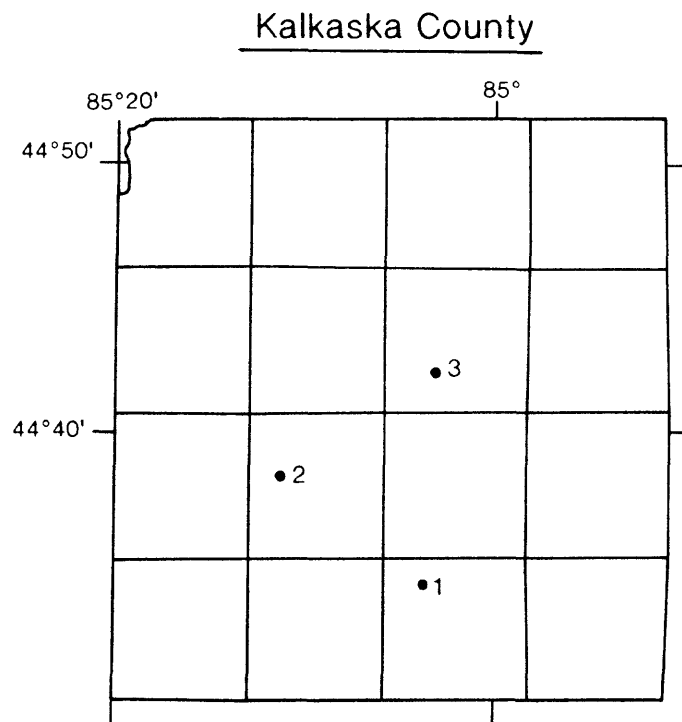
Well number	Latitude	Longitude	Date	Geo-logic unit	Depth of well, total (feet)	Specific conductance (μ S/cm)	pH (standard units)	Temperature water (°C)	Oxygen, dissolved (mg/L)
1	42°20'15"N	85°20'55"W	5-15-87	112SDGV	151	551	7.45	12.0	0.6
2	42°24'34"N	85°22'21"W	6-27-88	112SDGV	238	570	7.53	11.0	3.3

Table 21.--Physical and chemical characteristics for ground water in Kalamazoo County--Continued

Well number	Calcium, dissolved (mg/L as Ca)	Magnesium, dissolved (mg/L as Mg)	Sodium, dissolved (mg/L as Na)	Potassium, dissolved (mg/L as K)	Alkalinity, field (mg/L as CaCO ₃)	Sulfide, total (mg/L as S)	Sulfate, dissolved (mg/L as SO ₄)	Chloride, dissolved (mg/L as Cl)	Fluoride, dissolved (mg/L as F)	Bromide, dissolved (mg/L as Br)
1	77	22	8.2	1.2	249	--	23	15	0.10	0.031
2	88	25	6.9	1.7	264	<0.02	31	10	.30	.017

Well number	Silica, dissolved (mg/L as SiO ₂)	Solids, residue at 180 °C, dissolved (mg/L)	Aluminum, dissolved (μg/L as Al)	Arsenic, dissolved (μg/L as As)	Barium, dissolved (μg/L as Ba)	Boron, dissolved (μg/L as B)	Iron, dissolved (μg/L as Fe)	Iron, ferrous, dissolved (μg/L as Fe)	Lithium, dissolved (μg/L as Li)	Manganese, dissolved (μg/L as Mn)
1	15	313	10	1	290	20	390	300	10	580
2	12	328	<10	<1	74	20	20	<20	12	5

Well number	Strontium, dissolved (μg/L as Sr)	Zinc, dissolved (μg/L as Zn)	H-2/H-1 stable isotope ratio, (per mil)	O-18/O-16 stable isotope ratio, (per mil)	Carbon, organic, dissolved (mg/L as C)
1	120	16	-58.0	-8.80	1.9
2	120	5	--	-10.05	2.5



EXPLANATION

●¹ SAMPLED WELL AND NUMBER

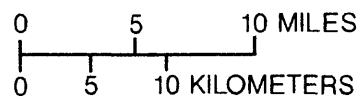


Table 22.--Physical and chemical characteristics for ground water in Kalkaska County

[Analyses by U.S. Geological Survey. Geologic unit: 112SAND, sand. Units of measure: $\mu\text{S}/\text{cm}$, microsiemens per centimeter at 25 degrees Celsius; $^{\circ}\text{C}$, degrees Celsius; mg/L , milligrams per liter; $\mu\text{g}/\text{L}$, micrograms per liter. --, no analysis made; <, less than. Alkalinity determined by use of the fixed-endpoint titration method on whole-water samples]

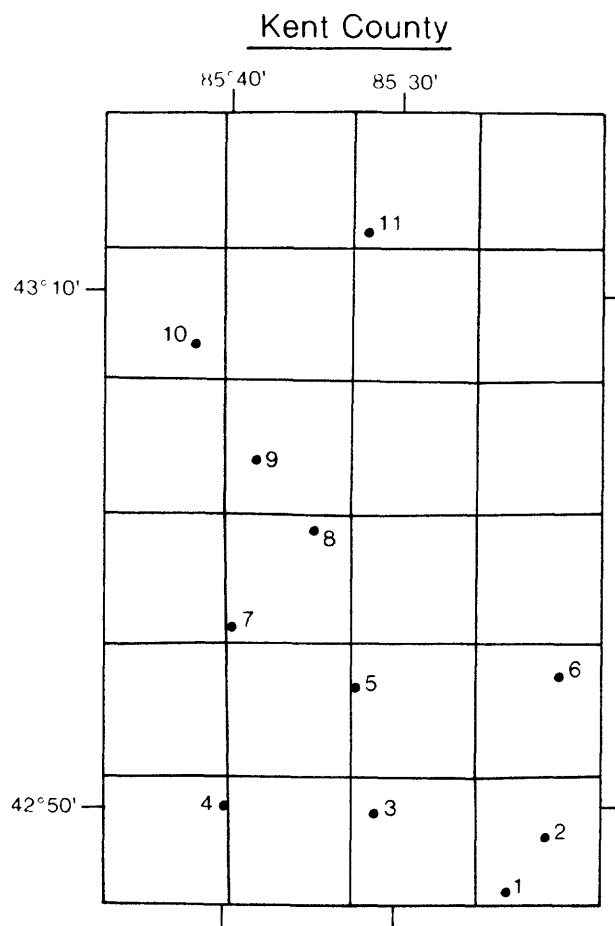
Well number	Latitude	Longitude	Date	Geologic unit	Depth of well, total (feet)	Specific conductance ($\mu\text{S}/\text{cm}$)	pH (standard units)	Temperature water ($^{\circ}\text{C}$)	Oxygen, dissolved (mg/L)
1	44°35'27"N	85°04'10"W	7-14-87	112SAND	117	614	7.62	11.5	0.2
2	44°39'18"N	85°11'40"W	8-21-86	112SAND	89	418	7.40	11.0	--
3	44°42'58"N	85°03'35"W	8-27-86	112SAND	89	292	7.56	10.5	--

Table 22.--Physical and chemical characteristics for ground water in Kalkaska County--Continued

Well number	Calcium, dissolved (mg/L as Ca)	Magnesium, dissolved (mg/L as Mg)	Sodium, dissolved (mg/L as Na)	Potassium, dissolved (mg/L as K)	Alkalinity, field (mg/L as CaCO ₃)	Sulfide, total (mg/L as S)	Sulfate, dissolved (mg/L as SO ₄)	Chloride, dissolved (mg/L as Cl)	Fluoride, dissolved (mg/L as F)	Bromide, dissolved (mg/L as Br)
1	96	20	14	1.2	170	0.02	180	10	0.20	0.029
2	65	14	3.6	1.0	166	<.5	42	10	<.10	.011
3	41	8.5	6.7	.40	124	<.5	9.0	10	<.10	.022

Well number	Silica, dissolved (mg/L as SiO ₂)	Solids, residue at 180 °C, dissolved (mg/L)	Nitrogen, nitrite, dissolved (mg/L as N)	Nitrogen, NO ₂ +NO ₃ , dissolved (mg/L as N)	Nitrogen, ammonia, dissolved (mg/L as N)	Aluminum, dissolved (μg/L as Al)	Arsenic, dissolved (μg/L as As)	Barium, dissolved (μg/L as Ba)	Boron, dissolved (μg/L as B)	Iron, dissolved (μg/L as Fe)
1	15	448	--	--	--	<10	<1	19	70	860
2	7.1	256	--	3.30	0.010	<10	<1	--	10	6
3	5.9	160	<0.010	.800	<.010	<10	<1	--	<10	3

Well number	Iron, ferrous, dissolved (μg/L as Fe)	Lithium, dissolved (μg/L as Li)	Manganese, dissolved (μg/L as Mn)	Strontium, dissolved (μg/L as Sr)	Zinc, dissolved (μg/L as Zn)	H-2/H-1 stable-isotope ratio, (per mil)	O-18/O-16 stable-isotope ratio, (per mil)	Carbon, organic, dissolved (mg/L as C)
1	780	14	56	1,500	96	-80.5	-11.90	1.2
2	--	6	<1	49	190	-81.5	-12.00	1.4
3	--	4	<1	27	12	-83.5	-12.40	.8



EXPLANATION

●¹ SAMPLED WELL AND NUMBER

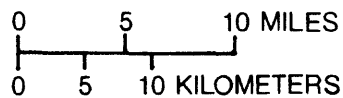


Table 23.--Physical and chemical characteristics for ground water in Kent County

[Analyses by U.S. Geological Survey. Geologic unit: 112SDGV, sand and gravel; 333BPRT, Bayport Limestone; 333MCGN, Michigan Formation; 337MRS�, Marshall Sandstone. Units of measure: $\mu\text{S}/\text{cm}$, microsiemens per centimeter at 25 degrees Celsius; $^{\circ}\text{C}$, degrees Celsius; mg/L , milligrams per liter; $\mu\text{g}/\text{L}$, micrograms per liter. --, no analysis made; <, less than. Alkalinity determined by use of the fixed-endpoint titration method on whole-water samples]

Well number	Latitude	Longitude	Date	Geologic unit	Depth of well, total (feet)	Specific conductance ($\mu\text{S}/\text{cm}$)	pH (standard units)	Temperature water ($^{\circ}\text{C}$)	Oxygen, dissolved (mg/L)
1	42°47'04"N	85°24'29"W	7-23-86	337MRS�	250	990	7.33	13.0	1.4
2	42°49'17"N	85°22'12"W	7-23-86	112SDGV	155	578	7.44	13.0	2.0

Table 23.--Physical and chemical characteristics for ground water in Kent County--Continued

Well number	Latitude	Longitude	Date	Geo-logic unit	Depth of well, total (feet)	Specific conductance ($\mu\text{S}/\text{cm}$)	pH (standard units)	Temperature water ($^{\circ}\text{C}$)	Oxygen, dissolved (mg/L)
3	42°50'07"N	85°32'05"W	11-10-87	337MRS	325	588	--	12.0	--
4	42°50'29"N	85°40'33"W	11-10-87	337MRS	238	800	--	14.5	--
5	42°55'10"N	85°33'10"W	6-30-87	337MRS	425	1,740	7.20	12.0	0
6	42°55'37"N	85°21'30"W	5-20-87	112SDGV	113	599	7.44	11.0	3.3
7	42°57'34"N	85°40'20"W	5-13-87	333MCGN	149	10,100	7.08	11.0	--
"	"	"	5-14-87	337MRS	220	6,560	7.01	11.5	1.2
8	43°01'24"N	85°35'42"W	8-25-86	333BPRT	288	379	7.70	11.5	1.2
9	43°04'08"N	85°39'00"W	6-30-87	333MCGN	260	1,060	7.01	14.0	.3
10	43°08'50"N	85°42'38"W	6-25-87	112SDGV	111	501	7.56	12.0	.6
11	43°13'14"N	85°32'44"W	7-23-86	112SDGV	167	476	7.68	11.0	.8

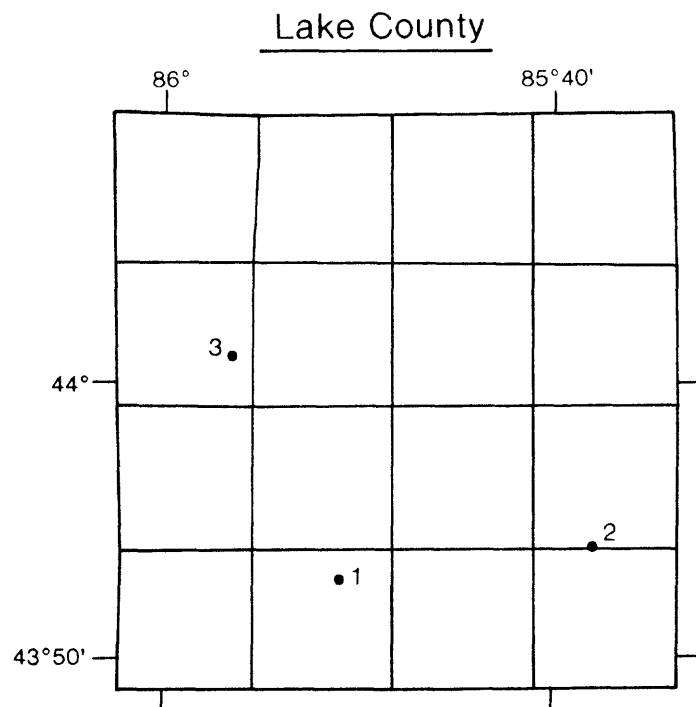
Well number	Calcium, dissolved (mg/L as Ca)	Magnesium, dissolved (mg/L as Mg)	Sodium, dissolved (mg/L as Na)	Potassium, dissolved (mg/L as K)	Alkalinity, field (mg/L as CaCO_3)	Sulfide, total (mg/L as S)	Sulfate, dissolved (mg/L as SO_4)	Chloride, dissolved (mg/L as Cl)	Fluoride, dissolved (mg/L as F)	Bromide, dissolved (mg/L as Br)
1	1.0	0.14	220	0.30	268	<0.5	220	1.1	0.30	<0.010
2	71	31	17	1.3	326	<.5	15	2.0	.40	.018
3	--	--	--	--	--	--	--	--	--	--
4	--	--	--	--	--	--	--	--	--	--
5	230	23	120	5.5	190	--	570	160	.30	.65
6	85	25	6.8	1.0	238	--	62	17	.30	.040
7	660	110	1,200	18	--	--	1,300	2,900	.40	13
"	520	85	860	12	200	--	900	1,700	.40	7.2
8	.20	.01	88	.10	294	<.5	8.9	7.4	.50	.021
9	1.6	.63	260	.70	298	.02	280	1.2	.20	.011
10	71	28	5.4	1.0	236	--	37	7.9	.20	.022
11	71	19	9.9	1.0	206	<.5	74	2.7	.40	<.010

Well number	Silica, dissolved (mg/L as SiO_2)	Solids, residue at 180 $^{\circ}\text{C}$, dissolved (mg/L)	Nitrogen, nitrite, dissolved (mg/L as N)	Nitrogen, NO_2+NO_3 , dissolved (mg/L as N)	Nitrogen, ammonia, dissolved (mg/L as N)	Aluminum, dissolved ($\mu\text{g}/\text{L}$ as Al)	Arsenic, dissolved ($\mu\text{g}/\text{L}$ as As)	Barium, dissolved ($\mu\text{g}/\text{L}$ as Ba)	Boron, dissolved ($\mu\text{g}/\text{L}$ as B)	Iron, dissolved ($\mu\text{g}/\text{L}$ as Fe)
1	18	629	--	<0.100	0.030	<10	<1	--	70	12
2	20	331	--	<.100	.150	<10	5	--	40	1,400

Table 23.--Physical and chemical characteristics for ground water in Kent County--Continued

Well number	Silica, dissolved (mg/L as SiO ₂)	Solids, residue at 180 °C, dissolved (mg/L)	Nitrogen, nitrite, dissolved (mg/L as N)	Nitrogen, NO ₂ +NO ₃ , dissolved (mg/L as N)	Nitrogen, ammonia, dissolved (mg/L as N)	Aluminum, dissolved (μg/L as Al)	Arsenic, dissolved (μg/L as As)	Barium, dissolved (μg/L as Ba)	Boron, dissolved (μg/L as B)	Iron, dissolved (μg/L as Fe)
3	--	--	--	--	--	--	--	--	--	--
4	--	--	--	--	--	--	--	--	--	--
5	12	1,310	--	--	--	<10	1	6	490	8
6	12	359	--	--	--	<10	<1	27	30	6
7	11	6,830	--	--	--	<10	4	<100	950	1,800
"	13	4,330	--	--	--	<10	2	<100	810	4,300
8	14	243	<0.010	<0.100	<0.010	<10	<1	--	60	<3
9	18	716	--	--	--	<10	2	<2	60	18
10	13	301	--	--	--	<10	<1	40	20	620
11	16	299	--	<.100	.210	<10	7	--	40	360

Well number	Iron, ferrous, dissolved (μg/L as Fe)	Lithium, dissolved (μg/L as Li)	Manganese, dissolved (μg/L as Mn)	Strontium, dissolved (μg/L as Sr)	Zinc, dissolved (μg/L as Zn)	C-13/C-12 stable-isotope ratio, (per mil)	H-2/H-1 stable-isotope ratio, (per mil)	O-18/O-16 stable-isotope ratio, (per mil)	Carbon, organic, dissolved (mg/L as C)
1	--	<4	1	13	34	--	-62.0	-9.50	2.2
2	--	13	62	330	41	--	-64.0	-9.80	1.5
3	--	--	--	--	--	--	-64.5	-9.75	--
4	--	--	--	--	--	--	-63.5	-9.60	--
5	--	48	120	5,700	17	-13.70	-63.5	-9.70	1.1
6	<20	13	<1	540	35	--	-67.0	-10.00	.8
7	--	160	180	16,000	70	-13.10	-63.0	-9.60	.6
"	--	110	140	13,000	50	-12.60	-62.5	-9.70	.7
8	--	<4	<1	1	11	--	-66.0	-10.30	.6
9	100	15	<1	17	58	-12.80	-66.5	-10.00	1.0
10	600	14	65	290	16	--	-67.5	-10.20	.9
11	--	10	30	490	7	--	-64.0	-10.10	1.9



EXPLANATION

●¹ SAMPLED WELL AND NUMBER

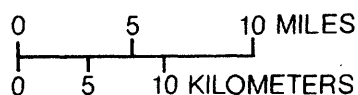


Table 24.--Physical and chemical characteristics for ground water in Lake County

[Analyses by U.S. Geological Survey. Geologic unit: 112SAND, sand; 337MRSL, Marshall Sandstone; 333MCGN, Michigan Formation. Units of measure: $\mu\text{S}/\text{cm}$, microsiemens per centimeter at 25 degrees Celsius; $^{\circ}\text{C}$, degrees Celsius; mg/L , milligrams per liter; $\mu\text{g}/\text{L}$, micrograms per liter. --, no analysis made; <, less than. Alkalinity determined by use of the fixed-endpoint titration method on whole-water samples]

Well number	Latitude	Longitude	Date	Geo-logic unit	Depth of well, total (feet)	Specific conductance ($\mu\text{S}/\text{cm}$)	pH (standard units)	Temperature water ($^{\circ}\text{C}$)	Oxygen, dissolved (mg/L)
1	43°53'20"N	85°51'30"W	7-09-87	112SAND	185	369	7.66	11.0	4.6
2	43°54'30"N	85°38'30"W	8-20-86	112SAND	245	351	7.72	10.5	.2
3	44°01'25"N	85°56'40"W	6-24-89	337MRSL	569 ^a	104,000	6.43	13.5	0
"	"	"	6-29-89	333MCGN	449 ^a	2,650	6.81	13.0	0

Table 24.--Physical and chemical characteristics for ground water in Lake County--Continued

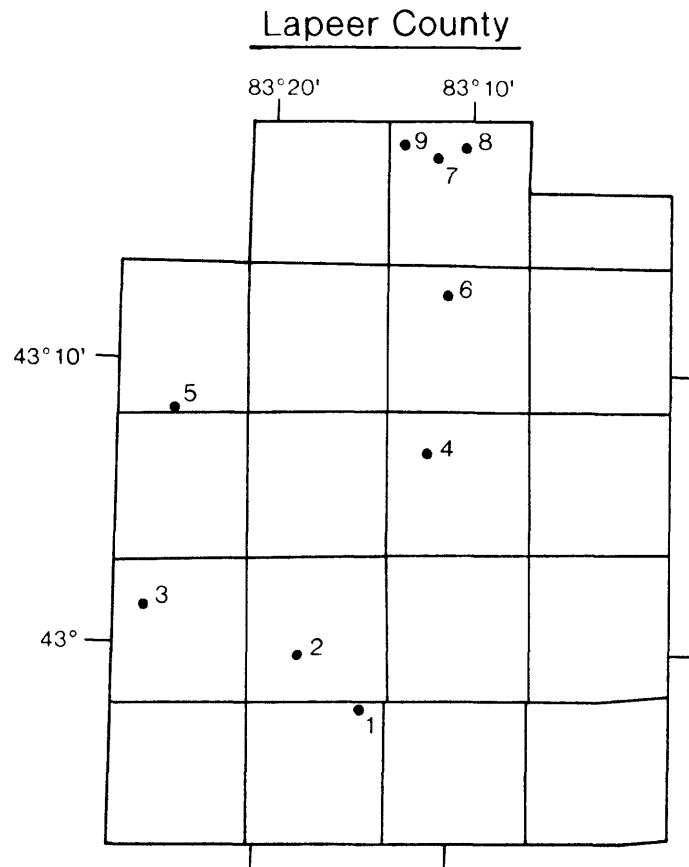
Well number	Calcium, dissolved (mg/L as Ca)	Magnesium, dissolved (mg/L as Mg)	Sodium, dissolved (mg/L as Na)	Potassium, dissolved (mg/L as K)	Alkalinity, field (mg/L as CaCO ₃)	Sulfide, total (mg/L as S)	Sulfate, dissolved (mg/L as SO ₄)	Chloride, dissolved (mg/L as Cl)	Fluoride, dissolved (mg/L as F)	Bromide, dissolved (mg/L as Br)
1	43	14	16	0.70	206	--	22	34	<0.10	0.13
2	47	16	5.3	.90	202	<0.5	4.8	1.2	.20	<.010
3	3,700	880	20,000	180	140	.045	1,900	44,000	.20	130
"	580	48	82	3.6	127	.025	1,600	4.4	1.1	.15

Well number	Silica, dissolved (mg/L as SiO ₂)	Solids, residue at 180 °C, dissolved (mg/L)	Nitrogen, NO ₂ +NO ₃ , dissolved (mg/L as N)	Nitrogen, ammonia, dissolved (mg/L as N)	Aluminum, dissolved (μg/L as Al)	Arsenic, dissolved (μg/L as As)	Barium, dissolved (μg/L as Ba)	Boron, dissolved (μg/L as B)	Copper, dissolved (μg/L as Cu)	Iron, dissolved (μg/L as Fe)
1	7.9	224	--	--	<10	1	16	40	--	3
2	14	211	<0.100	0.110	<10	4	--	10	--	770
3	7.5	81,400	--	--	10	<1	200	5,600	<2	12,000
"	17	2,520	--	--	<10	1	<100	350	5	2,100

Well number	Iron, ferrous, dissolved (μg/L as Fe)	Lead, dissolved (μg/L as Pb)	Lithium, dissolved (μg/L as Li)	Manganese, dissolved (μg/L as Mn)	Strontium, dissolved (μg/L as Sr)	Zinc, dissolved (μg/L as Zn)	C-13/C-12 stable isotope ratio, (per mil)	H-2/H-1 stable isotope ratio, (per mil)	O-18/O-16 stable isotope ratio, (per mil)	S-34/S-32 stable isotope ratio, (per mil)
1	--	--	<4	1	94	21	--	-73.0	-10.80	--
2	--	--	6	27	92	710	--	-67.5	-10.30	--
3	9,000	8	700	450	80,000	1,200	-26.70	-78.0	-10.35	25.40
"	2,000	<1	30	33	12,000	60	-10.80	-76.0	-11.20	20.00

Well number	Carbon, organic, dissolved (mg/L as C)
1	0.9
2	4.4
3	--
"	--

^a Depth represents top of sampled interval.



EXPLANATION

●¹ SAMPLED WELL AND NUMBER

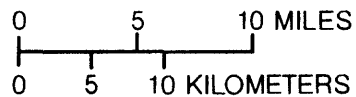


Table 25.--Physical and chemical characteristics for ground water in Lapeer County

[Analyses by U.S. Geological Survey. Geologic unit: 112SDGV, sand and gravel; 333MCGN, Michigan Formation; 337MRSL, Marshall Sandstone. Units of measure: $\mu\text{S}/\text{cm}$, microsiemens per centimeter at 25 degrees Celsius; $^{\circ}\text{C}$, degrees Celsius; mg/L , milligrams per liter; $\mu\text{g}/\text{L}$, micrograms per liter. --, no analysis made; <, less than. Alkalinity determined by use of the fixed-endpoint titration method on whole-water samples]

Well number	Latitude	Longitude	Date	Geo-logic unit	Depth of well, total (feet)	Specific conductance ($\mu\text{S}/\text{cm}$)	pH (stand-ard units)	Temperature water ($^{\circ}\text{C}$)	Oxygen, dis-solved (mg/L)
1	42°58'16"N	83°15'19"W	8-28-86	337MRSL	220	498	7.20	11.0	1.7
2	43°00'27"N	83°18'05"W	6-03-87	337MRSL	132	531	7.49	11.5	.4

Table 25.--Physical and chemical characteristics for ground water in Lapeer County--Continued

Well number	Latitude	Longitude	Date	Geo-logic unit	Depth of well, total (feet)	Specific conductance ($\mu\text{S}/\text{cm}$)	pH (stand-ard units)	Temperature water ($^{\circ}\text{C}$)	Oxygen, dis-solved (mg/L)
3	43°02'08"N	83°25'55"W	6-03-87	112SDGV	111	728	7.28	12.0	0
4	43°07'59"N	83°12'02"W	7-28-88	337MRS�	360	375	7.44	11.0	0
5	43°09'13"N	83°24'46"W	7-16-86	333MCGN	280	1,390	7.79	14.0	1.1
6	43°13'47"N	83°11'13"W	7-16-86	337MRS�	250	945	7.38	12.0	.5
7	43°18'43"N	83°12'00"W	7-16-86	333MCGN	160	400	7.90	12.0	.4
8	43°19'09"N	83°10'40"W	7-16-86	337MRS�	400	790	7.58	11.5	.9
9	43°19'10"N	83°13'43"W	7-16-86	112SDGV	80	412	7.89	11.0	1.1

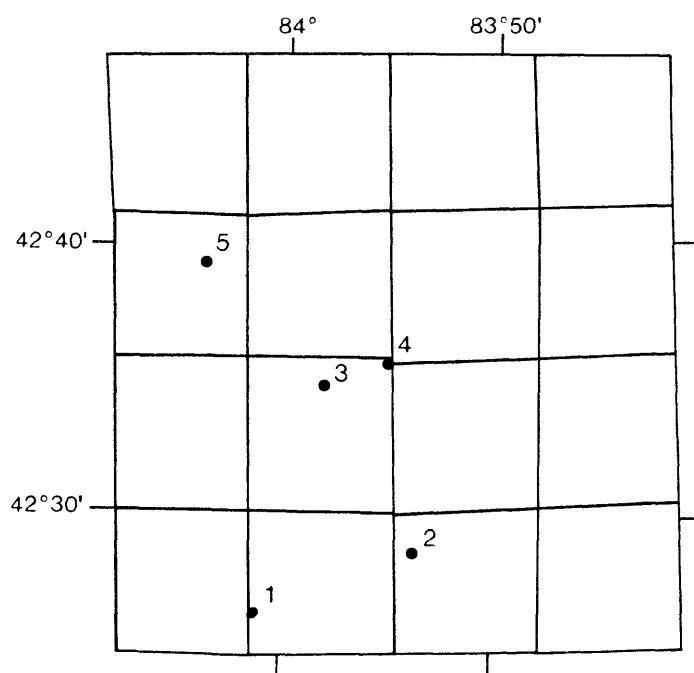
Well number	Calcium, dis-solved (mg/L as Ca)	Magne-sium, dis-solved (mg/L as Mg)	Sodium, dis-solved (mg/L as Na)	Potas-sium, dis-solved (mg/L as K)	Alka-linity, field (mg/L as CaCO_3)	Sulfide, total (mg/L as S)	Sulfate, dis-solved (mg/L as SO_4)	Chlo-ride, dis-solved (mg/L as Cl)	Fluo-ride, dis-solved (mg/L as F)	Bromide, dis-solved (mg/L as Br)
1	59	28	13	1.6	258	<0.5	14	2.0	0.70	0.020
2	90	30	8.7	2.8	250	--	78	20	.10	.089
3	110	41	7.0	1.2	348	.05	71	3.2	.30	.024
4	39	16	26	3.2	232	.03	5.6	.90	1.3	.024
5	46	13	230	3.2	257	<.5	73	270	1.2	.52
6	82	33	81	2.4	326	<.5	48	140	.70	.095
7	27	12	51	2.0	197	<.5	28	2.9	1.6	.018
8	52	18	95	2.1	277	<.5	35	93	.80	.064
9	37	21	31	1.7	239	<.5	10	1.1	1.3	.016

Well number	Silica, dis-solved (mg/L as SiO_2)	Solids, residue at 180 $^{\circ}\text{C}$, dis-solved (mg/L)	Nitro-gen, nitrite, dis-solved (mg/L as N)	Nitro-gen, NO_2+NO_3 , dis-solved (mg/L as N)	Nitro-gen, ammonia, dis-solved (mg/L as N)	Alum-inum, dis-solved ($\mu\text{g}/\text{L}$ as Al)	Arsenic, dis-solved ($\mu\text{g}/\text{L}$ as As)	Barium, dis-solved ($\mu\text{g}/\text{L}$ as Ba)	Boron, dis-solved ($\mu\text{g}/\text{L}$ as B)	Iron, dis-solved ($\mu\text{g}/\text{L}$ as Fe)
1	14	488	<0.010	<0.100	0.110	<10	23	--	80	780
2	9.8	398	--	--	--	<10	<1	62	30	11
3	18	477	--	--	--	<10	14	160	30	2,600
4	7.7	216	--	--	--	<10	7	140	380	1,100
5	7.6	781	--	<.100	.330	<10	<1	--	770	1,100
6	9.1	582	--	<.100	.240	<10	9	--	340	540
7	10	243	--	<.100	.150	<10	8	--	390	140
8	8.2	470	--	<.100	.170	<10	1	--	610	270
9	15	241	--	<.100	.240	<10	29	--	260	500

Table 25.--Physical and chemical characteristics for ground water in Lapeer County--Continued

Well number	Iron, ferrous, dis- solved ($\mu\text{g/L}$ as Fe)	Lithium, dis- solved ($\mu\text{g/L}$ as Li)	Manga- nese, dis- solved ($\mu\text{g/L}$ as Mn)	Stron- tium, dis- solved ($\mu\text{g/L}$ as Sr)	Zinc, dis- solved ($\mu\text{g/L}$ as Zn)	C-13/ C-12 stable- isotope ratio, (per mil)	H-2/ H-1 stable- isotope ratio, (per mil)	O-18/ O-16 stable- isotope ratio, (per mil)	Carbon, organic, dis- solved (mg/L as C)
1	--	14	31	510	15	--	-69.5	-10.20	0.6
2	<20	15	120	130	27	--	-65.5	-9.80	1.3
3	2,400	20	57	330	14	--	-65.5	-9.70	2.1
4	520	16	14	930	62	--	--	-9.60	--
5	--	30	20	2,100	3	-12.30	-90.5	-13.50	.5
6	--	27	14	2,900	14	--	-64.0	-9.80	.7
7	--	15	11	460	10	--	-64.5	-9.90	1.1
8	--	21	11	880	10	--	-64.5	-9.60	1.1
9	--	17	8	930	29	-10.90	-62.5	-9.70	1.0

Livingston County



EXPLANATION

●¹ SAMPLED WELL AND NUMBER

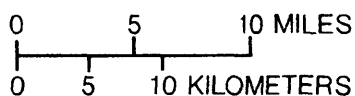


Table 26.--Physical and chemical characteristics for ground water in Livingston County

[Analyses by U.S. Geological Survey. Geologic unit: 112SAND, sand; 337BERE, Berea Sandstone; 337CLDR, Coldwater Shale; 337MRSL, Marshall Sandstone. Units of measure: $\mu\text{S}/\text{cm}$, microsiemens per centimeter at 25 degrees Celsius; $^{\circ}\text{C}$, degrees Celsius; mg/L , milligrams per liter; $\mu\text{g}/\text{L}$, micrograms per liter. --, no analysis made; <, less than. Alkalinity determined by use of the fixed-endpoint titration method on whole-water samples]

Well number	Latitude	Longitude	Date	Geo- logic unit	Depth of well, total (feet)	Spe- cific con- duct- ance ($\mu\text{S}/\text{cm}$)	pH (stand- ard units)	Temper- ature water ($^{\circ}\text{C}$)	Oxygen, dis- solved (mg/L)
1	42°27'21"N	84°01'50"W	6-21-88	337CLDR	219	425	7.53	13.0	0
2	42°29'32"N	83°53'50"W	8-20-87	337CLDR	253	526	7.43	10.0	.0

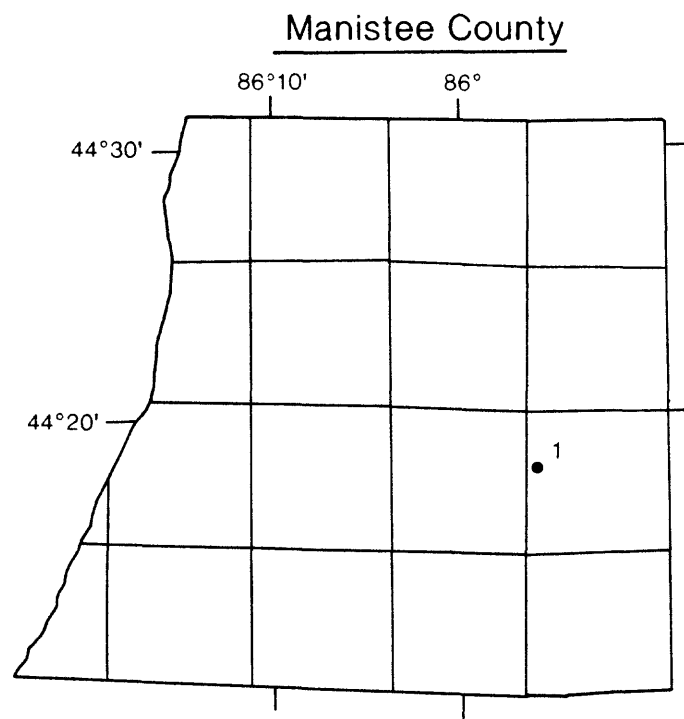
Table 26.--Physical and chemical characteristics for ground water in Livingston County--Continued

Well number	Latitude	Longitude	Date	Geo-logic unit	Depth of well, total (feet)	Specific conductance (μ S/cm)	pH (standard units)	Temperature water ($^{\circ}$ C)	Oxygen, dissolved (mg/L)
3	42°35'30"N	83°58'22"W	5-19-87	337BERE	450	858	7.43	11.5	0.2
4	42°36'28"N	83°55'15"W	5-19-87	112SAND	92	846	7.38	12.0	1.9
5	42°39'55"N	84°04'29"W	8-13-86	337MRS�	400	973	7.38	10.5	1.6

Well number	Calcium, dissolved (mg/L as Ca)	Magnesium, dissolved (mg/L as Mg)	Sodium, dissolved (mg/L as Na)	Potassium, dissolved (mg/L as K)	Alkalinity, field (mg/L as CaCO_3)	Sulfide, total (mg/L as S)	Sulfate, dissolved (mg/L as SO_4)	Chloride, dissolved (mg/L as Cl)	Fluoride, dissolved (mg/L as F)	Bromide, dissolved (mg/L as Br)
1	61	20	8.5	0.90	257	0.02	11	0.80	0.40	<0.010
2	78	23	12	2.0	287	.03	5.2	8.9	.30	.016
3	69	24	63	3.8	286	.01	19	74	.40	.17
4	68	23	61	4.0	284	--	17	71	.40	.16
5	76	24	89	4.9	327	<.5	25	140	.50	.40

Well number	Silica, dissolved (mg/L as SiO_2)	Solids, residue at 180 $^{\circ}$ C, dissolved (mg/L)	Nitrogen, NO_2+NO_3 , dissolved (mg/L as N)	Nitrogen, ammonia, dissolved (mg/L as N)	Aluminum, dissolved (μ g/L as Al)	Arsenic, dissolved (μ g/L as As)	Barium, dissolved (μ g/L as Ba)	Boron, dissolved (μ g/L as B)	Iron, dissolved (μ g/L as Fe)	Iron, ferrous, dissolved (μ g/L as Fe)
1	15	249	--	--	10	4	180	40	790	450
2	12	292	--	--	<10	2	230	100	880	780
3	9.0	454	--	--	10	<1	160	250	450	450
4	9.1	422	--	--	<10	<1	140	250	320	300
5	7.6	504	<0.100	0.300	<10	<1	--	450	450	--

Well number	Lithium, dissolved (μ g/L as Li)	Manganese, dissolved (μ g/L as Mn)	Strontium, dissolved (μ g/L as Sr)	Zinc, dissolved (μ g/L as Zn)	C-13/C-12 stable isotope ratio, (per mil)	H-2/H-1 stable isotope ratio, (per mil)	O-18/O-16 stable isotope ratio, (per mil)	Carbon, organic, dissolved (mg/L as C)
1	11	53	400	34	--	--	-9.75	1.8
2	4	32	580	18	-12.00	-62.0	-9.20	2.0
3	19	19	2,300	13	--	-62.0	-9.10	.8
4	20	30	2,400	7	--	-60.5	-9.00	1.2
5	24	16	4,700	8	--	-56.5	-8.60	1.4



EXPLANATION

●¹ SAMPLED WELL AND NUMBER

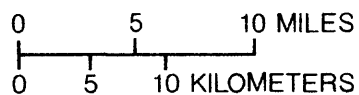


Table 27.--Physical and chemical characteristics for ground water in Manistee County

[Analyses by U.S. Geological Survey. Geologic unit: 112SAND, sand. Units of measure: $\mu\text{S}/\text{cm}$, microsiemens per centimeter at 25 degrees Celsius; $^{\circ}\text{C}$, degrees Celsius; mg/L , milligrams per liter; $\mu\text{g}/\text{L}$, micrograms per liter. --, no analysis made; <, less than. Alkalinity determined by use of the fixed-endpoint titration method on whole-water samples]

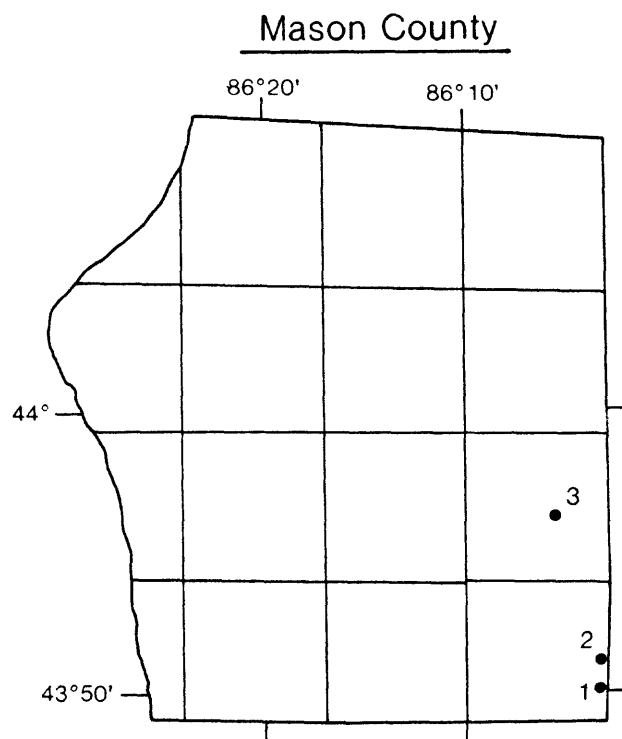
Well number	Latitude	Longitude	Date	Geologic unit	Depth of well, total (feet)	Specific conductance ($\mu\text{S}/\text{cm}$)	pH (standard units)	Temperature water ($^{\circ}\text{C}$)	Oxygen, dissolved (mg/L)
1	44°18'40"N	85°56'30"W	7-13-87	112SAND	168	438	7.62	11.5	8.3

Table 27.--Physical and chemical characteristics for ground water in Manistee County--Continued

Well number	Calcium, dissolved (mg/L as Ca)	Magnesium, dissolved (mg/L as Mg)	Sodium, dissolved (mg/L as Na)	Potassium, dissolved (mg/L as K)	Alkalinity, field (mg/L as CaCO ₃)	Sulfate, dissolved (mg/L as SO ₄)	Chloride, dissolved (mg/L as Cl)	Fluoride, dissolved (mg/L as F)	Bromide, dissolved (mg/L as Br)	Silica, dissolved (mg/L as SiO ₂)
1	58	25	1.9	0.70	264	26	6.3	<0.10	0.021	10

Well number	Solids, residue at 180 °C, dissolved (mg/L)	Aluminum, dissolved (μg/L as Al)	Arsenic, dissolved (μg/L as As)	Barium, dissolved (μg/L as Ba)	Boron, dissolved (μg/L as B)	Iron, dissolved (μg/L as Fe)	Lithium, dissolved (μg/L as Li)	Manganese, dissolved (μg/L as Mn)	Strontium, dissolved (μg/L as Sr)	Zinc, dissolved (μg/L as Zn)
1	269	<10	1	<100	10	6	<10	<1	46	300

Well number	H-2/ H-1 stable- isotope ratio, (per mil)	O-18/ O-16 stable- isotope ratio, (per mil)	Carbon, organic, dissolved (mg/L as C)
1	-81.5	-12.20	1.1



EXPLANATION

●¹ SAMPLED WELL AND NUMBER

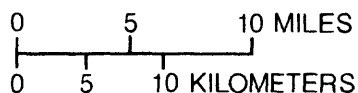


Table 28.--Physical and chemical characteristics for ground water in Mason County

[Analyses by U.S. Geological Survey. Geologic unit: 112SAND, sand; 112SDGV, sand and gravel. Units of measure: $\mu\text{S}/\text{cm}$, microsiemens per centimeter at 25 degrees Celsius; $^{\circ}\text{C}$, degrees Celsius; mg/L , milligrams per liter; $\mu\text{g}/\text{L}$, micrograms per liter. --, no analysis made; <, less than. Alkalinity determined by use of the fixed-endpoint titration method on whole-water samples]

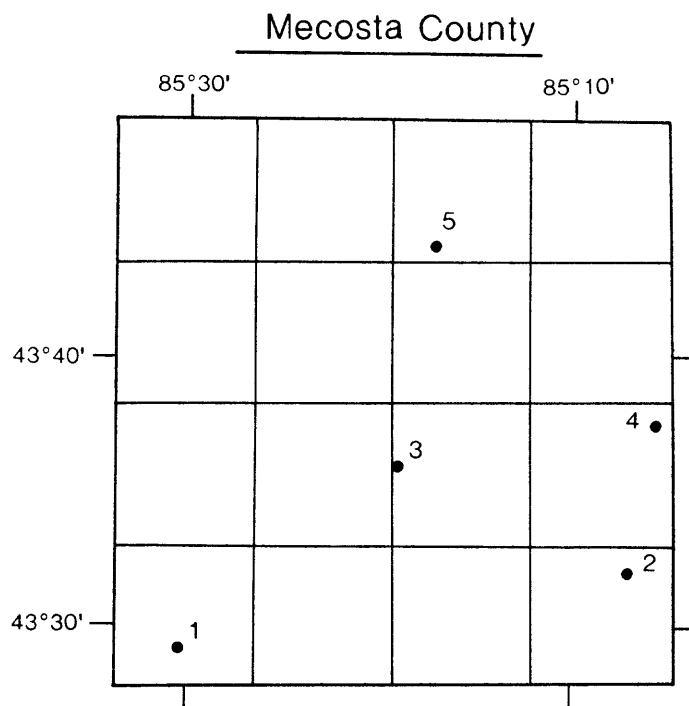
Well number	Latitude	Longitude	Date	Geologic unit	Depth of well, total (feet)	Specific conductance ($\mu\text{S}/\text{cm}$)	pH (standard units)	Temperature water ($^{\circ}\text{C}$)	Oxygen, dissolved (mg/L)
1	43°50'46"N	86°02'56"W	7-08-87	112SAND	90	485	7.56	12.0	0.1
2	43°51'44"N	86°02'20"W	7-08-87	112SDGV	300	265	7.90	12.0	.6
3	43°56'54"N	86°05'30"W	8-20-86	112SDGV	118	1430	8.03	11.0	1.3

Table 28.--Physical and chemical characteristics for ground water in Mason County--Continued

Well number	Calcium, dissolved (mg/L as Ca)	Magnesium, dissolved (mg/L as Mg)	Sodium, dissolved (mg/L as Na)	Potassium, dissolved (mg/L as K)	Alkalinity, field (mg/L as CaCO ₃)	Sulfate, dissolved (mg/L as SO ₄)	Chloride, dissolved (mg/L as Cl)	Fluoride, dissolved (mg/L as F)	Bromide, dissolved (mg/L as Br)	Silica, dissolved (mg/L as SiO ₂)
1	71	25	3.2	0.90	313	6.6	1.3	0.10	0.030	15
2	40	11	3.6	.70	151	.60	.50	.20	<.010	15
3	64	25	200	3.2	277	18	320	.40	3.1	15

Well number	Solids, residue at 180 °C, dissolved (mg/L)	Nitrogen, NO ₂ +NO ₃ , dissolved (mg/L as N)	Nitrogen, ammonia, dissolved (mg/L as N)	Aluminum, dissolved (μg/L as Al)	Arsenic, dissolved (μg/L as As)	Barium, dissolved (μg/L as Ba)	Boron, dissolved (μg/L as B)	Iron, dissolved (μg/L as Fe)	Iron, ferrous, dissolved (μg/L as Fe)	Lithium, dissolved (μg/L as Li)
1	285	--	--	<10	<1	52	<10	<3	--	<4
2	158	--	--	<10	4	32	<10	170	150	<4
3	810	<0.100	1.70	20	<1	--	330	110	--	17

Well number	Manganese, dissolved (μg/L as Mn)	Strontium, dissolved (μg/L as Sr)	Zinc, dissolved (μg/L as Zn)	C-13/C-12, stable-isotope ratio, (per mil)	H-2/H-1, stable-isotope ratio, (per mil)	O-18/O-16, stable-isotope ratio, (per mil)	Carbon, organic, dissolved (mg/L as C)
1	78	130	59	-12.10	-73.0	-10.90	2.7
2	11	230	10	-7.90	-61.5	-8.30	1.5
3	16	4,500	27	-19.00	-64.0	-9.40	3.0



EXPLANATION

●¹ SAMPLED WELL AND NUMBER

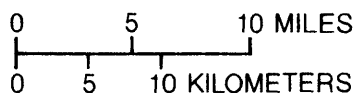


Table 29.--Physical and chemical characteristics for ground water in Mecosta County

[Analyses by U.S. Geological Survey. Geologic unit: 112GRVL, gravel; 112SAND, sand; 112SDGV, sand and gravel. Units of measure: $\mu\text{S}/\text{cm}$, microsiemens per centimeter at 25 degrees Celsius; $^{\circ}\text{C}$, degrees Celsius; mg/L , milligrams per liter; $\mu\text{g}/\text{L}$, micrograms per liter. --, no analysis made; <, less than. Alkalinity determined by use of the fixed-endpoint titration method on whole-water samples]

Well number	Latitude	Longitude	Date	Geologic unit	Depth of well, total (feet)	Specific conductance ($\mu\text{S}/\text{cm}$)	pH (standard units)	Temperature water ($^{\circ}\text{C}$)	Oxygen, dissolved (mg/L)
1	43°29'56"N	85°30'50"W	6-18-87	112SAND	120	383	8.06	17.0	1.6
2	43°32'44"N	85°07'47"W	6-23-87	112GRVL	110	500	7.50	11.0	0
3	43°36'32"N	85°19'40"W	6-23-87	112GRVL	162	331	7.89	12.0	8.5

Table 29.--Physical and chemical characteristics for ground water in Mecosta County--Continued

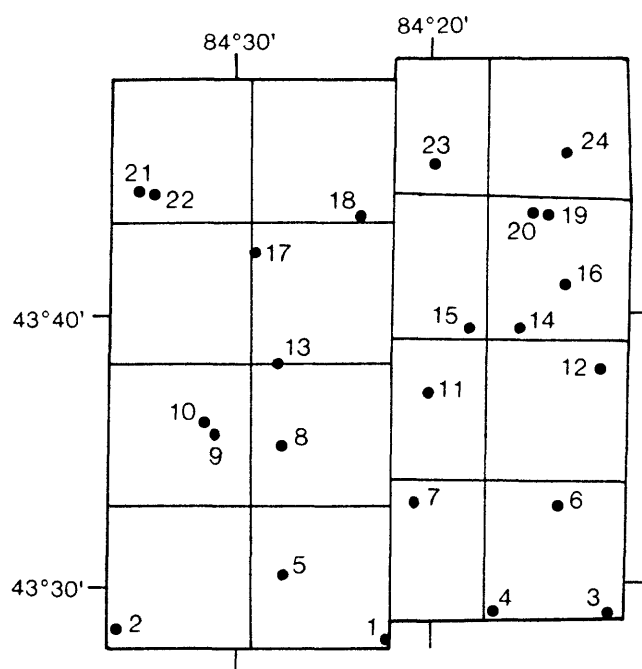
Well number	Latitude	Longitude	Date	Geo-logic unit	Depth of well, total (feet)	Specific conductance ($\mu\text{S}/\text{cm}$)	pH (standard units)	Temperature water ($^{\circ}\text{C}$)	Oxygen, dissolved (mg/L)
4	43°38'03"N	85°06'23"W	8-19-86	112SDGV	210	449	7.30	11.5	2.1
5	43°44'41"N	85°17'41"W	7-09-87	112SAND	140	347	7.70	12.5	4.0

Well number	Calcium, dissolved (mg/L as Ca)	Magnesium, dissolved (mg/L as Mg)	Sodium, dissolved (mg/L as Na)	Potassium, dissolved (mg/L as K)	Alkalinity, field (mg/L as CaCO_3)	Sulfide, total (mg/L as S)	Sulfate, dissolved (mg/L as SO_4)	Chloride, dissolved (mg/L as Cl)	Fluoride, dissolved (mg/L as F)	Bromide, dissolved (mg/L as Br)
1	45	9.4	21	1.7	220	0.32	13	63	<0.10	0.47
2	76	26	6.4	.80	272	.08	20	4.2	.20	.019
3	52	16	1.8	.40	176	--	16	3.5	<.10	.011
4	68	22	2.5	.80	232	<.5	36	2.5	.10	.020
5	49	18	4.4	.60	287	--	10	3.3	.20	<.010

Well number	Silica, dissolved (mg/L as SiO_2)	Solids, residue at 180 $^{\circ}\text{C}$, dissolved (mg/L)	Nitrogen, NO_2+NO_3 , dissolved (mg/L as N)	Nitrogen, ammonia, dissolved (mg/L as N)	Aluminum, dissolved ($\mu\text{g}/\text{L}$ as Al)	Arsenic, dissolved ($\mu\text{g}/\text{L}$ as As)	Barium, dissolved ($\mu\text{g}/\text{L}$ as Ba)	Boron, dissolved ($\mu\text{g}/\text{L}$ as B)	Iron, dissolved ($\mu\text{g}/\text{L}$ as Fe)	Iron, ferrous, dissolved ($\mu\text{g}/\text{L}$ as Fe)
1	8.4	224	--	--	20	<1	14	40	19	<20
2	18	309	--	--	<10	4	43	10	790	750
3	9.7	201	--	--	<10	<1	16	<10	6	<20
4	8.2	259	<0.100	0.030	<10	<1	--	<10	1,300	--
5	13	201	--	--	<10	<1	25	10	1,100	--

Well number	Lithium, dissolved ($\mu\text{g}/\text{L}$ as Li)	Manganese, dissolved ($\mu\text{g}/\text{L}$ as Mn)	Strontium, dissolved ($\mu\text{g}/\text{L}$ as Sr)	Zinc, dissolved ($\mu\text{g}/\text{L}$ as Zn)	H-2/H-1 stable isotope ratio, (per mil)	O-18/O-16 stable isotope ratio, (per mil)	Carbon, organic, dissolved (mg/L as C)
1	4	1	690	68	-61.5	-9.00	3.3
2	10	16	140	110	-67.0	-10.10	4.6
3	8	<1	40	360	-71.0	-10.60	3.8
4	7	54	59	45	-69.0	-10.60	1.1
5	<4	37	110	400	-69.5	-10.00	1.9

Midland County



EXPLANATION

●¹ SAMPLED WELL AND NUMBER

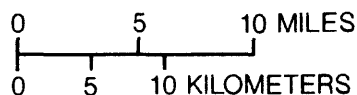


Table 30.--Physical and chemical characteristics for ground water in Midland County

[Analyses by U.S. Geological Survey. Geologic unit: 112SAND, sand; 112SDGV, sand and gravel; 324SGNW, Saginaw Formation; 337MRSL, Marshall Sandstone. Units of measure: $\mu\text{S}/\text{cm}$, microsiemens per centimeter at 25 degrees Celsius; $^{\circ}\text{C}$, degrees Celsius; mg/L , milligrams per liter; $\mu\text{g}/\text{L}$, micrograms per liter; pCi/L , picocuries per liter. --, no analysis made; <, less than. Alkalinity determined by use of the fixed-endpoint titration method on whole-water samples]

Well number	Latitude	Longitude	Date	Geo-logic unit	Depth of well, total (feet)	Specific conductance ($\mu\text{S}/\text{cm}$)	pH (stand-ard units)	Temperature water ($^{\circ}\text{C}$)	Oxygen, dis-solved (mg/L)
1	43°27'58"N	84°22'34"W	7-21-86	324SGNW	290	493	7.45	10.5	1.5
2	43°29'06"N	84°36'26"W	8-27-86	112SAND	124	884	7.40	10.5	4.3

Table 30.--Physical and chemical characteristics for ground water in Midland County--Continued

Well number	Latitude	Longitude	Date	Geo-logic unit	Depth of well, total (feet)	Specific conductance ($\mu\text{S}/\text{cm}$)	pH (stand-ard units)	Temperature water ($^{\circ}\text{C}$)	Oxygen, dis-solved (mg/L)
3	43°29'08"N	84°11'27"W	6-02-88	324SGNW	432	3,770	8.12	12.0	0
4	43°29'11"N	84°17'29"W	8-27-86	112SAND	51	440	7.52	11.0	.5
5	43°31'06"N	84°27'59"W	8-27-86	112SAND	80	415	7.97	12.0	6.0
6	43°33'40"N	84°14'07"W	9-03-86	112SDGV	82	281	7.68	9.5	.9
7	43°33'43"N	84°21'23"W	11-16-87	324SGNW	350	1,200	--	14.0	--
8	43°35'50"N	84°28'06"W	7-31-86	112SAND	25	884	6.90	13.5	1.2
9	43°36'41"N	84°31'42"W	5-25-88	324SGNW	470	4,250	--	12.0	--
"	"	"	7-21-86	"	"	3,470	7.23	11.5	3.8
10	43°36'46"N	84°31'58"W	6-03-87	324SGNW	528	8,480	6.83	13.5	8.2
11	43°37'49"N	84°20'35"W	9-21-86	112SAND	165	325	7.65	11.5	.9
12	43°38'43"N	84°11'48"W	9-03-86	324SGNW	435	4,660	7.67	11.5	1
13	43°38'50"N	84°28'08"W	9-04-86	324SGNW	400	4,360	7.27	11.5	1
14	43°40'12"N	84°11'55"W	9-24-87	337MRS L	1,296	201,000	5.26	17.0	0
15	43°40'12"N	84°18'33"W	8-04-86	112SAND	70	4,790	7.73	11.0	1.5
16	43°41'52"N	84°13'37"W	9-16-86	324SGNW	408	745	8.50	11.0	1.6
17	43°42'58"N	84°29'28"W	7-31-86	324SGNW	241	1,130	7.58	11.0	0
18	43°44'04"N	84°24'09"W	9-16-86	324SGNW	335	3,000	7.50	10.5	1.1
19	43°44'31"N	84°14'46"W	6-29-88	324SGNW	480	5,530	7.63	12.0	.3
20	43°44'31"N	84°15'19"W	7-28-86	112SAND	140	1,310	7.67	13.5	.2
21	43°45'18"N	84°35'25"W	7-31-86	324SGNW	555	450	7.48	12.0	1.1
22	43°45'22"N	84°34'30"W	7-31-86	112SDGV	97	505	7.43	10.5	.7
23	43°46'19"N	84°20'20"W	9-04-86	112SDGV	120	2,700	7.54	11.5	1.8
"	"	"	9-16-86	"	"	2,150	7.60	12.0	.3
24	43°46'40"N	84°13'35"W	7-28-86	324SGNW	335	1,340	7.59	12.0	1.5

Well number	Calcium, dis-solved (mg/L as Ca)	Magne-sium, dis-solved (mg/L as Mg)	Sodium, dis-solved (mg/L as Na)	Potas-sium, dis-solved (mg/L as K)	Alka-linity, field (mg/L as CaCO_3)	Sulfide, total (mg/L as S)	Sulfate, dis-solved (mg/L as SO_4)	Chlo-ride, dis-solved (mg/L as Cl)	Fluo-ride, dis-solved (mg/L as F)	Bromide, dis-solved (mg/L as Br)
1	59	22	22	1.5	298	<.5	8.6	1.4	.50	<0.010
2	110	32	43	2.0	262	<.5	190	37	.50	.14
3	76	13	760	7.2	247	.12	290	990	.40	1.5
4	58	21	17	1.7	271	<.5	14	2.8	.50	.016
5	31	14	48	.70	152	<.5	98	3.9	.60	.040

Table 30.--Physical and chemical characteristics for ground water in Midland County--Continued

Well number	Calcium, dissolved (mg/L as Ca)	Magnesium, dissolved (mg/L as Mg)	Sodium, dissolved (mg/L as Na)	Potassium, dissolved (mg/L as K)	Alkalinity, field (mg/L as CaCO ₃)	Sulfide, total (mg/L as S)	Sulfate, dissolved (mg/L as SO ₄)	Chloride, dissolved (mg/L as Cl)	Fluoride, dissolved (mg/L as F)	Bromide, dissolved (mg/L as Br)
6	42	9.7	2.0	0.70	141	<0.5	21	4.5	0.20	<0.010
7	--	--	--	--	--	--	--	--	--	--
8	150	19	19	7.7	365	<.5	100	58	.20	.32
9	--	--	--	--	--	.03	--	--	--	--
"	170	36	500	5.7	160	<.5	370	880	.30	2.1
10	190	46	110	4.4	180	--	610	120	.10	.50
11	51	19	39	1.7	218	<.5	68	6.3	.90	.018
12	5.0	4.0	1,600	8.8	314	<.5	250	2,100	.40	.019
13	240	60	880	8.2	142	.5	750	1,500	.30	.012
14	31,000	7,300	78,000	750	12	.5	200	190,000	<.10	1,200
15	4.0	4.0	1,500	6.3	213	<.5	290	2,100	.50	3.6
16	19	6.8	150	2.7	179	<.5	210	26	1.0	.11
17	92	18	190	4.1	221	<.5	270	200	.30	.44
18	180	30	800	14	181	<0.5	280	1,400	0.40	2.6
19	170	49	930	10	127	<.02	400	1,400	.40	3.9
20	130	39	110	2.8	194	<.5	610	12	1.0	.17
21	72	21	5.4	1.0	292	<.5	3.7	1.4	.20	<.010
22	80	22	13	.90	220	<.5	32	46	.10	.18
23	400	120	200	4.5	152	<.5	1,900	58	.90	.23
"	430	130	200	4.6	64	<.5	1,800	47	.80	.18
24	110	32	180	6.8	205	<.5	540	70	.40	.17

Well number	Silica, dissolved (mg/L as SiO ₂)	Solids, residue at 180 °C, dissolved (mg/L)	Nitrogen, nitrite, dissolved (mg/L as N)	Nitrogen, NO ₂ +NO ₃ , dissolved (mg/L as N)	Nitrogen, ammonia, dissolved (mg/L as N)	Aluminum, dissolved (μg/L as Al)	Arsenic, dissolved (μg/L as As)	Barium, dissolved (μg/L as Ba)	Boron, dissolved (μg/L as B)	Iron, dissolved (μg/L as Fe)
1	16	286	--	<.100	.360	<10	1	--	80	1,000
2	17	572	<.010	.400	.390	<10	<1	--	100	290
3	8.3	2,260	--	--	--	<10	<1	<100	700	1,800
4	16	227	<.010	<.100	.260	<10	4	--	70	890
5	12	286	<.010	<.100	.530	<10	<1	--	140	84
6	19	184	<.010	<.100	.230	<10	<1	--	<10	840
7	--	--	--	--	--	--	--	--	--	--
8	9.2	533	--	.630	.090	20	<1	--	70	11

Table 30.--Physical and chemical characteristics for ground water in Midland County--Continued

Well number	Silica, dis-solved (mg/L as SiO ₂)	Solids, residue at 180 °C, dis-solved (mg/L)	Nitro-gen, nitrite, dis-solved (mg/L as N)	Nitro-gen, NO ₂ +NO ₃ , dis-solved (mg/L as N)	Nitro-gen, ammonia, dis-solved (mg/L as N)	Alum-inum, dis-solved (µg/L as Al)	Arsenic, dis-solved (µg/L as As)	Barium, dis-solved (µg/L as Ba)	Boron, dis-solved (µg/L as B)	Iron, dis-solved (µg/L as Fe)
9	--	--	--	--	--	--	--	--	--	1,000
"	7.3	2,140	--	0.580	0.500	<10	<1	--	400	620
10	9.6	1,250	--	--	--	10	<1	8	430	720
11	14	395	<0.010	<.100	.520	<10	1	--	180	760
12	7.6	--	<.010	<.100	1.20	<10	<1	--	1,200	30
13	8.4	3,250	<.010	<.100	1.30	10	<1	--	530	1,200
14	--	297,000	--	--	--	770	<1	2,300	2,300	100,000
15	11	3,890	--	<.100	1.50	<10	<1	--	930	70
16	8.8	640	<.010	<.100	.460	<10	<1	--	490	840
17	11	894	--	<.100	.600	<10	<1	--	550	1,600
18	6.2	3,450	<0.010	<0.100	1.50	<10	<1	--	1,800	2,300
19	7.4	3,290	--	--	--	<10	<1	<100	820	960
20	13	1,030	--	<.100	1.20	<10	7	--	290	960
21	17	282	--	<.100	.120	<10	2	--	20	1,200
22	14	348	--	.800	.060	<10	3	--	20	25
23	11	2,600	<.010	<.100	.990	10	5	--	350	1,600
"	11	2,800	<.010	<.100	--	<10	7	--	330	1,500
24	7.1	1,060	--	<.100	.810	<10	<1	--	860	790
Well number	Iron, ferrous, dis-solved (µg/L as Fe)	Lithium, dis-solved (µg/L as Li)	Manga-nese, dis-solved (µg/L as Mn)	Stron-tium, dis-solved (µg/L as Sr)	Zinc, dis-solved (µg/L as Zn)	Tritium, total (pCi/L)	C-13/C-12 stable-isotope ratio, (per mil)	Carbon-14 (percent modern)	H-2/H-1 stable-isotope ratio, (per mil)	O-18/O-16 stable-isotope ratio, (per mil)
1	--	12	14	740	90	--	--	--	-59.5	-8.90
2	--	16	380	1,400	68	--	--	--	-65.0	-9.60
3	--	80	46	1,200	<10	<2.5	-10.50	<1.1	-99.5	-14.25
4	--	8	19	720	13	--	-14.20	--	-60.5	-9.00
5	--	7	6	890	64	--	--	--	-76.5	-11.30
6	--	10	29	81	33	--	--	--	-66.5	-10.00
7	--	--	--	--	--	--	--	--	-93.5	-13.30
8	--	9	93	710	22	--	-16.10	--	-56.5	-8.70
9	850	--	--	--	--	<2.5	-10.70	6.2	--	--
"	--	80	40	3,700	170	--	-11.50	--	-71.5	-10.50

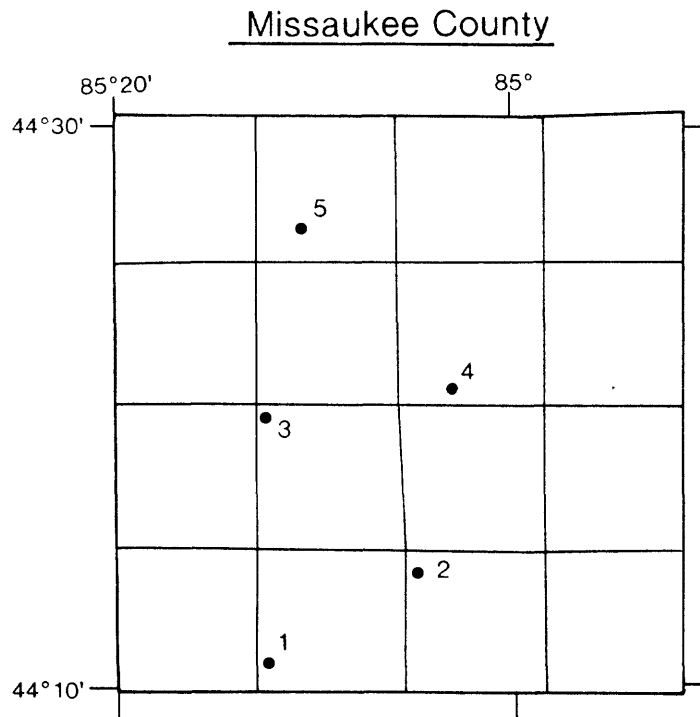
Table 30.--Physical and chemical characteristics for ground water in Midland County--Continued

Well number	Iron, ferrous, dissolved ($\mu\text{g/L}$ as Fe)	Lithium, dissolved ($\mu\text{g/L}$ as Li)	Manganese, dissolved ($\mu\text{g/L}$ as Mn)	Strontium, dissolved ($\mu\text{g/L}$ as Sr)	Zinc, dissolved ($\mu\text{g/L}$ as Zn)	Tritium, total (pCi/L)	C-13/C-12 stable-isotope ratio, (per mil)	Carbon-14 (percent modern)	H-2/H-1 stable-isotope ratio, (per mil)	O-18/O-16 stable-isotope ratio, (per mil)
10	--	59	55	3,400	16	--	-10.80	--	-72.5	-10.60
11	--	14	11	1,200	88	--	--	--	-98.0	-14.00
12	--	110	<10	60	90	--	--	--	-99.5	-14.20
13	--	110	50	3,900	90	--	--	--	-85.0	-12.20
14	95,000	2,600	15,000	350,000	930	--	-18.80	--	-29.5	-1.85
15	--	70	<10	70	20	--	--	--	-72.0	-10.60
16	--	27	10	360	10	--	--	--	-87.0	-12.50
17	--	56	29	950	11	--	--	--	-77.0	-11.20
18	--	160	50	4,600	210	--	--	--	-67.5	-10.00
19	900	100	17	3,000	20	--	--	--	-84.0	-12.05
20	--	5	34	3,000	370	--	--	--	-82.5	-11.90
21	--	10	50	150	31	--	-13.60	--	-66.0	-9.80
22	--	9	66	110	9	--	--	--	-67.5	-9.90
23	--	20	130	8,900	80	--	--	--	-97.0	-13.90
"	--	20	150	8,800	70	--	--	--	-63.0	-9.35
24	--	37	44	2,000	270	--	--	--	-89.0	-12.70

Well number	S-34/S-32 stable-isotope ratio, (per mil)	Carbon, organic, dissolved (mg/L as C)
1	--	3.3
2	--	1.1
3	15.40	.8
4	--	2.7
5	--	1.4
6	--	6.0
7	--	--
8	--	10
9	15.10	--
"	--	.7
10	--	1.0
11	--	--
12	--	.3

Table 30.--Physical and chemical characteristics for ground water in Midland County--Continued

Well number	S-34/ S-32 stable- isotope ratio, (per mil)	Carbon, organic, dis- solved (mg/L as C)
13	--	.5
14	--	0.6
15	--	.6
16	--	1.5
17	--	1.2
18	--	0.2
19	--	2.9
20	--	3.0
21	--	2.3
22	--	1.7
23	--	2.0
"	--	1.4
24	--	1.3



EXPLANATION

●¹ SAMPLED WELL AND NUMBER

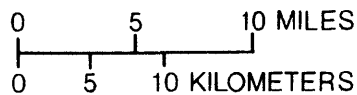


Table 31.--Physical and chemical characteristics for ground water in Missaukee County

[Analyses by U.S. Geological Survey. Geologic unit: 112SAND, sand; 112SDGV, sand and gravel. Units of measure: $\mu\text{S}/\text{cm}$, microsiemens per centimeter at 25 degrees Celsius; $^{\circ}\text{C}$, degrees Celsius; mg/L , milligrams per liter; $\mu\text{g}/\text{L}$, micrograms per liter. --, no analysis made; <, less than. Alkalinity determined by use of the fixed-endpoint titration method on whole-water samples]

Well number	Latitude	Longitude	Date	Geologic unit	Depth of well, total (feet)	Specific conductance ($\mu\text{S}/\text{cm}$)	pH (standard units)	Temperature water ($^{\circ}\text{C}$)	Oxygen, dissolved (mg/L)
1	44°11'27"N	85°12'45"W	7-13-87	112SDGV	90	427	7.53	11.0	6.2
2	44°14'38"N	85°05'16"W	7-14-87	112SAND	180	274	7.87	12.0	2.6
3	44°20'20"N	85°12'58"W	7-13-87	112SAND	93	379	7.49	11.5	1.0

Table 31.--Physical and chemical characteristics for ground water in Missaukee County--Continued

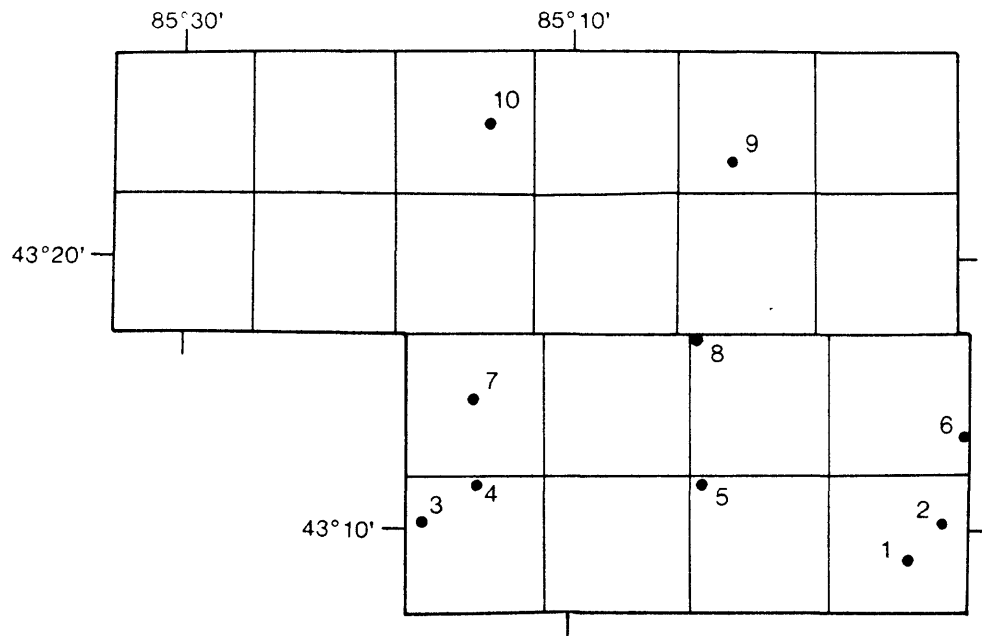
Well number	Latitude	Longitude	Date	Geologic unit	Depth of well, total (feet)	Specific conductance ($\mu\text{S}/\text{cm}$)	pH (standard units)	Temperature water ($^{\circ}\text{C}$)	Oxygen, dissolved (mg/L)
4	44°21'19"N	85°03'23"W	8-26-86	112SAND	309	254	7.69	9.0	--
5	44°27'13"N	85°10'58"W	7-14-87	112SAND	253	290	7.92	9.5	8.0

Well number	Calcium, dissolved (mg/L as Ca)	Magnesium, dissolved (mg/L as Mg)	Sodium, dissolved (mg/L as Na)	Potassium, dissolved (mg/L as K)	Alkalinity, field (mg/L as CaCO_3)	Sulfide, total (mg/L as S)	Sulfate, dissolved (mg/L as SO_4)	Chloride, dissolved (mg/L as Cl)	Fluoride, dissolved (mg/L as F)	Bromide, dissolved (mg/L as Br)
1	71	19	3.6	1.1	211	--	16	8.9	<0.10	0.026
2	42	12	3.2	.60	179	--	3.9	1.0	<.10	.012
3	54	10	13	2.9	250	--	7.8	21	<.10	.013
4	38	9.0	1.0	.40	125	<0.5	8.0	.50	<.10	.010
5	48	13	1.8	.50	168	--	9.8	.70	<.10	.012

Well number	Silica, dissolved (mg/L as SiO_2)	Solids, residue at 180 $^{\circ}\text{C}$, dissolved (mg/L)	Nitrogen, nitrite, dissolved (mg/L as N)	Nitrogen, NO_2+NO_3 , dissolved (mg/L as N)	Nitrogen, ammonia, dissolved (mg/L as N)	Aluminum, dissolved ($\mu\text{g}/\text{L}$ as Al)	Arsenic, dissolved ($\mu\text{g}/\text{L}$ as As)	Barium, dissolved ($\mu\text{g}/\text{L}$ as Ba)	Boron, dissolved ($\mu\text{g}/\text{L}$ as B)	Iron, dissolved ($\mu\text{g}/\text{L}$ as Fe)
1	11	254	--	--	--	<10	<1	<100	10	8
2	11	162	--	--	--	<10	6	12	<10	10
3	6.2	239	--	--	--	<10	<1	<100	20	240
4	7.7	140	<0.010	0.950	<0.010	<10	<1	--	<10	<3
5	10	173	--	--	--	<10	13	9	<10	7

Well number	Iron, ferrous, dissolved ($\mu\text{g}/\text{L}$ as Fe)	Lithium, dissolved ($\mu\text{g}/\text{L}$ as Li)	Manganese, dissolved ($\mu\text{g}/\text{L}$ as Mn)	Strontium, dissolved ($\mu\text{g}/\text{L}$ as Sr)	Zinc, dissolved ($\mu\text{g}/\text{L}$ as Zn)	H-2/H-1 stable-isotope ratio, (per mil)	O-18/O-16 stable-isotope ratio, (per mil)	Carbon, organic, dissolved (mg/L as C)
1	--	<10	<1	52	20	-77.0	-11.40	1.2
2	<20	4	6	50	130	-74.5	-11.10	1.0
3	240	<10	78	59	10	-47.5	-6.00	2.5
4	--	<4	<1	25	330	--	--	.7
5	<20	7	5	44	270	-82.5	-12.00	1.2

Montcalm County



EXPLANATION

●¹ SAMPLED WELL AND NUMBER

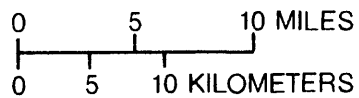


Table 32.--Physical and chemical characteristics for ground water in Montcalm County

[Analyses by U.S. Geological Survey. Geologic unit: 112SAND, sand; 112SDGV, sand and gravel; 324SGNW, Saginaw Formation. Units of measure: $\mu\text{S}/\text{cm}$, microsiemens per centimeter at 25 degrees Celsius; $^{\circ}\text{C}$, degrees Celsius; mg/L , milligrams per liter; $\mu\text{g}/\text{L}$, micrograms per liter. --, no analysis made; <, less than. Alkalinity determined by use of the fixed-endpoint titration method on whole-water samples]

Well number	Latitude	Longitude	Date	Geo-logic unit	Depth of well, total (feet)	Spe-cific con-duct-ance ($\mu\text{S}/\text{cm}$)	pH (stand-ard units)	Temper-ature water ($^{\circ}\text{C}$)	Oxygen, dis-solved (mg/L)
1	43°09'37"N	84°53'42"W	7-24-86	324SGNW	360	765	7.44	12.0	1.8
2	43°11'04"N	84°51'53"W	12-08-87	324SGNW	361	3,220	7.38	10.0	0
3	43°11'05"N	85°18'30"W	6-17-87	112SAND	200	612	7.50	13.0	6.3

Table 32.--Physical and chemical characteristics for ground water in Montcalm County--Continued

Well number	Latitude	Longitude	Date	Geo-logic unit	Depth of well, total (feet)	Specific conductance ($\mu\text{S}/\text{cm}$)	pH (standard units)	Temperature water ($^{\circ}\text{C}$)	Oxygen, dissolved (mg/L)
4	43°12'24"N	85°15'50"W	7-24-86	324SGNW	500	4,050	7.25	12.0	0.5
5	43°12'28"N	85°04'15"W	8-19-86	112SDGV	150	719	7.20	10.0	.5
6	43°14'16"N	84°50'11"W	6-29-88	324SGNW	417	1,920	7.43	12.0	.2
7	43°15'38"N	85°15'54"W	6-17-87	112SAND	233	632	7.71	12.0	.3
8	43°17'47"N	85°04'30"W	6-17-87	112SAND	167	491	7.66	11.5	.5
9	43°24'22"N	85°02'43"W	8-19-86	112SDGV	97	527	7.20	11.5	6.7
10	43°25'56"N	85°15'06"W	6-18-87	112SDGV	122	456	7.43	11.0	.9

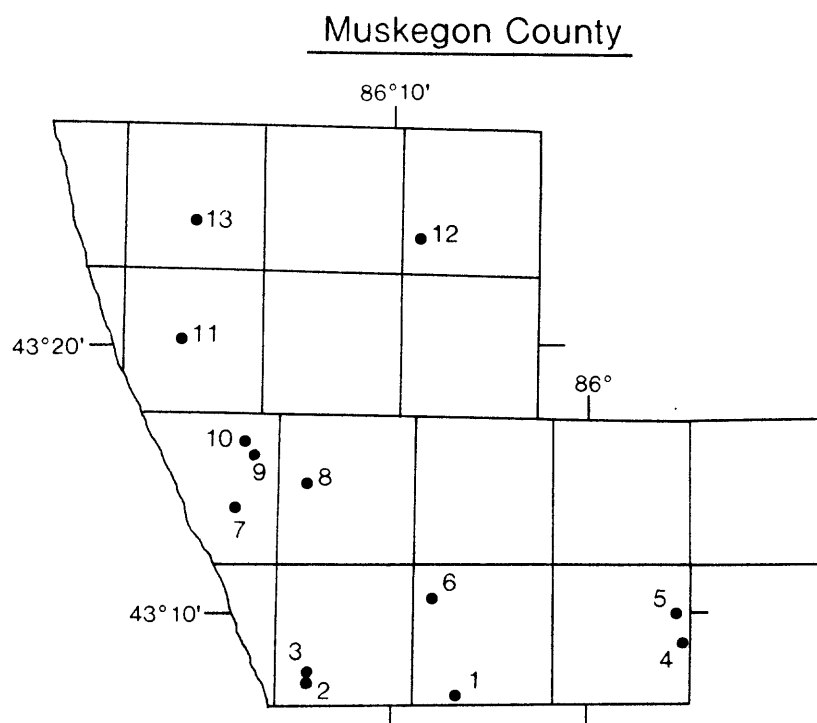
Well number	Calcium, dissolved (mg/L as Ca)	Magnesium, dissolved (mg/L as Mg)	Sodium, dissolved (mg/L as Na)	Potassium, dissolved (mg/L as K)	Alkalinity, field (mg/L as CaCO_3)	Sulfide, total (mg/L as S)	Sulfate, dissolved (mg/L as SO_4)	Chloride, dissolved (mg/L as Cl)	Fluoride, dissolved (mg/L as F)	Bromide, dissolved (mg/L as Br)
1	99	28	29	2.1	278	<0.5	150	14	0.60	0.038
2	500	62	240	5.7	123	.07	1,400	320	.50	--
3	87	31	4.7	.80	232	--	57	25	.10	.053
4	550	90	280	12	111	<.5	1,800	190	.80	1.3
5	92	27	24	1.4	288	<.5	30	65	.20	.041
6	2.5	.5	460	1.2	203	--	730	90	.60	.33
7	81	22	34	1.3	386	--	110	13	.30	.024
8	71	23	4.1	.70	408	--	26	17	.10	.065
9	73	24	9.5	1.4	241	<.5	25	17	.10	.027
10	68	21	4.0	.60	225	--	24	9.3	.10	.042

Well number	Silica, dissolved (mg/L as SiO_2)	Solids, residue at 180 $^{\circ}\text{C}$, dissolved (mg/L)	Nitrogen, NO_2+NO_3 , dissolved (mg/L as N)	Nitrogen, ammonia, dissolved (mg/L as N)	Aluminum, dissolved ($\mu\text{g}/\text{L}$ as Al)	Arsenic, dissolved ($\mu\text{g}/\text{L}$ as As)	Barium, dissolved ($\mu\text{g}/\text{L}$ as Ba)	Boron, dissolved ($\mu\text{g}/\text{L}$ as B)	Iron, dissolved ($\mu\text{g}/\text{L}$ as Fe)	Iron, ferrous, dissolved ($\mu\text{g}/\text{L}$ as Fe)
1	16	493	<0.100	0.610	<10	<1	--	100	2,200	--
2	13	2,780	--	--	10	<1	<100	450	6,500	6,500
3	11	415	--	--	<10	<1	26	<10	13	<20
4	15	3,440	<.100	2.20	10	2	--	680	2,500	--
5	17	436	<.100	.400	<10	<1	--	20	1,900	--
6	7.8	1,360	--	--	<10	<1	<100	440	12	--
7	17	431	--	--	<10	<1	27	60	1,100	1,100

Table 32.--Physical and chemical characteristics for ground water in Montcalm County--Continued

Well number	Silica, dis-solved (mg/L as SiO ₂)	Solids, residue at 180 °C, dis-solved (mg/L)	Nitro-gen, NO ₂ +NO ₃ , dis-solved (mg/L as N)	Nitro-gen, ammonia, dis-solved (mg/L as N)	Alum-inum, dis-solved (µg/L as Al)	Arsenic, dis-solved (µg/L as As)	Barium, dis-solved (µg/L as Ba)	Boron, dis-solved (µg/L as B)	Iron, dis-solved (µg/L as Fe)	Iron, ferrous, dis-solved (µg/L as Fe)
8	14	296	--	--	<10	1	34	<10	380	250
9	11	277	3.50	0.040	<10	<1	--	50	5	--
10	11	269	--	--	30	<1	34	20	140	140

Well number	Lithium, dis-solved (µg/L as Li)	Manga-nese, dis-solved (µg/L as Mn)	Stron-tium, dis-solved (µg/L as Sr)	Zinc, dis-solved (µg/L as Zn)	C-13/ C-12 stable-isotope ratio, (per mil)	H-2/ H-1 stable-isotope ratio, (per mil)	O-18/ O-16 stable-isotope ratio, (per mil)	Carbon, organic, dis-solved (mg/L as C)
1	20	29	1,100	25	-15.70	-64.5	-9.50	1.8
2	80	100	4,900	190	-12.80	-70.0	-10.35	1.2
3	7	5	65	200	--	-66.0	-10.10	2.2
4	120	90	7,000	990	-14.00	-70.5	-10.00	1.2
5	9	35	170	19	--	-63.0	-9.60	2.8
6	<10	<1	45	<10	--	--	-9.55	4.1
7	11	51	1,000	7	--	-64.0	-9.80	2.6
8	7	46	80	21	--	-67.5	-10.20	2.2
9	6	1	62	9	--	-68.0	-10.50	1.0
10	6	16	65	12	--	-67.5	-10.20	4.4



EXPLANATION

●¹ SAMPLED WELL AND NUMBER

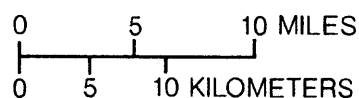


Table 33.--Physical and chemical characteristics for ground water in Muskegon County

[Analyses by U.S. Geological Survey. Geologic unit: 112SAND, sand; 333MCGN, Michigan Formation; 337MRSL, Marshall Sandstone. Units of measure: $\mu\text{S}/\text{cm}$, microsiemens per centimeter at 25 degrees Celsius; $^{\circ}\text{C}$, degrees Celsius; mg/L , milligrams per liter; $\mu\text{g}/\text{L}$, micrograms per liter; pCi/L , picocuries per liter. --, no analysis made; <, less than. Alkalinity determined by use of the fixed-endpoint titration method on whole-water samples]

Well number	Latitude	Longitude	Date	Geo-logic unit	Depth of well, total (feet)	Specific conductance ($\mu\text{S}/\text{cm}$)	pH (stand-ard units)	Temperature water ($^{\circ}\text{C}$)	Oxygen, dis-solved (mg/L)
1	43°07'57"N	86°07'00"W	6-25-87	337MRSL	195	3,290	7.69	16.0	0.7
2	43°08'27"N	86°14'47"W	7-02-86	112SAND	25	439	7.35	12.5	0

Table 33.--Physical and chemical characteristics for ground water in Muskegon County--Continued

Well number	Latitude	Longitude	Date	Geologic unit	Depth of well, total (feet)	Specific conductance ($\mu\text{S}/\text{cm}$)	pH (standard units)	Temperature water ($^{\circ}\text{C}$)	Oxygen, dissolved (mg/L)
3	43°08'40"N	86°14'41"W	7-02-86	337MRSL	225	1,950	7.69	16.0	0.3
4	43°09'58"N	85°54'30"W	7-01-86	112SAND	154	413	7.81	16.0	.9
5	43°10'55"N	85°55'35"W	7-01-86	112SAND	164	687	7.61	11.0	.5
6	43°11'30"N	86°08'12"W	6-25-87	112SAND	28	230	8.30	13.5	3.5
7	43°14'45"N	86°18'26"W	7-08-87	337MRSL	238	1,620	7.79	12.5	0
"	"	"	5-12-88	"	"	1,700	--	12.5	--
8	43°15'47"N	86°14'34"W	6-28-88	337MRSL	204	3,780	7.54	13.5	0
9	43°16'44"N	86°17'35"W	6-25-87	337MRSL	254	1,220	7.85	14.0	.6
10	43°16'49"N	86°17'50"W	6-25-87	337MRSL	262	1,160	7.84	11.5	.1
11	43°20'58"N	86°21'21"W	7-20-88	337MRSL	275	2,070	7.81	12.0	0
12	43°24'38"N	86°09'00"W	6-21-88	337MRSL	501 ^a	54,900	6.68	16.0	--
"	"	"	"	"	427 ^a	666	7.88	18.0	--
"	"	"	"	"	"	984	7.47	18.0	--
"	"	"	6-18-88	"	442 ^a	24,000	6.79	13.5	--
"	"	"	"	333MCGNB	366 ^a	1,450	7.90	13.0	--
13	43°25'17"N	86°20'36"W	6-26-87	112SAND	152	316	8.03	11.0	.6

Well number	Calcium, dissolved (mg/L as Ca)	Magnesium, dissolved (mg/L as Mg)	Sodium, dissolved (mg/L as Na)	Potassium, dissolved (mg/L as K)	Alkalinity, field (mg/L as CaCO_3)	Sulfide, total (mg/L as S)	Sulfate, dissolved (mg/L as SO_4)	Chloride, dissolved (mg/L as Cl)	Fluoride, dissolved (mg/L as F)	Bromide, dissolved (mg/L as Br)
1	100	27	550	7.5	172	--	240	920	1.1	4.5
2	55	15	16	1.2	202	<0.5	36	24	.10	.020
3	72	30	320	6.5	166	<.5	92	510	.50	2.9
4	35	16	38	1.1	190	<.5	41	3.6	.70	<.010
5	75	30	49	2.2	347	.7	57	12	.40	.021
6	29	7.5	7.6	1.3	80	--	19	12	.10	.013
7	73	26	230	5.2	203	.06	64	440	.50	2.4
"	--	--	--	--	--	--	--	--	--	--
8	180	64	490	9.6	159	<.02	130	1,100	.50	6.8
9	47	18	160	4.5	198	--	22	270	.70	1.2
10	44	17	160	4.0	190	<.02	14	260	.70	1.2
11	90	30	310	4.7	198	<.02	75	580	.40	3.6
12	3,400	960	10,000	10	232	.02	1,900	25,000	.20	150
"	45	13	110	3.9	214	.02	87	72	.90	.38
"	36	16	150	4.2	236	--	66	140	2.3	.81

Table 33.--Physical and chemical characteristics for ground water in Muskegon County--Continued

Well number	Calcium, dis-solved (mg/L as Ca)	Magne-sium, dis-solved (mg/L as Mg)	Sodium, dis-solved (mg/L as Na)	Potas-sium, dis-solved (mg/L as K)	Alka-linity, field (mg/L as CaCO ₃)	Sulfide, total (mg/L as S)	Sulfate, dis-solved (mg/L as SO ₄)	Chlo-ride, dis-solved (mg/L as Cl)	Fluo-ride, dis-solved (mg/L as F)	Bromide, dis-solved (mg/L as Br)
12	1,400	350	4,000	54	157	0.04	1,500	8,600	0.40	56
"	140	19	240	8.7	202	.04	650	83	1.0	.64
13	31	12	22	.70	174	.02	8.7	19	.40	.13

Well number	Silica, dis-solved (mg/L as SiO ₂)	Solids, residue at 180 °C, dis-solved (mg/L)	Nitro-gen, NO ₂ +NO ₃ , dis-solved (mg/L as N)	Nitro-gen, ammonia, dis-solved (mg/L as N)	Alum-inum, dis-solved (µg/L as Al)	Arsenic, dis-solved (µg/L as As)	Barium, dis-solved (µg/L as Ba)	Boron, dis-solved (µg/L as B)	Iron, dis-solved (µg/L as Fe)	Iron, ferrous, dis-solved (µg/L as Fe)
1	9.7	1,970	--	--	40	1	<100	1,800	680	600
2	14	301	<0.100	0.380	20	<1	--	30	2,700	--
3	9.5	1,180	<.100	1.00	<10	4	--	1,200	2,300	--
4	17	265	<.100	.830	<10	<1	--	200	130	--
5	17	450	<.100	1.90	<10	<1	--	220	500	--
6	7.6	145	--	--	<10	<1	19	30	6	<20
7	11	953	--	--	<10	3	41	910	1,300	1,100
"	--	--	--	--	--	--	--	--	--	--
8	10	2,320	--	--	<10	3	<100	1,500	2,100	--
9	10	640	--	--	<10	2	110	660	200	170
10	10	613	--	--	<10	2	240	560	1,000	950
11	12	1,290	--	--	<10	<1	<100	930	1,600	1,600
12	6.2	45,600	--	--	50	<1	200	6,300	22,000	1,000
"	10	472	--	--	<10	<1	750	710	190	--
"	10	554	--	--	<10	<1	530	630	11	--
"	8.3	17,000	--	--	10	<1	<100	4,600	5,400	2,700
"	7.4	1,240	--	--	<10	3	310	2,100	1,400	70
13	14	189	--	--	<10	<1	38	80	210	200

Well number	Lithium, dis-solved (µg/L as Li)	Manga-nese, dis-solved (µg/L as Mn)	Stron-tium, dis-solved (µg/L as Sr)	Zinc, dis-solved (µg/L as Zn)	Tritium, total (pCi/L)	Radium-226, dis-solved, radon method (pCi/L)	Radium-228, dis-solved (pCi/L as Ra-228)	Uranium, natural dis-solved (µg/L as U)	C-13/C-12 stable-isotope ratio, (per mil)	Carbon-14 (percent modern)
1	90	29	8,300	80	--	--	--	--	-18.70	--
2	6	61	200	17	--	--	--	--	-12.10	--

Table 33.--Physical and chemical characteristics for ground water in Muskegon County--Continued

Well number	Lithium, dissolved ($\mu\text{g/L}$ as Li)	Manganese, dissolved ($\mu\text{g/L}$ as Mn)	Strontium, dissolved ($\mu\text{g/L}$ as Sr)	Zinc, dissolved ($\mu\text{g/L}$ as Zn)	Tritium, total (pCi/L)	Radium-226, dissolved, radon method (pCi/L)	Radium-228, dissolved (pCi/L as Ra-228)	Uranium, natural dissolved ($\mu\text{g/L}$ as U)	C-13/C-12 stable-isotope ratio, (per mil)	Carbon-14 (percent modern)
3	60	70	2,600	220	--	--	--	--	-13.20	--
4	10	8	1,000	17	--	--	--	--	--	--
5	11	31	1,600	21	--	--	--	--	-17.90	--
6	6	<1	44	17	--	--	--	--	-11.70	--
7	41	41	2,000	17	--	--	--	--	-15.70	--
"	--	--	--	--	<2.5	--	--	--	--	4.0
8	100	89	5,900	20	--	--	--	--	--	--
9	35	21	1,600	700	--	--	--	--	-18.60	--
10	30	24	1,500	74	--	--	--	--	-18.90	--
11	40	52	6,800	90	--	--	--	--	--	--
12	1,200	1,700	75,000	1,000	--	--	--	--	--	--
"	18	34	1,100	14	1.6	0.18	<1.0	0.17	-10.90	12.2
"	21	<1	1,300	3	<2.5	.16	<1.0	.13	-10.60	--
"	450	540	32,000	230	<2.5	--	--	.43	-14.70	13.9
"	57	58	2,200	180	<2.5	.05	<1.0	.26	-12.50	10.0
13	8	15	600	17	--	--	--	--	--	--

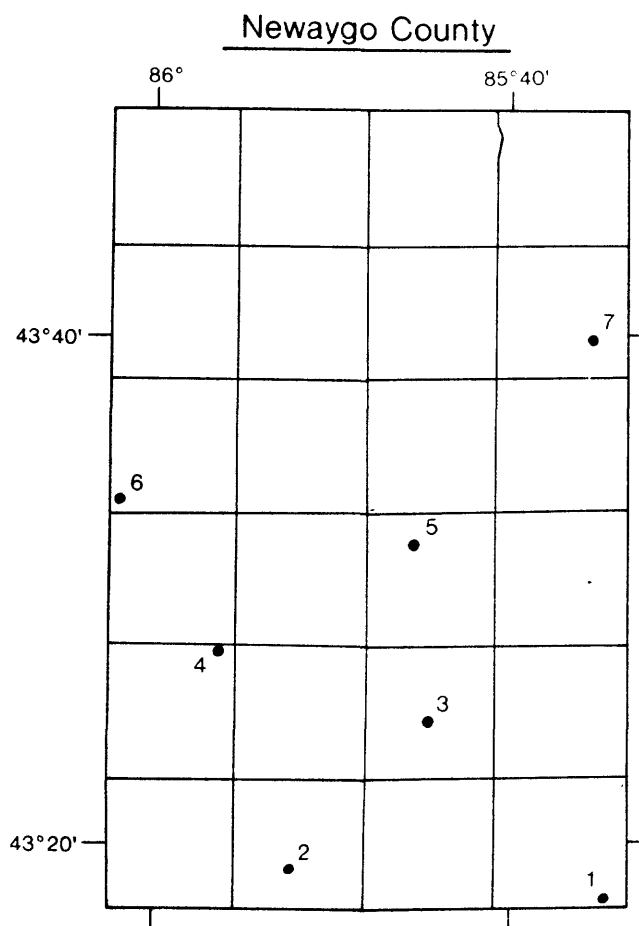
Well number	H-2/H-1 stable-isotope ratio, (per mil)	O-18/O-16 stable-isotope ratio, (per mil)	S-34/S-32 stable-isotope ratio, (per mil)	Carbon, organic, dissolved (mg/L as C)
1	-78.0	-11.60	--	1.0
2	-65.0	-10.20	--	11
3	-110.0	-15.80	--	3.5
4	-67.5	-10.30	--	2.0
5	-62.0	-9.70	--	3.6
6	-67.5	-10.50	--	1.5
7	-95.9	-13.40	--	1.6
"	--	--	30.70	--
8	-98.0	-13.85	--	2.5
9	-83.5	-12.40	--	2.4
10	-80.5	-11.60	--	2.2
11	--	-14.00	--	--
12	-91.0	-12.80	--	--

Table 33.--Physical and chemical characteristics for ground water in Muskegon County--Continued

Well number	H-2/ H-1 stable- isotope ratio, (per mil)	O-18/ O-16 stable- isotope ratio, (per mil)	S-34/ S-32 stable- isotope ratio, (per mil)	Carbon, organic, dis- solved (mg/L as C)
12	-68.5	-10.40	19.80	--
"	-68.5	-10.45	20.10	--
"	-76.5	-11.25	19.50	--
"	69.0	-10.35	20.40	--
13	-74.5	-11.30	--	0.9

^a Depth represents top of sampled interval.

^b Composite sample from the Jurassic "Red
Beds" and the Michigan Formation.



EXPLANATION

●¹ SAMPLED WELL AND NUMBER

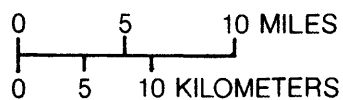


Table 34.--Physical and chemical characteristics for ground water in Newaygo County

[Analyses by U.S. Geological Survey. Geologic unit: 112SAND, sand; 112SDGV, sand and gravel; 324SGNW, Saginaw Formation. Units of measure: μ S/cm, microsiemens per centimeter at 25 degrees Celsius; °C, degrees Celsius; mg/L, milligrams per liter; μ g/L, micrograms per liter. --, no analysis made; <, less than. Alkalinity determined by use of the fixed-endpoint titration method on whole-water samples]

Well number	Latitude	Longitude	Date	Geo-logic unit	Depth of well, total (feet)	Specific conductance (μ S/cm)	pH (stand-ard units)	Temperature water (°C)	Oxygen, dis-solved (mg/L)
1	43°18'30"N	85°35'20"W	6-18-87	112SAND	216	326	7.90	12.0	8.4
2	43°19'43"N	85°52'36"W	7-08-87	112SAND	233	541	7.86	12.0	0
3	43°25'24"N	85°45'07"W	7-29-86	324SGNW	321	637	7.44	11.0	.6

Table 34.--Physical and chemical characteristics for ground water in Newaygo County--Continued

Well number	Latitude	Longitude	Date	Geo-logic unit	Depth of well, total (feet)	Specific conductance (μ S/cm)	pH (standard units)	Temperature water ($^{\circ}$ C)	Oxygen, dissolved (mg/L)
4	43°28'11"N	85°56'44"W	7-29-86	112SAND	108	576	7.25	10.5	2.1
5	43°32'50"N	85°45'50"W	8-20-86	112SDGV	94	403	7.50	11.0	1.9
6	43°34'08"N	86°02'10"W	7-08-87	112SAND	137	612	7.45	12.0	.5
7	43°40'25"N	85°36'05"W	6-23-87	112SAND	209	309	7.91	12.0	9.6

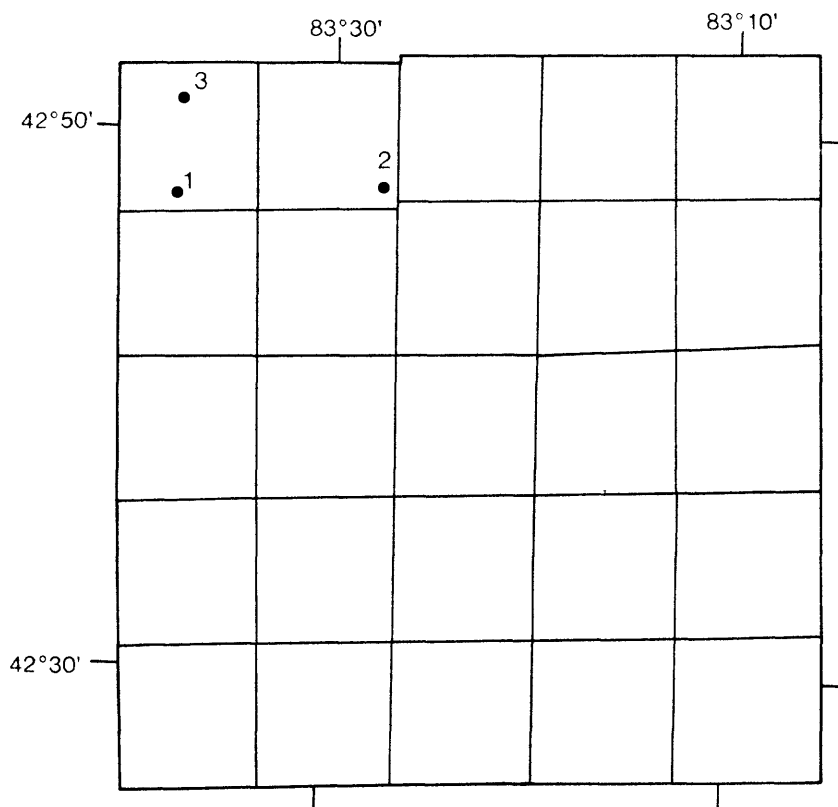
Well number	Calcium, dissolved (mg/L as Ca)	Magnesium, dissolved (mg/L as Mg)	Sodium, dissolved (mg/L as Na)	Potassium, dissolved (mg/L as K)	Alkalinity, field (mg/L as CaCO_3)	Sulfide, total (mg/L as S)	Sulfate, dissolved (mg/L as SO_4)	Chloride, dissolved (mg/L as Cl)	Fluoride, dissolved (mg/L as F)	Bromide, dissolved (mg/L as Br)
1	44	16	1.9	0.40	376	<0.02	13	1.0	0.10	<0.010
2	66	26	22	1.8	392	.03	3.2	1.4	.50	<.010
3	110	17	17	1.5	189	<.5	160	11	.80	.047
4	82	30	7.3	.90	288	<.5	34	12	.20	.050
5	51	18	8.5	1.0	186	<.5	24	10	.20	.048
6	85	28	17	1.5	310	--	66	22	.30	.050
7	42	17	1.5	.40	212	--	14	1.1	<.10	<.010

Well number	Silica, dissolved (mg/L as SiO_2)	Solids, residue at 180 $^{\circ}$ C, dissolved (mg/L)	Nitrogen, NO_2+NO_3 , dissolved (mg/L as N)	Nitrogen, ammonia, dissolved (mg/L as N)	Aluminum, dissolved (μ g/L as Al)	Arsenic, dissolved (μ g/L as As)	Barium, dissolved (μ g/L as Ba)	Boron, dissolved (μ g/L as B)	Iron, dissolved (μ g/L as Fe)	Iron, ferrous, dissolved (μ g/L as Fe)
1	10	174	--	--	<10	<1	18	20	5	--
2	17	322	--	--	30	<1	140	150	3,400	1,900
3	13	443	<0.100	0.370	<10	<1	--	170	810	--
4	14	351	.980	.060	<10	<1	--	10	61	--
5	11	237	.270	.140	<10	2	--	20	410	--
6	14	393	--	--	<10	<1	63	60	380	--
7	8.1	202	--	--	<10	<1	17	10	4	<20

Table 34.--Physical and chemical characteristics for ground water in Newaygo County--Continued

Well number	Lithium dis- solved ($\mu\text{g/L}$ as Li)	Manga- nese, dis- solved ($\mu\text{g/L}$ as Mn)	Stron- tium, dis- solved ($\mu\text{g/L}$ as Sr)	Zinc, dis- solved ($\mu\text{g/L}$ as Zn)	H-2/ H-1 stable- isotope ratio, (per mil)	O-18/ O-16 stable- isotope ratio, (per mil)	Carbon, organic, dis- solved (mg/L as C)
1	5	<1	36	130	-67.5	-10.30	2.1
2	<4	47	1,800	19	-68.0	-10.10	2.9
3	17	10	900	9	-61.5	-9.20	1.1
4	11	62	99	45	-67.5	-10.30	1.4
5	6	38	190	8	-67.0	-10.20	1.1
6	<4	57	590	15	-69.0	-10.50	1.7
7	6	<1	47	73	-72.5	-11.00	4.2

Oakland County



EXPLANATION

●¹ SAMPLED WELL AND NUMBER

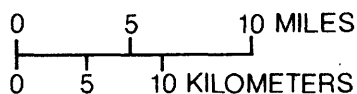


Table 35.--Physical and chemical characteristics for ground water in Oakland County

[Analyses by U.S. Geological Survey. Geologic unit: 112SDGV, sand and gravel; 337MRSL, Marshall Sandstone. Units of measure: $\mu\text{S/cm}$, microsiemens per centimeter at 25 degrees Celsius; $^{\circ}\text{C}$, degrees Celsius; mg/L , milligrams per liter; $\mu\text{g/L}$, micrograms per liter. --, no analysis made; <, less than. Alkalinity determined by use of the fixed-endpoint titration method on whole-water samples]

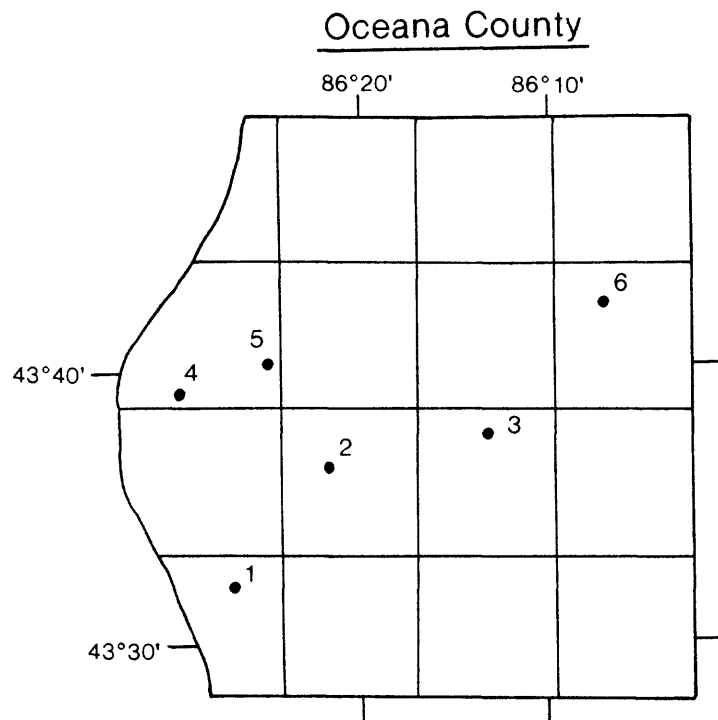
Well number	Latitude	Longitude	Date	Geologic unit	Depth of well, total (feet)	Specific conductance ($\mu\text{S/cm}$)	pH (stand-ard units)	Temperature water ($^{\circ}\text{C}$)	Oxygen, dissolved (mg/L)
1	42°48'09"N	83°38'19"W	7-30-86	337MRSL	207	870	7.35	11.5	0.9
2	42°48'32"N	83°27'57"W	7-30-86	112SDGV	54	258	7.84	14.5	5.3
3	42°51'37"N	83°38'05"W	7-30-86	337MRSL	300	553	7.32	11.0	1

Table 35.--Physical and chemical characteristics for ground water in Oakland County--Continued

Well number	Calcium, dissolved (mg/L as Ca)	Magnesium, dissolved (mg/L as Mg)	Sodium, dissolved (mg/L as Na)	Potassium, dissolved (mg/L as K)	Alkalinity, field (mg/L as CaCO ₃)	Sulfide, total (mg/L as S)	Sulfate, dissolved (mg/L as SO ₄)	Chloride, dissolved (mg/L as Cl)	Fluoride, dissolved (mg/L as F)	Bromide, dissolved (mg/L as Br)
1	81	30	58	1.8	309	<0.5	43	79	0.60	0.088
2	38	11	1.7	.50	123	<.5	16	1.4	<.10	.011
3	79	31	8.5	1.5	333	<.5	13	1.2	.50	.041

Well number	Silica, dissolved (mg/L as SiO ₂)	Solids, residue at 180 °C, dissolved (mg/L)	Nitrogen, NO ₂ +NO ₃ , dissolved (mg/L as N)	Nitrogen, ammonia, dissolved (mg/L as N)	Aluminum, dissolved (μg/L as Al)	Arsenic, dissolved (μg/L as As)	Boron, dissolved (μg/L as B)	Iron, dissolved (μg/L as Fe)	Lithium, dissolved (μg/L as Li)	Manganese, dissolved (μg/L as Mn)
1	14	474	<0.100	0.200	<10	17	110	610	18	16
2	10	163	.600	.030	<10	<1	10	7	6	3
3	21	345	<.100	.130	<10	39	40	680	16	10

Well number	Strontium, dissolved (μg/L as Sr)	Zinc, dissolved (μg/L as Zn)	C-13/C-12, stable-isotope ratio, (per mil)	H-2/H-1, stable-isotope ratio, (per mil)	O-18/O-16, stable-isotope ratio, (per mil)	Carbon, organic, dissolved (mg/L as C)
1	1,200	12	--	-66.0	-9.90	1.4
2	39	10	-11.50	-71.5	-10.60	.8
3	250	9	-13.20	-66.5	-10.10	1.1



EXPLANATION

●¹ SAMPLED WELL AND NUMBER

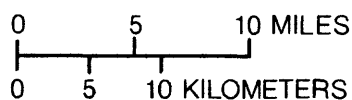


Table 36.--Physical and chemical characteristics for ground water in Oceana County

[Analyses by U.S. Geological Survey. Geologic unit: 112SAND, sand; 112SDGV, sand and gravel. Units of measure: $\mu\text{S}/\text{cm}$, microsiemens per centimeter at 25 degrees Celsius; $^{\circ}\text{C}$, degrees Celsius; mg/L , milligrams per liter; $\mu\text{g}/\text{L}$, micrograms per liter. --, no analysis made; <, less than. Alkalinity determined by use of the fixed-endpoint titration method on whole-water samples]

Well number	Latitude	Longitude	Date	Geo-logic unit	Depth of well, total (feet)	Specific conductance ($\mu\text{S}/\text{cm}$)	pH (stand-ard units)	Temperature water ($^{\circ}\text{C}$)	Oxygen, dis-solved (mg/L)
1	43°32'45"N	86°26'52"W	7-28-86	112SAND	106	270	7.99	10.5	7.8
2	43°37'00"N	86°21'54"W	7-28-86	112SDGV	220	347	7.81	9.5	2.3
3	43°38'08"N	86°13'30"W	6-26-87	112SAND	98	315	7.66	12.0	8.5

Table 36.--Physical and chemical characteristics for ground water in Oceana County--Continued

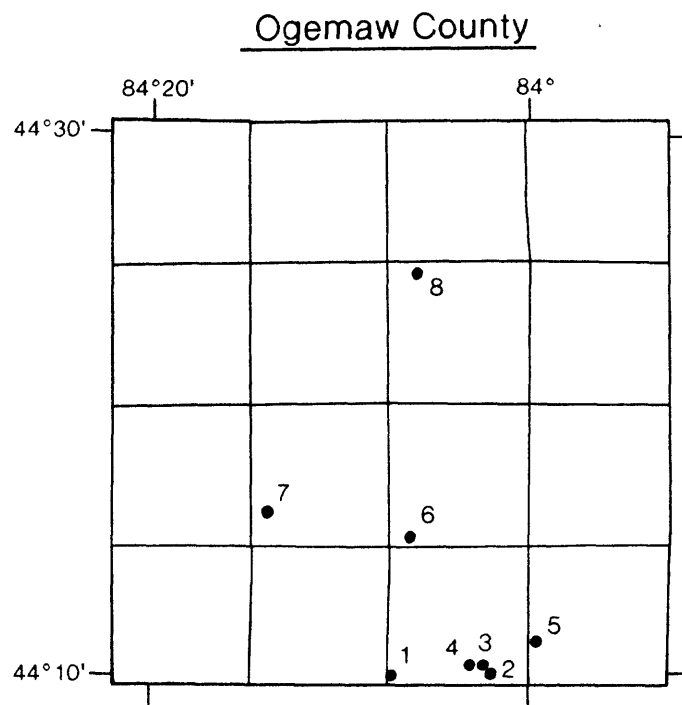
Well number	Latitude	Longitude	Date	Geo-logic unit	Depth of well, total (feet)	Specific conductance ($\mu\text{S}/\text{cm}$)	pH (standard units)	Temperature water ($^{\circ}\text{C}$)	Oxygen, dissolved (mg/L)
4	43°39'40"N	86°29'40"W	6-26-87	112SAND	254	314	7.80	14.0	0.4
5	43°40'45"N	86°25'00"W	7-28-86	112SAND	176	294	7.84	13.0	4.2
6	43°42'50"N	86°07'24"W	8-20-86	112SAND	169	366	7.70	12.0	.9

Well number	Calcium, dissolved (mg/L as Ca)	Magnesium, dissolved (mg/L as Mg)	Sodium, dissolved (mg/L as Na)	Potassium, dissolved (mg/L as K)	Alkalinity, field (mg/L as CaCO_3)	Sulfide, total (mg/L as S)	Sulfate, dissolved (mg/L as SO_4)	Chloride, dissolved (mg/L as Cl)	Fluoride, dissolved (mg/L as F)	Bromide, dissolved (mg/L as Br)
1	35	14	2.0	0.60	136	<0.5	18	2.4	<0.10	0.014
2	45	18	2.4	.60	168	<.5	20	1.5	.10	.014
3	42	16	2.5	.60	154	--	16	4.5	<.10	.010
4	47	18	2.5	.60	187	--	9.0	.70	.10	<.010
5	35	14	2.8	.70	137	<.5	19	2.9	.10	.018
6	41	19	11	1.1	288	<.5	17	7.4	.50	.018

Well number	Silica, dissolved (mg/L as SiO_2)	Solids, residue at 180 $^{\circ}\text{C}$, dissolved (mg/L)	Nitrogen, NO_2+NO_3 , dissolved (mg/L as N)	Nitrogen, ammonia, dissolved (mg/L as N)	Aluminum, dissolved ($\mu\text{g}/\text{L}$ as Al)	Arsenic, dissolved ($\mu\text{g}/\text{L}$ as As)	Barium, dissolved ($\mu\text{g}/\text{L}$ as Ba)	Boron, dissolved ($\mu\text{g}/\text{L}$ as B)	Iron, dissolved ($\mu\text{g}/\text{L}$ as Fe)	Iron, ferrous, dissolved ($\mu\text{g}/\text{L}$ as Fe)
1	8.9	157	0.510	0.020	<10	<1	--	20	9	--
2	10	190	1.70	.020	<10	<1	--	<10	16	--
3	10	191	--	--	<10	<1	11	<10	6	<20
4	12	194	--	--	<10	<1	32	<10	260	260
5	9.6	165	2.00	.020	<10	<1	--	10	9	--
6	14	222	<.100	.150	<10	<1	--	40	410	--

Table 36.--Physical and chemical characteristics for ground water in Oceana County--Continued

Well number	Lithium, dis- solved ($\mu\text{g/L}$ as Li)	Manga- nese, dis- solved ($\mu\text{g/L}$ as Mn)	Stron- tium, dis- solved ($\mu\text{g/L}$ as Sr)	Zinc, dis- solved ($\mu\text{g/L}$ as Zn)	H-2/ H-1 stable- isotope ratio, (per mil)	O-18/ O-16 stable- isotope ratio, (per mil)	Carbon, organic, dis- solved (mg/L as C)
1	<4	3	98	15	-72.0	-11.20	1.1
2	<4	2	84	28	-74.5	-11.40	.8
3	7	<1	41	86	-75.0	-11.20	.7
4	7	13	58	16	-79.5	-11.80	.6
5	<4	<1	120	180	-72.5	-11.30	.9
6	7	9	490	210	-70.5	-11.10	.9



EXPLANATION

●¹ SAMPLED WELL AND NUMBER

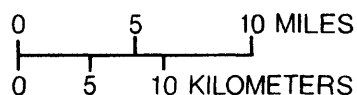


Table 37.--Physical and chemical characteristics for ground water in Ogemaw County

[Analyses by U.S. Geological Survey. Geologic unit: 112SAND, sand; 112SGVC, sand, gravel, and clay; 337CLDR, Coldwater Shale; 337MRSL, Marshall Sandstone. Units of measure: $\mu\text{S}/\text{cm}$, microsiemens per centimeter at 25 degrees Celsius; $^{\circ}\text{C}$, degrees Celsius; mg/L , milligrams per liter; $\mu\text{g}/\text{L}$, micrograms per liter. --, no analysis made; <, less than. Alkalinity determined by use of the fixed-endpoint titration method on whole-water samples]

Well number	Latitude	Longitude	Date	Geo-logic unit	Depth of well, total (feet)	Specific conductance ($\mu\text{S}/\text{cm}$)	pH (standard units)	Temperature water ($^{\circ}\text{C}$)	Oxygen, dissolved (mg/L)
1	44°10'36"N	84°07'58"W	8-04-86	337MRSL	165	494	7.80	13.0	0.4
2	44°10'44"N	84°02'41"W	7-16-87	337MRSL	195	1,040	8.15	11.0	0

Table 37.--Physical and chemical characteristics for ground water in Ogemaw County--Continued

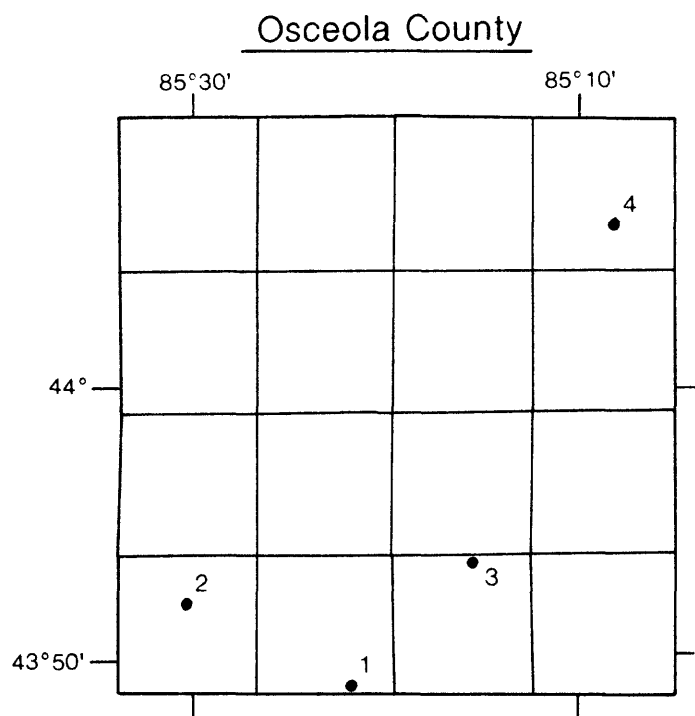
Well number	Latitude	Longitude	Date	Geo-logic unit	Depth of well, total (feet)	Specific conductance (μ S/cm)	pH (standard units)	Temperature water ($^{\circ}$ C)	Oxygen, dissolved (mg/L)
3	44°11'00"N	84°03'05"W	8-05-86	337CLDR	270	1,930	7.56	11.0	0.5
4	44°11'00"N	84°03'54"W	8-04-86	337MRS�	180	515	7.77	13.0	.2
5	44°11'52"N	84°00'26"W	7-16-87	112SAND	47	572	7.15	11.0	.6
6	44°15'43"N	84°07'01"W	8-05-86	337MRS�	162	614	7.50	12.0	9.3
7	44°16'40"N	84°14'29"W	8-05-86	112SGVC	131	346	7.76	9.5	1.2
8	44°25'25"N	84°06'43"W	7-15-87	112SAND	161	338	8.16	9.5	.5

Well number	Calcium, dissolved (mg/L as Ca)	Magnesium, dissolved (mg/L as Mg)	Sodium, dissolved (mg/L as Na)	Potassium, dissolved (mg/L as K)	Alkalinity, field (mg/L as CaCO_3)	Sulfide, total (mg/L as S)	Sulfate, dissolved (mg/L as SO_4)	Chloride, dissolved (mg/L as Cl)	Fluoride, dissolved (mg/L as F)	Bromide, dissolved (mg/L as Br)
1	67	16	20	1.3	140	1.0	110	4.0	0.40	<0.010
2	79	28	95	2.1	229	.03	150	160	.70	.41
3	140	37	200	3.8	270	<.5	350	290	.70	.69
4	48	12	42	2.0	165	<.5	60	31	.70	.053
5	90	27	5.4	.90	322	--	17	2.5	.20	.014
6	.80	.10	140	.20	201	<.5	29	24	.20	.017
7	43	13	9.4	.80	155	<.5	16	7.0	.20	.036
8	44	14	10	.80	176	--	15	1.1	.40	.020

Well number	Silica, dissolved (mg/L as SiO_2)	Solids, residue at 180 $^{\circ}$ C, dissolved (mg/L)	Nitrogen, $\text{NO}_2 + \text{NO}_3$, dissolved (mg/L as N)	Nitrogen, ammonia, dissolved (mg/L as N)	Aluminum, dissolved (μ g/L as Al)	Arsenic, dissolved (μ g/L as As)	Barium, dissolved (μ g/L as Ba)	Boron, dissolved (μ g/L as B)	Iron, dissolved (μ g/L as Fe)	Iron, ferrous, dissolved (μ g/L as Fe)
1	13	333	<0.100	0.220	<10	4	--	70	590	--
2	13	657	--	--	<10	8	19	170	4,200	1,800
3	12	1,220	<.100	.620	10	16	--	280	670	--
4	13	307	<.100	.200	<10	20	--	110	170	--
5	15	344	--	--	<10	2	44	20	430	340
6	10	403	15.0	.020	<10	<1	--	10	5	--
7	14	188	<.100	.130	<10	10	--	30	250	--
8	14	192	--	--	<10	15	130	20	370	300

Table 37.--Physical and chemical characteristics for ground water in Ogemaw County--Continued

Well number	Lithium, dis- solved (µg/L as Li)	Manga- nese, dis- solved (µg/L as Mn)	Stron- tium, dis- solved (µg/L as Sr)	Zinc, dis- solved (µg/L as Zn)	C-13/ C-12 stable- isotope ratio, (per mil)	H-2/ H-1 stable- isotope ratio, (per mil)	O-18/ O-16 stable- isotope ratio, (per mil)	Carbon, organic, dis- solved (mg/L as C)
1	8	15	1,200	400	--	-68.0	-10.30	3.9
2	19	42	2,300	16	-13.10	-71.5	-10.70	2.0
3	24	110	3,400	140	--	-72.0	-10.50	1.1
4	9	61	1,300	110	--	-66.5	-9.90	1.9
5	10	25	160	630	-14.10	-68.5	-10.40	2.5
6	<4	2	2	17	--	-71.5	-10.70	1.6
7	5	16	410	4	--	-75.5	-11.30	.9
8	9	23	680	17	-11.80	-77.0	-11.40	1.2



EXPLANATION

●¹ SAMPLED WELL AND NUMBER

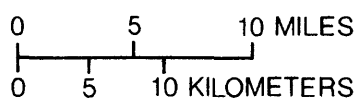


Table 38.--Physical and chemical characteristics for ground water in Osceola County

[Analyses by U.S. Geological Survey. Geologic unit: 112SAND, sand; 112SDGV, sand and gravel. Units of measure: $\mu\text{S}/\text{cm}$, microsiemens per centimeter at 25 degrees Celsius; $^{\circ}\text{C}$, degrees Celsius; mg/L , milligrams per liter; $\mu\text{g}/\text{L}$, micrograms per liter. --, no analysis made; <, less than. Alkalinity determined by use of the fixed-endpoint titration method on whole-water samples]

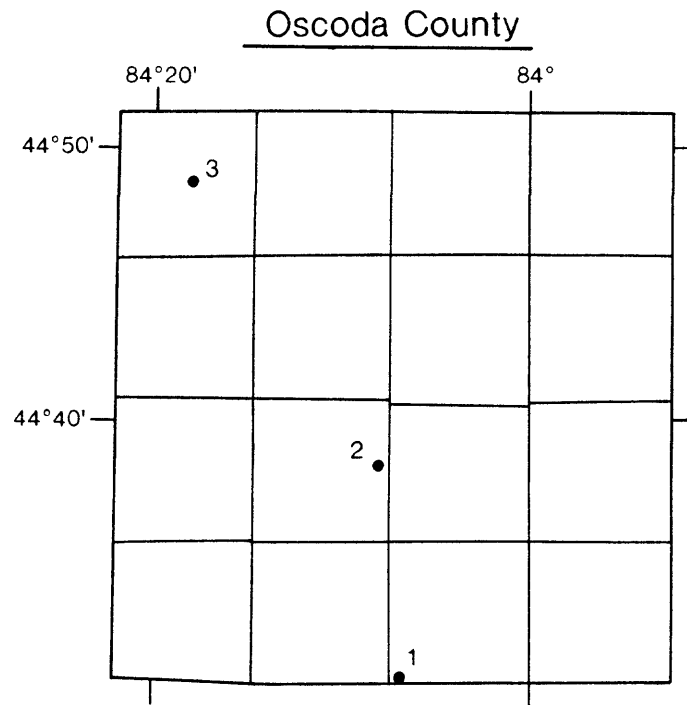
Well number	Latitude	Longitude	Date	Geo-logic unit	Depth of well, total (feet)	Specific conductance ($\mu\text{S}/\text{cm}$)	pH (stand-ard units)	Temper-ature water ($^{\circ}\text{C}$)	Oxygen, dis-solved (mg/L)
1	43°49'45"N	85°22'15"W	7-09-87	112SAND	213	408	7.57	13.5	6.6
2	43°52'40"N	85°30'45"W	7-09-87	112SAND	115	662	7.07	11.5	1.4
3	43°54'12"N	85°16'03"W	8-26-86	112SDGV	42	422	7.20	9.5	8.2
4	44°06'33"N	85°08'48"W	7-13-87	112SAND	174	379	7.61	10.0	.1

Table 38.--Physical and chemical characteristics for ground water in Osceola County--Continued

Well number	Calcium, dissolved (mg/L as Ca)	Magnesium, dissolved (mg/L as Mg)	Sodium, dissolved (mg/L as Na)	Potassium, dissolved (mg/L as K)	Alkalinity, field (mg/L as CaCO ₃)	Sulfide, total (mg/L as S)	Sulfate, dissolved (mg/L as SO ₄)	Chloride, dissolved (mg/L as Cl)	Fluoride, dissolved (mg/L as F)	Bromide, dissolved (mg/L as Br)
1	58	22	3.3	0.90	288	--	16	2.4	<0.10	0.18
2	67	24	48	1.5	195	--	39	100	.10	.50
3	56	16	12	1.0	185	<0.5	17	20	<.10	.079
4	54	17	4.9	.70	220	<.02	4.9	.40	.20	<.010

Well number	Silica, dissolved (mg/L as SiO ₂)	Solids, residue at 180 °C, dissolved (mg/L)	Nitrogen, nitrite, dissolved (mg/L as N)	Nitrogen, NO ₂ +NO ₃ , dissolved (mg/L as N)	Nitrogen, ammonia, dissolved (mg/L as N)	Aluminum, dissolved (µg/L as Al)	Arsenic, dissolved (µg/L as As)	Barium, dissolved (µg/L as Ba)	Boron, dissolved (µg/L as B)	Iron, dissolved (µg/L as Fe)
1	11	231	--	--	--	<10	<1	18	10	<3
2	11	412	--	--	--	<10	2	43	60	90
3	10	245	<0.010	0.920	<0.010	<10	<1	--	20	7
4	15	223	--	--	--	<10	2	<100	10	350

Well number	Iron, ferrous, dissolved (µg/L as Fe)	Lithium, dissolved (µg/L as Li)	Manganese, dissolved (µg/L as Mn)	Strontium, dissolved (µg/L as Sr)	Zinc, dissolved (µg/L as Zn)	H-2/H-1 stable isotope ratio, (per mil)	O-18/O-16 stable isotope ratio, (per mil)	Carbon, organic, dissolved (mg/L as C)
1	--	<4	<1	83	740	-71.5	-10.70	0.9
2	30	<4	36	140	14	-70.5	-10.70	1.3
3	--	6	<1	120	12	-69.0	-10.40	1.3
4	350	<10	67	140	<10	-73.5	-11.10	1.1



EXPLANATION

●¹ SAMPLED WELL AND NUMBER

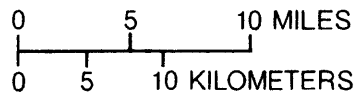


Table 39.--Physical and chemical characteristics for ground water in Oscoda County

[Analyses by U.S. Geological Survey. Geologic unit: 112GRVL, gravel; 112SAND, sand. Units of measure: μ S/cm, microsiemens per centimeter at 25 degrees Celsius; °C, degrees Celsius; mg/L, milligrams per liter; μ g/L, micrograms per liter. --, no analysis made; <, less than. Alkalinity determined by use of the fixed-endpoint titration method on whole-water samples]

Well number	Latitude	Longitude	Date	Geologic unit	Depth of well, total (feet)	Specific conductance (μ S/cm)	pH (standard units)	Temperature water (°C)	Oxygen, dissolved (mg/L)
1	44°31'10"N	84°07'50"W	7-15-87	112GRVL	162	361	7.82	11.0	9.1
2	44°38'41"N	84°08'43"W	7-15-87	112SAND	92	349	7.71	10.0	4.8
3	44°49'22"N	84°18'47"W	8-27-86	112SAND	397	322	7.64	9.0	.9

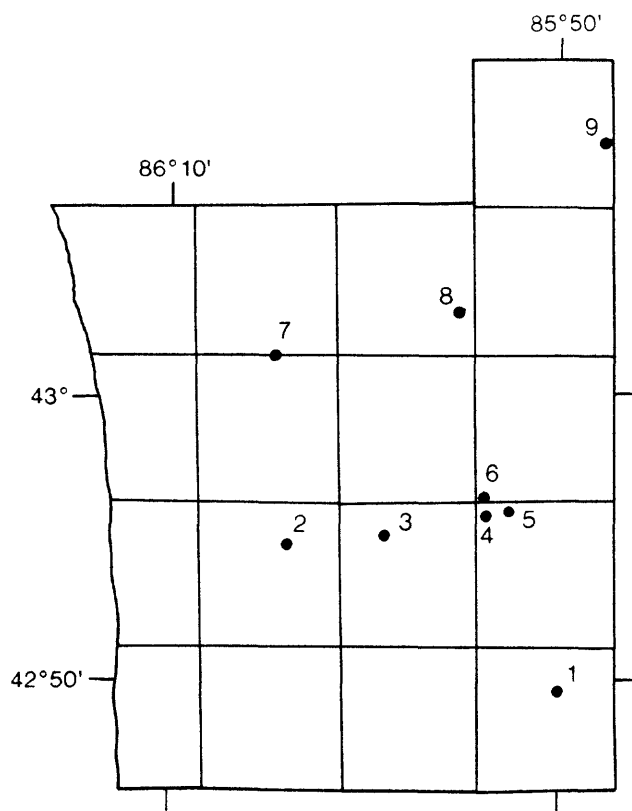
Table 39.--Physical and chemical characteristics for ground water in Oscoda County--Continued

Well number	Calcium, dissolved (mg/L as Ca)	Magnesium, dissolved (mg/L as Mg)	Sodium, dissolved (mg/L as Na)	Potassium, dissolved (mg/L as K)	Alkalinity, field (mg/L as CaCO ₃)	Sulfide, total (mg/L as S)	Sulfate, dissolved (mg/L as SO ₄)	Chloride, dissolved (mg/L as Cl)	Fluoride, dissolved (mg/L as F)	Bromide, dissolved (mg/L as Br)
1	57	14	3.5	0.70	188	--	7.3	10	<0.10	0.035
2	53	13	4.1	.80	173	--	15	3.8	.10	.014
3	39	13	11	.70	170	<0.5	3.2	.90	.20	.020

Well number	Silica, dissolved (mg/L as SiO ₂)	Solids, residue at 180 °C, dissolved (mg/L)	Nitrogen, nitrite, dissolved (mg/L as N)	Nitrogen, NO ₂ +NO ₃ , dissolved (mg/L as N)	Nitrogen, ammonia, dissolved (mg/L as N)	Aluminum, dissolved (μg/L as Al)	Arsenic, dissolved (μg/L as As)	Barium, dissolved (μg/L as Ba)	Boron, dissolved (μg/L as B)	Iron, dissolved (μg/L as Fe)
1	8.9	206	--	--	--	<10	<1	27	<10	4
2	9.0	202	--	--	--	10	<1	12	40	10
3	14	177	<0.010	<0.100	0.080	<10	4	--	20	20

Well number	Iron, ferrous, dissolved (μg/L as Fe)	Lithium, dissolved (μg/L as Li)	Manganese, dissolved (μg/L as Mn)	Strontium, dissolved (μg/L as Sr)	Zinc, dissolved (μg/L as Zn)	C-13/C-12 stable isotope ratio, (per mil)	H-2/H-1 stable isotope ratio, (per mil)	O-18/O-16 stable isotope ratio, (per mil)	Carbon, organic, dissolved (mg/L as C)
1	<20	7	<1	53	86	-9.80	-53.0	-6.50	1.2
2	<20	6	4	57	790	-12.30	-77.5	-11.40	1.7
3	--	5	25	150	59	-11.10	-77.0	-11.40	.9

Ottawa County



EXPLANATION

●¹ SAMPLED WELL AND NUMBER

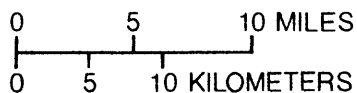


Table 40.--Physical and chemical characteristics for ground water in Ottawa County

[Analyses by U.S. Geological Survey. Geologic unit: 112SAND, sand; 337MRSL, Marshall Sandstone. Units of measure: $\mu\text{S}/\text{cm}$, microsiemens per centimeter at 25 degrees Celsius; $^{\circ}\text{C}$, degrees Celsius; mg/L , milligrams per liter; $\mu\text{g}/\text{L}$, micrograms per liter. --, no analysis made; <, less than. Alkalinity determined by use of the fixed-endpoint titration method on whole-water samples]

Well number	Latitude	Longitude	Date	Geologic unit	Depth of well, total (feet)	Specific conductance ($\mu\text{S}/\text{cm}$)	pH (standard units)	Temperature water ($^{\circ}\text{C}$)	Oxygen, dissolved (mg/L)
1	42°50'05"N	85°50'30"W	6-12-87	337MRSL	300	599	7.40	12.0	0
2	42°51'58"N	86°04'13"W	6-09-87	337MRSL	170	1,920	7.55	11.5	.5
3	42°55'40"N	85°59'25"W	6-09-87	337MRSL	200	1,050	7.81	11.0	.3

Table 40.--Physical and chemical characteristics for ground water in Ottawa County--Continued

Well number	Latitude	Longitude	Date	Geo-logic unit	Depth of well, total (feet)	Specific conductance ($\mu\text{S}/\text{cm}$)	pH (standard units)	Temperature water ($^{\circ}\text{C}$)	Oxygen, dissolved (mg/L)
4	42°56'21"N	85°54'12"W	8-25-86	337MRS	245	801	7.74	10.5	0.8
5	42°56'30"N	85°53'03"W	6-28-88	337MRS	238	610	7.84	16.0	.3
6	42°57'01"N	85°54'17"W	6-28-88	337MRS	210	650	7.84	13.5	.1
7	43°02'10"N	86°05'07"W	6-12-87	337MRS	172	2,160	7.66	12.0	.1
8	43°03'44"N	85°55'45"W	7-01-86	112SAND	130	1,200	7.02	12.5	.0
9	43°09'50"N	85°47'26"W	6-25-87	337MRS	303	1,950	7.56	13.5	0

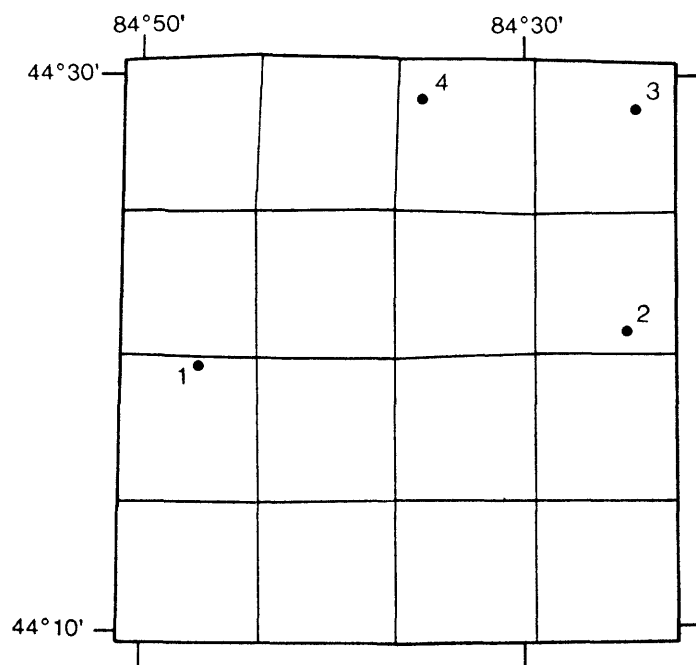
Well number	Calcium, dissolved (mg/L as Ca)	Magnesium, dissolved (mg/L as Mg)	Sodium, dissolved (mg/L as Na)	Potassium, dissolved (mg/L as K)	Alkalinity, field (mg/L as CaCO_3)	Sulfide, total (mg/L as S)	Sulfate, dissolved (mg/L as SO_4)	Chloride, dissolved (mg/L as Cl)	Fluoride, dissolved (mg/L as F)	Bromide, dissolved (mg/L as Br)
1	73	34	10	1.7	332	0.04	25	2.3	0.20	0.027
2	55	19	300	8.6	188	--	20	490	.50	1.7
3	40	15	150	3.4	172	--	85	190	1.1	.54
4	34	12	100	4.0	199	<.5	74	76	.70	.36
5	36	13	100	3.5	232	<.02	64	73	.70	.29
6	39	14	110	3.7	221	<.02	79	79	.60	.32
7	80	24	310	5.7	302	.06	30	580	.80	<.010
8	220	37	38	3.1	208	<.5	530	6.2	.50	.027
9	350	66	75	3.1	150	--	1,200	6.8	.70	.082

Well number	Silica, dissolved (mg/L as SiO_2)	Solids, residue at 180 $^{\circ}\text{C}$, dissolved (mg/L)	Nitrogen, nitrite, dissolved (mg/L as N)	Nitrogen, NO_2+NO_3 , dissolved (mg/L as N)	Nitrogen, ammonia, dissolved (mg/L as N)	Aluminum, dissolved ($\mu\text{g}/\text{L}$ as Al)	Arsenic, dissolved ($\mu\text{g}/\text{L}$ as As)	Barium, dissolved ($\mu\text{g}/\text{L}$ as Ba)	Boron, dissolved ($\mu\text{g}/\text{L}$ as B)	Iron, dissolved ($\mu\text{g}/\text{L}$ as Fe)
1	17	354	--	--	--	<10	7	110	110	1,700
2	9.9	1,040	--	--	--	<10	1	81	910	180
3	12	603	--	--	--	<10	7	39	610	290
4	12	444	<0.010	<0.100	0.390	<10	3	--	610	250
5	12	428	--	--	--	<10	3	37	580	200
6	12	453	--	--	--	20	4	35	610	70
7	11	1,230	--	--	--	<10	3	100	1,000	570
8	18	1,070	--	<.100	.840	<10	2	--	300	1,900
9	15	1,890	--	--	--	<10	<1	<100	580	8,300

Table 40.--Physical and chemical characteristics for ground water in Ottawa County--Continued

Well number	Iron, ferrous, dis- solved ($\mu\text{g/L}$ as Fe)	Lithium, dis- solved ($\mu\text{g/L}$ as Li)	Manga- nese, dis- solved ($\mu\text{g/L}$ as Mn)	Stron- tium, dis- solved ($\mu\text{g/L}$ as Sr)	Zinc, dis- solved ($\mu\text{g/L}$ as Zn)	C-13/ C-12 stable- isotope ratio, (per mil)	H-2/ H-1 stable- isotope ratio, (per mil)	O-18/ O-16 stable- isotope ratio, (per mil)	Carbon, organic, dis- solved (mg/L as C)
1	1,200	16	28	1,700	190	-11.30	-69.0	-10.80	1.5
2	180	75	50	1,800	11	-13.50	-119.0	-16.50	1.1
3	270	35	30	2,800	30	-13.10	-98.1	-14.10	1.4
4	--	23	23	2,300	130	--	-70.5	-10.90	1.7
5	200	22	24	3,400	19	--	--	-10.20	2.8
6	70	21	29	2,600	91	--	--	-11.45	3.5
7	550	40	32	3,800	<10	-15.20	-86.0	-12.40	2.1
8	--	37	29	7,900	22	-16.00	-63.0	-9.70	1.1
9	--	70	110	10	60	-12.60	-78.0	-11.50	1.9

Roscommon County



EXPLANATION

●¹ SAMPLED WELL AND NUMBER

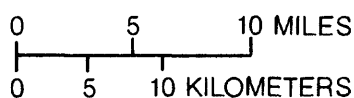


Table 41.--Physical and chemical characteristics for ground water in Roscommon County

[Analyses by U.S. Geological Survey. Geologic unit: 112SAND, sand; 112SDGV, sand and gravel. Units of measure: $\mu\text{S}/\text{cm}$, microsiemens per centimeter at 25 degrees Celsius; $^{\circ}\text{C}$, degrees Celsius; mg/L , milligrams per liter; $\mu\text{g}/\text{L}$, micrograms per liter. --, no analysis made; <, less than. Alkalinity determined by use of the fixed-endpoint titration method on whole-water samples]

Well number	Latitude	Longitude	Date	Geo-logic unit	Depth of well, total (feet)	Specific conductance ($\mu\text{S}/\text{cm}$)	pH (stand-ard units)	Temperature water ($^{\circ}\text{C}$)	Oxygen, dis-solved (mg/L)
1	44°20'08"N	84°47'38"W	7-14-87	112SDGV	253	397	7.70	13.0	0
2	44°21'25"N	84°25'13"W	7-14-87	112SAND	45	181	8.58	10.5	9.7
3	44°29'25"N	84°24'48"W	7-14-87	112SAND	133	566	7.38	12.0	4.0
4	44°29'45"N	84°35'55"W	8-26-86	112SDGV	300	275	7.61	9.5	2.3

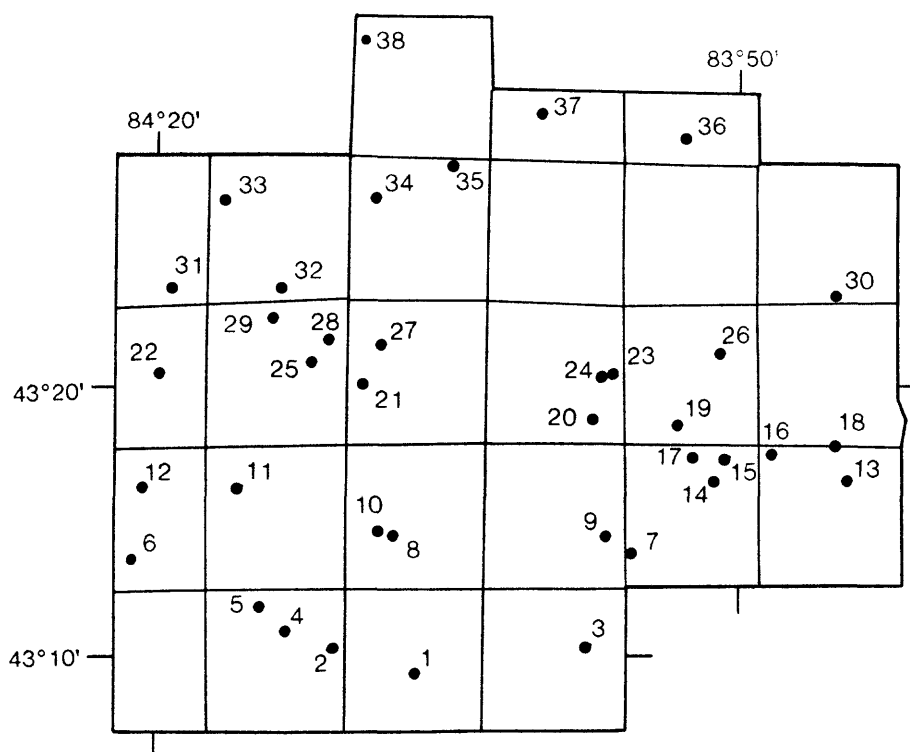
Table 41.--Physical and chemical characteristics for ground water in Roscommon County--Continued

Well number	Calcium, dissolved (mg/L as Ca)	Magnesium, dissolved (mg/L as Mg)	Sodium, dissolved (mg/L as Na)	Potassium, dissolved (mg/L as K)	Alkalinity, field (mg/L as CaCO ₃)	Sulfide, total (mg/L as S)	Sulfate, dissolved (mg/L as SO ₄)	Chloride, dissolved (mg/L as Cl)	Fluoride, dissolved (mg/L as F)	Bromide, dissolved (mg/L as Br)
1	63	17	3.4	0.70	257	0.075	4.6	0.70	<0.10	<0.010
2	26	6.2	3.4	.40	62	--	12	15	<.10	.015
3	86	25	8.4	.70	147	--	17	17	<.10	.12
4	42	12	3.3	.50	150	<.5	9.9	.70	<.10	.013

Well number	Silica, dissolved (mg/L as SiO ₂)	Solids, residue at 180 °C, dissolved (mg/L)	Nitrogen, nitrite, dissolved (mg/L as N)	Nitrogen, NO ₂ +NO ₃ , dissolved (mg/L as N)	Nitrogen, ammonia, dissolved (mg/L as N)	Aluminum, dissolved (μg/L as Al)	Arsenic, dissolved (μg/L as As)	Barium, dissolved (μg/L as Ba)	Boron, dissolved (μg/L as B)	Iron, dissolved (μg/L as Fe)
1	15	225	--	--	--	<10	12	37	<10	3,500
2	7.9	107	--	--	--	<10	<1	9	30	4
3	13	340	--	--	--	<10	<1	32	<10	9
4	12	172	<0.010	<0.100	0.010	<10	<1	--	<10	30

Well number	Iron, ferrous, dissolved (μg/L as Fe)	Lithium, dissolved (μg/L as Li)	Manganese, dissolved (μg/L as Mn)	Strontium, dissolved (μg/L as Sr)	Zinc, dissolved (μg/L as Zn)	C-13/C-12 stable isotope ratio, (per mil)	H-2/H-1 stable isotope ratio, (per mil)	O-18/O-16 stable isotope ratio, (per mil)	Carbon, organic, dissolved (mg/L as C)
1	1,800	8	53	64	120	--	-72.5	-10.70	5.2
2	--	6	1	34	32	-11.60	-70.0	-10.50	1.0
3	--	9	1	66	84	--	-77.0	-11.30	1.2
4	--	5	15	75	9	-11.50	-79.5	-11.70	.5

Saginaw County



EXPLANATION

●¹ SAMPLED WELL AND NUMBER

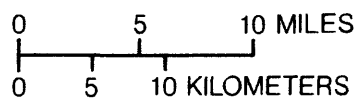


Table 42.--Physical and chemical characteristics for ground water in Saginaw County

[Analyses by U.S. Geological Survey. Geologic unit: 112GRVL, gravel; 112SAND, sand; 112SDGV, sand and gravel; 324SGNW, Saginaw Formation. Units of measure: $\mu\text{S}/\text{cm}$, microsiemens per centimeter at 25 degrees Celsius; $^{\circ}\text{C}$, degrees Celsius; mg/L , milligrams per liter; $\mu\text{g}/\text{L}$, micrograms per liter; Pci/L , picocuries per liter. --, no analysis made; <, less than. Alkalinity determined by use of the fixed-endpoint titration method on whole-water samples]

Well number	Latitude	Longitude	Date	Geo-logic unit	Depth of well, total (feet)	Specific conductance ($\mu\text{S}/\text{cm}$)	pH (standard units)	Temperature water ($^{\circ}\text{C}$)	Oxygen, dissolved (mg/L)
1	43°10'30"N	84°07'01"W	7-02-86	324SGNW	375	1,340	7.60	11.5	2.1
2	43°11'25"N	84°11'18"W	6-30-86	324SGNW	200	670	7.67	11.0	1.8

Table 42.--Physical and chemical characteristics for ground water in Saginaw County--Continued

Well number	Latitude	Longitude	Date	Geologic unit	Depth of well, total (feet)	Specific conductance ($\mu\text{S}/\text{cm}$)	pH (standard units)	Temperature water ($^{\circ}\text{C}$)	Oxygen, dissolved (mg/L)
3	43°11'30"N	83°58'15"W	6-30-86	324SGNW	145	578	7.40	11.0	1.1
4	43°12'01"N	84°13'43"W	12-05-87	324SGNW	210	2,190	--	--	--
5	43°12'52"N	84°15'06"W	6-25-86	112SAND	75	1,790	7.54	11.5	1.6
6	43°14'37"N	84°21'40"W	7-07-86	112SDGV	58	509	7.68	10.5	1.3
7	43°14'57"N	83°55'59"W	7-02-86	324SGNW	140	543	7.74	12.0	4.1
8	43°15'32"N	84°08'17"W	12-05-87	112SAND	51	1,320	--	--	--
9	43°15'35"N	83°57'17"W	12-05-87	324SGNW	160	6,020	--	--	--
10	43°15'42"N	84°09'01"W	6-30-86	324SGNW	175	1,520	7.65	11.5	1.2
11	43°17'14"N	84°16'24"W	7-07-86	324SGNW	144	2,120	7.25	11.5	1.3
12	43°17'14"N	84°21'08"W	7-07-86	324SGNW	247	1,250	7.23	10.0	1.2
13	43°17'37"N	83°44'58"W	7-16-86	324SGNW	230	2,640	7.23	11.0	1.4
14	43°17'37"N	83°51'41"W	7-02-86	112SDGV	53	12,000	7.50	12.5	.6
15	43°18'22"N	83°51'11"W	7-02-86	324SGNW	107	9,450	7.38	11.5	1.4
16	43°18'23"N	83°48'42"W	7-16-86	112GRVL	70	1,820	7.29	14.5	1.3
17	43°18'27"N	83°52'52"W	12-05-87	324SGNW	90	510	--	--	--
18	43°18'51"N	83°45'26"W	7-16-86	324SGNW	70	740	7.35	11.0	1.5
19	43°19'39"N	83°53'42"W	7-17-86	324SGNW	90	1,060	7.74	12.0	1.7
20	43°19'45"N	84°01'08"W	7-09-86	112SDGV	64	1,130	6.95	12.5	1.6
21	43°21'03"N	84°09'56"W	7-07-86	324SGNW	156	2,610	8.01	13.5	6.2
22	43°21'27"N	84°20'26"W	7-10-86	324SGNW	260	729	7.60	10.5	1.6
23	43°21'30"N	83°57'00"W	5-20-88	112SDGV	114	2,660	8.14	13.0	0
24	43°21'30"N	83°57'30"W	12-05-87	112SDGV	114	2,630	--	--	--
25	43°21'50"N	84°12'34"W	6-23-88	324SGNW	525	3,390	7.61	12.5	0
26	43°22'13"N	83°51'35"W	11-19-87	112SAND	123	15,500	--	--	--
27	43°22'30"N	84°09'05"W	12-04-87	324SGNW	365	1,450	--	--	--
28	43°22'40"N	84°11'40"W	7-09-86	324SGNW	212	5,550	7.76	11.5	1.1
29	43°23'26"N	84°14'36"W	7-09-86	112SDGV	71	505	7.80	11.0	1.3
30	43°24'25"N	83°45'31"W	7-16-86	324SGNW	135	2,790	7.47	11.0	1.3
31	43°24'31"N	84°19'48"W	7-10-86	324SGNW	290	673	7.50	13.0	2.4
32	43°24'37"N	84°14'08"W	9-08-86	112SDGV	190	637	7.64	10.5	.9
33	43°27'46"N	84°17'10"W	7-14-86	324SGNW	307	1,110	8.15	11.5	2.3
34	43°27'56"N	84°09'20"W	7-14-86	112SAND	69	748	7.90	12.5	2.1
35	43°29'06"N	84°05'22"W	6-23-88	324SGNW	420	18,300	6.99	13.0	.1
36	43°30'14"N	83°53'17"W	7-17-86	324SGNW	230	4,210	6.73	12.0	3.7
37	43°31'05"N	84°00'50"W	7-14-86	324SGNW	226	5,630	7.78	11.0	2.0
38	43°33'13"N	84°09'30"W	9-08-86	112SDGV	56	1,120	7.96	12.5	1.0

Table 42.--Physical and chemical characteristics for ground water in Saginaw County--Continued

Well number	Calcium, dissolved (mg/L as Ca)	Magnesium, dissolved (mg/L as Mg)	Sodium, dissolved (mg/L as Na)	Potassium, dissolved (mg/L as K)	Alkalinity, field (mg/L as CaCO ₃)	Sulfide, total (mg/L as S)	Sulfate, dissolved (mg/L as SO ₄)	Chloride, dissolved (mg/L as Cl)	Fluoride, dissolved (mg/L as F)	Bromide, dissolved (mg/L as Br)
1	36	10	210	3.2	341	<0.5	74	180	0.50	0.50
2	34	8.2	110	3.3	315	<.5	23	43	.50	.20
3	63	23	32	2.2	334	<.5	4.2	11	.50	.033
4	--	--	--	--	--	--	--	--	--	--
5	100	63	290	2.5	184	<.5	160	560	.50	2.0
6	49	13	44	1.4	287	<.5	57	9.3	.80	.038
7	34	10	62	2.1	246	<.5	8.0	57	.80	.11
8	--	--	--	--	--	--	--	--	--	--
9	--	--	--	--	--	--	--	--	--	--
10	70	12	190	4.0	270	<.5	84	280	.60	.86
11	160	44	280	4.0	267	<.5	380	440	.50	.53
12	180	29	61	1.6	201	<.5	480	21	.50	.063
13	100	23	470	4.4	309	<.5	170	670	1.0	1.3
14	320	100	2,100	8.8	104	<.5	420	3,800	.60	7.1
15	210	59	1,600	9.1	185	<.5	590	2,700	.60	5.0
16	87	18	280	2.6	392	<.5	63	380	.70	.38
17	--	--	--	--	--	--	--	--	--	--
18	78	31	39	2.2	312	<.5	62	37	.50	.068
19	25	7.3	180	1.7	247	<.5	33	210	2.0	.37
20	--	--	--	--	492	--	--	--	--	--
21	18	5.0	640	7.5	312	<.5	260	660	.80	1.1
22	59	24	67	1.8	268	<.5	82	67	.60	.11
23	160	49	290	2.5	143	<.02	110	750	.40	1.7
24	--	--	--	--	--	--	--	--	--	--
25	120	32	570	5.7	215	.8	310	710	.60	1.2
26	--	--	--	--	--	--	--	--	--	--
27	--	--	--	--	--	--	--	--	--	--
28	46	18	1,600	13	288	<.5	260	2,200	1.0	2.8
29	55	16	31	1.8	241	<.5	49	13	.60	<.010
30	130	30	660	5.7	368	<.5	730	610	.80	1.2
31	60	23	56	1.6	281	<.5	77	49	.40	.091
32	48	18	67	2.3	224	<.5	70	42	.60	.081
33	16	2.3	220	3.6	231	<.5	49	220	.50	.27
34	37	25	94	1.9	234	<.5	53	130	.70	.16
35	900	110	3,400	20	186	<.02	1,700	5,800	.30	9.1
36	64	24	880	13	295	<.5	15	1,400	.90	2.6

Table 42.--Physical and chemical characteristics for ground water in Saginaw County--Continued

Well number	Calcium, dissolved (mg/L as Ca)	Magnesium, dissolved (mg/L as Mg)	Sodium, dissolved (mg/L as Na)	Potassium, dissolved (mg/L as K)	Alkalinity, field (mg/L as CaCO ₃)	Sulfide, total (mg/L as S)	Sulfate, dissolved (mg/L as SO ₄)	Chloride, dissolved (mg/L as Cl)	Fluoride, dissolved (mg/L as F)	Bromide, dissolved (mg/L as Br)
37	76	40	1,600	8.8	279	<0.5	25	2,400	0.50	3.9
38	--	--	--	--	285	--	--	--	--	--

Well number	Silica, dissolved (mg/L as SiO ₂)	Solids, residue at 180 °C, dissolved (mg/L)	Nitrogen, NO ₂ +NO ₃ , dissolved (mg/L as N)	Nitrogen, ammonia, dissolved (mg/L as N)	Aluminum, dissolved (μg/L as Al)	Arsenic, dissolved (μg/L as As)	Barium, dissolved (μg/L as Ba)	Boron, dissolved (μg/L as B)	Iron, dissolved (μg/L as Fe)	Iron, ferrous, dissolved (μg/L as Fe)
1	9.2	695	<0.100	0.380	<10	<1	--	850	140	--
2	8.9	416	<.100	.310	<10	<1	--	860	370	--
3	12	327	<.100	.670	<10	<1	--	220	230	--
4	--	--	--	--	--	--	--	--	--	--
5	13	1,300	<.100	.830	<10	8	--	420	900	--
6	14	312	<.100	.440	<10	5	--	180	480	--
7	9.9	298	<.100	1.30	<10	<1	--	400	110	--
8	--	--	--	--	--	--	--	--	--	--
9	--	--	--	--	--	--	--	--	--	--
10	8.8	777	<.100	.680	<10	2	--	670	480	--
11	10	1,500	<.100	.570	<10	<1	--	590	740	--
12	14	959	<.100	.420	10	<1	--	80	960	--
13	6.6	1,600	<.100	.570	<10	<1	--	850	590	--
14	12	7,230	<.100	3.40	10	11	--	1,100	2,400	--
15	9.5	5,230	<.100	2.60	<10	4	--	1,600	1,100	--
16	11	1,060	.100	.360	<10	2	--	330	870	--
17	--	--	--	--	--	--	--	--	--	--
18	18	454	<.100	.760	<10	5	--	160	1,400	--
19	11	579	<.100	.360	<10	18	--	580	120	--
20	--	--	--	--	--	--	--	--	--	--
21	6.3	1,630	<.100	.580	<10	<1	--	2,200	30	--
22	14	448	<.100	.460	<10	6	--	130	570	--
23	14	1,630	--	--	20	12	100	720	1,200	1,100
24	--	--	--	--	--	--	--	--	--	--
25	11	2,020	--	--	10	1	<100	500	3,900	2,800
26	--	--	--	--	--	--	--	--	--	--
27	--	--	--	--	--	--	--	--	--	--
28	6.8	3,870	<.100	.980	<10	<1	--	4,100	320	--

Table 42.--Physical and chemical characteristics for ground water in Saginaw County--Continued

Well number	Silica, dissolved (mg/L as SiO ₂)	Solids, residue at 180 °C, dissolved (mg/L)	Nitrogen, NO ₂ +NO ₃ , dissolved (mg/L as N)	Nitrogen, ammonia, dissolved (mg/L as N)	Aluminum, dissolved (μg/L as Al)	Arsenic, dissolved (μg/L as As)	Barium, dissolved (μg/L as Ba)	Boron, dissolved (μg/L as B)	Iron, dissolved (μg/L as Fe)	Iron, ferrous, dissolved (μg/L as Fe)
29	17	313	<0.100	0.480	<10	4	--	130	520	--
30	6.4	2,370	<.100	1.10	<10	<1	--	3,900	280	--
31	14	411	<.100	.150	<10	3	--	80	290	--
32	14	460	<.100	.310	<10	5	--	230	330	--
33	6.9	641	<.100	.360	<10	<1	--	1,700	66	--
34	12	448	<.100	.520	<10	10	--	240	280	--
35	6.8	12,600	--	--	<10	<1	<100	1,400	5,600	3,200
36	6.6	2,530	<.100	2.60	<10	<1	--	2,300	260	--
37	9.9	4,210	<.100	2.80	<10	<1	--	860	380	--
38	--	--	--	--	--	--	--	--	--	--

Well number	Lithium, dissolved (μg/L as Li)	Manganese, dissolved (μg/L as Mn)	Strontium, dissolved (μg/L as Sr)	Zinc, dissolved (μg/L as Zn)	Tritium, total (pCi/L)	C-13/C-12 stable isotope ratio, (per mil)	Carbon-14 (percent modern)	H-2/H-1 stable isotope ratio, (per mil)	O-18/O-16 stable isotope ratio, (per mil)	S-34/S-32 stable isotope ratio, (per mil)
1	45	9	1,200	8	--	--	--	-62.0	-9.20	--
2	42	9	1,200	49	--	--	--	-60.0	-9.10	--
3	28	12	870	110	--	--	--	-58.5	-8.80	--
4	--	--	--	--	--	--	--	-72.0	-10.40	--
5	30	20	2,900	110	--	-13.40	--	-76.0	-11.10	--
6	13	19	740	44	--	-15.40	--	-66.5	-10.00	--
7	26	17	630	15	--	--	--	-62.5	-9.20	--
8	--	--	--	--	--	--	--	-65.0	-9.50	--
9	--	--	--	--	--	--	--	-86.5	-12.50	--
10	42	12	1,200	24	--	--	--	-65.0	-9.70	--
11	<10	50	1,400	50	--	--	--	-94.0	-13.40	--
12	32	24	800	380	--	-13.10	--	-67.5	-10.00	--
13	50	30	5,500	50	--	--	--	-111.0	-15.40	--
14	90	120	9,200	120	--	-14.30	--	-82.5	-11.90	--
15	110	80	4,900	190	--	-14.80	--	-89.0	-12.70	--
16	22	120	970	46	--	--	--	-62.5	-9.30	--
17	--	--	--	--	--	--	--	-63.0	-9.20	--
18	18	23	1,400	36	--	--	--	-66.5	-9.80	--
19	17	11	690	62	--	--	--	-63.0	-9.30	--
20	--	--	--	--	--	--	--	-60.5	-8.80	--

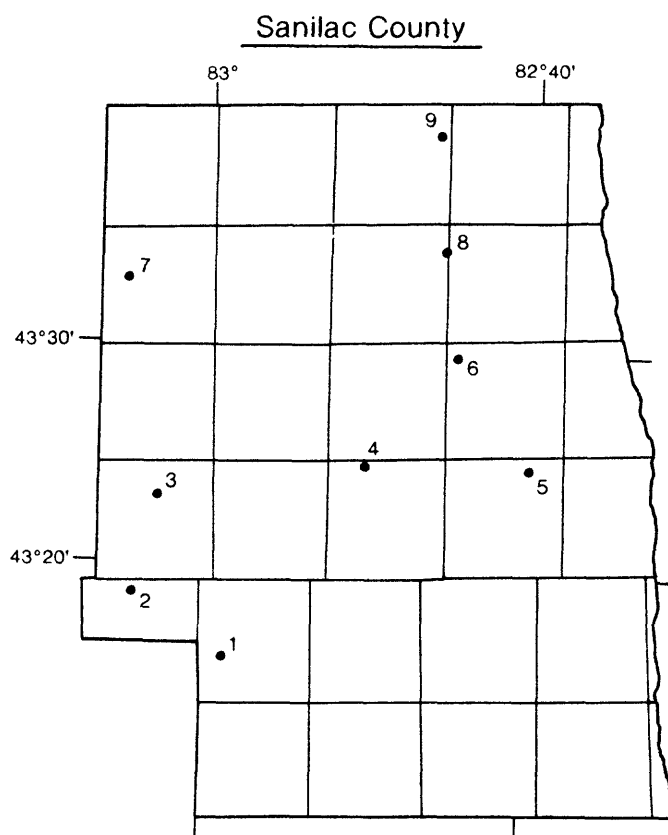
Table 42.--Physical and chemical characteristics for ground water in Saginaw County--Continued

Well number	Lithium, dissolved (µg/L as Li)	Manganese, dissolved (µg/L as Mn)	Strontium, dissolved (µg/L as Sr)	Zinc, dissolved (µg/L as Zn)	Tritium, total (pCi/L)	C-13/C-12 stable-isotope ratio, (per mil)	Carbon-14 (percent modern)	H-2/H-1 stable-isotope ratio, (per mil)	O-18/O-16 stable-isotope ratio, (per mil)	S-34/S-32 stable-isotope ratio, (per mil)
21	70	20	270	70	--	--	--	-96.0	-13.60	--
22	17	10	650	310	--	--	--	-65.0	-9.70	--
23	40	37	2,100	470	<2.5	-17.20	3.1	--	--	33.60
24	--	--	--	--	--	--	--	-95.0	-13.40	--
25	60	70	1,600	20	--	--	--	-88.0	-12.60	--
26	--	--	--	--	--	--	--	-83.9	-11.90	--
27	--	--	--	--	--	--	--	-79.0	-11.40	--
28	150	20	900	130	--	-7.90	--	-96.5	-13.90	--
29	14	20	980	330	--	-14.70	--	-62.0	-9.30	--
30	90	50	3,100	30	--	--	--	-105.0	-15.00	--
31	21	14	260	210	--	--	--	-65.5	-10.00	--
32	21	13	530	7	--	--	--	-66.9	-10.00	--
33	50	8	610	68	--	-13.60	--	-91.5	-13.00	--
34	9	8	1,000	32	--	--	--	-71.0	-10.70	--
35	260	270	21,000	300	--	--	--	-63.5	-9.70	--
36	70	30	1,700	20	--	--	--	-66.5	-9.80	--
37	60	20	1,800	160	--	--	--	-111.0	-15.70	--
38	--	--	--	--	--	--	--	-65.9	-9.80	--

Well number	Carbon, organic, dissolved (mg/L as C)
1	1.1
2	.6
3	1.5
4	--
5	1.6
6	2.2
7	1.8
8	--
9	--
10	1.2
11	1.1
12	1.7

Table 42.--Physical and chemical characteristics for ground water in Saginaw County--Continued

Well number	Carbon, organic, dis- solved (mg/L as C)
13	1.0
14	0.3
15	.6
16	6.3
17	--
18	1.9
19	3.4
20	--
21	.3
22	1.8
23	2.1
24	--
25	2.0
26	--
27	--
28	.2
29	5.0
30	1.8
31	1.5
32	1.5
33	.1
34	2.5
35	.6
36	.3
37	2.1
38	--



EXPLANATION

●¹ SAMPLED WELL AND NUMBER

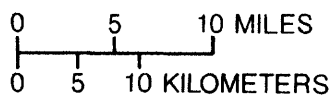


Table 43.--Physical and chemical characteristics for ground water in Sanilac County

[Analyses by U.S. Geological Survey. Geologic unit: 112SAND, sand; 112SDGV, sand and gravel; 337CLDR, Coldwater Shale; 337MRS�, Marshall Sandstone. Units of measure: $\mu\text{S}/\text{cm}$, microsiemens per centimeter at 25 degrees Celsius; $^{\circ}\text{C}$, degrees Celsius; mg/L , milligrams per liter; $\mu\text{g}/\text{L}$, micrograms per liter. --, no analysis made; <, less than. Alkalinity determined by use of the fixed-endpoint titration method on whole-water samples]

Well number	Latitude	Longitude	Date	Geologic unit	Depth of well, total (feet)	Specific conductance ($\mu\text{S}/\text{cm}$)	pH (standard units)	Temperature water ($^{\circ}\text{C}$)	Oxygen, dissolved (mg/L)
1	43°17'05"N	82°58'56"W	7-28-88	337CLDR	347	1,980	7.33	13.0	0.0
2	43°19'50"N	83°04'37"W	8-11-86	337MRS�	263	766	7.40	10.5	1.0

Table 43.--Physical and chemical characteristics for ground water in Sanilac County--Continued

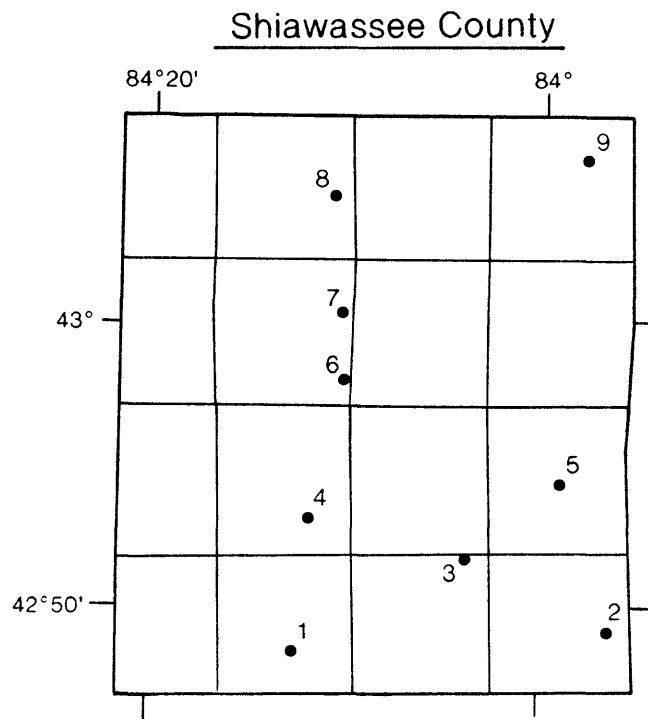
Well number	Latitude	Longitude	Date	Geo-logic unit	Depth of well, total (feet)	Specific conductance ($\mu\text{S}/\text{cm}$)	pH (standard units)	Temperature water ($^{\circ}\text{C}$)	Oxygen, dissolved (mg/L)
3	43°24'05"N	83°03'12"W	6-11-87	337MRS	220	616	7.67	11.0	0.2
4	43°25'34"N	82°50'32"W	6-11-87	337MRS	168	1,080	7.38	11.0	.2
5	43°25'35"N	82°40'20"W	6-11-87	112SDGV	150	648	7.42	11.5	0
6	43°30'35"N	82°45'00"W	6-10-87	112SAND	21	548	7.38	15.5	.7
7	43°33'37"N	83°05'28"W	6-10-87	337MRS	198	525	7.52	11.0	.3
8	43°35'12"N	82°46'00"W	6-10-87	337MRS	135	900	7.67	9.0	.3
9	43°40'15"N	82°46'30"W	6-10-87	337MRS	145	532	7.80	10.0	.3

Well number	Calcium, dissolved (mg/L as Ca)	Magnesium, dissolved (mg/L as Mg)	Sodium, dissolved (mg/L as Na)	Potassium, dissolved (mg/L as K)	Alkalinity, field (mg/L as CaCO_3)	Sulfide, total (mg/L as S)	Sulfate, dissolved (mg/L as SO_4)	Chloride, dissolved (mg/L as Cl)	Fluoride, dissolved (mg/L as F)	Bromide, dissolved (mg/L as Br)
1	140	17	330	3.5	173	<0.02	300	500	0.60	0.41
2	49	20	82	2.3	279	<.5	28	66	1.0	.041
3	46	17	67	2.9	212	--	55	60	1.7	.035
4	86	22	120	2.5	282	--	84	160	.70	.19
5	89	28	20	1.5	270	<.02	46	44	.50	.052
6	82	21	7.8	3.7	210	--	71	28	.20	.052
7	54	26	27	2.6	274	--	26	4.4	1.0	.019
8	57	13	120	2.7	238	--	43	140	.70	.46
9	42	16	53	2.3	250	--	17	23	1.3	.052

Well number	Silica, dissolved (mg/L as SiO_2)	Solids, residue at 180 $^{\circ}\text{C}$, dissolved (mg/L)	Nitrogen, NO_2+NO_3 , dissolved (mg/L as N)	Nitrogen, ammonia, dissolved (mg/L as N)	Aluminum, dissolved ($\mu\text{g}/\text{L}$ as Al)	Arsenic, dissolved ($\mu\text{g}/\text{L}$ as As)	Barium, dissolved ($\mu\text{g}/\text{L}$ as Ba)	Boron, dissolved ($\mu\text{g}/\text{L}$ as B)	Iron, dissolved ($\mu\text{g}/\text{L}$ as Fe)	Iron, ferrous, dissolved ($\mu\text{g}/\text{L}$ as Fe)
1	7.9	1,440	--	--	20	3	<100	1,500	450	--
2	8.3	398	<0.100	0.130	--	<1	--	720	110	--
3	7.6	377	--	--	<10	<1	34	3,100	230	230
4	10	640	--	--	<10	2	55	520	430	400
5	16	424	--	--	<10	13	260	50	1,400	1,100
6	4.5	377	--	--	<10	<1	92	50	38	<20
7	13	304	--	--	<10	18	110	370	200	190
8	8.2	520	--	--	<10	<1	57	570	460	440
9	12	300	--	--	<10	11	110	360	240	220

Table 43.--Physical and chemical characteristics for ground water in Sanilac County--Continued

Well number	Lithium, dis- solved ($\mu\text{g/L}$ as Li)	Manga- nese, dis- solved ($\mu\text{g/L}$ as Mn)	Stron- tium, dis- solved ($\mu\text{g/L}$ as Sr)	Zinc, dis- solved ($\mu\text{g/L}$ as Zn)	C-13/ C-12 stable- isotope ratio, (per mil)	H-2/ H-1 stable- isotope ratio, (per mil)	O-18/ O-16 stable- isotope ratio, (per mil)	Carbon, organic, dis- solved (mg/L as C)
1	40	77	2,500	630	--	--	-15.15	--
2	17	10	780	8	--	-62.5	-9.70	0.9
3	27	8	670	28	--	-76.5	-11.20	1.5
4	31	19	1,700	9	-13.90	-65.5	-9.80	1.7
5	17	56	320	12	--	-69.0	-10.40	2.5
6	14	200	200	16	--	-60.0	-8.60	2.8
7	26	62	1,200	12	--	-63.0	-9.60	1.5
8	24	24	3,400	6	--	-68.1	-10.50	1.3
9	21	44	890	14	--	-66.5	-10.10	1.7



EXPLANATION

●¹ SAMPLED WELL AND NUMBER

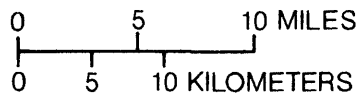


Table 44.--Physical and chemical characteristics for ground water in Shiawassee County

[Analyses by U.S. Geological Survey. Geologic unit: 112SDGV, sand and gravel; 324SGNW, Saginaw Formation; 337MRSL, Marshall Sandstone. Units of measure: $\mu\text{S}/\text{cm}$, microsiemens per centimeter at 25 degrees Celsius; $^{\circ}\text{C}$, degrees Celsius; mg/L , milligrams per liter; $\mu\text{g}/\text{L}$, micrograms per liter. --, no analysis made; <, less than. Alkalinity determined by use of the fixed-endpoint titration method on whole-water samples]

Well number	Latitude	Longitude	Date	Geologic unit	Depth of well, total (feet)	Specific conductance ($\mu\text{S}/\text{cm}$)	pH (standard units)	Temperature water ($^{\circ}\text{C}$)	Oxygen, dissolved (mg/L)
1	42°48'47"N	84°12'53"W	5-05-87	112SDGV	135	764	7.04	10.5	0
2	42°49'36"N	83°56'43"W	5-05-87	337MRSL	175	1,090	7.48	11.0	.3

Table 44.--Physical and chemical characteristics for ground water in Shiawassee County--Continued

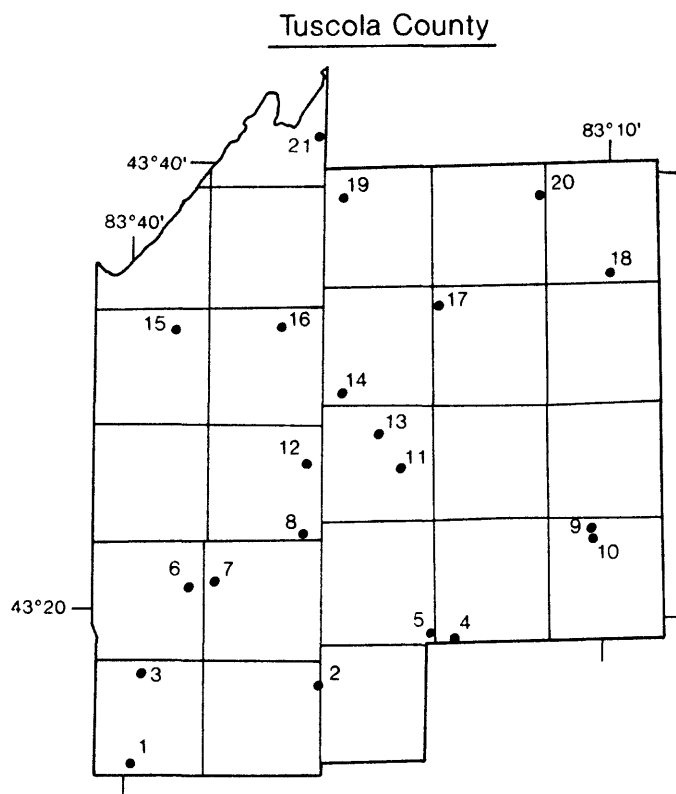
Well number	Latitude	Longitude	Date	Geologic unit	Depth of well, total (feet)	Specific conductance ($\mu\text{S}/\text{cm}$)	pH (standard units)	Temperature water ($^{\circ}\text{C}$)	Oxygen, dissolved (mg/L)
3	42°52'12"N	84°04'05"W	5-05-87	112SDGV	96	660	7.63	10.5	0.3
4	42°53'38"N	84°12'15"W	7-07-87	112SDGV	62	781	7.30	12.5	.2
5	42°55'02"N	83°59'18"W	7-17-86	112SDGV	56	1,210	7.07	12.0	.6
6	42°58'42"N	84°10'30"W	7-17-86	112SDGV	145	788	7.27	11.5	.9
7	43°01'09"N	84°10'39"W	7-17-86	324SGNW	165	837	7.52	13.0	1.5
8	43°05'29"N	84°11'10"W	6-15-88	324SGNW	402	3,200	7.94	14.0	0
9	43°06'57"N	83°58'07"W	5-07-87	324SGNW	75	1,620	7.46	12.0	.7

Well number	Calcium, dissolved (mg/L as Ca)	Magnesium, dissolved (mg/L as Mg)	Sodium, dissolved (mg/L as Na)	Potassium, dissolved (mg/L as K)	Alkalinity, field (mg/L as CaCO_3)	Sulfide, total (mg/L as S)	Sulfate, dissolved (mg/L as SO_4)	Chloride, dissolved (mg/L as Cl)	Fluoride, dissolved (mg/L as F)	Bromide, dissolved (mg/L as Br)
1	110	34	11	2.8	298	--	120	22	0.20	0.043
2	73	34	96	2.1	308	0.05	34	150	8.3	.44
3	65	29	27	1.7	326	<.02	16	39	.70	.091
4	110	38	14	1.1	337	.02	63	39	.30	.053
5	140	56	50	3.2	400	<.5	170	100	.70	.14
6	110	36	15	2.3	330	<.5	110	27	.40	.065
7	81	27	60	3.4	292	<.5	48	92	.50	.29
8	50	15	540	4.6	339	.02	150	680	1.1	2.4
9	96	46	160	3.3	307	--	170	240	.80	.38

Well number	Silica, dissolved (mg/L as SiO_2)	Solids, residue at 180 $^{\circ}\text{C}$, dissolved (mg/L)	Nitrogen, NO_2+NO_3 , dissolved (mg/L as N)	Nitrogen, ammonia, dissolved (mg/L as N)	Aluminum, dissolved ($\mu\text{g}/\text{L}$ as Al)	Arsenic, dissolved ($\mu\text{g}/\text{L}$ as As)	Barium, dissolved ($\mu\text{g}/\text{L}$ as Ba)	Boron, dissolved ($\mu\text{g}/\text{L}$ as B)	Iron, dissolved ($\mu\text{g}/\text{L}$ as Fe)	Iron, ferrous, dissolved ($\mu\text{g}/\text{L}$ as Fe)
1	15	477	--	--	<10	5	120	30	1,300	1,200
2	17	574	--	--	10	27	220	150	600	600
3	19	356	--	--	<10	27	170	90	1,600	1,200
4	12	496	--	--	10	<1	54	20	140	--
5	16	834	<0.100	0.310	<10	17	--	210	3,100	--
6	15	539	<.100	.150	<10	2	--	90	2,000	--
7	12	509	<.100	.310	<10	3	--	1,000	2,600	--
8	7.7	1,630	--	--	<10	<1	<100	3,100	270	210
9	18	930	--	--	<10	16	51	460	1,400	1,200

Table 44.--Physical and chemical characteristics for ground water in Shiawassee County--Continued

Well number	Lithium dis- solved ($\mu\text{g/L}$ as Li)	Manga- nese, dis- solved ($\mu\text{g/L}$ as Mn)	Stron- tium, dis- solved ($\mu\text{g/L}$ as Sr)	Zinc, dis- solved ($\mu\text{g/L}$ as Zn)	C-13/ C-12 stable- isotope ratio, (per mil)	H-2/ H-1 stable- isotope ratio, (per mil)	O-18/ O-16 stable- isotope ratio, (per mil)	Carbon, organic, dis- solved (mg/L as C)
1	11	83	350	12	--	-66.5	-10.00	2.4
2	14	11	1,800	7	--	-62.0	-9.30	2.1
3	9	14	1,000	8	--	-65.0	-9.60	2.4
4	12	150	82	360	--	-70.0	-10.60	1.0
5	25	180	800	13	-12.60	-62.0	-9.50	3.0
6	15	80	250	12	--	-67.5	-10.00	1.7
7	40	46	1,800	14	--	-65.0	-9.90	1.2
8	80	22	1,700	10	--	-72.0	-10.75	.7
9	29	23	1,500	23	-13.70	-64.5	-9.60	1.9



EXPLANATION

●¹ SAMPLED WELL AND NUMBER

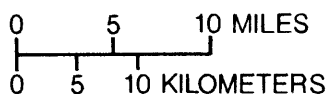


Table 45.--Physical and chemical characteristics for ground water in Tuscola County

[Analyses by U.S. Geological Survey. Geologic unit: 112SDGV, sand and gravel; 324PARM, Parma Sandstone; 324SGNW, Saginaw Formation; 333BPRT, Bayport Limestone; 333MCGN, Michigan Formation; 337MRSL, Marshall Sandstone. Units of measure: $\mu\text{S}/\text{cm}$, microsiemens per centimeter at 25 degrees Celsius; $^{\circ}\text{C}$, degrees Celsius; mg/L , milligrams per liter; $\mu\text{g}/\text{L}$, micrograms per liter. --, no analysis made; <, less than. Alkalinity determined by use of the fixed-endpoint titration method on whole-water samples]

Well number	Latitude	Longitude	Date	Geologic unit	Depth of well, total (feet)	Specific conductance ($\mu\text{S}/\text{cm}$)	pH (standard units)	Temperature water ($^{\circ}\text{C}$)	Oxygen, dissolved (mg/L)
1	43°14'23"N	83°39'42"W	6-23-88	324SGNW	348	652	7.79	12.5	0.5
2	43°17'51"N	83°28'10"W	8-11-86	324SGNW	162	455	7.33	10.5	.6

Table 45.--Physical and chemical characteristics for ground water in Tuscola County--Continued

Well number	Latitude	Longitude	Date	Geo-logic unit	Depth of well, total (feet)	Specific conductance ($\mu\text{S}/\text{cm}$)	pH (standard units)	Temperature water ($^{\circ}\text{C}$)	Oxygen, dissolved (mg/L)
3	43°18'23"N	83°39'08"W	8-14-86	324SGNW	127	336	7.49	10.5	0.6
4	43°19'23"N	83°19'40"W	6-22-88	324SGNW	466	510	7.56	12.0	0
5	43°20'17"N	83°21'13"W	8-13-86	333MCGN	332	370	7.30	10.0	.1
6	43°22'08"N	83°36'19"W	8-28-86	324SGNW	160	426	8.00	11.5	1.0
7	43°22'29"N	83°34'38"W	8-07-86	324SGNW	236	651	7.34	10.5	1.4
8	43°24'33"N	83°29'25"W	8-13-86	112SDGV	74	262	7.37	10.5	1.3
9	43°24'34"N	83°11'08"W	6-11-87	337MRSL	110	482	7.53	12.0	.1
10	43°24'36"N	83°11'08"W	6-11-87	337MRSL	191	492	7.50	11.0	.1
11	43°27'24"N	83°23'12"W	8-11-86	112SDGV	63	275	7.87	11.0	1.1
12	43°27'33"N	83°29'03"W	8-13-86	333MCGN	416	449	8.50	11.0	.3
13	43°28'57"N	83°24'35"W	8-11-86	112SDGV	215	415	7.60	10.5	.3
14	43°30'42"N	83°26'56"W	8-28-86	333MCGN	240	488	7.71	10.5	2.9
15	43°33'25"N	83°37'21"W	8-14-86	324SGNW	170	6,600	7.70	11.0	.3
16	43°33'36"N	83°30'49"W	8-14-86	333MCGN	365	2,050	7.84	11.5	.4
17	43°34'37"N	83°21'00"W	6-22-88	324SGNW	460	5,150	7.43	13.0	0
18	43°36'08"N	83°10'10"W	6-04-87	337MRSL	240	600	7.58	15.5	.2
19	43°39'13"N	83°27'01"W	8-18-86	324PARM	180	803	7.62	10.5	1.1
20	43°39'30"N	83°14'43"W	6-08-87	337MRSL	185	446	7.70	12.0	.1
21	43°41'56"N	83°28'20"W	11-12-87	333BPRT	175	1,610	--	17.0	--

Well number	Calcium, dissolved (mg/L as Ca)	Magnesium, dissolved (mg/L as Mg)	Sodium, dissolved (mg/L as Na)	Potassium, dissolved (mg/L as K)	Alkalinity, field (mg/L as CaCO_3)	Sulfide, total (mg/L as S)	Sulfate, dissolved (mg/L as SO_4)	Chloride, dissolved (mg/L as Cl)	Fluoride, dissolved (mg/L as F)	Bromide, dissolved (mg/L as Br)
1	17	4.4	170	2.1	352	<0.02	18	54	1.1	0.20
2	71	27	5.0	1.2	335	<.5	13	1.3	.50	.020
3	50	13	17	2.2	277	<.5	2.4	3.2	.60	<.010
4	60	14	41	2.9	294	.07	24	6.2	.90	.022
5	87	34	6.1	1.5	348	<.5	54	9.4	.80	.023
6	30	9.9	88	1.7	253	<.5	13	41	1.2	.094
7	54	20	65	2.4	291	<.5	48	60	.90	.12
8	--	--	--	--	301	1.2	--	--	--	--
9	52	23	29	2.0	290	<.02	24	2.9	1.3	.012
10	54	26	24	1.9	268	.03	22	2.9	.90	<.010
11	38	15	24	1.6	263	<.5	6.6	1.1	1.1	<.010

Table 45.--Physical and chemical characteristics for ground water in Tuscola County--Continued

Well number	Calcium, dis-solved (mg/L as Ca)	Magne-sium, dis-solved (mg/L as Mg)	Sodium, dis-solved (mg/L as Na)	Potas-sium, dis-solved (mg/L as K)	Alka-linity, field (mg/L as CaCO ₃)	Sulfide, total (mg/L as S)	Sulfate, dis-solved (mg/L as SO ₄)	Chlo-ride, dis-solved (mg/L as Cl)	Fluo-ride, dis-solved (mg/L as F)	Bromide, dis-solved (mg/L as Br)
12	9.3	3.9	120	1.3	267	<0.5	16	3.0	2.7	<0.010
13	78	26	44	2.2	279	<.5	170	7.2	1.1	.023
14	41	20	57	2.4	193	<.5	120	9.0	1.3	.018
15	47	14	1,700	9.4	358	<.5	170	2,600	.70	3.8
16	36	10	440	3.7	214	<.5	450	300	1.4	.56
17	300	30	800	5.7	213	.05	810	1,200	1.1	2.0
18	75	29	12	1.8	360	.04	34	8.1	.80	.030
19	60	14	86	3.4	199	<.5	210	40	1.2	.13
20	45	17	31	2.0	220	--	19	16	1.0	.016
21	--	--	--	--	--	--	--	--	--	--

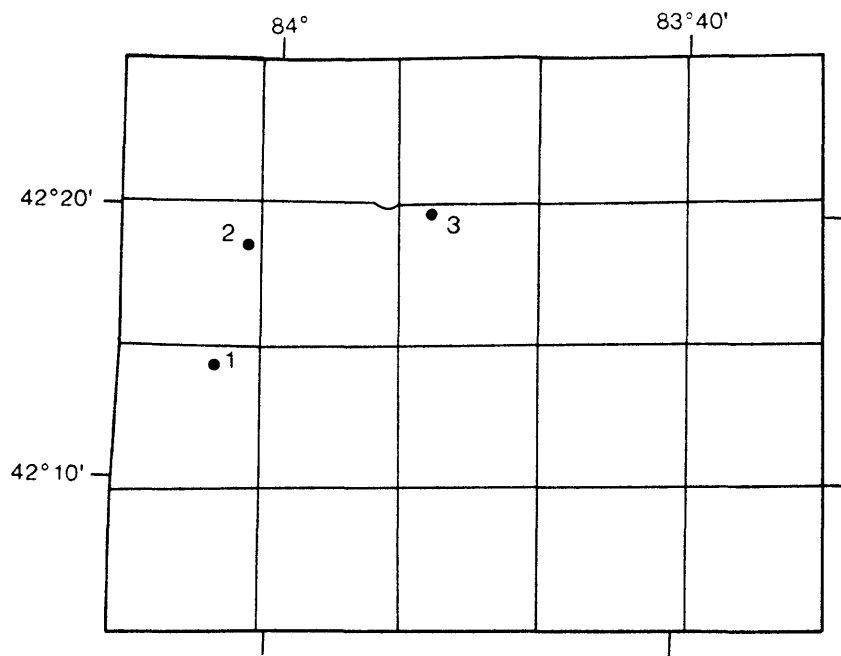
Well number	Silica, dis-solved (mg/L as SiO ₂)	Solids, residue at 180 °C, dis-solved (mg/L)	Nitro-gen, nitrite, dis-solved (mg/L as N)	Nitro-gen, NO ₂ +NO ₃ , dis-solved (mg/L as N)	Nitro-gen, ammonia, dis-solved (mg/L as N)	Alum-inum, dis-solved (μg/L as Al)	Arsenic, dis-solved (μg/L as As)	Barium, dis-solved (μg/L as Ba)	Boron, dis-solved (μg/L as B)	Iron, dis-solved (μg/L as Fe)
1	6.8	481	--	--	--	20	<1	15	3,100	95
2	15	270	--	<0.100	0.160	--	6	--	40	2,400
3	12	218	--	<.100	.930	<10	<1	--	240	390
4	8.4	307	--	--	--	<10	<1	93	2,000	790
5	17	375	--	<.100	.080	<10	11	--	30	1,200
6	13	339	<0.010	<.100	1.20	20	<1	--	400	78
7	9.7	410	--	<.100	.320	<10	<1	--	600	220
8	--	--	--	--	--	--	--	--	--	--
9	12	296	--	--	--	<10	3	110	330	450
10	13	298	--	--	--	<10	6	140	240	740
11	14	220	--	<.100	.270	--	17	--	330	350
12	7.4	339	--	<.100	.130	<10	1	--	4,300	41
13	14	471	--	<.100	.410	--	12	--	660	920
14	12	372	<.010	<.100	.460	<10	3	--	690	200
15	6.2	4,400	--	<.100	1.30	<10	<1	--	3,100	190
16	6.6	1,370	--	<.100	.470	<10	<1	<100	2,600	110
17	9.9	3,330	--	--	--	10	1	100	930	5,200
18	16	333	--	--	--	<10	8	140	130	<3
19	7.6	527	--	<.100	.390	<10	<1	--	930	390
20	13	260	--	--	--	<10	14	130	310	180

Table 45.--Physical and chemical characteristics for ground water in Tuscola County--Continued

Well number	Silica, dissolved (mg/L as SiO ₂)	Solids, residue at 180 °C, dissolved (mg/L)	Nitrogen, nitrite, dissolved (mg/L as N)	Nitrogen, NO ₂ +NO ₃ , dissolved (mg/L as N)	Nitrogen, ammonia, dissolved (mg/L as N)	Aluminum, dissolved (μg/L as Al)	Arsenic, dissolved (μg/L as As)	Barium, dissolved (μg/L as Ba)	Boron, dissolved (μg/L as B)	Iron, dissolved (μg/L as Fe)
21	--	--	--	--	--	--	--	--	--	--

Well number	Iron, ferrous, dissolved (μg/L as Fe)	Lithium, dissolved (μg/L as Li)	Manganese, dissolved (μg/L as Mn)	Strontium, dissolved (μg/L as Sr)	Zinc, dissolved (μg/L as Zn)	C-13/C-12 stable-isotope ratio, (per mil)	H-2/H-1 stable-isotope ratio, (per mil)	O-18/O-16 stable-isotope ratio, (per mil)	Carbon, organic, dissolved (mg/L as C)
1	<20	29	10	590	160	--	--	-10.50	1.1
2	--	5	99	240	5	--	-70.5	-10.30	--
3	--	20	39	790	16	--	-61.5	-9.30	5.0
4	750	33	18	1,300	18	--	-68.5	-10.30	1.1
5	--	13	23	230	10	--	-72.0	-10.80	1.1
6	--	9	12	800	28	--	-66.5	-9.90	2.9
7	--	16	15	1,100	5	--	-67.5	-10.20	1.3
8	--	--	--	--	--	--	-68.0	-10.20	1.0
9	400	19	11	500	13	-11.90	-67.0	-10.00	1.8
10	660	16	12	530	14	-12.70	-66.5	-10.00	2.0
11	--	7	11	740	33	-13.60	-64.5	-9.60	3.4
12	--	16	4	240	22	--	-74.0	-10.90	.9
13	--	11	13	2,200	6	--	-69.5	-10.30	1.2
14	--	12	10	1,300	98	-14.10	-70.5	-10.40	1.7
15	--	80	30	1,500	90	--	-115.0	-16.30	1.4
16	--	40	10	650	30	-11.30	-108.0	-15.20	1.1
17	3,200	50	28	5,500	30	--	-84.0	-12.35	1.1
18	<20	16	47	760	10	--	-75.0	-10.80	1.0
19	--	21	21	2,400	5	--	-89.5	-12.90	1.1
20	150	14	15	1,200	9	-13.00	-70.5	-10.50	1.3
21	--	--	--	--	--	--	-110.0	-15.45	--

Washtenaw County



EXPLANATION

●¹ SAMPLED WELL AND NUMBER

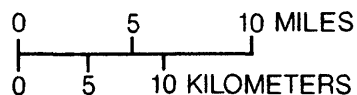


Table 46.--Physical and chemical characteristics for ground water in Washtenaw County

[Analyses by U.S. Geological Survey. Geologic unit: 112SDGV, sand and gravel; 337MRSL, Marshall Sandstone. Units of measure: $\mu\text{S}/\text{cm}$, microsiemens per centimeter at 25 degrees Celsius; $^{\circ}\text{C}$, degrees Celsius; mg/L , milligrams per liter; $\mu\text{g}/\text{L}$, micrograms per liter. --, no analysis made; <, less than. Alkalinity determined by use of the fixed-endpoint titration method on whole-water samples]

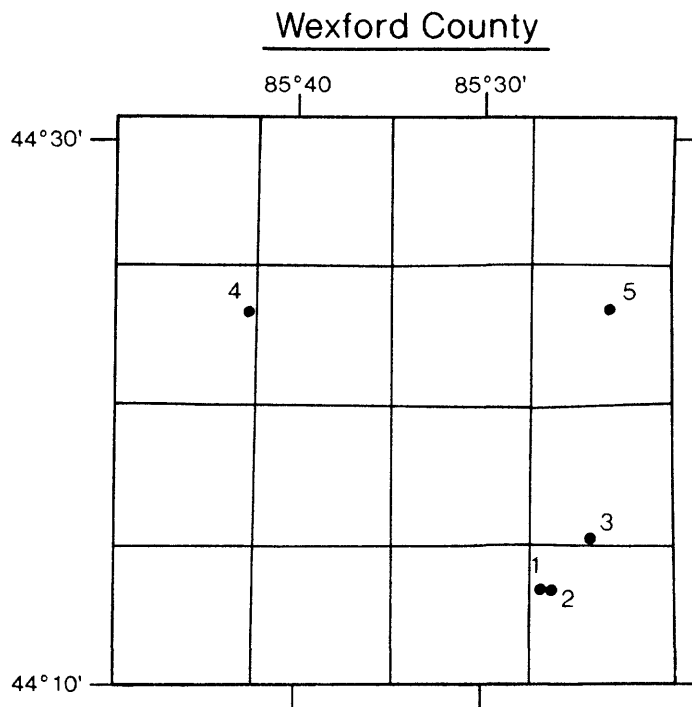
Well number	Latitude	Longitude	Date	Geologic unit	Depth of well, total (feet)	Specific conductance ($\mu\text{S}/\text{cm}$)	pH (standard units)	Temperature water ($^{\circ}\text{C}$)	Oxygen, dissolved (mg/L)
1	42°14'38"N	84°03'16"W	8-13-86	337MRSL	120	520	7.30	12.0	0.5
2	42°19'03"N	84°01'40"W	8-13-86	112SDGV	85	904	7.20	11.5	1.8
3	42°20'22"N	83°52'38"W	5-19-87	337MRSL	116	874	7.44	11.0	.1

Table 46.--Physical and chemical characteristics for ground water in Washtenaw County--Continued

Well number	Calcium, dissolved (mg/L as Ca)	Magnesium, dissolved (mg/L as Mg)	Sodium, dissolved (mg/L as Na)	Potassium, dissolved (mg/L as K)	Alkalinity, field (mg/L as CaCO ₃)	Sulfide, total (mg/L as S)	Sulfate, dissolved (mg/L as SO ₄)	Chloride, dissolved (mg/L as Cl)	Fluoride, dissolved (mg/L as F)	Bromide, dissolved (mg/L as Br)
1	77	22	6.0	1.4	277	<0.5	19	1.0	0.50	0.013
2	120	30	26	1.9	396	<.5	68	60	.30	.16
3	97	29	28	1.2	296	.08	55	50	.30	.18

Well number	Silica, dissolved (mg/L as SiO ₂)	Solids residue at 180 °C, dissolved (mg/L)	Nitrogen, NO ₂ +NO ₃ , dissolved (mg/L as N)	Nitrogen, ammonia, dissolved (mg/L as N)	Aluminum, dissolved (μg/L as Al)	Arsenic, dissolved (μg/L as As)	Barium, dissolved (μg/L as Ba)	Boron, dissolved (μg/L as B)	Iron, dissolved (μg/L as Fe)	Iron, ferrous, dissolved (μg/L as Fe)
1	15	296	<0.100	0.080	<10	6	--	30	850	--
2	18	539	<.100	.300	<10	1	--	140	1,700	--
3	17	474	--	--	10	4	310	50	1,600	1,200

Well number	Lithium, dissolved (μg/L as Li)	Manganese, dissolved (μg/L as Mn)	Strontium, dissolved (μg/L as Sr)	Zinc, dissolved (μg/L as Zn)	H-2/ H-1 stable-isotope ratio, (per mil)	O-18 / O-16 stable-isotope ratio, (per mil)	Carbon, organic, dissolved (mg/L as C)
1	10	37	2,300	31	-66.0	-9.90	1.3
2	16	86	410	7	-60.5	-9.50	4.2
3	19	87	700	3	-63.0	-9.40	1.6



EXPLANATION

●¹ SAMPLED WELL AND NUMBER

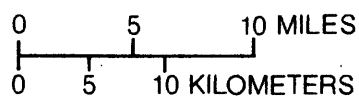


Table 47.--Physical and chemical characteristics for ground water in Wexford County

[Analyses by U.S. Geological Survey. Geologic unit: 112SAND, sand; 112SDGV, sand and gravel. Units of measure: $\mu\text{S}/\text{cm}$, microsiemens per centimeter at 25 degrees Celsius; $^{\circ}\text{C}$, degrees Celsius; mg/L , milligrams per liter; $\mu\text{g}/\text{L}$, micrograms per liter; pCi/L , picocuries per liter. --, no analysis made; <, less than. Alkalinity determined by use of the fixed-endpoint titration method on whole-water samples]

Well number	Latitude	Longitude	Date	Geologic unit	Depth of well, total (feet)	Specific conductance ($\mu\text{S}/\text{cm}$)	pH (standard units)	Temperature water ($^{\circ}\text{C}$)	Oxygen, dissolved (mg/L)
1	44°14'03"N	85°27'12"W	5-16-88	112SAND	214	225	8.05	12.0	0
2	44°14'03"N	85°27'18"W	5-16-88	112SAND	472	253	8.02	12.0	.1
3	44°15'54"N	85°24'56"W	8-21-86	112SDGV	290	512	7.50	10.0	.3

Table 47.--Physical and chemical characteristics for ground water in Wexford County--Continued

Well number	Latitude	Longitude	Date	Geo-logic unit	Depth of well, total (feet)	Specific conductance ($\mu\text{S}/\text{cm}$)	pH (stand-ard units)	Temperature water ($^{\circ}\text{C}$)	Oxygen, dis-solved (mg/L)
4	44°24'12"N	85°42'50"W	8-21-86	112SDGV	225	347	7.69	8.5	1.4
5	44°24'23"N	85°24'02"W	7-13-87	112SAND	100	343	7.60	11.0	4.4

Well number	Calcium, dis-solved (mg/L as Ca)	Magne-sium, dis-solved (mg/L as Mg)	Sodium, dis-solved (mg/L as Na)	Potas-sium, dis-solved (mg/L as K)	Alka-linity, field (mg/L as CaCO_3)	Sulfide, total (mg/L as S)	Sulfate, dis-solved (mg/L as SO_4)	Chlo-ride, dis-solved (mg/L as Cl)	Fluo-ride, dis-solved (mg/L as F)	Bromide, dis-solved (mg/L as Br)
1	37	10	5.0	0.50	144	0.03	5.6	0.50	0.30	<0.010
2	39	7.1	3.8	.40	146	.05	5.3	.50	.20	<.010
3	67	15	16	1.4	155	<.5	34	60	.60	.029
4	45	17	2.3	.90	170	<.5	18	1.9	.30	<.010
5	51	14	4.3	.70	170	--	13	9.8	<.10	.018

Well number	Silica, dis-solved (mg/L as SiO_2)	Solids, residue at 180 $^{\circ}\text{C}$, dis-solved (mg/L)	Nitro-gen, NO_2+NO_3 , dis-solved (mg/L as N)	Nitro-gen, ammonia, dis-solved (mg/L as N)	Alum-inum, dis-solved ($\mu\text{g}/\text{L}$ as Al)	Arsenic, dis-solved ($\mu\text{g}/\text{L}$ as As)	Barium, dis-solved ($\mu\text{g}/\text{L}$ as Ba)	Boron, dis-solved ($\mu\text{g}/\text{L}$ as B)	Iron, dis-solved ($\mu\text{g}/\text{L}$ as Fe)	Iron, ferrous, dis-solved ($\mu\text{g}/\text{L}$ as Fe)
1	11	147	--	--	<10	6	26	10	7	--
2	14	149	--	--	<10	2	33	20	600	<20
3	7.0	312	<0.100	0.180	--	<1	34	80	530	--
4	9.2	200	<.100	<.010	<10	<1	--	10	<3	--
5	9.0	207	--	--	<10	<1	<100	20	97	--

Well number	Lithium, dis-solved ($\mu\text{g}/\text{L}$ as Li)	Manga-nese, dis-solved ($\mu\text{g}/\text{L}$ as Mn)	Stron-tium, dis-solved ($\mu\text{g}/\text{L}$ as Sr)	Zinc, dis-solved ($\mu\text{g}/\text{L}$ as Zn)	Tritium, total (pCi/L)	C-13/C-12 stable-isotope ratio, (per mil)	Carbon-14 (percent modern)	H-2/H-1 stable-isotope ratio, (per mil)	O-18/O-16 stable-isotope ratio, (per mil)	Carbon, organic, dis-solved (mg/L as C)
1	6	24	99	37	<2.5	-7.00	58.7	-60.9	-8.80	1.6
2	5	150	63	10	<2.5	-11.50	44.8	-76.0	-11.30	7.3
3	6	65	75	9	--	--	--	-61.5	-8.70	3.2
4	8	<1	6	11	--	--	--	-78.5	-11.80	1.1
5	<10	15	51	10	--	-11.70	--	-77.5	-11.40	1.3