

U.S. Department of the Interior

U.S. Geological Survey

Principal facts for more than 700 new gravity stations
in the San Francisco North and San Francisco South
quadrangles, California

by

Carter W. Roberts ¹



Open-File Report 91-103

1991

This report is preliminary and has not been reviewed for conformity with U.S. Geological Survey editorial standards. Any use of trade, product, or firm names is for descriptive purposes only and does not imply endorsement by the U.S. Geological Survey.

¹ Menlo Park, Calif. 94025

Contents

Introduction 1

Gravity methods and reductions 1

 Gravity data 1

 Elevation control 1

 Terrain corrections 1

 Isostatic corrections 2

References 5

Tables

1 Explanation of principal facts format 3

2 Accuracy codes 4

3 Principal facts 6-16

Figures

1 Index to maps showing gravity station locations . . . 17

1A-1K Gravity station location plots 18-28

2 Isostatic residual gravity map 29

Introduction

During 1989, gravity measurements were made at over 700 locations (Figure 1) in western San Francisco as well as Daly City, Colma, Pacifica, South San Francisco and northern San Bruno, California. Station spacing was generally about 400 meters. The primary goal of this survey was to investigate the depth of the ground water basins in this area. This report provides the principal facts for these gravity stations.

Gravity Methods and Reductions

Gravity Data

All of the gravity stations listed in this report were established with either LaCoste and Romberg gravity meter D26 (SFA00 through SFE42) or G614 (SFE43 through SFH10). A calibration factor, in addition to the factory calibration tables, was determined (Barnes and others, 1969) for each meter on the Mt. Hamilton calibration line (Robbins and others, 1974). These factors are 1.000999 for D26, and 1.000380 for G614. Observed gravity values are on the IGSN 71 datum (Morelli, 1974) and are based on ties to station BAB1A at the Stow Lake Boathouse in Golden Gate Park which we have tied to an absolute gravity station in Menlo Park, California, or to stations SFA00 and SFC54 which were tied to BAB1A during this survey. Anomalies were calculated using the 1967 spheroid (International Union of Geodesy and Geophysics, 1971).

Elevation Control

Elevation control came from a variety of sources. Elevations in San Francisco came from grade maps (primarily the areas with a grid street pattern) or bench mark descriptions (primarily the hilly areas with winding streets). These were obtained from the City and County of San Francisco (written commun. from Mr. Shinji Yao, Surveys and Mapping, 1989). A constant 8.6 feet was added to these elevations to convert from the San Francisco datum to the National Geodetic Survey (NGS, formerly USC&GS) datum. Elevations in Daly City came from the city and the North County Sanitary District and were primarily elevations of storm drain manholes. A small amount of elevation data was available for Colma from the city engineer; however with the assistance of Robert Jachens, most of the sites (stations SFD29 and SFG20 through SFG48) were surveyed in from a location on top of Mount San Bruno. Maps were obtained from the City of South San Francisco that showed both monument elevations and storm drain and catch basin elevations. Map files in the city offices yielded grade and manhole elevations in Pacifica and manhole and bench mark elevations in San Bruno.

Terrain Corrections

Terrain corrections were made by a three-step process with a terrain density of 2.67 g/cm^3 :

- 1) The innermost corrections for Hayford-Bowie (1912) zones A and B (0 to 68 meters) were estimated in the field or were worked out later from notes made in the field.

2) For a few stations above the cliffs on the northern and western edges of the survey, ring templates were used with 1:24,000-scale topographic maps for Hayford-Bowie zones C through D (68 to 590 meters). For the rest of the stations, a computer program was used along with the digital elevation model (DEM) for the San Francisco North and San Francisco South quadrangles to determine the corrections for these zones. The DEM contains values every 30 meters and this method normally gives results equal to or better than the ring template method. In an area of Daly City and South San Francisco west of the Junipero Serra freeway, the terrain has been modified so extensively since the topographic map and DEM were made that the terrain corrections made by either of the above two methods would be incorrect. For these stations, the C-D correction was done by computer in three ways: using terrain from the DEM, the 15 second averaged terrain, and terrain generated by gridding the gravity station elevations. Each station was then examined carefully and a best value determined. In no case is the error of this process thought to be greater than 0.1 mGal.

3) From 0.590 km to 166.7 km, terrain corrections were made by computer using a modification of a program by Plouff (1977) and terrain digitized from 1:250,000 scale topographic maps at intervals of 15 seconds, 1 minute, and 3 minutes. Terrain corrections for most stations are thought to be accurate to within 10 percent. The same program calculated the free-air, Bouguer, latitude, and curvature corrections. Theoretical gravity at sea level was calculated using the Geodetic Reference System 1967 reference spheroid (International Union of Geodesy and Geophysics, 1971).

Isostatic Corrections

Isostatic corrections were made on all the data and are based on an Airy-Heiskanen model of compensation (Heiskanen and Vening Meinesz, 1958). The three-minute digital terrain model was used with a program by Jachens and Roberts (1981) to calculate the isostatic correction from each station to a radius of 166.7 km with an assumed sea level crustal thickness of 25 km, an upper crustal density of 2.67 g/cm^3 , and a lower crust/upper mantle density contrast of 0.4 g/cm^3 . Combined terrain and isostatic corrections for regions from 166.7 km to 180 degrees were derived from published maps of Karki and others (1961).

Locations of all gravity stations are shown in figures 1 and 1A through 1K. The format of the principal facts data is described in table 1. A four digit accuracy code, described in table 2, has been assigned to each station. Table 3 gives the principal facts for the gravity stations.

TABLE 1.— Explanation of principal facts format

Item	Explanation
STATION NAME	An alphanumeric combination of up to 8 characters used for station identification
LAT	Latitude in degrees and minutes, to 0.01 minute
LON	Longitude in degrees and minutes, to 0.01 minute
ELEV	Elevation, to 0.1 feet
OG	Observed gravity, to 0.01 mGal
AC	Four digit code describing the general location, elevation, latitude, and observed gravity accuracy
FAA	Free-air anomaly, to 0.01 mGal
ITC	Inner-zone terrain correction from 0.0 to 0.59 km for a density of 2.67 g/cm^3 , to 0.01 mGal. Single letter code D indicates 0.59 km radius
TC	Total terrain correction from 0.0 to 166.7 km for a density of 2.67 g/cm^3 , to 0.01 mGal
CBA	Complete Bouguer anomaly reduced for a density of 2.67 g/cm^3 , to 0.01 mGal
ISO	Isostatic anomaly based on Airy-Heiskanen compensation, assumes sea level crustal thickness of 25 km, density of topography 2.67 g/cm^3 , and lower crust/upper mantle density contrast of 0.40 g/cm^3 , to 0.01 mGal

TABLE 2. Accuracy Codes

Location code (first digit)	
A) Survey marks (vertical) - Topographic Maps (horizontal)	
B ---	Base plate directly on USGS or NGS (USC&GS) level-line bench mark.
N ---	Base plate near USGS or NGS (USC&GS) level line bench mark.
E ---	Base plate near bench marks of other agencies.
P ---	Base plate on or near other reference marks that have been surveyed by the authors or other people.
D ---	Destroyed or not found bench or reference mark.
B) Map locations (vertical and horizontal)	
F ---	Black spot elevations on published maps and spot elevations given to 0.1 meter on manuscript maps.

Elevation accuracy code (second digit) Relative to 1929 USC&GS (NGS) datum			
Code	Elev. Acc. Feet	Approx. Gravity Effect mGal	Typical types of Elevation Data
1	0.2	0.01	On levelled BM
2	0.3	0.02	Beside BM
3	1	0.05	Transit or Total Station surveys
4	2	0.1	VABM, most black map elevations
5	4	0.2	Black elevations on old maps

Latitude accuracy code (third digit) (based on mean value of 1.45 mGal/minute at 37 degrees Latitude)				
Code	Lat. Acc. Min.	Dist. Acc. Feet	Approx Gravity Effect mGal	Typical Map Measurement Requirements in inches
1	0.0075	42	0.01	Triangulation or special survey data
2	0.015	84	0.02	0.04 (1:24:000 map); special location care
3	0.035	210	0.05	0.10 (1:24,000 map) normal survey; 0.04 (1:62,500 map)

Observed gravity accuracy code (fourth digit) (relative to local base station)		
Code	Observed Gravity Accuracy mGal	Suggested types of gravity measurements
1	0.01	2 or more closed loops with 2 or more LaCoste & Romberg meters
2	0.02	Multiple readings with LaCoste & Romberg meter
3	0.05	Average LaCoste and Multiple Worden readings
4	0.10	Most USGS Worden data etc.

References

- Barnes, D. F., Oliver, H. W., and Robbins, S. L., 1969, Standardization of gravimeter calibrations in the Geological Survey: EOS, Transactions, American Geophysical Union, v. 50, no. 10, p. 526-527.
- Hayford, J. F., and Bowie, William, 1912, The effect of topography and isostatic compensation upon the intensity of gravity: U.S. Coast and Geodetic Survey Special Publication no. 10, 132 p.
- Heiskanen, W. A., and Vening Meinesz, F. A., 1958, The Earth and its gravity field: New York, McGraw-Hill Book Company, Inc., 470 p.
- International Union of Geodesy and Geophysics, 1971, Geodetic reference System 1967: International Association of Geodesy Special Publication no. 3, 116 p.
- Jachens, R. C., and Roberts, C. W., 1981, Documentation of a FORTRAN program "isocomp" for computing isostatic residual gravity: U.S. Geological Survey Open-File Report 81-574, 26 p.
- Karki, P., Kivioja, L., and Heiskanen, W. A., 1961, Topographic isostatic reduction maps for the world for Hayford Zones 18-1, Airy-Heiskanen system, T=30 km: International Association of Geodesy, Isostatic Institute, Helsinki, no. 35, 25 p.
- Morelli, C. (ed.), 1974, The International Gravity Standardization Net 1971 (I.G.S.N.71): International Association of Geodesy Special Publication No. 4, 194 p.
- Plouff, Donald, 1977, Preliminary documentation for a FORTRAN program to compute gravity terrain corrections based on topography digitized on a geographic grid: U.S. Geological Survey Open-File Report 77-535, 45 p.
- Robbins, S.L., Oliver, H.W., Holden, K.D., and Farewell, R.C., 1974, Principal facts, accuracies, and sources for 3046 gravity stations on the San Jose 1° x 2° quadrangle, California: U.S. Geological Survey report, 106 p.; available from National Technical Information Service, U.S. Dept. of Commerce, Springfield, VA., NTIS PB-232-728.

TABLE 3.—New gravity data on the northern San Francisco Peninsula, California

STATION NAME	LAT deg min	LON deg min	ELEV ft	OG mGal	AC	FAA mGal	SBA mGal	ITC mGal	TC mGal	CBA 2.67	ISO 2.67
SFA00	37 44.16	122 30.31	21.1	979973.20	P322	6.22	5.50	0.01 D	1.27	6.76	-7.55
SFA01	37 44.16	122 30.25	23.2	979973.48	P323	6.69	5.90	0.01 D	1.27	7.16	-7.11
SFA02	37 44.17	122 30.18	25.1	979973.67	P323	7.05	6.19	0.02 D	1.29	7.47	-6.75
SFA03	37 44.17	122 30.12	40.6	979972.87	P323	7.70	6.32	0.02 D	1.29	7.59	-6.59
SFA04	37 44.17	122 30.06	53.3	979972.35	P323	8.38	6.56	0.02 D	1.29	7.83	-6.32
SFA05	37 44.18	122 29.99	64.4	979971.83	P323	8.89	6.70	0.02 D	1.30	7.97	-6.13
SFA06	37 44.18	122 29.92	67.0	979971.96	P323	9.27	6.98	0.02 D	1.31	8.26	-5.80
SFA07	37 44.18	122 29.80	93.2	979970.57	P323	10.34	7.16	0.04 D	1.34	8.46	-5.52
SFA08	37 44.20	122 29.54	104.6	979970.89	P323	11.70	8.14	0.01 D	1.31	9.40	-4.39
SFA10	37 44.22	122 29.18	131.7	979970.75	E223	14.08	9.59	0.16 D	1.51	11.04	-2.51
SFA11	37 44.24	122 28.77	179.6	979968.12	E323	15.93	9.80	0.21 D	1.62	11.34	-1.91
SFA12	37 44.24	122 28.52	246.1	979965.86	P323	19.92	11.53	0.15 D	1.60	13.02	-0.08
SFA13	37 44.26	122 28.26	288.6	979964.00	P323	22.03	12.19	0.10 D	1.60	13.67	0.72
SFA14	37 44.34	122 28.97	179.5	979965.76	E323	16.42	10.29	0.09 D	1.48	11.70	-1.66
SFA15	37 44.32	122 29.43	93.6	979972.76	P323	12.36	9.17	0.05 D	1.39	10.52	-3.16
SFA16	37 44.29	122 29.94	67.6	979972.20	P323	9.40	7.10	0.03 D	1.32	8.39	-5.63
SFA17	37 44.29	122 30.07	50.7	979972.75	P323	8.36	6.63	0.02 D	1.30	7.91	-6.20
SFA18	37 44.29	122 30.20	31.1	979973.57	P323	7.34	6.28	0.02 D	1.29	7.55	-6.64
SFA19	37 44.27	122 30.32	21.1	979973.68	P323	6.54	5.82	0.02 D	1.28	7.09	-7.20
SFA20	37 44.39	122 30.33	21.3	979974.01	P323	6.71	5.98	0.02 D	1.28	7.25	-6.99
SFA21	37 44.39	122 30.20	39.1	979973.40	P323	7.77	6.44	0.02 D	1.29	7.71	-6.44
SFA22	37 44.40	122 30.08	66.6	979972.05	P323	8.99	6.72	0.03 D	1.31	8.00	-6.08
SFA23	37 44.41	122 29.82	107.6	979970.14	P323	10.93	7.26	0.03 D	1.32	8.53	-5.38
SFA24	37 44.42	122 29.56	132.1	979970.15	P323	13.23	8.73	0.05 D	1.37	10.04	-3.69
SFA25	37 44.43	122 29.30	160.6	979969.42	P323	15.17	9.69	0.07 D	1.42	11.04	-2.52
SFA26	37 44.44	122 29.05	203.6	979967.82	P323	17.59	10.65	0.09 D	1.48	12.04	-1.34
SFA27	37 44.45	122 28.79	243.6	979965.37	P323	18.89	10.58	0.09 D	1.52	12.00	-1.21
SFA28	37 44.46	122 28.53	290.6	979963.07	P323	21.00	11.09	0.09 D	1.58	12.54	-0.50
SFA29	37 44.48	122 28.27	370.6	979959.75	P323	25.18	12.54	0.10 D	1.66	14.04	1.15
SFA30	37 44.48	122 28.08	374.6	979958.18	P323	23.98	11.21	0.11 D	1.68	12.72	-0.03
SFA31	37 44.47	122 27.90	350.6	979960.23	P323	23.78	11.83	0.19 D	1.77	13.44	0.79
SFA32	37 44.62	122 27.78	451.6	979958.26	P323	29.09	13.69	0.16 D	1.79	15.29	2.76
SFA33	37 44.61	122 28.02	439.6	979954.75	P323	26.47	11.48	0.15 D	1.78	13.07	0.38
SFA34	37 44.71	122 28.16	468.6	979954.47	P323	28.78	12.80	0.25 D	1.93	14.52	1.77
SFA35	37 44.71	122 28.35	423.6	979956.82	P323	26.90	12.45	0.13 D	1.75	14.02	1.16
SFA36	37 44.70	122 28.55	369.6	979959.33	P323	24.34	11.73	0.10 D	1.66	13.23	0.25
SFA37	37 44.69	122 28.80	365.6	979959.96	P323	24.60	12.14	0.14 D	1.71	13.69	0.54
SFA38	37 44.67	122 29.06	275.6	979964.22	P323	20.43	11.03	0.13 D	1.57	12.48	-0.84
SFA39	37 44.55	122 29.19	203.6	979967.68	P323	17.29	10.35	0.07 D	1.45	11.71	-1.73
SFA40	37 44.66	122 29.32	206.1	979968.30	P323	17.99	10.96	0.06 D	1.44	12.31	-1.17
SFA41	37 44.64	122 29.57	148.6	979970.25	P323	14.56	9.49	0.03 D	1.36	10.79	-2.87
SFA42	37 44.63	122 29.83	132.0	979969.38	P323	12.15	7.64	0.03 D	1.34	8.93	-4.91
SFA43	37 44.62	122 30.09	74.6	979972.31	P323	9.68	7.14	0.03 D	1.31	8.42	-5.58
SFA44	37 44.61	122 30.37	21.6	979974.60	P323	7.01	6.27	0.02 D	1.28	7.54	-6.65
SFA45	37 43.12	122 29.90	63.6	979967.33	P323	5.86	3.69	0.14 D	1.44	5.10	-9.32
SFA46	37 43.28	122 29.97	55.6	979968.30	P323	5.84	3.95	0.12 D	1.41	5.33	-9.09
SFA47	37 43.43	122 30.09	45.8	979968.74	P323	5.15	3.59	0.08 D	1.35	4.92	-9.53
SFA48	37 43.60	122 30.08	39.7	979970.52	P323	6.11	4.75	0.07 D	1.34	6.07	-8.32
SFA49	37 43.88	122 29.90	41.1	979972.82	P323	8.13	6.73	0.03 D	1.31	8.02	-6.13
SFA50	37 43.84	122 30.11	59.6	979970.87	P323	7.97	5.94	0.09 D	1.36	7.28	-7.04
SFA51	37 43.73	122 30.04	35.9	979971.72	P323	6.76	5.54	0.04 D	1.31	6.83	-7.47
SFA52	37 43.80	122 29.96	31.6	979972.81	P323	7.34	6.26	0.05 D	1.33	7.57	-6.66
SFA53	37 43.93	122 29.83	52.8	979972.42	P323	8.75	6.95	0.03 D	1.32	8.25	-5.84
SFA54	37 44.01	122 29.77	75.1	979971.49	P323	9.80	7.24	0.05 D	1.34	8.55	-5.47
SFA55	37 43.42	122 29.65	43.0	979972.29	F423	8.44	6.98	0.02 D	1.31	8.27	-5.87
SFA56	37 43.69	122 29.56	68.0	979971.98	P323	10.09	7.77	0.10 D	1.38	9.12	-4.88
SFA57	37 43.86	122 29.00	121.2	979970.21	E223	13.08	8.94	0.04 D	1.37	10.26	-3.30
SFA58	37 43.86	122 29.27	96.9	979971.47	E223	12.05	8.75	0.04 D	1.35	10.05	-3.69
SFA59	37 43.92	122 29.43	86.8	979971.50	P323	11.05	8.09	0.02 D	1.32	9.37	-4.46
SFA60	37 43.91	122 29.66	66.6	979972.18	E223	9.84	7.57	0.03 D	1.33	8.87	-5.11
SFA61	37 44.05	122 29.53	110.4	979969.89	P323	11.47	7.70	0.05 D	1.34	8.99	-4.85
SFA62	37 44.08	122 29.67	89.3	979971.05	P323	10.60	7.55	0.03 D	1.31	8.82	-5.11
SFA63	37 44.83	122 30.40	21.9	979975.43	P323	7.54	6.80	0.01 D	1.27	8.06	-6.06
SFA64	37 44.85	122 30.12	48.6	979975.01	P323	9.60	7.95	0.03 D	1.32	9.25	-4.69
SFA65	37 44.86	122 29.85	96.9	979972.91	P323	12.04	8.73	0.08 D	1.38	10.07	-3.69
SFA66	37 44.87	122 29.59	163.6	979970.02	P323	15.41	9.83	0.04 D	1.38	11.14	-2.45
SFA67	37 44.88	122 29.34	243.6	979966.26	P323	19.15	10.85	0.10 D	1.51	12.25	-1.18
SFA68	37 44.89	122 29.08	356.6	979960.64	P323	24.15	11.99	0.17 D	1.75	13.58	0.31
SFA69	37 44.90	122 28.82	431.6	979955.44	P323	26.99	12.27	0.07 D	1.79	13.87	0.77
SFA70	37 44.91	122 28.56	448.6	979955.09	P323	27.22	11.92	0.05 D	1.75	13.48	0.55

TABLE 3.—New gravity data on the northern San Francisco Peninsula, California—Continued

STATION NAME	LAT deg min	LON deg min	ELEV ft	OG mGal	AC	FAA mGal	SBA mGal	ITC mGal	TC mGal	CBA 2.67	ISO 2.67
SFA71	37 44.93	122 28.31	489.6	979953.43	P323	29.39	12.69	0.27 D	2.01	14.49	1.72
SFA72	37 44.94	122 27.91	686.1	979943.36	P323	37.79	14.39	0.41 D	2.81	16.91	4.38
SFA73	37 44.83	122 28.04	702.6	979940.61	P323	36.75	12.79	0.90 D	3.48	15.97	3.32
SFA74	37 43.87	122 28.49	201.1	979966.00	E223	16.37	9.51	0.04 D	1.43	10.85	-2.36
SFA75	37 43.87	122 28.74	155.0	979968.55	E223	14.58	9.30	0.04 D	1.40	10.63	-2.75
SFA76	37 42.82	122 29.84	197.0	979956.84	P323	8.35	1.63	0.16 D	1.64	3.19	-11.32
SFA77	37 42.60	122 29.80	235.8	979952.32	P423	7.80	-0.24	0.19 D	1.78	1.44	-13.13
SFA78	37 42.71	122 29.81	222.0	979953.77	P323	7.80	0.23	0.22 D	1.76	1.89	-12.65
SFA79	37 42.13	122 29.73	233.0	979950.39	F423	6.30	-1.65	0.18 D	1.75	0.00	-14.68
SFA80	37 41.91	122 29.65	219.0	979951.19	F423	6.10	-1.37	0.12 D	1.65	0.19	-14.52
SFA81	37 42.06	122 29.03	85.3	979966.59	P323	8.99	5.98	0.05 D	1.45	7.39	-6.80
SFA82	37 42.09	122 28.93	81.3	979967.61	E223	9.31	6.54	0.03 D	1.44	7.94	-6.18
SFA83	37 42.12	122 28.84	84.8	979967.83	P323	9.81	6.92	0.02 D	1.43	8.31	-5.73
SFA84	37 42.14	122 28.76	88.5	979968.04	P323	10.34	7.32	0.02 D	1.43	8.71	-5.28
SFA85	37 42.18	122 28.62	109.9	979966.98	P323	11.24	7.49	0.04 D	1.44	8.88	-5.01
SFA86	37 42.21	122 28.55	131.0	979965.78	P323	11.97	7.51	0.05 D	1.43	8.88	-4.95
SFA87	37 42.23	122 28.46	155.8	979964.42	P323	12.92	7.61	0.06 D	1.44	8.98	-4.77
SFA88	37 41.59	122 28.62	113.0	979964.43	P323	9.84	5.99	0.06 D	1.50	7.44	-6.63
SFA89	37 41.59	122 28.20	184.3	979960.58	P323	12.70	6.41	0.06 D	1.46	7.79	-6.00
SFA90	37 41.60	122 28.07	198.8	979960.02	P223	13.48	6.70	0.03 D	1.44	8.06	-5.64
SFA91	37 41.59	122 28.01	209.8	979959.37	P223	13.88	6.73	0.04 D	1.46	8.10	-5.57
SFA92	37 41.60	122 27.89	230.9	979958.30	P323	14.78	6.91	0.05 D	1.50	8.31	-5.28
SFA93	37 41.80	122 29.14	127.8	979961.33	P323	7.83	3.47	0.09 D	1.49	4.90	-9.47
SFA94	37 45.17	122 30.44	22.2	979977.02	P323	8.67	7.91	0.01 D	1.26	9.16	-4.87
SFA95	37 45.06	122 30.38	22.6	979976.74	P323	8.58	7.81	0.02 D	1.28	9.08	-4.96
SFA96	37 45.07	122 30.13	54.6	979975.86	P323	10.70	8.84	0.02 D	1.30	10.11	-3.76
SFA97	37 45.09	122 29.88	102.6	979974.33	P323	13.66	10.16	0.06 D	1.35	11.47	-2.24
SFA98	37 45.09	122 29.60	179.6	979969.83	P323	16.40	10.28	0.08 D	1.42	11.62	-1.90
SFA99	37 45.10	122 29.35	251.6	979966.83	P323	20.16	11.58	0.08 D	1.49	12.96	-0.40
SFB00	37 45.11	122 29.10	310.6	979963.86	P323	22.72	12.13	0.11 D	1.58	13.57	0.37
SFB01	37 45.12	122 28.83	377.8	979959.29	P323	24.46	11.57	0.09 D	1.66	13.07	0.05
SFB02	37 45.14	122 28.58	386.6	979958.25	P323	24.21	11.03	0.08 D	1.65	12.51	-0.33
SFB03	37 45.15	122 28.33	462.6	979955.23	E323	28.33	12.55	0.35 D	2.03	14.38	1.68
SFB04	37 45.37	122 28.35	452.2	979957.96	E223	29.76	14.34	0.45 D	2.14	16.28	3.64
SFB05	37 45.36	122 28.59	320.6	979963.29	P323	22.72	11.79	0.11 D	1.58	13.23	0.45
SFB06	37 45.35	122 28.84	300.8	979963.83	P323	21.42	11.16	0.06 D	1.50	12.53	-0.39
SFB07	37 45.35	122 29.12	276.6	979965.58	P323	20.89	11.46	0.04 D	1.45	12.79	-0.31
SFB08	37 45.33	122 29.36	292.4	979964.69	P323	21.52	11.55	0.07 D	1.54	12.96	-0.33
SFB09	37 45.32	122 29.62	187.6	979970.97	P323	17.96	11.56	0.10 D	1.43	12.91	-0.54
SFB10	37 45.31	122 29.88	112.6	979974.34	P323	14.29	10.45	0.05 D	1.34	11.74	-1.86
SFB11	37 45.29	122 30.13	68.1	979976.06	P323	11.85	9.52	0.03 D	1.29	10.78	-3.01
SFB12	37 45.29	122 30.40	23.6	979977.66	P323	9.26	8.46	0.02 D	1.27	9.72	-4.24
SFB13	37 45.40	122 30.48	20.6	979977.77	P323	8.93	8.23	0.02 D	1.27	9.49	-4.48
SFB14	37 45.51	122 30.41	26.8	979977.92	P323	9.50	8.59	0.01 D	1.26	9.84	-4.03
SFB15	37 45.52	122 30.15	74.8	979975.77	P323	11.85	9.30	0.03 D	1.29	10.56	-3.16
SFB16	37 45.53	122 29.89	122.6	979973.74	P323	14.30	10.12	0.06 D	1.34	11.41	-2.12
SFB17	37 45.54	122 29.63	193.6	979969.91	P323	17.14	10.54	0.08 D	1.40	11.85	-1.52
SFB18	37 45.55	122 29.37	254.6	979967.59	P323	20.55	11.86	0.07 D	1.46	13.21	0.00
SFB19	37 45.56	122 29.12	242.8	979967.77	P323	19.60	11.32	0.03 D	1.39	12.60	-0.43
SFB20	37 45.57	122 28.86	254.8	979966.67	P323	19.61	10.92	0.04 D	1.42	12.23	-0.62
SFB21	37 45.59	122 28.60	278.6	979967.51	P323	22.66	13.16	0.08 D	1.47	14.51	1.80
SFB22	37 45.60	122 28.35	352.0	979965.35	P323	27.39	15.38	0.29 D	1.76	16.99	4.43
SFB23	37 45.61	122 28.09	305.0	979968.06	P323	25.66	15.26	0.17 D	1.62	16.75	4.38
SFB24	37 45.62	122 27.83	328.0	979967.64	P323	27.40	16.21	0.15 D	1.64	17.71	5.50
SFB25	37 45.63	122 27.58	418.0	979963.04	P323	31.25	16.99	0.94 D	2.48	19.29	7.23
SFB26	37 45.40	122 27.82	452.1	979958.56	P323	30.31	14.89	0.42 D	2.04	16.74	4.45
SFB27	37 45.39	122 28.07	475.1	979957.79	E323	31.72	15.52	0.36 D	2.04	17.35	4.90
SFB28	37 45.32	122 28.20	595.0	979949.42	P323	34.73	14.43	0.55 D	2.73	16.91	4.34
SFB29	37 45.17	122 27.98	610.1	979948.50	P323	35.45	14.64	0.39 D	2.49	16.87	4.39
SFB30	37 45.18	122 27.80	505.6	979955.07	P323	32.17	14.93	0.32 D	2.02	16.73	4.37
SFB31	37 46.62	122 28.15	225.8	979969.19	P323	17.85	10.16	0.11 D	1.34	11.40	-0.62
SFB32	37 45.69	122 29.00	232.8	979968.16	P323	18.86	10.92	0.06 D	1.40	12.22	-0.68
SFB33	37 45.67	122 29.26	211.8	979970.10	P323	18.85	11.63	0.03 D	1.35	12.88	-0.20
SFB34	37 45.62	122 30.50	20.1	979978.59	P323	9.38	8.70	0.01 D	1.26	9.95	-3.94
SFB35	37 45.73	122 30.43	24.8	979979.06	P323	10.13	9.29	0.01 D	1.26	10.54	-3.26
SFB36	37 45.75	122 30.17	68.8	979976.83	P323	12.01	9.67	0.01 D	1.26	10.90	-2.74
SFB37	37 45.75	122 29.92	104.6	979975.29	P323	13.84	10.27	0.03 D	1.29	11.52	-1.94
SFB38	37 45.76	122 29.65	150.6	979973.60	P323	16.46	11.32	0.04 D	1.31	12.57	-0.73
SFB39	37 45.78	122 29.40	177.6	979972.55	P323	17.93	11.87	0.03 D	1.32	13.11	-0.02
SFB40	37 45.79	122 29.14	196.8	979970.61	P323	17.78	11.06	0.02 D	1.32	12.30	-0.66

TABLE 3.—New gravity data on the northern San Francisco Peninsula, California—Continued

STATION NAME	LAT deg min	LON deg min	ELEV ft	OG mGal	AC	FAA mGal	SBA mGal	ITC mGal	TC mGal	CBA 2.67	ISO 2.67
SFB41	37 45.80	122 28.89	210.6	979969.63	P323	18.10	10.91	0.02 D	1.32	12.14	-0.64
SFB42	37 45.81	122 28.63	219.6	979970.40	P323	19.68	12.19	0.02 D	1.33	13.42	0.78
SFB43	37 45.82	122 28.36	250.6	979969.99	P323	22.17	13.62	0.05 D	1.39	14.90	2.43
SFB44	37 45.83	122 28.10	247.0	979971.69	P323	23.52	15.09	0.02 D	1.39	16.37	4.08
SFB45	37 45.85	122 27.85	275.0	979970.51	P323	24.95	15.57	0.04 D	1.44	16.89	4.76
SFB46	37 45.86	122 27.59	294.0	979970.14	P323	26.35	16.32	0.18 D	1.61	17.60	5.84
SFB47	37 45.87	122 27.40	326.6	979968.01	P323	27.27	16.13	0.28 D	1.72	17.71	5.87
SFB48	37 45.96	122 27.99	248.0	979971.99	P323	23.72	15.26	0.04 D	1.38	16.54	4.36
SFB49	37 45.94	122 28.24	244.0	979971.25	P323	22.64	14.32	0.05 D	1.37	15.58	3.23
SFB50	37 45.84	122 30.53	20.8	979979.50	P323	10.04	9.33	0.01 D	1.26	10.58	-3.24
SFB51	37 45.85	122 30.30	47.8	979978.19	P323	11.25	9.62	0.02 D	1.27	10.87	-2.81
SFB52	37 45.86	122 30.04	86.6	979976.38	P323	13.08	10.13	0.01 D	1.26	11.35	-2.16
SFB53	37 45.87	122 29.79	123.3	979974.57	P323	14.71	10.50	0.06 D	1.32	11.77	-1.58
SFB54	37 45.88	122 29.53	157.9	979973.22	P323	16.59	11.21	0.05 D	1.32	12.46	-0.73
SFB55	37 45.89	122 29.27	180.8	979971.68	P323	17.19	11.03	0.06 D	1.33	12.28	-0.73
SFB56	37 45.91	122 29.02	192.6	979970.75	P323	17.36	10.78	0.05 D	1.31	12.01	-0.81
SFB57	37 45.91	122 28.75	201.8	979971.02	P323	18.48	11.59	0.04 D	1.32	12.82	0.15
SFB58	37 45.92	122 28.51	225.0	979971.19	P323	20.82	13.15	0.03 D	1.33	14.38	1.86
SFB59	37 45.25	122 28.45	380.1	979959.74	P323	24.94	11.97	0.23 D	1.78	13.59	0.85
SFB60	37 45.03	122 28.45	432.6	979955.69	P323	26.14	11.39	0.14 D	1.78	12.98	0.17
SFB61	37 45.02	122 28.69	441.1	979954.81	P323	26.08	11.03	0.10 D	1.80	12.64	-0.32
SFB62	37 45.25	122 28.72	328.6	979962.18	P323	22.53	11.32	0.07 D	1.55	12.73	-0.15
SFB63	37 45.24	122 28.98	309.6	979963.42	P323	22.00	11.44	0.04 D	1.50	12.81	-0.24
SFB64	37 45.22	122 29.23	273.1	979966.32	P323	21.49	12.18	0.05 D	1.47	13.53	0.29
SFB65	37 45.45	122 29.25	243.6	979968.08	P323	20.14	11.83	0.03 D	1.40	13.12	-0.04
SFB66	37 45.46	122 28.99	251.6	979966.71	P323	19.51	10.93	0.02 D	1.40	12.22	-0.76
SFB67	37 45.47	122 28.74	264.6	979966.36	P323	20.37	11.35	0.05 D	1.46	12.69	-0.13
SFB68	37 45.69	122 28.74	244.6	979967.94	P323	19.75	11.41	0.04 D	1.39	12.69	-0.05
SFB69	37 45.48	122 28.48	350.6	979963.48	P323	25.57	13.61	0.21 D	1.69	15.15	2.47
SFB70	37 45.46	122 28.27	501.8	979956.21	E223	32.54	15.43	0.50 D	2.32	17.53	4.97
SFB71	37 46.29	122 30.47	36.1	979979.65	P323	10.97	9.74	0.02 D	1.27	11.00	-2.60
SFB72	37 46.30	122 30.20	66.6	979977.55	P323	11.73	9.46	0.02 D	1.28	10.71	-2.71
SFB73	37 46.31	122 29.95	103.8	979975.00	P323	12.66	9.12	0.03 D	1.28	10.35	-2.92
SFB74	37 46.32	122 29.69	119.6	979974.14	P323	13.27	9.19	0.05 D	1.29	10.43	-2.66
SFB75	37 46.34	122 29.44	131.1	979973.87	P323	14.05	9.58	0.03 D	1.26	10.78	-2.15
SFB76	37 46.35	122 29.17	152.6	979973.06	P323	15.25	10.04	0.06 D	1.28	11.26	-1.50
SFB77	37 46.36	122 28.92	181.6	979973.20	P323	18.10	11.91	0.07 D	1.30	13.13	0.54
SFB78	37 46.37	122 28.65	240.6	979971.88	P323	22.32	14.12	0.15 D	1.42	15.43	3.01
SFB79	37 46.38	122 28.40	248.6	979970.39	P323	21.57	13.09	0.11 D	1.38	14.36	2.09
SFB80	37 46.39	122 28.14	225.6	979971.30	P323	20.30	12.61	0.04 D	1.29	13.80	1.69
SFB81	37 46.40	122 27.89	234.6	979970.80	P323	20.63	12.63	0.05 D	1.31	13.84	1.90
SFB82	37 46.43	122 27.62	232.6	979970.55	P323	20.15	12.21	0.06 D	1.33	13.44	1.67
SFB83	37 46.46	122 27.44	244.6	979970.33	P323	21.02	12.67	0.06 D	1.33	13.90	2.24
SFB84	37 46.51	122 27.02	324.6	979965.01	P323	23.14	12.07	0.18 D	1.50	13.43	2.05
SFB85	37 46.68	122 27.01	350.7	979961.73	P323	22.08	10.11	0.20 D	1.58	11.54	0.21
SFB86	37 46.66	122 27.25	269.6	979966.92	P323	19.66	10.47	0.13 D	1.39	11.74	0.26
SFB87	37 46.64	122 27.44	213.6	979970.58	P323	18.08	10.80	0.05 D	1.29	12.00	0.40
SFB88	37 46.64	122 27.64	192.6	979971.43	P323	16.96	10.39	0.02 D	1.26	11.57	-0.13
SFB89	37 46.63	122 27.89	200.6	979970.69	P323	16.99	10.15	0.04 D	1.26	11.32	-0.54
SFB90	37 46.84	122 28.16	171.6	979971.78	P323	15.04	9.19	0.02 D	1.21	10.33	-1.62
SFB91	37 46.60	122 28.41	210.6	979970.90	P323	18.19	11.00	0.09 D	1.32	12.23	0.03
SFB92	37 46.59	122 28.94	181.6	979972.40	P323	16.97	10.77	0.12 D	1.34	12.03	-0.48
SFB93	37 46.57	122 29.19	210.6	979971.60	P323	18.92	11.74	0.12 D	1.38	13.03	0.33
SFB94	37 46.56	122 29.45	232.6	979969.14	P323	18.55	10.62	0.16 D	1.48	11.99	-0.88
SFB95	37 46.55	122 29.70	191.6	979970.83	P323	16.40	9.86	0.10 D	1.39	11.17	-1.85
SFB96	37 46.54	122 29.96	175.6	979971.38	P323	15.46	9.47	0.12 D	1.43	10.82	-2.38
SFB97	37 46.53	122 30.22	115.6	979975.57	P323	14.02	10.08	0.14 D	1.43	11.46	-1.91
SFB98	37 46.51	122 30.48	64.6	979979.53	P323	13.21	11.00	0.21 D	1.47	12.45	-1.08
SFB99	37 46.52	122 30.60	23.6	979981.95	P323	11.76	10.96	0.16 D	1.42	12.37	-1.23
SFC00	37 46.74	122 30.49	203.6	979970.98	P323	17.39	10.45	0.17 D	1.66	12.02	-1.44
SFC01	37 46.75	122 30.23	262.6	979967.35	P323	19.31	10.35	0.12 D	1.69	11.93	-1.37
SFC02	37 46.86	122 30.31	294.6	979967.09	P323	21.89	11.85	0.15 D	1.91	13.63	0.30
SFC03	37 46.87	122 30.11	320.6	979964.01	P323	21.24	10.31	0.09 D	1.85	12.02	-1.16
SFC04	37 46.76	122 29.98	271.1	979966.75	P323	19.49	10.25	0.09 D	1.60	11.73	-1.41
SFC05	37 46.77	122 29.71	274.6	979968.35	P323	21.40	12.04	0.09 D	1.56	13.48	0.51
SFC06	37 46.78	122 29.46	223.6	979972.33	P323	20.57	12.95	0.09 D	1.42	14.27	1.48
SFC07	37 46.79	122 29.20	167.6	979974.73	P323	17.69	11.97	0.07 D	1.32	13.22	0.60
SFC08	37 46.81	122 28.94	149.6	979974.18	P323	15.41	10.31	0.05 D	1.26	11.51	-0.93
SFC09	37 46.82	122 28.69	142.6	979974.63	P323	15.20	10.33	0.02 D	1.22	11.49	-0.78
SFC10	37 46.86	122 29.85	323.6	979964.92	P323	22.42	11.38	0.19 D	1.88	13.12	0.10

TABLE 3.—New gravity data on the northern San Francisco Peninsula, California—Continued

STATION NAME	LAT deg min	LON deg min	ELEV ft	OG mGal	AC	FAA mGal	SBA mGal	ITC mGal	TC mGal	CBA 2.67	ISO 2.67
SFC11	37 46.90	122 29.60	238.6	979969.68	P323	19.16	11.02	0.11 D	1.51	12.43	-0.41
SFC12	37 47.01	122 29.53	202.6	979971.77	P323	17.70	10.79	0.22 D	1.58	12.28	-0.46
SFC13	37 47.02	122 29.22	148.6	979975.17	P323	16.01	10.94	0.01 D	1.26	12.13	-0.41
SFC14	37 47.04	122 28.96	133.6	979975.00	P323	14.39	9.84	0.01 D	1.22	11.00	-1.36
SFC15	37 47.05	122 28.70	130.6	979974.70	P323	13.80	9.35	0.02 D	1.21	10.50	-1.69
SFC16	37 47.06	122 28.44	133.6	979974.18	P323	13.55	8.99	0.01 D	1.19	10.13	-1.88
SFC17	37 46.83	122 28.43	153.6	979973.45	P323	15.04	9.80	0.02 D	1.21	10.94	-1.16
SFC18	37 46.59	122 28.67	158.6	979974.98	P323	17.38	11.97	0.03 D	1.24	13.14	0.79
SFC19	37 46.85	122 27.91	174.6	979971.34	P323	14.87	8.92	0.01 D	1.21	10.05	-1.74
SFC20	37 46.86	122 27.65	177.6	979971.04	P323	14.84	8.78	0.01 D	1.22	9.92	-1.71
SFC21	37 46.87	122 27.45	203.6	979970.15	P323	16.38	9.43	0.03 D	1.25	10.59	-0.91
SFC22	37 46.89	122 27.19	216.6	979969.90	P323	17.32	9.93	0.07 D	1.28	11.12	-0.21
SFC23	37 46.92	122 26.93	249.1	979967.67	P323	18.11	9.61	0.06 D	1.28	10.78	-0.40
SFC24	37 46.35	122 26.97	242.6	979970.79	P323	21.44	13.17	0.03 D	1.31	14.37	2.97
SFC25	37 46.32	122 27.17	249.6	979971.19	P323	22.55	14.04	0.02 D	1.31	15.24	3.71
SFC26	37 46.48	122 27.20	315.1	979966.69	P323	23.98	13.23	0.16 D	1.47	14.56	3.06
SFC27	37 47.07	122 28.18	145.6	979973.05	P323	13.53	8.57	0.01 D	1.19	9.69	-2.16
SFC28	37 47.08	122 27.92	170.6	979971.72	P323	14.54	8.72	0.02 D	1.20	9.84	-1.87
SFC29	37 47.09	122 27.66	178.6	979971.43	P323	14.98	8.89	0.01 D	1.20	10.02	-1.53
SFC30	37 47.10	122 27.48	190.6	979970.86	P323	15.53	9.03	0.02 D	1.21	10.16	-1.28
SFC31	37 47.17	122 27.22	233.6	979968.11	P323	16.74	8.77	0.03 D	1.24	9.90	-1.35
SFC32	37 47.21	122 26.94	272.6	979966.10	P323	18.32	9.03	0.03 D	1.29	10.20	-0.88
SFC33	37 47.48	122 26.98	197.6	979971.03	P323	15.80	9.06	0.18 D	1.34	10.32	-0.68
SFC34	37 47.41	122 27.27	242.0	979967.70	P323	16.75	8.50	0.19 D	1.41	9.80	-1.40
SFC35	37 47.37	122 27.49	280.6	979964.93	P323	17.67	8.10	0.14 D	1.45	9.43	-1.93
SFC36	37 47.30	122 27.82	213.6	979969.26	P323	15.80	8.52	0.14 D	1.34	9.76	-1.81
SFC37	37 47.20	122 28.06	158.6	979972.58	P323	14.10	8.69	0.05 D	1.22	9.84	-1.92
SFC38	37 47.18	122 28.32	136.6	979973.85	P323	13.32	8.66	0.03 D	1.21	9.81	-2.10
SFC39	37 47.17	122 28.59	126.6	979974.99	P323	13.54	9.22	0.06 D	1.25	10.41	-1.65
SFC40	37 47.15	122 28.84	121.6	979975.73	P323	13.84	9.69	0.01 D	1.21	10.85	-1.38
SFC41	37 47.26	122 29.04	103.6	979977.73	P323	13.98	10.45	0.09 D	1.30	11.70	-0.62
SFC42	37 47.25	122 29.17	118.6	979977.24	P323	14.92	10.87	0.12 D	1.36	12.18	-0.23
SFC43	37 47.39	122 29.07	54.6	979981.49	P323	12.95	11.08	0.01 D	1.23	12.29	0.00
SFC44	37 47.20	122 29.51	195.9	979972.74	E223	17.77	11.09	0.56 D	1.96	12.96	0.29
SFC45	37 46.09	122 27.13	267.6	979970.19	P323	23.58	14.45	0.03 D	1.39	15.72	4.14
SFC46	37 46.13	122 26.82	282.6	979969.55	P323	24.29	14.65	0.08 D	1.39	15.91	4.53
SFC47	37 46.24	122 26.45	278.6	979968.72	P323	22.92	13.42	0.23 D	1.47	14.77	3.65
SFC48	37 46.95	122 26.49	472.6	979958.09	P323	30.96	14.84	0.41 D	2.12	16.76	5.48
SFC49	37 45.71	122 26.74	456.6	979960.51	P323	32.23	16.66	0.35 D	1.97	18.43	6.92
SFC50	37 45.69	122 27.04	399.6	979963.77	P323	30.16	16.53	0.54 D	2.06	18.42	6.73
SFC51	37 45.72	122 27.96	282.0	979970.61	P323	25.89	16.27	0.05 D	1.48	17.63	5.37
SFC52	37 46.26	122 27.35	249.0	979972.29	P323	23.68	15.19	0.02 D	1.32	16.40	4.74
SFC53	37 46.23	122 27.55	244.0	979973.33	P323	24.30	15.97	0.03 D	1.34	17.21	5.42
SFC54	37 40.95	122 27.72	150.7	979962.17	E122	12.06	6.92	0.33 D	1.82	8.67	-5.01
SFC55	37 40.80	122 27.65	126.5	979963.85	P323	11.68	7.36	0.08 D	1.61	8.92	-4.75
SFC56	37 40.72	122 27.75	169.0	979960.74	P423	12.68	6.92	0.09 D	1.55	8.39	-5.38
SFC57	37 40.65	122 27.84	204.0	979958.17	P323	13.50	6.55	0.06 D	1.50	7.96	-5.89
SFC58	37 40.61	122 27.99	234.8	979955.63	P323	13.92	5.92	0.09 D	1.54	7.35	-6.63
SFC59	37 40.62	122 28.10	242.8	979954.84	P323	13.87	5.59	0.18 D	1.63	7.11	-6.94
SFC60	37 40.57	122 27.48	109.5	979964.97	E223	11.53	7.80	0.07 D	1.63	9.38	-4.24
SFC61	37 40.65	122 27.36	152.0	979962.53	P323	12.97	7.79	0.06 D	1.59	9.31	-4.21
SFC62	37 40.71	122 27.29	176.0	979961.20	P323	13.82	7.61	0.05 D	1.59	9.33	-4.13
SFC63	37 40.78	122 27.19	201.5	979959.93	P323	14.84	7.97	0.06 D	1.64	9.52	-3.85
SFC64	37 40.84	122 27.09	233.1	979958.17	P223	15.97	8.02	0.06 D	1.71	9.83	-3.65
SFC65	37 40.20	122 25.92	200.4	979964.14	P323	19.79	12.96	0.48 D	2.36	15.23	2.67
SFC66	37 39.98	122 25.94	155.5	979966.45	P223	18.20	12.90	0.07 D	1.75	14.58	1.83
SFC67	37 39.84	122 26.06	117.4	979968.06	P223	16.44	12.43	0.04 D	1.64	14.02	1.16
SFC68	37 39.67	122 26.25	53.0	979971.21	P223	13.77	11.96	0.03 D	1.65	13.59	0.65
SFC69	37 40.12	122 26.88	85.0	979967.67	E123	12.78	9.89	0.06 D	1.68	11.53	-1.80
SFC70	37 39.68	122 26.57	107.1	979967.16	P223	14.80	11.14	0.05 D	1.53	12.63	-0.63
SFC71	37 39.47	122 26.60	117.9	979966.58	E323	15.52	11.50	0.01 D	1.46	12.91	-0.43
SFC72	37 39.30	122 26.62	114.9	979966.86	P323	15.78	11.87	0.02 D	1.50	13.31	-0.10
SFC73	37 39.23	122 26.38	68.7	979970.25	P223	14.93	12.59	0.03 D	1.57	14.13	0.87
SFC74	37 39.01	122 26.51	122.5	979966.71	P223	16.77	12.59	0.06 D	1.53	14.07	0.64
SFC75	37 39.15	122 26.68	108.9	979967.17	E223	15.75	12.03	0.10 D	1.62	13.61	0.11
SFC76	37 39.05	122 26.94	201.3	979960.83	P223	18.25	11.38	0.14 D	1.65	12.94	-0.79
SFC77	37 38.85	122 26.80	170.7	979963.10	P223	17.93	12.11	0.14 D	1.70	13.73	0.04
SFC78	37 38.61	122 27.10	277.0	979956.66	P323	21.83	12.38	0.25 D	1.87	14.13	0.14
SFC79	37 38.59	122 27.35	392.5	979948.65	P223	24.72	11.34	0.20 D	1.88	13.05	-1.13
SFC80	37 38.80	122 27.22	421.3	979946.61	P223	25.09	10.72	0.40 D	2.11	12.65	-1.38

TABLE 3.—New gravity data on the northern San Francisco Peninsula, California—Continued

STATION NAME	LAT deg min	LON deg min	ELEV ft	OG mGal	AC	FAA mGal	SBA mGal	ITC mGal	TC mGal	CBA 2.67	ISO 2.67
SFC81	37 38.80	122 27.44	469.2	979943.58	P223	26.56	10.56	0.20 D	2.00	12.36	-1.83
SFC82	37 38.78	122 27.68	545.0	979939.25	P223	29.39	10.80	0.10 D	2.06	12.62	-1.77
SFC83	37 38.57	122 27.67	532.0	979941.23	P223	30.45	12.30	0.11 D	2.03	14.11	-0.35
SFC84	37 38.43	122 27.58	509.6	979943.64	P223	30.96	13.58	0.22 D	2.08	15.44	1.01
SFC85	37 39.27	122 27.03	217.2	979959.78	P223	18.37	10.97	0.14 D	1.61	12.48	-1.25
SFC86	37 39.36	122 26.15	61.0	979970.35	P223	14.12	12.04	0.02 D	1.55	13.56	0.51
SFC87	37 38.98	122 27.24	366.3	979949.96	P223	23.00	10.51	0.19 D	1.81	12.16	-1.83
SFC88	37 38.02	122 28.28	595.5	979946.55	P223	42.54	22.23	0.10 D	2.44	24.42	9.35
SFC89	37 37.86	122 28.20	657.3	979941.84	P223	43.88	21.46	0.37 D	2.94	24.12	9.02
SFC90	37 37.99	122 28.06	638.7	979944.27	P323	44.37	22.59	0.12 D	2.46	24.78	9.85
SFC91	37 38.01	122 27.86	711.3	979938.22	P323	45.12	20.86	0.21 D	2.77	23.33	8.54
SFC92	37 38.17	122 27.91	635.8	979942.26	P323	41.83	20.14	0.21 D	2.47	22.34	7.57
SFC93	37 38.33	122 27.67	618.6	979939.18	P323	36.89	15.80	0.21 D	2.38	17.91	3.38
SFC94	37 38.51	122 27.85	610.6	979940.35	P323	37.06	16.23	0.12 D	2.28	18.25	3.64
SFC95	37 38.70	122 27.94	593.4	979939.54	P323	34.34	14.11	0.05 D	2.15	16.00	1.39
SFC96	37 38.83	122 28.11	608.1	979940.08	P323	36.08	15.34	0.05 D	2.26	17.34	2.63
SFC97	37 38.93	122 27.90	566.7	979937.74	P223	29.70	10.37	0.15 D	2.17	12.30	-2.21
SFC98	37 38.94	122 27.67	504.0	979940.91	P223	26.95	9.76	0.33 D	2.20	11.75	-2.57
SFC99	37 39.33	122 26.83	148.6	979964.35	E223	16.40	11.34	0.03 D	1.50	12.77	-0.79
SFD00	37 42.33	122 28.32	194.0	979963.20	P323	15.15	8.53	0.06 D	1.44	9.89	-3.75
SFD01	37 42.37	122 28.49	162.0	979964.57	P323	13.45	7.92	0.04 D	1.41	9.26	-4.49
SFD02	37 42.43	122 28.73	103.0	979967.88	P323	11.12	7.61	0.06 D	1.44	9.00	-4.88
SFD03	37 42.47	122 29.05	31.0	979972.01	P323	8.42	7.37	0.05 D	1.49	8.84	-5.22
SFD04	37 42.35	122 28.91	62.0	979969.99	P323	9.49	7.38	0.04 D	1.46	8.81	-5.21
SFD05	37 42.24	122 28.72	103.0	979967.34	P323	10.86	7.35	0.02 D	1.40	8.70	-5.23
SFD06	37 42.20	122 29.13	83.0	979968.96	P323	8.66	5.83	0.07 D	1.46	7.25	-6.97
SFD07	37 42.18	122 29.23	125.0	979963.22	P323	8.90	4.63	0.07 D	1.43	6.01	-8.29
SFD08	37 42.16	122 29.39	170.0	979958.36	P323	8.30	2.50	0.07 D	1.45	3.88	-10.58
SFD09	37 42.14	122 29.49	200.0	979955.06	P323	7.85	1.03	0.04 D	1.47	2.41	-12.10
SFD10	37 42.14	122 29.59	216.0	979952.81	P323	7.10	-0.26	0.04 D	1.53	1.17	-13.41
SFD11	37 42.14	122 29.71	232.0	979950.52	P323	6.32	-1.59	0.13 D	1.69	-0.01	-14.68
SFD12	37 41.93	122 29.49	219.0	979952.45	P323	7.34	-0.13	0.04 D	1.51	1.28	-13.30
SFD13	37 41.98	122 29.33	174.0	979957.67	P323	8.25	2.31	0.05 D	1.43	3.67	-10.79
SFD14	37 42.03	122 29.16	129.0	979962.61	P323	8.88	4.48	0.06 D	1.42	5.85	-8.46
SFD15	37 42.18	122 28.31	157.0	979962.80	P523	11.49	6.13	0.12 D	1.52	7.58	-6.10
SFD16	37 41.98	122 28.71	113.0	979965.89	P323	10.73	6.88	0.06 D	1.45	8.28	-5.72
SFD17	37 41.78	122 28.76	113.0	979964.68	P323	9.82	5.96	0.02 D	1.42	7.33	-6.77
SFD18	37 41.58	122 29.30	262.0	979950.37	P323	9.81	0.87	0.18 D	1.71	2.47	-12.10
SFD19	37 41.44	122 29.66	368.0	979940.60	P323	10.21	-2.34	0.19 D	2.27	-0.23	-15.12
SFD20	37 41.24	122 29.60	469.0	979934.23	P323	13.63	-2.36	1.42 D	3.99	1.42	-13.51
SFD21	37 41.12	122 29.56	547.0	979929.02	P323	15.94	-2.72	1.85 D	4.90	1.95	-13.00
SFD22	37 41.01	122 29.45	468.0	979935.90	P323	15.54	-0.42	0.69 D	3.08	2.46	-12.44
SFD23	37 41.14	122 29.43	512.0	979932.10	P323	15.69	-1.77	0.43 D	3.09	1.10	-13.75
SFD24	37 41.38	122 29.50	351.0	979942.21	P323	10.31	-1.66	0.27 D	2.18	0.37	-14.43
SFD25	37 41.60	122 29.05	188.0	979957.15	P323	9.60	3.19	0.29 D	1.71	4.81	-9.56
SFD26	37 41.59	122 28.89	165.0	979959.83	P323	10.13	4.50	0.12 D	1.53	5.96	-8.30
SFD27	37 40.95	122 27.58	185.5	979960.21	P323	13.37	7.04	0.03 D	1.51	8.47	-5.12
SFD28	37 41.04	122 27.45	211.0	979959.11	P323	14.54	7.35	0.03 D	1.56	8.81	-4.66
SFD29	37 41.23	122 27.34	248.7	979957.81	P223	16.51	8.02	0.04 D	1.67	9.59	-3.73
SFD30	37 41.51	122 27.13	325.0	979954.81	P323	20.28	9.19	1.01 D	2.80	11.85	-1.25
SFD31	37 41.65	122 27.25	239.0	979960.69	P323	17.86	9.71	0.87 D	2.69	12.30	-0.84
SFD32	37 41.76	122 27.43	324.0	979955.04	P323	20.05	9.00	0.52 D	2.12	10.97	-2.25
SFD33	37 41.50	122 27.37	198.0	979961.96	P323	15.50	8.74	0.21 D	1.99	10.65	-2.61
SFD34	37 41.36	122 27.48	202.3	979960.20	P323	14.35	7.45	0.07 D	1.69	9.05	-4.34
SFD35	37 41.40	122 27.61	170.9	979962.30	P323	13.43	7.60	0.06 D	1.65	9.18	-4.27
SFD36	37 41.27	122 27.79	150.0	979962.90	P323	12.26	7.14	0.05 D	1.55	8.63	-4.99
SFD37	37 41.22	122 27.60	193.0	979960.31	P323	13.78	7.20	0.03 D	1.55	8.67	-4.83
SFD38	37 41.16	122 27.93	182.0	979960.10	P323	12.62	6.42	0.03 D	1.47	7.81	-5.94
SFD39	37 41.35	122 27.92	194.0	979959.56	P323	12.94	6.32	0.01 D	1.45	7.69	-6.00
SFD40	37 41.08	122 27.76	140.5	979963.24	P323	11.98	7.19	0.09 D	1.59	8.71	-4.94
SFD41	37 41.03	122 28.05	189.0	979959.05	P323	12.42	5.97	0.05 D	1.48	7.37	-6.51
SFD42	37 41.16	122 28.33	200.0	979958.03	P323	12.25	5.43	0.11 D	1.53	6.87	-7.16
SFD43	37 41.38	122 28.34	165.0	979960.94	P323	11.55	5.92	0.03 D	1.43	7.28	-6.68
SFD44	37 41.59	122 28.40	161.0	979961.87	P323	11.79	6.30	0.02 D	1.40	7.63	-6.30
SFD45	37 41.67	122 28.27	180.0	979961.07	P323	12.66	6.53	0.02 D	1.40	7.85	-5.96
SFD46	37 41.67	122 28.55	147.5	979962.69	P323	11.23	6.20	0.04 D	1.43	7.56	-6.44
SFD47	37 41.41	122 28.89	282.5	979951.22	P323	12.84	3.20	0.30 D	1.80	4.88	-9.46
SFD48	37 41.76	122 29.31	180.0	979957.51	P323	7.09	1.63	0.14 D	1.55	3.11	-11.39
SFD49	37 41.76	122 29.57	237.0	979950.02	P323	6.84	-1.24	0.09 D	1.64	0.30	-14.40
SFD50	37 41.57	122 29.55	275.5	979947.32	P323	8.05	-1.35	0.18 D	1.85	0.38	-14.37

TABLE 3.—New gravity data on the northern San Francisco Peninsula, California—Continued

STATION NAME	LAT deg min	LON deg min	ELEV ft	OG mGal	AC	FAA mGal	SBA mGal	ITC mGal	TC mGal	CBA 2.67	ISO 2.67
SFD51	37 41.64	122 29.68	297.0	979945.00	P323	7.65	-2.48	0.63 D	2.43	-0.18	-15.01
SFD52	37 41.40	122 29.33	364.0	979942.45	P323	11.74	-0.67	0.14 D	1.99	1.16	-13.51
SFD53	37 41.36	122 29.04	348.0	979945.61	P323	13.46	1.59	0.20 D	1.87	3.31	-11.15
SFD54	37 41.15	122 28.99	419.0	979940.10	P323	14.93	0.64	0.18 D	2.05	2.51	-12.00
SFD55	37 41.15	122 29.23	465.0	979935.95	P323	15.11	-0.75	0.06 D	2.26	1.31	-13.38
SFD56	37 40.99	122 29.23	461.0	979936.44	P323	15.46	-0.27	0.03 D	2.18	1.72	-13.03
SFD57	37 41.00	122 29.02	443.0	979938.36	P323	15.67	0.56	0.03 D	1.99	2.36	-12.23
SFD58	37 41.28	122 28.55	195.0	979958.18	P323	11.75	5.10	0.13 D	1.54	6.56	-7.57
SFD59	37 41.42	122 28.68	179.0	979959.17	P323	11.04	4.93	0.10 D	1.51	6.36	-7.82
SFD60	37 43.25	122 28.50	159.0	979967.81	E223	15.12	9.70	0.04 D	1.39	11.02	-2.41
SFD61	37 43.15	122 28.47	171.3	979966.91	E223	15.53	9.69	0.03 D	1.38	10.99	-2.45
SFD62	37 43.01	122 28.48	173.0	979966.70	E223	15.68	9.78	0.05 D	1.40	11.11	-2.41
SFD63	37 42.91	122 28.30	197.6	979965.05	E223	16.49	9.75	0.09 D	1.46	11.13	-2.31
SFD64	37 42.96	122 28.65	146.4	979967.68	E223	14.23	9.24	0.08 D	1.43	10.60	-3.04
SFD65	37 43.05	122 28.83	130.7	979968.07	E223	13.01	8.55	0.04 D	1.38	9.88	-3.83
SFD66	37 42.93	122 28.83	118.0	979968.31	E223	12.24	8.21	0.08 D	1.42	9.58	-4.19
SFD67	37 43.12	122 29.02	102.6	979969.32	E223	11.52	8.02	0.04 D	1.36	9.33	-4.48
SFD68	37 43.20	122 28.93	110.7	979969.59	E223	12.43	8.66	0.01 D	1.33	9.94	-3.78
SFD69	37 43.18	122 28.71	128.9	979969.76	E223	14.34	9.95	0.01 D	1.35	11.24	-2.34
SFD70	37 43.07	122 28.66	146.7	979968.19	E223	14.61	9.61	0.02 D	1.36	10.90	-2.69
SFD71	37 43.30	122 28.88	103.4	979970.85	E223	12.86	9.34	0.01 D	1.34	10.63	-3.03
SFD72	37 43.44	122 29.04	87.3	979971.70	E223	11.99	9.02	0.01 D	1.33	10.31	-3.41
SFD73	37 42.89	122 29.05	49.4	979972.02	E223	9.55	7.86	0.07 D	1.46	9.30	-4.62
SFD74	37 42.75	122 29.28	30.2	979972.03	E223	7.96	6.93	0.04 D	1.45	8.36	-5.78
SFD75	37 42.98	122 29.65	39.5	979970.25	E223	6.72	5.37	0.09 D	1.43	6.79	-7.53
SFD76	37 43.57	122 30.20	70.6	979967.08	P323	5.61	3.20	0.07 D	1.35	4.52	-9.95
SFD77	37 43.73	122 30.33	32.2	979969.93	P323	4.62	3.52	0.04 D	1.30	4.81	-9.69
SFD78	37 43.96	122 30.35	25.8	979971.72	P323	5.47	4.59	0.01 D	1.26	5.84	-8.58
SFD79	37 43.78	122 29.12	88.9	979972.42	E223	12.37	9.33	0.08 D	1.40	10.70	-2.96
SFD80	37 43.78	122 29.38	82.9	979972.01	E223	11.39	8.56	0.07 D	1.37	9.90	-3.94
SFD81	37 43.92	122 29.47	80.8	979971.90	E223	10.88	8.13	0.02 D	1.32	9.41	-4.44
SFD82	37 44.23	122 29.41	96.4	979971.97	E223	11.97	8.68	0.03 D	1.36	10.00	-3.69
SFD83	37 44.06	122 29.26	117.4	979970.57	E223	12.79	8.79	0.03 D	1.35	10.09	-3.56
SFD84	37 44.07	122 28.97	145.2	979969.32	E223	14.14	9.19	0.04 D	1.40	10.52	-2.93
SFD85	37 44.08	122 28.82	172.5	979968.20	E223	15.57	9.69	0.06 D	1.43	11.04	-2.31
SFD86	37 44.06	122 28.50	220.0	979966.40	E223	18.27	10.77	0.05 D	1.46	12.13	-1.01
SFD87	37 43.70	122 28.66	148.3	979969.03	E223	14.66	9.62	0.07 D	1.42	10.98	-2.40
SFD88	37 43.61	122 28.49	163.0	979968.78	E223	15.95	10.39	0.04 D	1.41	11.73	-1.57
SFD89	37 43.50	122 28.42	154.5	979970.67	E223	17.19	11.92	0.05 D	1.44	13.30	0.00
SFD90	37 44.49	122 28.15	387.6	979956.33	P323	25.34	12.12	0.09 D	1.67	13.62	0.82
SFD91	37 44.12	122 28.23	277.3	979963.19	P323	20.37	10.91	0.08 D	1.55	12.34	-0.63
SFD92	37 43.85	122 28.25	247.4	979963.72	P323	18.47	10.04	0.05 D	1.47	11.40	-1.66
SFD93	37 43.61	122 27.90	268.6	979963.64	P323	20.74	11.58	0.11 D	1.52	12.98	0.04
SFD94	37 43.51	122 27.97	216.2	979966.17	E223	18.49	11.11	0.06 D	1.48	12.50	-0.50
SFD95	37 43.73	122 28.10	256.5	979964.33	E223	20.12	11.37	0.08 D	1.49	12.75	-0.26
SFD96	37 43.61	122 28.24	214.5	979966.80	E223	18.81	11.49	0.06 D	1.46	12.86	-0.28
SFD97	37 43.42	122 28.21	195.0	979966.55	E223	17.00	10.35	0.05 D	1.44	11.70	-1.49
SFD98	37 43.30	122 28.23	210.8	979965.12	E223	17.24	10.05	0.06 D	1.43	11.38	-1.86
SFD99	37 43.30	122 27.97	263.2	979962.56	E223	19.60	10.63	0.08 D	1.47	11.98	-1.08
SFE00	37 43.30	122 27.70	284.9	979961.81	P323	20.89	11.18	0.11 D	1.48	12.53	-0.36
SFE01	37 43.31	122 27.42	300.6	979960.45	P323	21.00	10.74	0.05 D	1.42	12.03	-0.67
SFE02	37 43.31	122 27.18	315.7	979960.34	E223	22.31	11.54	0.04 D	1.41	12.81	0.26
SFE03	37 43.09	122 27.19	434.4	979952.81	E223	26.26	11.45	0.24 D	1.79	13.05	0.41
SFE04	37 43.10	122 27.42	422.6	979953.74	P323	26.07	11.65	0.18 D	1.70	13.17	0.39
SFE05	37 43.51	122 27.67	246.6	979964.25	P323	19.43	11.02	0.09 D	1.50	12.41	-0.39
SFE06	37 43.62	122 28.96	79.4	979972.80	E223	12.09	9.38	0.06 D	1.41	10.76	-2.84
SFE07	37 43.07	122 28.23	248.6	979963.64	P323	19.65	11.17	0.16 D	1.53	12.59	-0.73
SFE08	37 43.08	122 27.96	440.6	979951.83	P323	25.88	10.85	0.55 D	2.24	12.90	-0.25
SFE09	37 43.07	122 27.69	508.6	979947.54	P323	28.00	10.66	0.77 D	2.61	13.05	0.07
SFE10	37 42.86	122 27.70	300.1	979959.91	P323	21.07	10.83	0.15 D	1.53	12.23	-0.82
SFE11	37 42.66	122 27.96	280.6	979960.74	P323	20.06	10.49	0.21 D	1.59	11.96	-1.27
SFE12	37 42.65	122 27.85	273.0	979961.19	P323	20.10	10.79	0.09 D	1.49	12.16	-1.06
SFE13	37 42.53	122 28.15	230.3	979962.88	E223	17.95	10.10	0.04 D	1.42	11.42	-2.04
SFE14	37 42.65	122 28.15	213.6	979963.95	P323	17.27	9.99	0.04 D	1.42	11.32	-2.09
SFE15	37 42.86	122 28.17	228.6	979963.51	P323	17.94	10.14	0.13 D	1.52	11.56	-1.80
SFE16	37 42.74	122 27.69	261.6	979961.72	P323	19.43	10.50	0.07 D	1.46	11.85	-1.23
SFE17	37 42.69	122 27.48	301.6	979959.27	P323	20.82	10.53	0.02 D	1.42	11.82	-1.15
SFE18	37 42.52	122 27.63	370.6	979955.67	P223	23.95	11.31	0.17 D	1.65	12.80	-0.33
SFE19	37 42.50	122 27.88	337.9	979957.51	P323	22.75	11.22	0.20 D	1.66	12.73	-0.58
SFE20	37 42.80	122 27.30	309.6	979959.09	P323	21.22	10.67	0.06 D	1.45	11.98	-0.83

TABLE 3.—New gravity data on the northern San Francisco Peninsula, California—Continued

STATION NAME	LAT deg min	LON deg min	ELEV ft	OG mGal	AC	FAA mGal	SBA mGal	ITC mGal	TC mGal	CBA 2.67	ISO 2.67
SFE21	37 42.90	122 27.47	333.4	979957.96	P323	22.19	10.82	0.08 D	1.47	12.14	-0.74
SFE22	37 43.00	122 27.30	409.6	979954.48	P323	25.73	11.76	0.18 D	1.67	13.25	0.49
SFE23	37 46.26	122 28.54	265.0	979970.07	P423	22.96	13.93	0.17 D	1.47	15.28	2.87
SFE24	37 43.46	122 27.43	268.7	979962.47	P323	19.80	10.63	0.03 D	1.42	11.93	-0.73
SFE25	37 43.02	122 27.04	345.9	979958.16	E223	23.39	11.59	0.20 D	1.60	13.04	0.46
SFE26	37 42.85	122 27.07	329.1	979959.34	E223	23.24	12.01	0.21 D	1.61	13.48	0.84
SFE27	37 43.47	122 27.07	307.5	979961.72	E223	22.68	12.19	0.04 D	1.42	13.48	1.04
SFE28	37 43.61	122 27.07	317.4	979961.01	E223	22.70	11.87	0.03 D	1.44	13.18	0.78
SFE29	37 43.79	122 27.13	355.1	979958.72	P323	23.69	11.58	0.09 D	1.57	12.99	0.61
SFE30	37 43.84	122 27.43	407.4	979955.03	E223	24.85	10.95	0.20 D	1.73	12.51	-0.05
SFE31	37 43.66	122 27.43	323.4	979960.42	E223	22.60	11.57	0.11 D	1.54	12.97	0.35
SFE32	37 43.69	122 27.70	382.5	979957.09	E223	24.78	11.74	0.31 D	1.80	13.37	0.58
SFE33	37 43.80	122 27.81	366.9	979958.28	E223	24.35	11.83	0.18 D	1.68	13.35	0.52
SFE34	37 43.91	122 27.95	342.3	979958.36	E223	21.95	10.28	0.13 D	1.62	11.75	-1.12
SFE35	37 44.09	122 27.96	358.1	979957.45	E223	22.26	10.05	0.11 D	1.65	11.54	-1.27
SFE36	37 44.27	122 27.99	333.3	979960.32	E223	22.54	11.18	0.09 D	1.64	12.67	-0.09
SFE37	37 43.93	122 27.78	415.0	979955.12	E223	25.52	11.37	0.22 D	1.80	12.99	0.22
SFE38	37 43.88	122 27.61	514.6	979949.40	E223	29.25	11.70	0.30 D	2.09	13.57	0.88
SFE39	37 44.02	122 27.48	520.7	979949.66	E223	29.87	12.11	0.27 D	2.02	13.91	1.36
SFE40	37 44.23	122 27.53	695.1	979938.93	E223	35.24	11.53	0.89 D	3.34	14.58	2.06
SFE41	37 44.09	122 27.68	530.9	979948.95	E223	30.02	11.91	0.39 D	2.22	13.90	1.25
SFE42	37 44.29	122 27.73	451.6	979954.15	E223	27.47	12.07	0.27 D	1.91	13.78	1.17
SFE43	37 41.07	122 28.43	276.0	979952.24	P323	13.74	4.33	0.20 D	1.65	5.85	-8.28
SFE44	37 41.08	122 28.68	345.0	979946.84	P323	14.81	3.05	0.25 D	1.83	4.73	-9.57
SFE45	37 40.95	122 28.72	405.0	979942.09	P323	15.89	2.08	0.10 D	1.83	3.74	-10.66
SFE46	37 40.89	122 28.46	388.0	979945.56	P323	15.98	3.43	0.20 D	1.80	5.07	-9.16
SFE47	37 40.79	122 28.67	389.0	979944.01	P323	16.54	3.28	0.07 D	1.76	4.87	-9.55
SFE48	37 40.74	122 28.89	394.0	979942.34	P323	15.42	1.98	0.05 D	1.80	3.61	-10.97
SFE49	37 40.85	122 28.99	424.0	979939.82	P323	15.56	1.10	0.05 D	1.92	2.84	-11.79
SFE50	37 40.84	122 29.26	449.0	979938.08	P323	16.19	0.87	0.10 D	2.21	2.89	-11.93
SFE51	37 40.73	122 29.14	412.0	979941.20	P323	15.98	1.93	0.04 D	1.94	3.69	-11.07
SFE52	37 40.58	122 29.11	411.0	979942.05	P323	16.96	2.94	0.12 D	2.01	4.77	-10.03
SFE53	37 40.56	122 28.94	382.0	979943.56	P323	15.77	2.74	0.08 D	1.83	4.41	-10.27
SFE54	37 40.44	122 29.20	513.0	979936.79	P323	21.50	4.01	0.20 D	2.57	6.36	-8.57
SFE55	37 40.39	122 28.98	470.0	979938.84	P323	19.58	3.55	0.17 D	2.17	5.52	-9.26
SFE56	37 40.23	122 29.01	558.0	979934.25	P323	23.50	4.47	0.11 D	2.53	6.76	-8.10
SFE57	37 40.27	122 28.80	476.0	979938.45	P323	19.92	3.69	0.16 D	2.12	5.60	-9.09
SFE58	37 40.44	122 28.74	385.0	979943.67	P323	16.34	3.21	0.11 D	1.82	4.86	-9.71
SFE59	37 40.59	122 28.69	338.0	979946.95	P323	14.98	3.46	0.12 D	1.73	5.04	-9.44
SFE60	37 40.52	122 28.17	269.0	979953.22	P323	14.87	5.69	0.06 D	1.54	7.11	-7.02
SFE61	37 40.62	122 28.47	340.0	979947.61	P323	15.79	4.19	0.08 D	1.65	5.69	-8.63
SFE62	37 40.46	122 28.47	324.0	979948.78	P323	15.68	4.63	0.08 D	1.65	6.14	-8.23
SFE63	37 40.46	122 28.60	329.0	979947.75	P323	15.12	3.90	0.34 D	1.95	5.71	-8.75
SFE64	37 40.82	122 29.43	475.0	979937.02	P323	17.60	1.40	0.51 D	2.91	4.11	-10.86
SFE65	37 40.73	122 29.54	493.0	979936.30	P323	18.70	1.89	1.90 D	4.53	6.20	-8.87
SFE66	37 40.65	122 29.45	504.0	979936.53	P323	20.08	2.89	0.79 D	3.40	6.08	-8.96
SFE67	37 40.50	122 29.41	556.0	979933.85	P323	22.51	3.55	1.01 D	3.90	7.21	-7.86
SFE68	37 40.30	122 29.27	649.0	979927.84	P323	25.55	3.41	1.03 D	4.38	7.52	-7.53
SFE69	37 40.01	122 29.29	482.0	979944.22	P323	26.64	10.20	0.97 D	3.41	13.40	-1.76
SFE70	37 39.86	122 29.50	239.0	979964.31	P323	24.09	15.94	0.78 D	2.66	18.50	3.15
SFE71	37 39.68	122 29.30	264.0	979963.37	P323	25.76	16.76	0.35 D	2.24	18.88	3.62
SFE72	37 39.71	122 29.08	370.0	979954.42	P323	26.74	14.13	0.62 D	2.54	16.50	1.41
SFE73	37 39.86	122 29.13	468.0	979945.84	P323	27.16	11.20	0.57 D	2.79	13.79	-1.28
SFE74	37 39.62	122 29.01	382.0	979954.42	P323	28.01	14.98	0.65 D	2.58	17.39	2.32
SFE75	37 39.50	122 29.13	328.9	979959.52	P323	28.28	17.07	0.31 D	2.23	19.15	3.97
SFE76	37 39.96	122 28.96	583.0	979934.68	P323	26.67	6.79	0.16 D	2.72	9.26	-5.67
SFE77	37 39.67	122 28.85	613.0	979935.23	P323	30.47	9.56	0.58 D	3.23	12.53	-2.44
SFE78	37 39.79	122 28.71	609.0	979932.52	P323	27.21	6.44	0.13 D	2.62	8.80	-6.03
SFE79	37 39.57	122 28.61	590.0	979935.22	P323	28.44	8.32	0.11 D	2.45	10.52	-4.30
SFE80	37 39.40	122 28.59	569.0	979937.92	P323	29.42	10.01	0.23 D	2.48	12.25	-2.61
SFE81	37 39.21	122 28.46	674.0	979933.16	P323	34.80	11.82	0.43 D	3.13	14.66	-0.17
SFE82	37 39.27	122 28.70	480.0	979947.92	P323	31.23	14.86	0.41 D	2.45	17.10	2.13
SFE83	37 39.06	122 28.55	630.0	979939.56	P323	37.28	15.80	0.46 D	3.02	18.55	3.61
SFE84	37 39.10	122 28.38	638.0	979936.84	P323	35.26	13.50	0.18 D	2.63	15.86	1.06
SFE85	37 38.77	122 28.61	513.0	979949.73	P323	36.87	19.38	0.85 D	3.01	22.17	7.10
SFE86	37 39.92	122 28.41	467.0	979939.84	P323	20.98	5.06	0.14 D	2.00	6.66	-7.68
SFE87	37 39.86	122 28.05	365.0	979947.32	P323	18.96	6.51	0.07 D	1.70	8.05	-6.24
SFE88	37 41.58	122 27.64	263.3	979956.89	E223	16.45	7.47	0.10 D	1.63	8.99	-4.44
SFE89	37 41.76	122 27.65	327.6	979953.75	E223	19.09	7.92	0.17 D	1.71	9.49	-3.89
SFE90	37 41.93	122 27.66	363.8	979951.76	E223	22.15	9.06	0.24 D	1.83	10.72	-2.62

TABLE 3.—New gravity data on the northern San Francisco Peninsula, California—Continued

STATION NAME	LAT deg min	LON deg min	ELEV ft	OG mGal	AC	FAA mGal	SBA mGal	ITC mGal	TC mGal	CBA 2.67	ISO 2.67
SFE91	37 42.15	122 27.66	396.6	979952.91	E223	24.17	10.65	0.23 D	1.81	12.29	-0.99
SFE92	37 42.29	122 27.52	425.9	979951.82	E223	25.64	11.11	0.18 D	1.77	12.70	-0.44
SFE93	37 42.14	122 27.15	559.0	979942.58	P323	29.13	10.07	0.60 D	2.52	12.35	-0.61
SFE94	37 42.42	122 27.03	356.0	979955.25	P323	22.30	10.16	0.14 D	1.68	11.69	-1.06
SFE95	37 42.37	122 27.68	390.3	979954.22	E223	24.57	11.26	0.11 D	1.65	12.74	-0.48
SFE96	37 42.40	122 27.94	297.7	979958.74	E223	20.34	10.19	0.09 D	1.52	11.58	-1.79
SFE97	37 42.19	122 27.93	302.0	979957.80	P323	20.11	9.81	0.07 D	1.53	11.21	-2.22
SFE98	37 42.19	122 28.11	254.0	979959.39	P323	17.18	8.52	0.06 D	1.47	9.88	-3.87
SFE99	37 42.30	122 28.11	252.0	979961.21	P323	18.65	10.06	0.06 D	1.46	11.41	-2.10
SFF00	37 41.96	122 28.18	211.0	979960.05	P323	14.14	6.94	0.05 D	1.44	8.29	-5.37
SFF01	37 41.97	122 27.89	295.1	979955.92	E223	17.90	7.84	0.08 D	1.56	9.27	-4.21
SFF02	37 41.81	122 28.01	242.0	979957.99	P323	15.21	6.96	0.05 D	1.48	8.33	-5.28
SFF03	37 41.49	122 27.95	190.0	979960.56	P323	13.36	6.88	0.04 D	1.48	8.28	-5.38
SFF04	37 41.38	122 28.08	177.0	979960.58	P323	12.31	6.28	0.02 D	1.44	7.64	-6.15
SFF05	37 41.38	122 27.79	197.0	979960.02	P323	13.63	6.92	0.04 D	1.51	8.34	-5.25
SFF06	37 40.35	122 28.24	279.0	979952.80	P323	15.63	6.11	0.07 D	1.60	7.59	-6.65
SFF07	37 40.15	122 28.06	290.0	979952.77	P323	16.93	7.04	0.10 D	1.63	8.54	-5.83
SFF08	37 40.16	122 28.46	416.0	979942.51	P323	18.50	4.32	0.18 D	1.93	6.07	-8.40
SFF09	37 40.14	122 28.74	540.0	979934.67	P323	22.36	3.94	0.20 D	2.38	6.09	-8.61
SFF10	37 39.72	122 28.21	424.0	979943.25	P323	20.64	8.18	0.11 D	1.85	7.84	-6.62
SFF11	37 39.57	122 28.34	521.0	979937.82	P323	24.55	6.78	0.09 D	2.08	8.64	-5.98
SFF12	37 39.44	122 28.26	518.0	979938.88	P323	25.51	7.85	0.10 D	2.06	9.69	-4.90
SFF13	37 39.20	122 28.16	613.0	979933.92	P323	29.84	8.94	0.04 D	2.31	10.98	-3.63
SFF14	37 39.03	122 28.14	636.0	979934.45	P323	32.79	11.09	0.02 D	2.36	13.18	-1.48
SFF15	37 39.02	122 27.99	608.0	979934.66	P323	30.38	9.64	0.04 D	2.23	11.61	-2.94
SFF16	37 39.01	122 27.72	527.0	979939.22	P323	27.33	9.35	0.07 D	2.01	11.14	-3.20
SFF17	37 38.99	122 27.47	446.0	979944.50	P323	25.02	9.81	0.10 D	1.87	11.49	-2.67
SFF18	37 39.03	122 27.26	378.0	979949.07	P323	23.14	10.25	0.19 D	1.83	11.91	-2.08
SFF19	37 39.17	122 27.14	293.0	979954.50	P323	20.37	10.38	0.29 D	1.82	12.07	-1.79
SFF20	37 39.21	122 27.48	493.0	979941.15	P323	25.77	8.96	0.36 D	2.30	11.04	-3.07
SFF21	37 39.42	122 27.72	464.0	979942.27	P323	23.86	8.03	0.50 D	2.33	10.16	-4.05
SFF22	37 39.22	122 27.68	590.0	979934.27	P323	28.00	7.88	0.24 D	2.51	10.13	-4.13
SFF23	37 39.28	122 27.97	583.0	979934.86	P323	27.87	7.99	0.04 D	2.20	9.94	-4.51
SFF24	37 39.42	122 28.03	552.0	979936.11	P323	25.97	7.15	0.11 D	2.18	9.09	-5.34
SFF25	37 39.73	122 27.91	392.0	979948.09	P323	20.45	7.08	0.35 D	2.02	8.93	-5.30
SFF26	37 40.38	122 27.79	172.0	979960.35	P323	13.07	7.21	0.16 D	1.65	8.78	-5.12
SFF28	37 39.93	122 27.60	204.0	979959.05	P223	15.44	8.48	0.15 D	1.63	10.02	-3.89
SFF29	37 39.97	122 27.82	309.0	979951.71	P323	17.91	7.38	0.09 D	1.62	8.86	-5.22
SFF30	37 39.83	122 27.76	291.0	979953.03	P323	17.74	7.82	0.22 D	1.76	9.45	-4.62
SFF31	37 39.70	122 27.68	183.0	979960.51	P223	15.26	9.02	0.33 D	1.97	10.91	-3.15
SFF32	37 39.52	122 27.41	199.5	979960.01	P323	16.57	9.77	0.32 D	1.90	11.58	-2.36
SFF33	37 39.85	122 27.32	120.0	979965.24	P223	13.85	9.75	0.08 D	1.63	11.33	-2.41
SFF34	37 40.06	122 27.39	180.0	979960.73	P323	14.68	8.54	0.03 D	1.48	9.94	-3.76
SFF35	37 40.18	122 27.12	130.0	979964.51	P323	13.57	9.14	0.04 D	1.55	10.63	-2.86
SFF36	37 39.97	122 27.13	98.4	979966.61	P223	13.01	9.65	0.17 D	1.71	11.32	-2.26
SFF37	37 39.84	122 27.02	130.0	979964.86	E323	14.42	9.99	0.03 D	1.51	11.44	-2.09
SFF38	37 39.62	122 27.19	152.0	979962.60	P223	14.55	9.37	0.07 D	1.58	10.88	-2.85
SFF39	37 39.63	122 26.97	161.5	979963.39	P323	16.22	10.71	0.02 D	1.46	12.10	-1.47
SFF40	37 39.43	122 27.06	187.5	979961.77	P323	17.34	10.94	0.07 D	1.54	12.40	-1.29
SFF41	37 39.46	122 26.00	38.0	979972.37	P323	13.83	12.53	0.01 D	1.62	14.13	1.21
SFF42	37 39.67	122 25.91	107.0	979968.91	P323	16.55	12.90	0.05 D	1.59	14.45	1.64
SFF43	37 39.82	122 25.80	142.0	979967.60	P223	18.32	13.47	0.06 D	1.64	15.05	2.35
SFF44	37 40.16	122 26.20	156.0	979965.51	P323	17.05	11.73	0.07 D	1.82	13.48	0.62
SFF45	37 40.02	122 26.30	123.2	979966.93	P323	15.59	11.39	0.06 D	1.70	13.03	0.04
SFF46	37 39.88	122 26.45	77.0	979969.33	P323	13.84	11.22	0.05 D	1.67	12.85	-0.27
SFF47	37 39.79	122 26.68	74.4	979969.16	P323	13.56	11.03	0.08 D	1.65	12.64	-0.68
SFF48	37 46.06	122 27.57	260.0	979971.10	P323	23.81	14.94	0.04 D	1.40	16.23	4.38
SFF49	37 45.96	122 27.72	269.0	979970.52	P323	24.23	15.05	0.07 D	1.45	16.39	4.38
SFF50	37 48.18	122 27.82	257.0	979971.67	P323	23.93	15.16	0.04 D	1.34	16.39	4.41
SFF51	37 46.16	122 28.12	244.0	979971.83	P323	22.90	14.58	0.03 D	1.32	15.79	3.62
SFF52	37 46.08	122 28.72	202.0	979972.09	P323	19.32	12.43	0.06 D	1.32	13.66	1.09
SFF53	37 46.11	122 29.00	186.0	979970.86	P323	16.54	10.20	0.11 D	1.35	11.47	-1.25
SFF54	37 46.06	122 29.28	183.0	979970.94	P323	16.41	10.17	0.16 D	1.40	11.49	-1.45
SFF55	37 45.97	122 29.50	155.0	979973.07	P323	16.04	10.75	0.06 D	1.31	11.99	-1.14
SFF56	37 46.01	122 30.31	71.0	979976.94	P323	11.95	9.53	0.05 D	1.30	10.80	-2.82
SFF57	37 46.15	122 30.43	41.0	979978.75	P323	10.74	9.34	0.03 D	1.27	10.59	-3.03
SFF58	37 46.07	122 30.05	79.0	979977.10	P323	12.78	10.08	0.01 D	1.26	11.31	-2.10
SFF59	37 46.08	122 29.78	120.0	979974.40	P323	13.92	9.83	0.15 D	1.39	11.16	-2.08
SFF60	37 46.22	122 29.57	130.0	979973.60	P323	13.86	9.42	0.05 D	1.28	10.65	-2.41
SFF61	37 46.26	122 29.33	131.0	979974.12	P323	14.41	9.94	0.03 D	1.26	11.14	-1.75

TABLE 3.—New gravity data on the northern San Francisco Peninsula, California—Continued

STATION NAME	LAT deg min	LON deg min	ELEV ft	OG mGal	AC	FAA mGal	SBA mGal	ITC mGal	TC mGal	CBA 2.67	ISO 2.67
SFF62	37 46.25	122 29.13	149.0	979973.32	P323	15.32	10.24	0.06 D	1.28	11.45	-1.31
SFF63	37 46.21	122 28.71	231.0	979970.99	P323	20.75	12.88	0.11 D	1.38	14.16	1.64
SFF64	37 45.09	122 27.60	396.1	979963.02	E223	29.96	16.45	0.45 D	2.07	18.35	6.09
SFF65	37 45.08	122 27.32	479.4	979958.99	E223	31.77	15.42	0.19 D	1.84	17.05	4.95
SFF66	37 45.15	122 26.79	835.3	979935.15	E223	43.30	14.81	0.88 D	4.25	18.71	6.94
SFF67	37 44.81	122 26.92	628.4	979947.50	E223	36.69	15.26	0.33 D	2.30	17.29	5.35
SFF68	37 44.53	122 27.34	533.2	979952.81	E223	33.45	15.27	0.28 D	1.98	17.02	4.73
SFF69	37 44.66	122 27.49	524.1	979953.42	E223	33.02	15.14	0.21 D	1.93	16.85	4.51
SFF70	37 44.80	122 27.45	466.0	979957.10	E223	31.03	15.14	0.12 D	1.76	16.70	4.44
SFF71	37 46.19	122 28.40	289.0	979968.76	P323	24.01	14.16	0.22 D	1.55	15.58	3.24
SFF72	37 45.41	122 27.56	586.8	979950.64	E223	35.04	15.03	1.36 D	3.32	18.10	5.96
SFF73	37 45.23	122 27.54	611.7	979949.17	E223	36.17	15.31	0.85 D	2.83	17.88	5.69
SFF74	37 45.07	122 27.07	580.6	979951.41	E223	35.72	15.92	0.42 D	2.24	17.91	5.97
SFF75	37 44.94	122 27.64	496.8	979955.71	E223	32.34	15.39	0.31 D	1.98	17.16	4.83
SFF76	37 45.05	122 28.07	720.9	979940.83	E223	38.37	13.78	0.48 D	3.21	16.69	4.09
SFF77	37 44.48	122 27.12	629.7	979946.68	E223	36.48	15.00	0.30 D	2.29	17.02	4.85
SFF78	37 44.36	122 26.96	693.4	979942.31	E223	38.27	14.62	0.33 D	2.69	17.02	4.91
SFF79	37 44.19	122 27.19	766.5	979935.00	E223	38.08	11.94	0.63 D	3.52	15.14	2.82
SFF80	37 43.98	122 26.87	354.6	979960.32	P323	24.97	12.88	0.42 D	1.92	14.64	2.49
SFF81	37 38.97	122 29.50	81.0	979977.71	E223	23.93	21.17	0.11 D	1.80	22.93	7.30
SFF82	37 38.95	122 29.05	189.0	979971.02	E223	27.43	20.98	0.23 D	2.07	22.97	7.68
SFF83	37 39.27	122 29.08	241.0	979965.08	P323	25.91	17.69	0.51 D	2.35	19.94	4.73
SFF84	37 39.41	122 29.31	270.0	979963.33	P423	26.69	17.48	0.51 D	2.39	19.75	4.41
SFF85	37 38.34	122 29.49	38.0	979980.37	P323	23.46	22.16	0.05 D	1.74	23.89	8.06
SFF86	37 38.15	122 29.47	35.0	979979.40	P323	22.49	21.29	0.03 D	1.74	23.02	7.15
SFF87	37 37.80	122 29.57	14.2	979981.61	P223	23.25	22.76	0.01 D	1.71	24.47	8.40
SFF88	37 37.84	122 29.08	75.8	979976.84	E223	24.22	21.63	0.39 D	2.27	23.87	8.19
SFF89	37 38.15	122 28.73	222.0	979967.21	E223	27.89	20.32	1.56 D	3.43	23.65	8.35
SFF90	37 40.15	122 25.21	228.5	979963.43	P323	21.80	14.01	0.44 D	2.39	16.30	4.11
SFF91	37 40.03	122 24.60	137.5	979969.02	E223	19.01	14.32	0.34 D	2.30	16.56	4.74
SFF92	37 39.89	122 24.20	132.2	979969.72	P323	19.41	14.90	0.37 D	2.02	16.86	5.26
SFF93	37 39.70	122 24.40	47.7	979974.98	P223	17.00	15.38	0.08 D	1.73	17.09	5.32
SFF94	37 39.45	122 24.64	63.0	979974.71	P323	18.53	16.39	0.07 D	1.50	17.86	5.85
SFF95	37 39.66	122 24.68	187.3	979967.07	E323	22.28	15.89	0.29 D	1.73	17.54	5.55
SFF96	37 39.64	122 25.17	147.7	979968.27	E223	19.79	14.75	0.24 D	1.72	16.40	4.08
SFF97	37 39.49	122 25.09	73.0	979972.86	P323	17.57	15.08	0.10 D	1.62	16.67	4.37
SFF98	37 39.26	122 25.16	17.3	979976.00	P223	15.81	15.22	0.02 D	1.55	16.76	4.36
SFF99	37 39.27	122 24.93	30.0	979976.43	P323	17.41	16.39	0.06 D	1.54	17.92	5.67
SFG00	37 39.06	122 25.02	12.0	979976.34	P323	15.94	15.53	0.01 D	1.47	16.99	4.62
SFG01	37 39.08	122 25.33	17.9	979974.87	P223	14.99	14.38	0.01 D	1.52	15.89	3.33
SFG02	37 39.03	122 25.65	41.6	979972.33	P223	14.76	13.34	0.02 D	1.50	14.82	2.01
SFG03	37 39.12	122 25.95	62.4	979970.67	P223	14.92	12.79	0.03 D	1.51	14.27	1.29
SFG04	37 40.03	122 25.57	246.7	979962.36	P323	22.62	14.20	0.48 D	2.16	16.26	3.76
SFG05	37 39.90	122 25.41	313.3	979958.81	P223	25.52	14.83	0.43 D	2.00	16.70	4.26
SFG06	37 39.83	122 25.65	151.8	979967.78	P323	19.40	14.22	0.19 D	1.80	15.96	3.35
SFG07	37 39.66	122 25.71	96.1	979970.07	P323	16.70	13.43	0.07 D	1.65	15.03	2.34
SFG08	37 39.71	122 25.45	118.0	979969.83	P223	18.45	14.43	0.26 D	1.86	16.23	3.73
SFG09	37 39.48	122 25.32	67.8	979972.28	P223	16.52	14.20	0.07 D	1.60	15.77	3.31
SFG10	37 39.30	122 25.38	22.2	979974.89	P223	15.09	14.34	0.02 D	1.60	15.93	3.38
SFG11	37 39.41	122 25.57	27.9	979974.27	P223	14.85	13.90	0.05 D	1.67	15.56	2.90
SFG12	37 39.46	122 25.78	33.3	979973.27	P323	14.28	13.15	0.04 D	1.66	14.79	2.01
SFG13	37 39.24	122 26.10	51.2	979971.33	P223	14.36	12.61	0.03 D	1.57	14.16	1.11
SFG14	37 38.90	122 25.98	72.3	979969.82	P323	15.32	12.86	0.02 D	1.50	14.32	1.25
SFG15	37 38.73	122 25.80	66.5	979970.25	P223	15.64	13.31	0.03 D	1.49	14.77	1.78
SFG17	37 38.44	122 25.96	135.0	979965.65	F423	17.72	13.12	0.10 D	1.53	14.59	1.39
SFG18	37 38.30	122 25.90	84.3	979969.12	P223	16.63	13.75	0.06 D	1.59	15.30	2.13
SFG19	37 38.48	122 25.63	49.7	979971.41	P323	15.39	13.70	0.04 D	1.53	15.21	2.27
SFG20	37 41.28	122 27.11	307.7	979955.15	P223	19.32	8.83	0.21 D	2.01	10.71	-2.45
SFG21	37 41.18	122 26.92	344.0	979953.27	P223	21.01	9.28	0.25 D	2.17	11.30	-1.77
SFG22	37 41.17	122 26.75	410.4	979949.61	P223	23.60	9.60	0.58 D	2.60	12.03	-0.94
SFG23	37 41.03	122 27.17	249.3	979957.67	P223	16.71	8.21	0.06 D	1.74	9.84	-3.43
SFG24	37 41.15	122 27.14	285.5	979956.17	P223	18.45	8.71	0.07 D	1.81	10.39	-2.83
SFG25	37 40.75	122 26.94	246.4	979957.88	P223	17.06	8.66	0.07 D	1.76	10.31	-2.90
SFG26	37 40.90	122 26.81	321.8	979953.91	P223	19.97	8.99	0.13 D	1.99	10.84	-2.24
SFG27	37 40.65	122 26.76	257.5	979958.13	P223	18.50	9.72	0.15 D	1.88	11.48	-1.63
SFG28	37 40.42	122 26.76	191.8	979961.73	P223	16.26	9.71	0.06 D	1.69	11.32	-1.85
SFG29	37 40.33	122 26.88	175.7	979962.06	P223	15.20	9.21	0.07 D	1.62	10.75	-2.53
SFG30	37 40.25	122 26.64	167.6	979963.29	P223	15.79	10.07	0.05 D	1.66	11.66	-1.48
SFG31	37 40.11	122 26.48	156.7	979964.40	P223	16.08	10.73	0.05 D	1.63	12.29	-0.79
SFG32	37 40.38	122 27.23	103.1	979965.87	P223	12.11	8.60	0.10 D	1.70	10.25	-3.25

TABLE 3.—New gravity data on the northern San Francisco Peninsula, California—Continued

STATION NAME	LAT deg min	LON deg min	ELEV ft	OG mGal	AC	FAA mGal	SBA mGal	ITC mGal	TC mGal	CBA 2.67	ISO 2.67
SFG33	37 40.21	122 27.31	165.2	979961.80	P223	14.13	8.50	0.04 D	1.50	9.93	-3.67
SFG34	37 40.25	122 27.45	179.3	979960.56	P223	14.16	8.04	0.05 D	1.50	9.47	-4.22
SFG35	37 40.13	122 27.63	237.7	979956.36	P223	15.62	7.52	0.13 D	1.58	8.99	-4.87
SFG36	37 40.56	122 27.00	190.1	979961.06	P223	15.22	8.74	0.07 D	1.66	10.31	-3.00
SFG37	37 40.48	122 27.32	103.0	979965.79	P223	11.88	8.36	0.05 D	1.65	9.97	-3.57
SFG38	37 40.40	122 27.45	141.5	979962.97	P223	12.79	7.97	0.09 D	1.59	9.49	-4.16
SFG39	37 40.27	122 27.75	223.3	979956.96	P223	14.67	7.05	0.16 D	1.61	8.56	-5.34
SFG40	37 40.43	122 27.67	158.1	979961.42	P223	12.76	7.37	0.08 D	1.57	8.87	-4.93
SFG41	37 40.50	122 27.58	140.4	979962.84	P223	12.41	7.62	0.08 D	1.57	9.13	-4.59
SFG42	37 40.75	122 27.49	150.4	979962.55	P223	12.70	7.57	0.05 D	1.57	9.08	-4.50
SFG43	37 40.81	122 27.38	169.0	979961.61	P223	13.43	7.66	0.05 D	1.59	9.18	-4.31
SFG44	37 40.89	122 27.27	204.5	979959.78	P223	14.82	7.85	0.05 D	1.63	9.39	-4.00
SFG45	37 40.82	122 27.92	199.9	979958.55	P223	13.26	6.44	0.07 D	1.51	7.86	-6.00
SFG46	37 40.87	122 28.09	228.2	979956.17	P223	13.46	5.68	0.11 D	1.55	7.13	-6.83
SFG47	37 41.53	122 26.83	954.4	979913.25	P223	37.88	5.33	2.77 D	7.12	12.06	-0.91
SFG48	37 41.39	122 26.44	1009.3	979911.60	P223	41.60	7.18	1.13 D	5.51	12.27	-0.47
SFG49	37 38.49	122 26.85	405.2	979948.36	P223	25.77	11.95	0.30 D	1.99	13.76	-0.09
SFG50	37 38.29	122 26.69	482.9	979943.13	P223	28.14	11.67	0.29 D	2.20	13.67	-0.14
SFG51	37 38.24	122 27.05	420.6	979947.23	P223	26.45	12.11	0.10 D	1.82	13.75	-0.33
SFG52	37 38.37	122 27.28	396.3	979948.89	P223	25.64	12.13	0.20 D	1.91	13.86	-0.33
SFG53	37 38.25	122 27.34	421.0	979948.04	P223	27.29	12.93	0.27 D	2.01	14.76	0.47
SFG54	37 38.06	122 27.26	522.1	979943.02	P223	32.06	14.25	0.22 D	2.09	16.12	1.82
SFG55	37 38.02	122 26.94	495.5	979943.13	P223	29.72	12.82	0.10 D	1.95	14.56	0.48
SFG56	37 38.08	122 26.70	485.0	979942.92	P223	28.43	11.89	0.32 D	2.20	13.89	0.01
SFG57	37 38.04	122 26.53	309.0	979955.58	P323	24.60	14.06	0.38 D	2.03	15.95	2.21
SFG58	37 38.16	122 26.35	210.2	979961.57	P323	21.12	13.95	0.27 D	1.88	15.74	2.16
SFG59	37 38.65	122 26.17	101.9	979967.94	P223	16.59	13.12	0.08 D	1.60	14.67	1.39
SFG60	37 38.64	122 26.45	185.5	979962.47	P223	19.00	12.67	0.12 D	1.62	14.21	0.71
SFG61	37 38.42	122 26.38	219.7	979960.22	P223	20.28	12.79	0.18 D	1.70	14.39	0.87
SFG62	37 38.27	122 26.29	187.1	979962.57	P223	19.78	13.40	0.15 D	1.72	15.04	1.55
SFG63	37 38.44	122 26.14	119.8	979967.17	P223	17.81	13.73	0.09 D	1.62	15.29	1.98
SFG64	37 38.00	122 27.49	625.0	979940.94	P323	39.74	18.43	0.11 D	2.25	20.41	5.91
SFG65	37 38.12	122 27.62	700.2	979936.12	P223	41.82	17.93	0.28 D	2.77	20.41	5.83
SFG66	37 37.80	122 27.55	695.0	979938.45	P323	44.12	20.42	0.18 D	2.55	22.68	8.05
SFG67	37 37.68	122 27.39	690.3	979938.34	P223	43.75	20.21	0.46 D	2.79	22.71	8.16
SFG68	37 37.85	122 27.17	608.2	979939.82	E223	37.26	16.52	0.21 D	2.30	18.56	4.24
SFG69	37 37.69	122 27.11	589.1	979941.99	P223	37.87	17.77	0.19 D	2.22	19.74	5.41
SFG70	37 37.49	122 27.26	614.9	979942.80	P223	41.39	20.42	0.18 D	2.30	22.46	7.96
SFG71	37 37.54	122 26.92	498.0	979946.72	P323	34.25	17.26	0.32 D	2.21	19.26	5.06
SFG72	37 37.55	122 26.61	489.0	979945.39	P323	30.18	14.18	0.09 D	1.94	15.92	1.95
SFG73	37 37.68	122 26.75	555.8	979940.20	P323	32.96	14.00	0.22 D	2.24	16.01	1.96
SFG74	37 37.81	122 26.92	539.1	979941.14	P323	32.13	13.75	0.12 D	2.05	15.57	1.43
SFG75	37 37.89	122 26.75	412.0	979948.51	P323	27.43	13.38	0.21 D	1.96	15.16	1.19
SFG76	37 37.79	122 26.51	396.5	979949.81	P323	27.42	13.90	0.24 D	1.98	15.71	1.89
SFG77	37 37.99	122 26.26	194.3	979962.33	P323	20.64	14.01	0.29 D	1.93	15.85	2.30
SFG78	37 37.67	122 26.39	456.0	979945.54	P323	28.92	13.37	0.46 D	2.29	15.46	1.69
SFG79	37 37.80	122 26.11	225.6	979959.84	P323	21.36	13.67	0.17 D	1.78	15.35	1.84
SFG80	37 37.50	122 26.38	425.4	979947.64	P323	28.39	13.89	0.30 D	2.07	15.77	1.95
SFG81	37 37.64	122 26.19	224.2	979960.86	P223	22.49	14.84	0.39 D	2.09	16.83	3.23
SFG82	37 38.01	122 25.66	120.0	979966.50	P323	17.79	13.69	0.03 D	1.48	15.12	2.02
SFG83	37 38.46	122 25.41	56.1	979970.98	P223	15.60	13.69	0.02 D	1.45	15.11	2.30
SFG84	37 38.25	122 25.67	82.9	979969.17	P223	16.61	13.79	0.03 D	1.50	15.25	2.22
SFG85	37 38.73	122 25.48	25.7	979973.22	P223	14.59	13.71	0.02 D	1.52	15.22	2.45
SFG86	37 38.83	122 25.35	27.5	979973.41	P223	14.80	13.86	0.01 D	1.48	15.33	2.67
SFG87	37 39.40	122 24.39	22.0	979976.71	P223	16.75	16.00	0.02 D	1.46	17.45	5.60
SFG88	37 39.25	122 24.56	27.2	979977.05	P323	17.80	16.88	0.03 D	1.42	18.28	6.26
SFG89	37 38.84	122 24.85	10.2	979976.04	P223	15.79	15.44	0.01 D	1.40	16.83	4.52
SFG90	37 38.89	122 25.06	15.0	979975.28	P223	15.41	14.90	0.01 D	1.44	16.33	3.88
SFG91	37 38.67	122 24.91	12.5	979975.16	P223	15.37	14.95	0.01 D	1.41	16.35	3.96
SFG92	37 38.31	122 24.90	29.4	979973.02	E323	15.35	14.34	0.01 D	1.38	15.71	3.22
SFG93	37 38.45	122 24.68	13.1	979974.95	P323	15.54	15.09	0.01 D	1.34	16.43	4.13
SFG94	37 38.75	122 24.53	9.5	979976.42	P324	16.23	15.91	0.01 D	1.34	17.25	5.13
SFG95	37 38.45	122 24.31	5.7	979976.31	P223	16.20	16.01	0.01 D	1.29	17.30	5.26
SFG96	37 38.24	122 24.62	17.1	979974.01	E223	15.28	14.70	0.01 D	1.33	16.02	3.70
SFG97	37 37.96	122 24.55	16.8	979973.62	E223	15.27	14.70	0.01 D	1.33	16.02	3.67
SFG98	37 37.60	122 24.42	9.8	979973.59	E223	15.10	14.77	0.01 D	1.36	16.13	3.78
SFG99	37 37.51	122 24.84	43.2	979971.58	E223	16.37	14.90	0.02 D	1.46	16.34	3.68
SFH00	37 37.68	122 25.07	79.0	979969.23	P323	17.14	14.45	0.05 D	1.46	15.87	3.08
SFH01	37 37.45	122 25.35	108.8	979967.88	E223	18.93	15.22	0.06 D	1.61	16.78	3.74
SFH02	37 37.88	122 24.90	40.9	979971.51	E223	15.54	14.15	0.01 D	1.40	15.53	2.92

TABLE 3.—*New gravity data on the northern San Francisco Peninsula, California—Continued*

STATION NAME	LAT deg min		LON deg min		ELEV ft	OG mGal	AC	FAA mGal	SBA mGal	ITC mGal	TC mGal	CBA 2.67	ISO 2.67
SFH03	37	38.27	122	25.13	44.3	979971.69	P323	15.47	13.96	0.02 D	1.41	15.35	2.69
SFH04	37	38.51	122	25.13	37.6	979972.42	P323	15.23	13.95	0.01 D	1.41	15.34	2.74
SFH05	37	38.35	122	23.99	11.7	979976.31	P323	16.92	16.52	0.01 D	1.24	17.75	5.89
SFH06	37	38.76	122	24.08	10.7	979976.38	P323	16.29	15.93	0.01 D	1.26	17.18	5.36
SFH07	37	38.65	122	23.84	9.9	979976.73	P223	16.73	16.39	0.01 D	1.22	17.61	5.94
SFH08	37	38.84	122	23.59	9.0	979976.26	P323	15.89	15.59	0.01 D	1.20	16.78	5.32
SFH09	37	38.95	122	23.94	2.9	979976.62	P223	15.52	15.43	0.01 D	1.25	16.67	5.00
SFH10	37	39.43	122	23.26	40.2	979975.34	P323	17.05	15.68	0.04 D	1.22	16.88	5.80

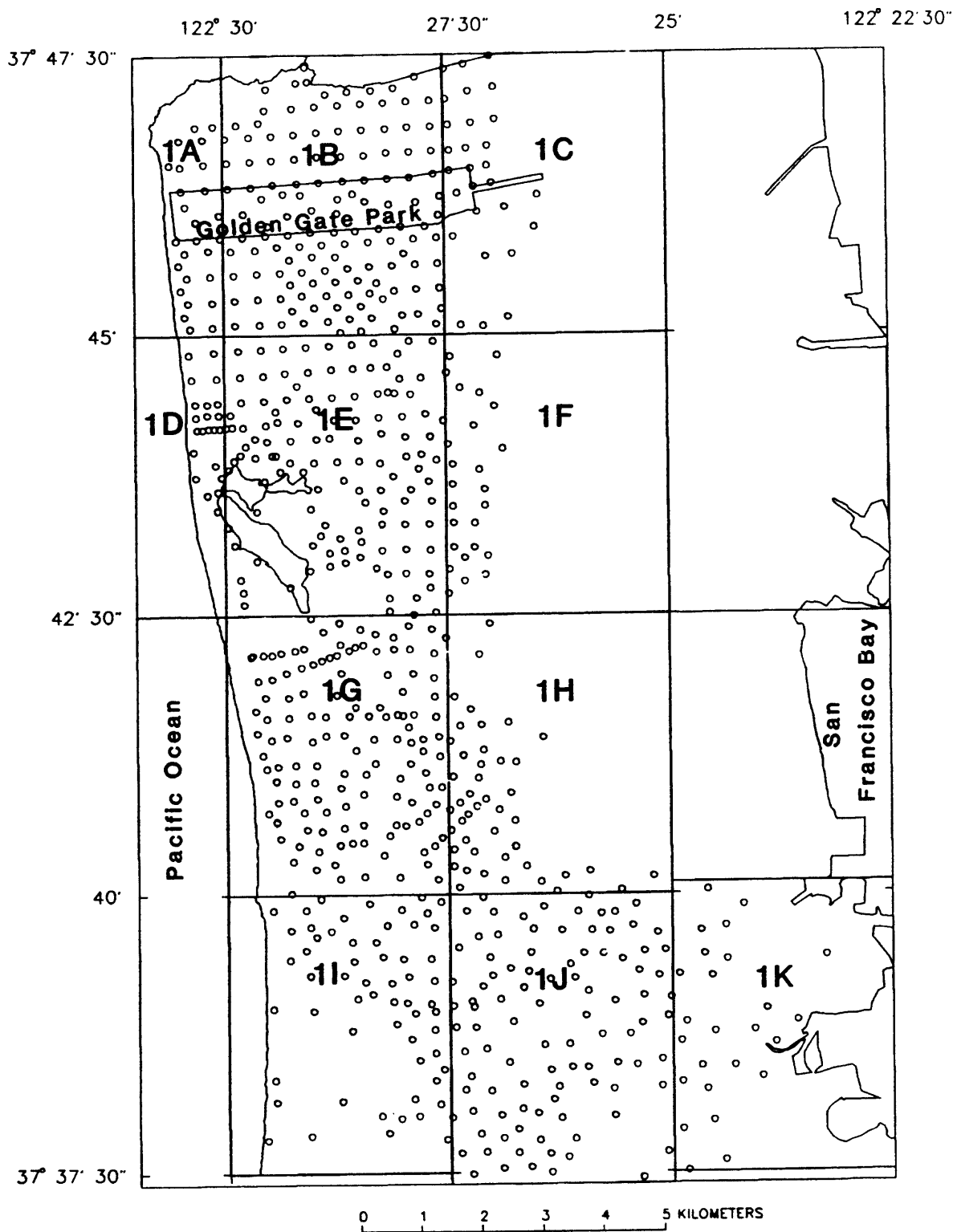


Figure 1. -- Index to maps showing gravity station locations.

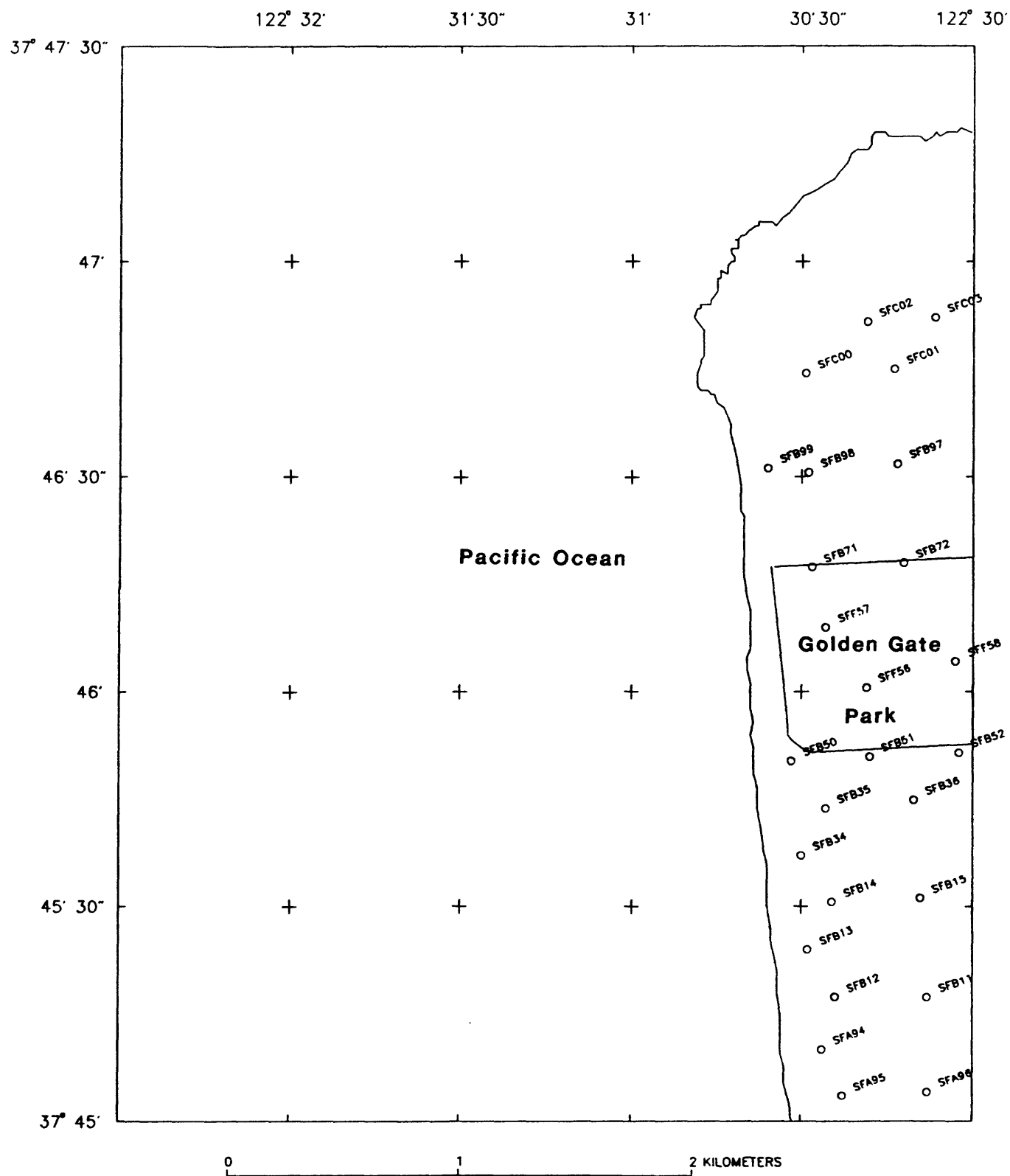


Figure 1A. -- Gravity station locations.

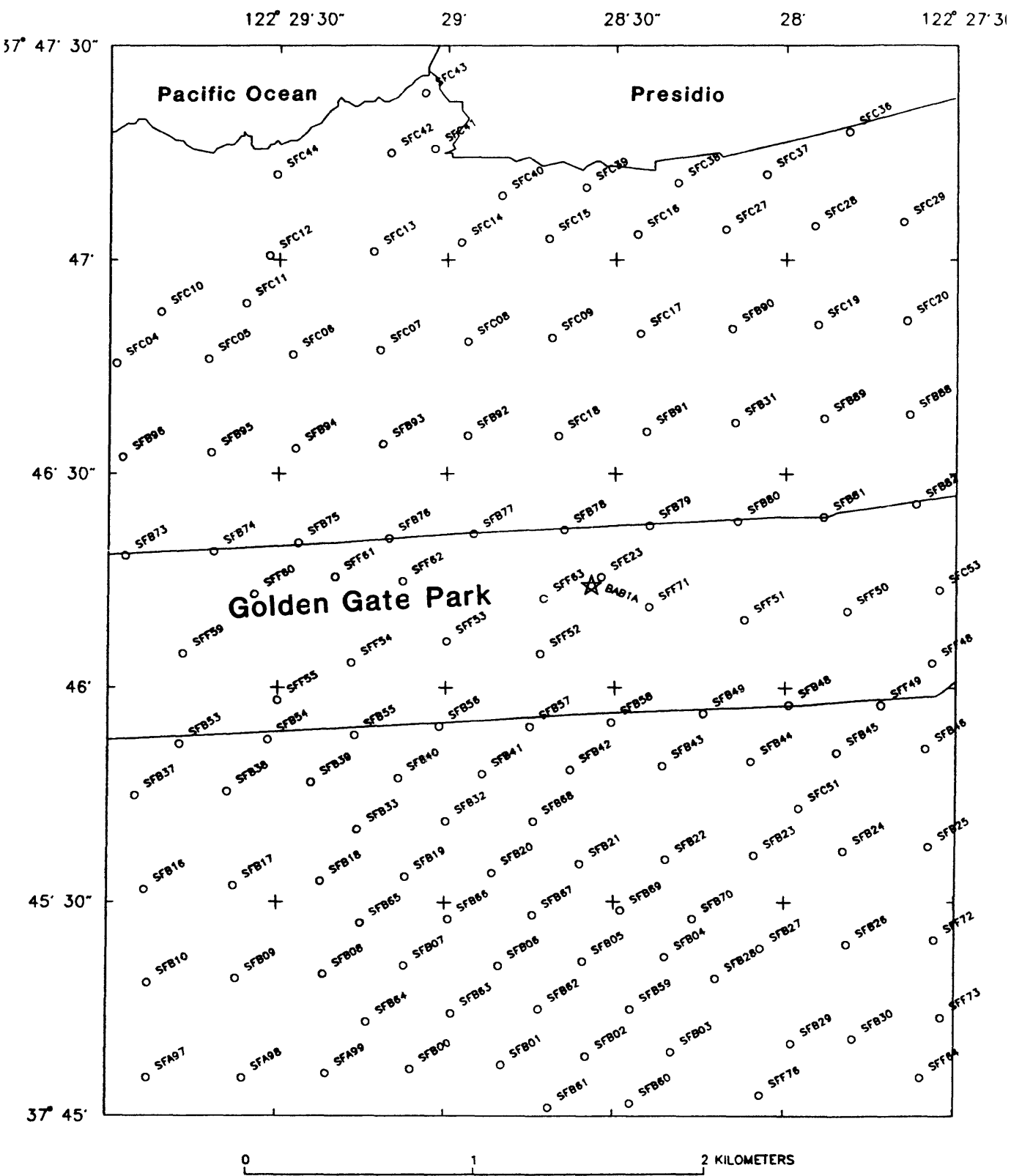


Figure 1B. -- Gravity station locations. Star indicates base station.

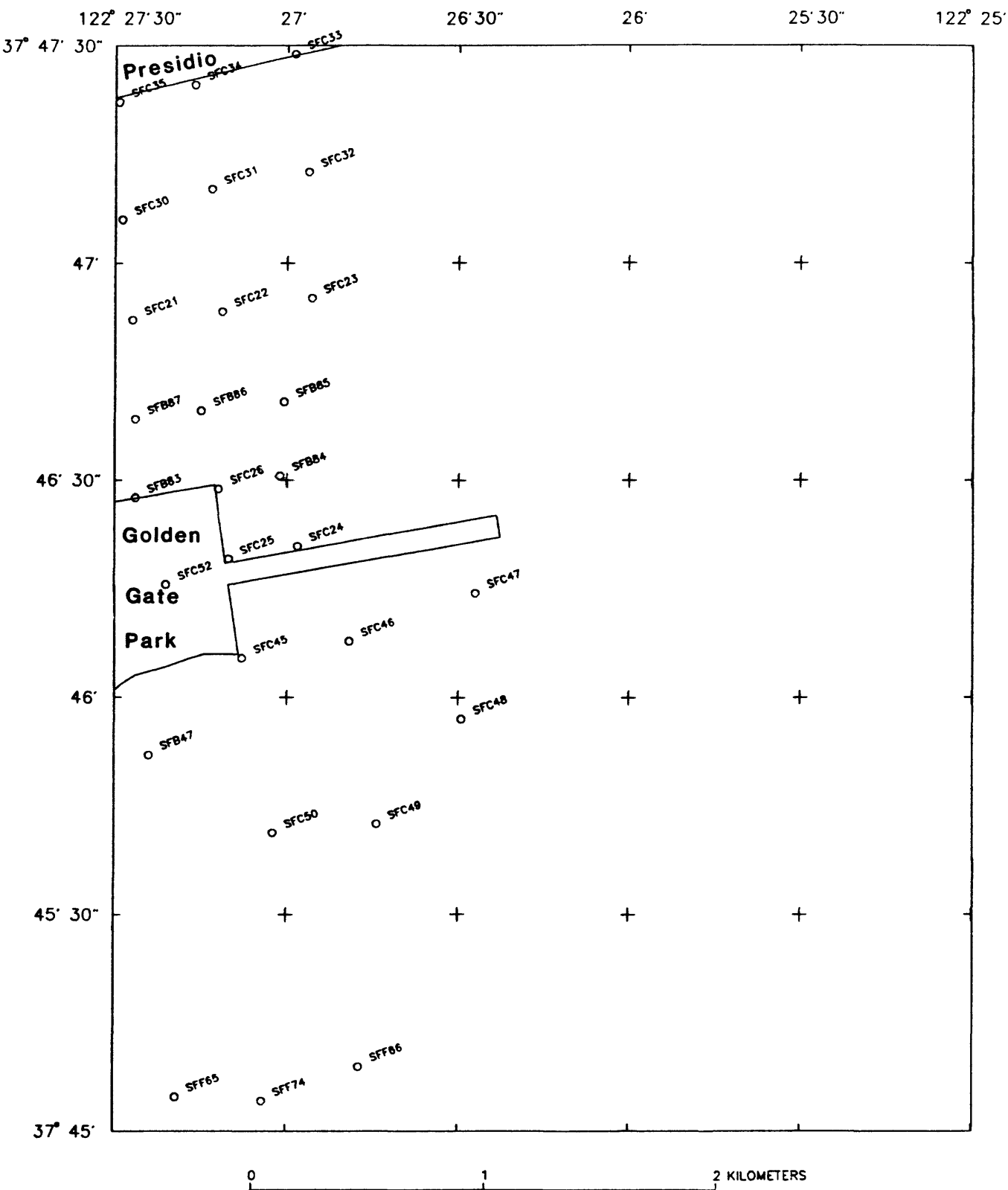


Figure 1C. -- Gravity station locations.

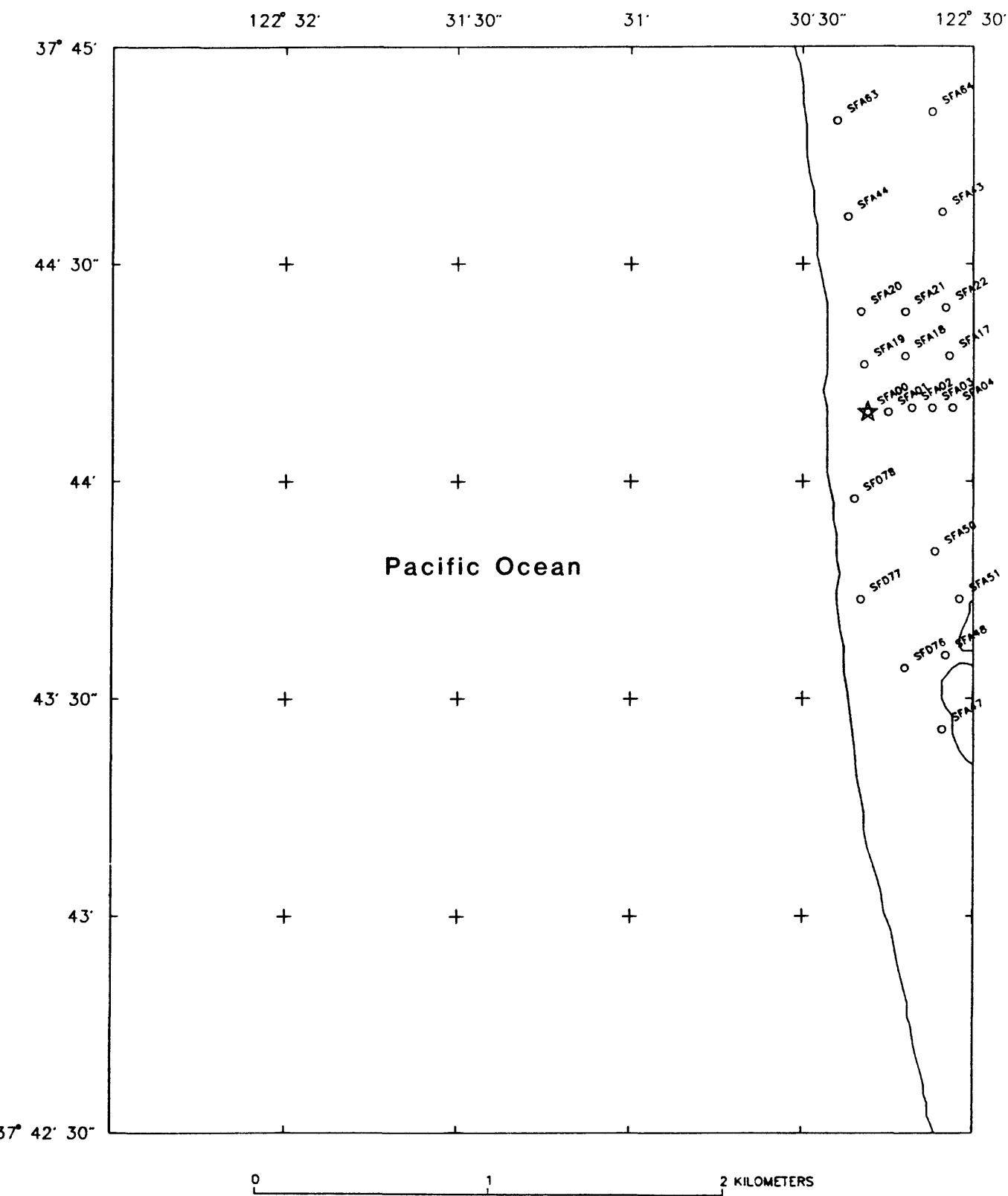


Figure 1D. -- Gravity station locations. Star indicates base station.

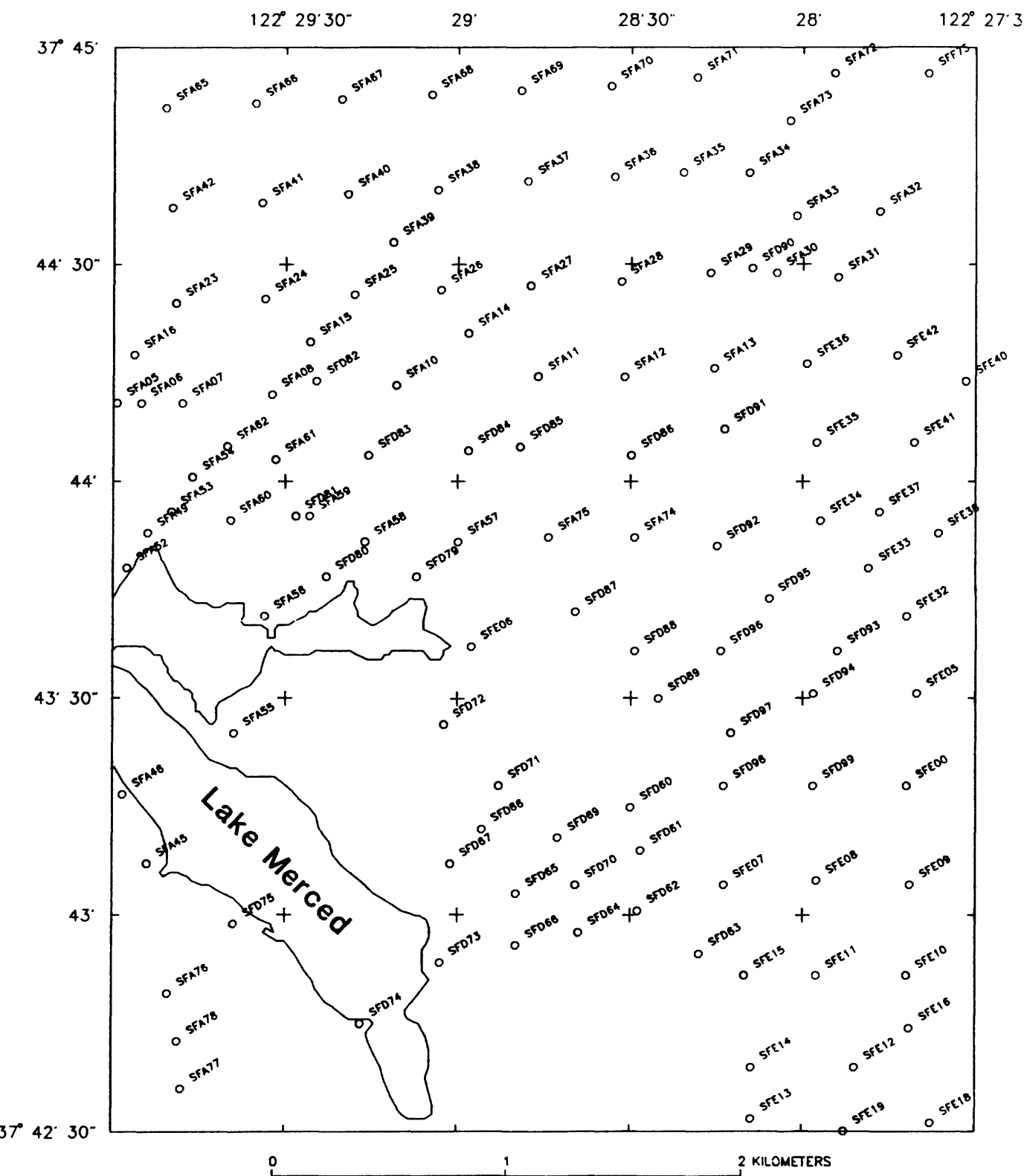


Figure 1E. -- Gravity station locations.

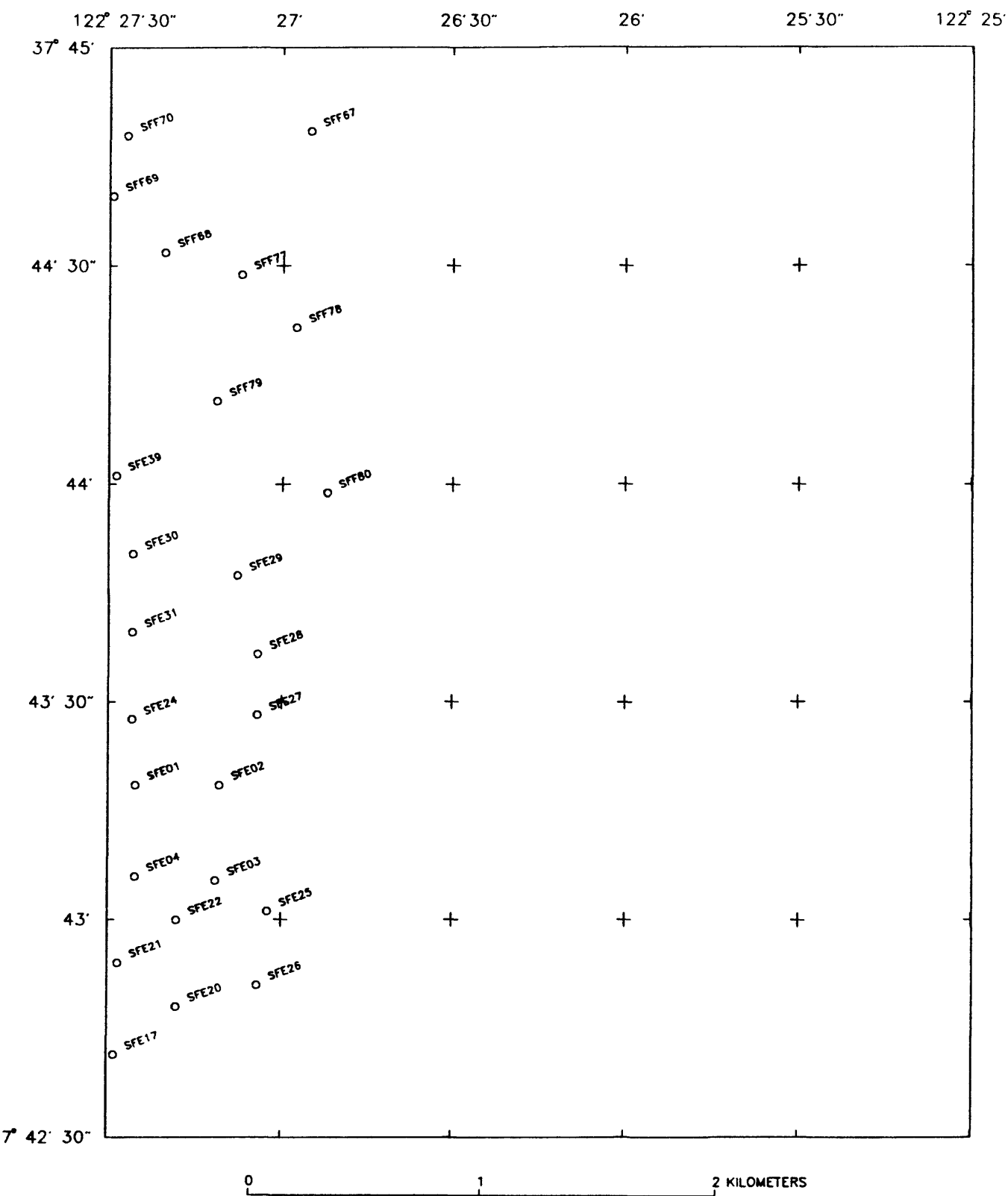


Figure 1F. -- Gravity station locations.

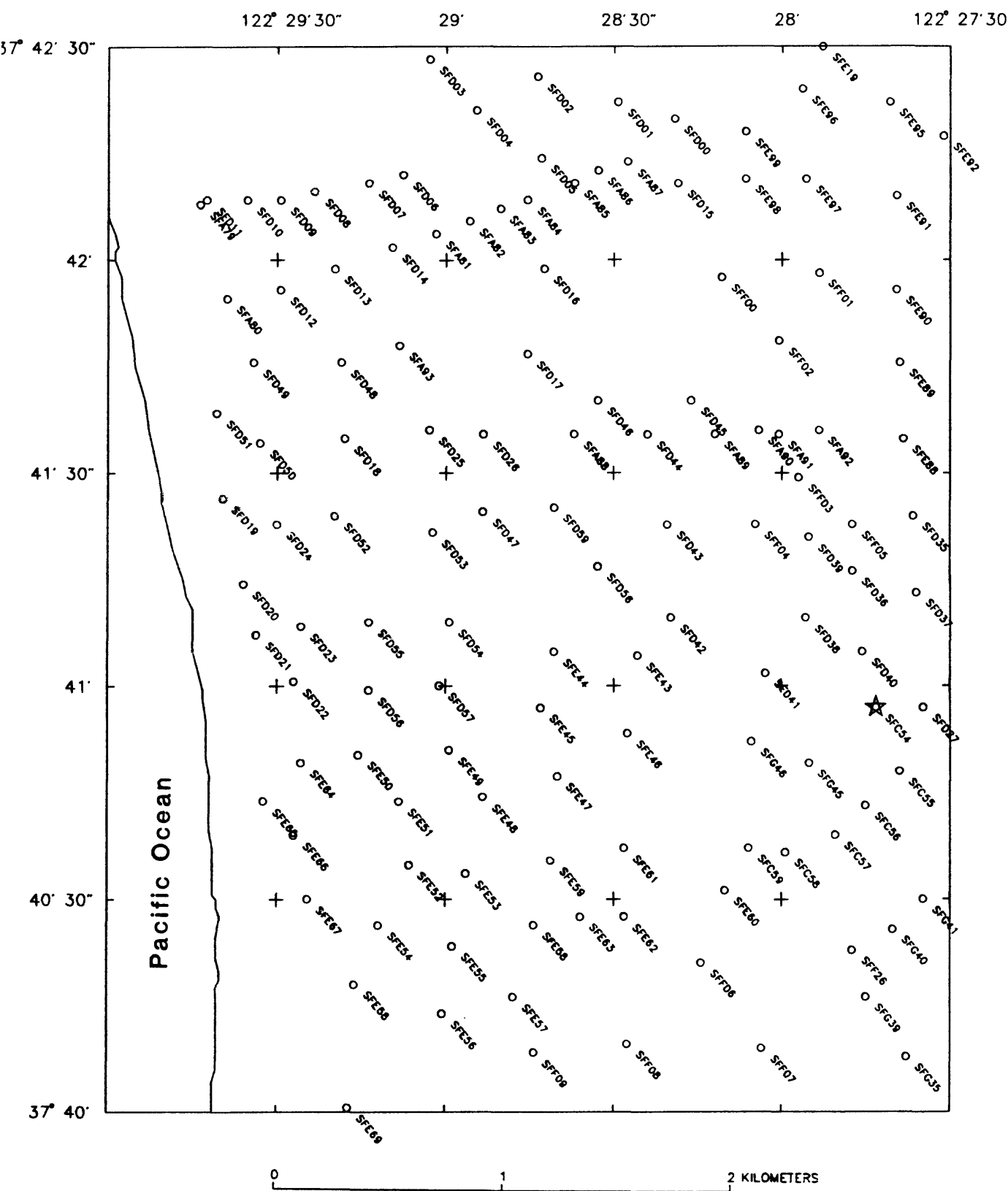


Figure 1G. -- Gravity station locations. Star indicates base station.

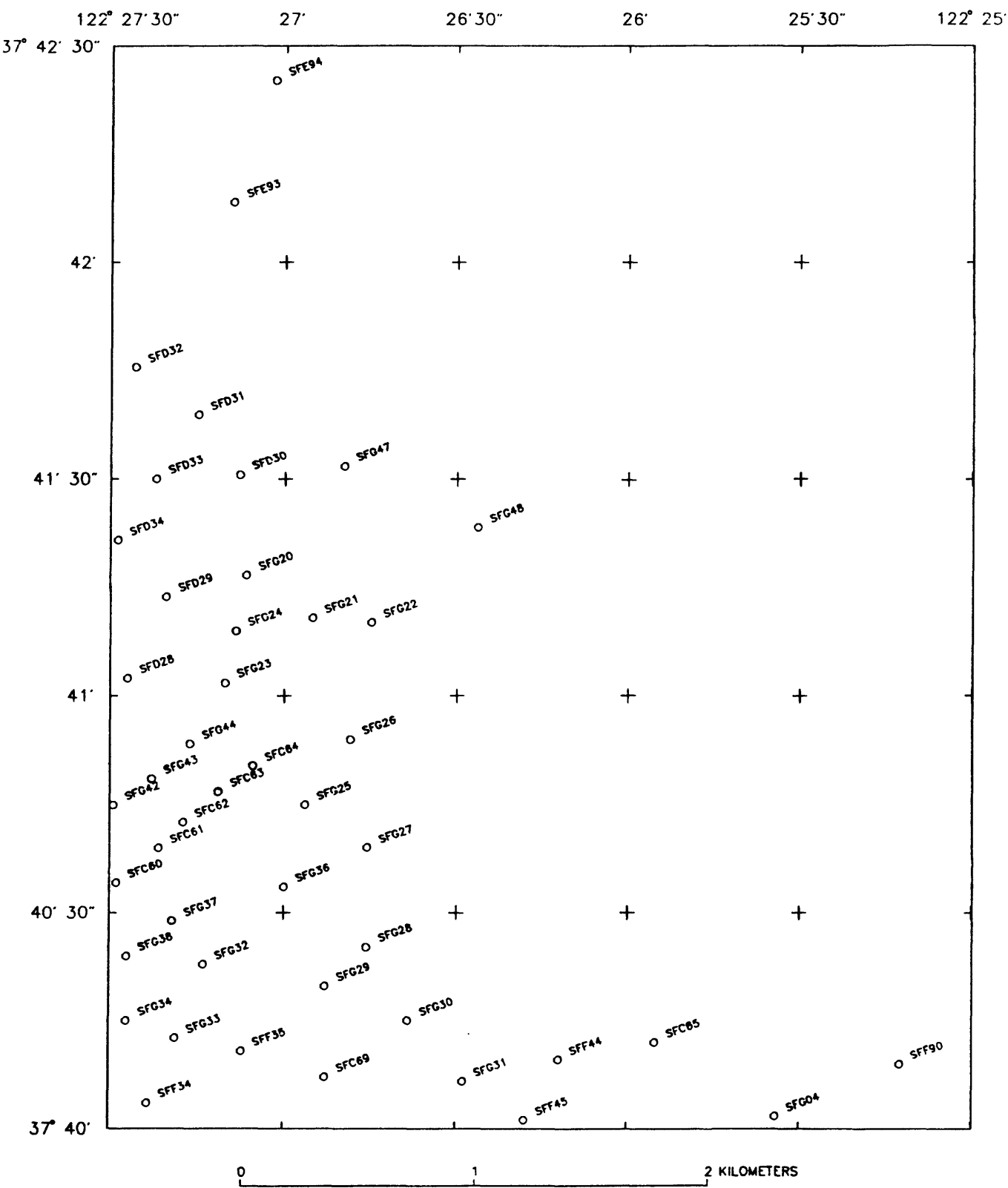
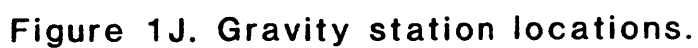


Figure 1H. -- Gravity station locations.



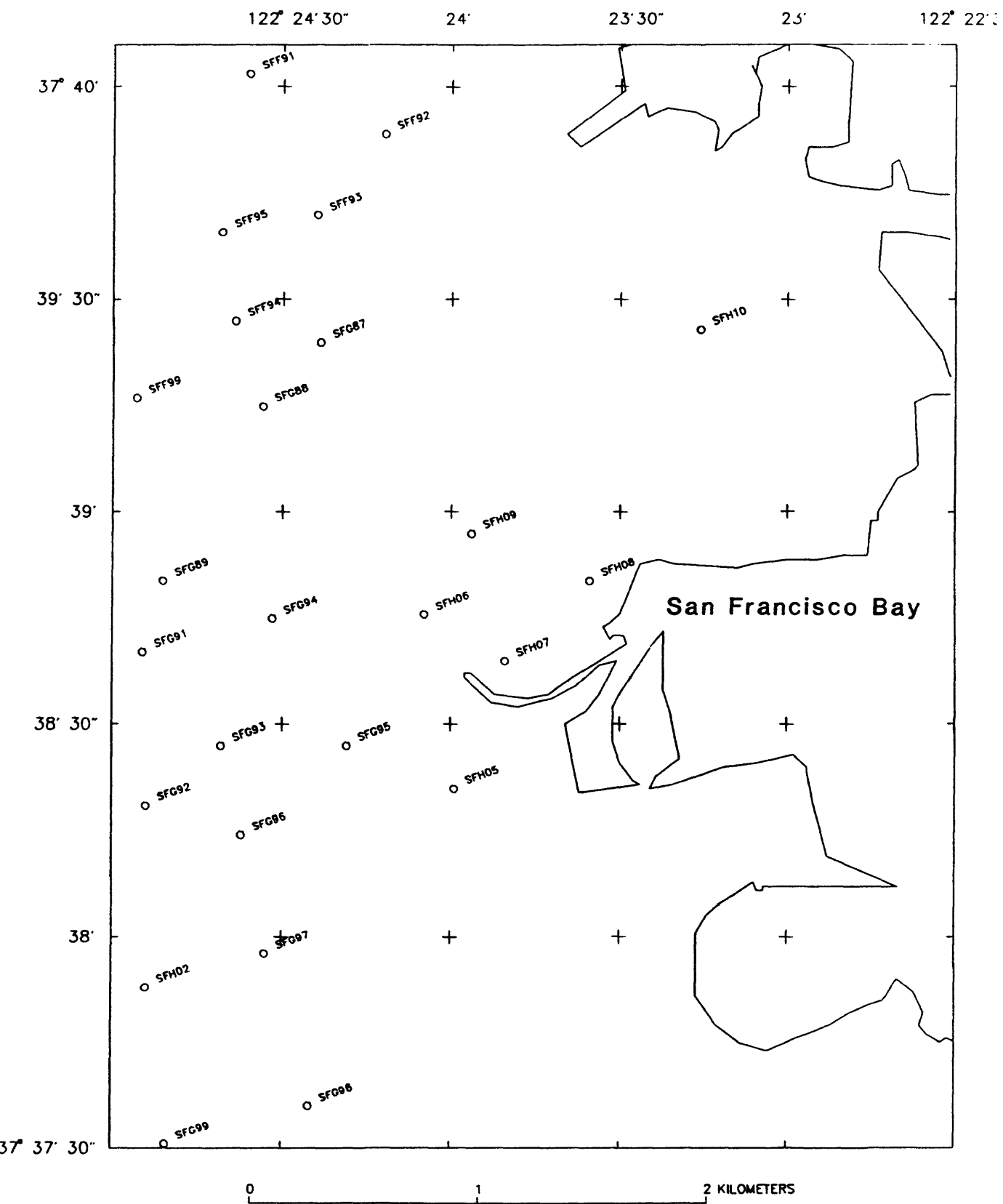


Figure 1K. -- Gravity station locations.

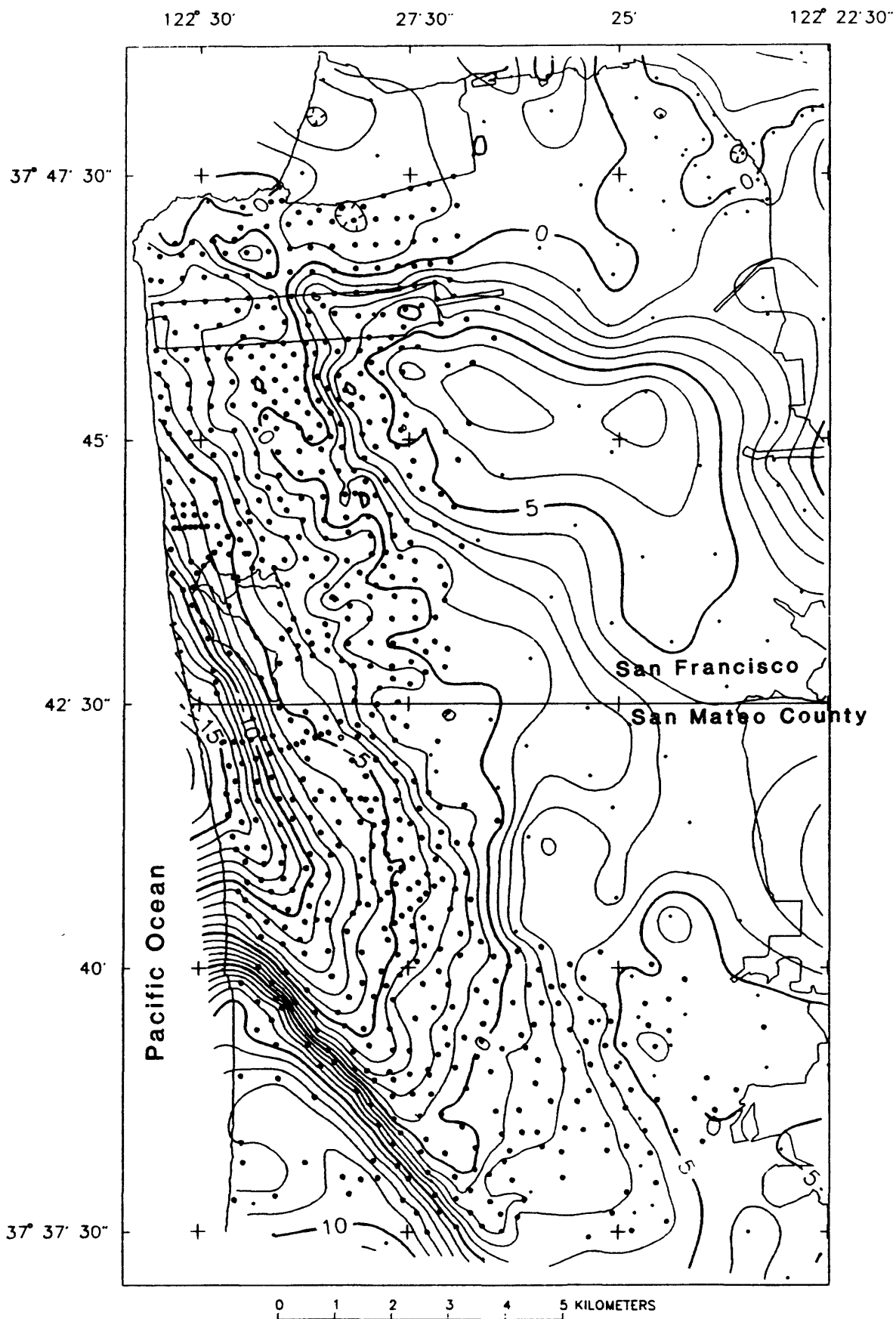


Figure 2. -- Isostatic residual gravity map. Stations listed in this report are indicated by filled circles, others by small diamonds. Contour interval 1 mGal.