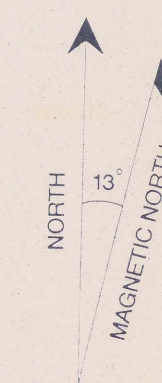
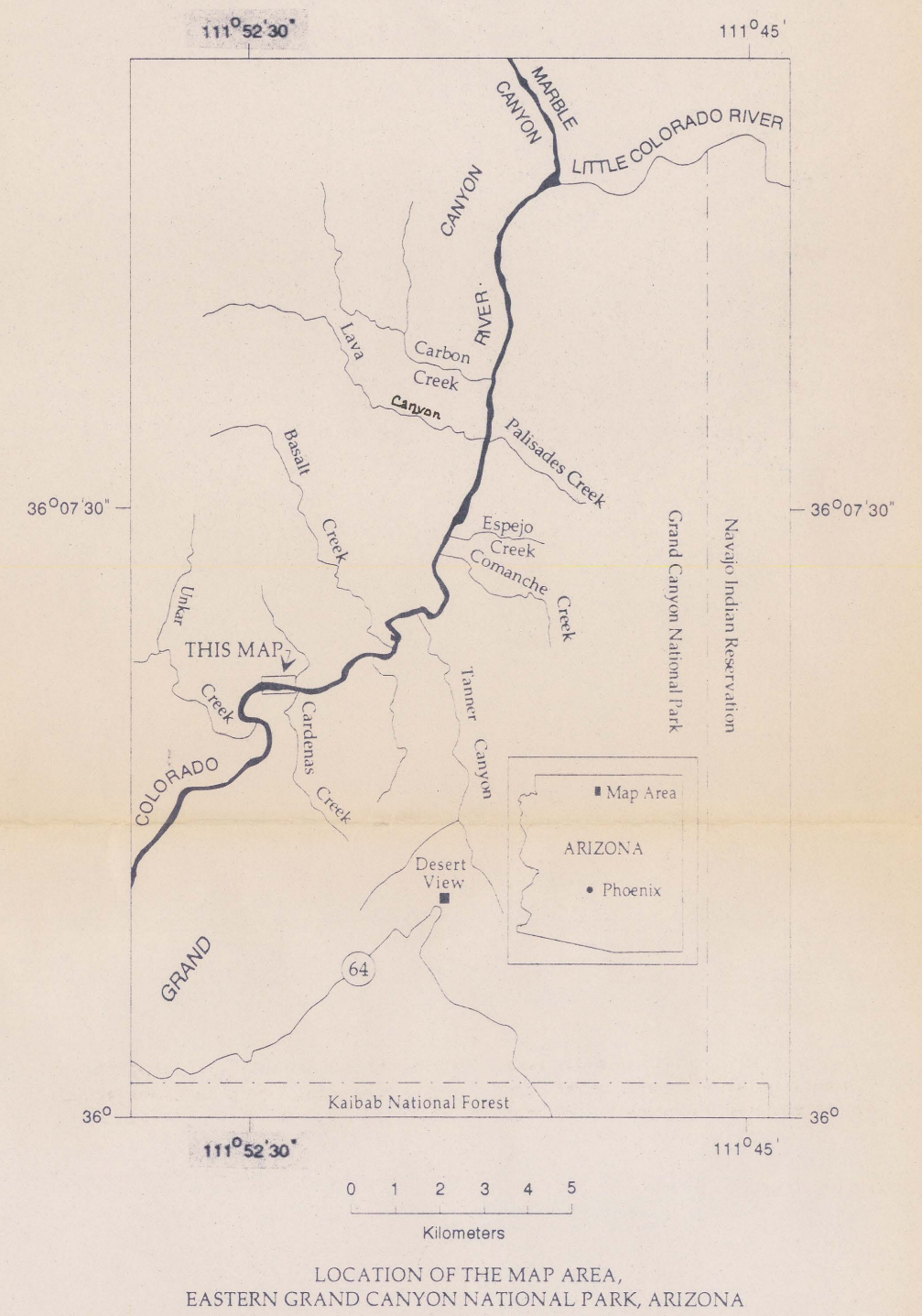


Compiled by Photogrammetry Section, Branch of Astrogeology, Flagstaff, Arizona
Aerial Photography of 22 October 1984, Approximate Scale 1:3,200
Water Level at Approximately 140 m³/s


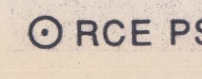
SCALE 1:1,000
0 50 100 METERS
CONTOUR INTERVAL 1 METER



UPPER UNKAR ARCHEOLOGIC AREA,
GRAND CANYON NATIONAL PARK, ARIZONA



EXPLANATION

-  Terrace-based stream
-  Robert C. Euler
- repeat photo site