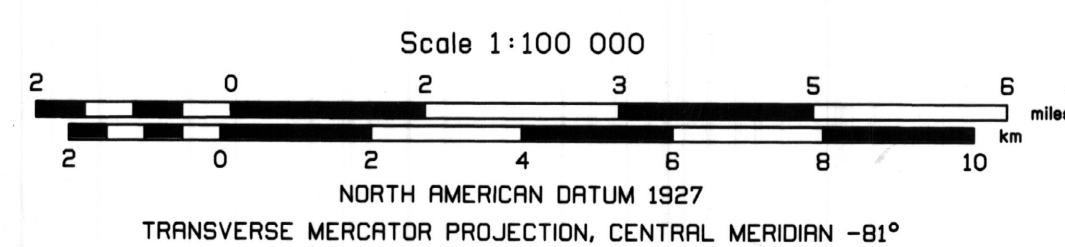




## DATA PROCESSING

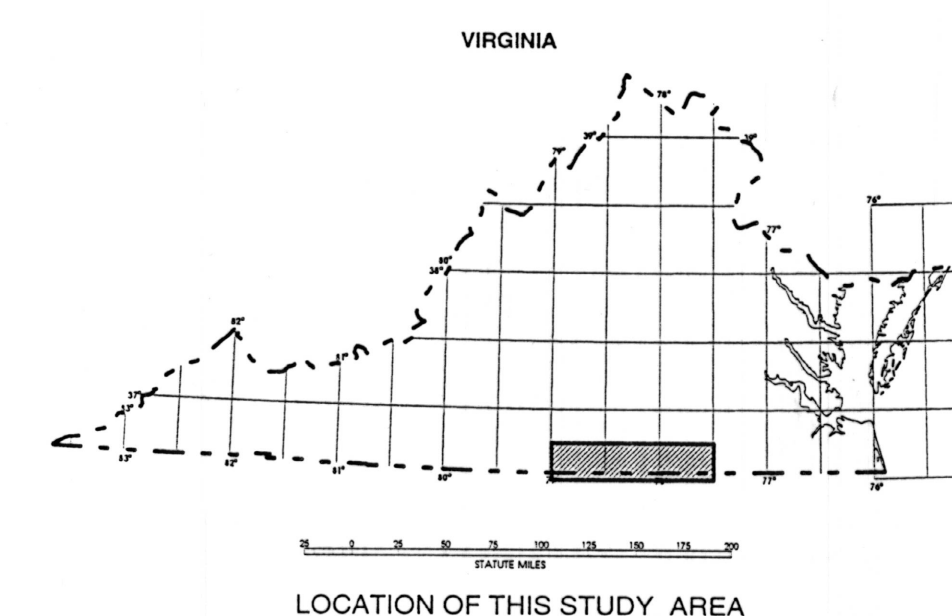
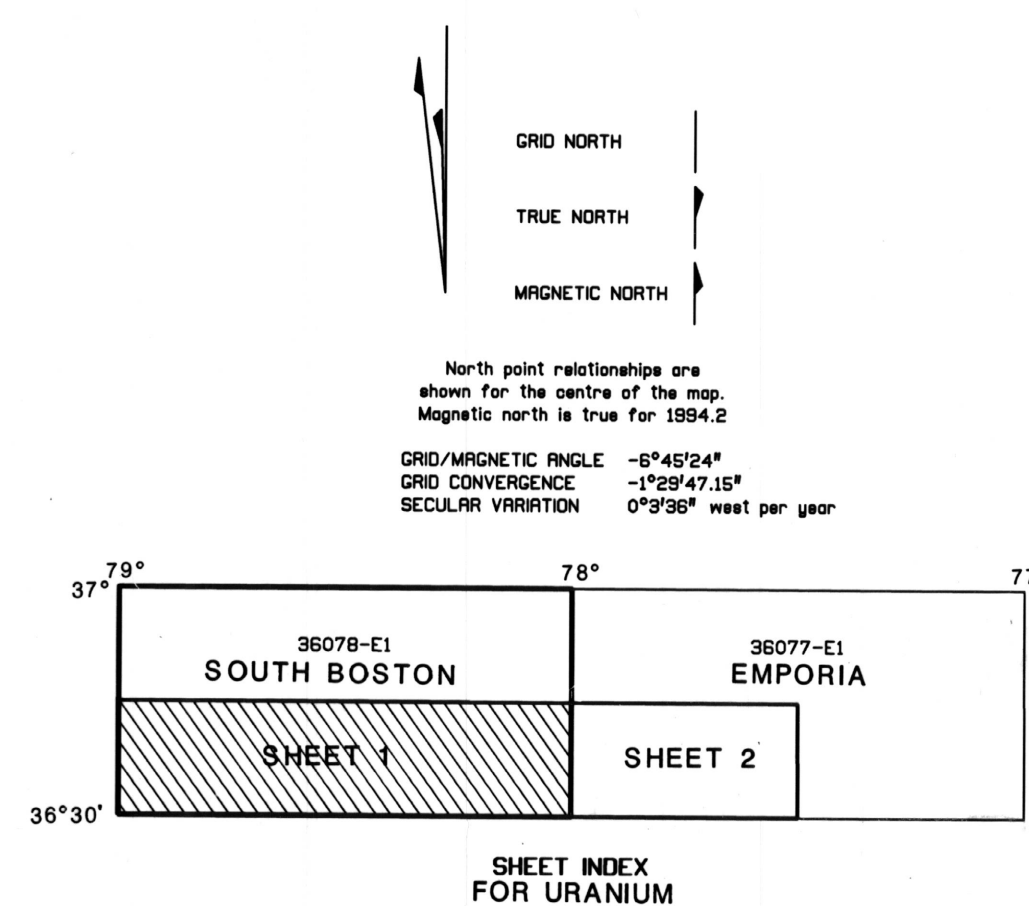
GRID CELL SIZE  
CONTOUR INTERVAL  
PARALLAX CORRECTION

400 metres.  
.5 ppm eU.  
0.50 fiducial.  
The data has been corrected for  
compton scattering and adjusted  
to a height of 122 metres ogl.  
It was then converted to ground  
concentration units.



AERORADIOMETRIC MAPS OF PARTS OF THE SOUTH BOSTON AND  
EMPORIA 30' X 60' QUADRANGLES, VIRGINIA AND NORTH CAROLINA

BY  
U.S. GEOLOGICAL SURVEY  
1994



This map was prepared under contract to the U.S. Geological Survey and has not been reviewed for conformity with USGS editorial standards. Opinions and conclusions expressed herein do not necessarily represent those of the USGS. Any use of trade, product, or firm names is for descriptive purposes only and does not imply endorsement by the USGS.