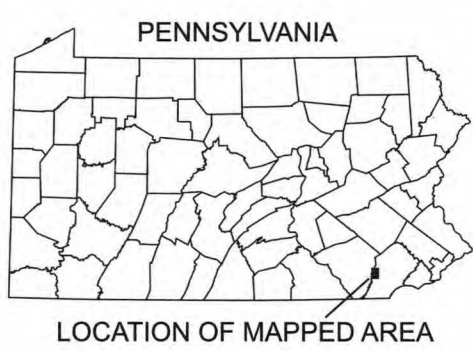

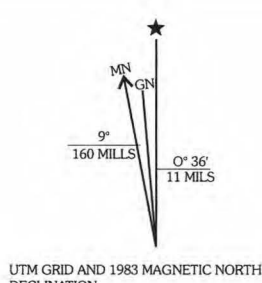


Base from U.S. Geological Survey
Parkersburg, PA, 1:24,000 1992, Contour interval 10 feet
Oxford, PA, 1:24,000 1992, Contour interval 10 feet
Kirkwood, PA, 1:24,000 1990, Contour interval 20 feet
Gap, PA, 1:24,000 1989, Contour interval 20 feet



ALTITUDE AND CONFIGURATION OF THE POTENTIOMETRIC SURFACE IN WEST FALLOWFIELD, UPPER OXFORD, AND LOWER OXFORD TOWNSHIPS, CHESTER COUNTY, PENNSYLVANIA, MARCH THROUGH JULY 2002.

By
ABDUL MOHAMMAD
2004