U.S. DEPARTMENT OF THE INTERIOR U.S. GEOLOGICAL SURVEY

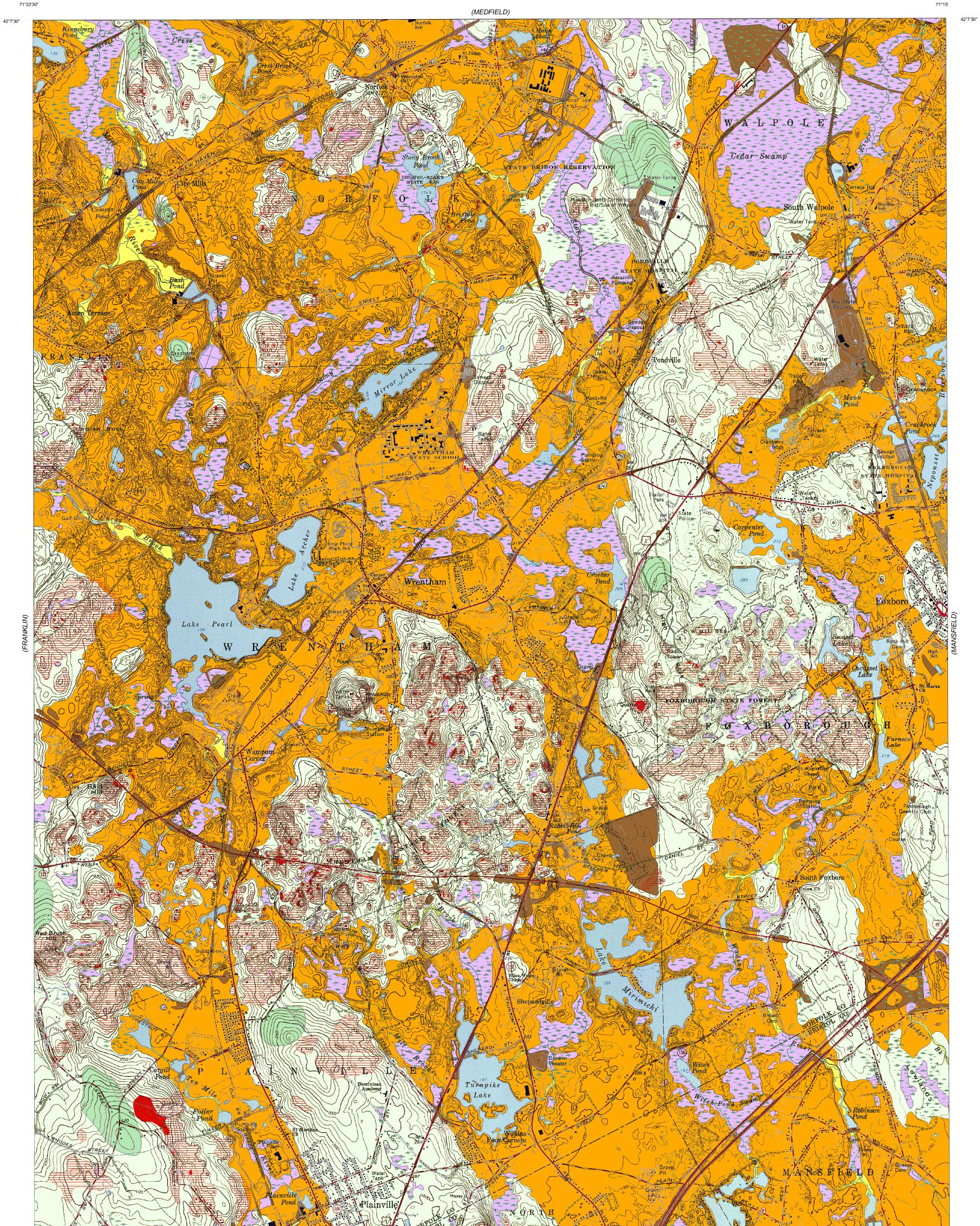
Prepared in cooperation with the COMMONWEALTH OF MASSACHUSETTS OFFICE OF THE STATE GEOLOGIST AND EXECUTIVE OFFICE OF ENERGY AND ENVIRONMENTAL AFFAIRS

OPEN-FILE REPORT 2006-1260-D (SHEET 7 of 8) WRENTHAM QUADRANGLE

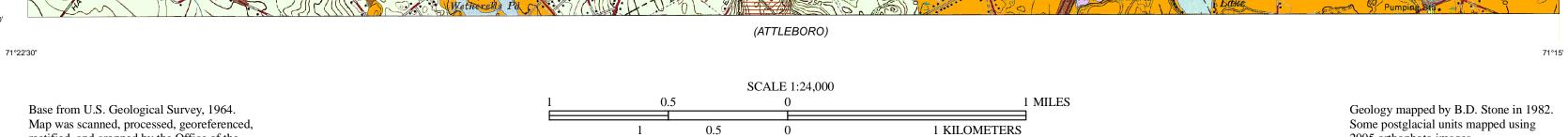
Stone, B.D., Stone, J.R., and DiGiacomo-Cohen, M.L., 2008, Surficial geologic map of the Worcester North-Oxford-Wrentham-Attleboro nine-quadrangle area in south-central Massachusetts: U.S. Geological Survey Open-File Report 2006-1260-D, one CD-ROM. Available online at http://pubs.usgs.gov/of/2006/1260/D.

Explanatory pamphlet accompanies map


71°22'30"



42°0'



rectified, and cropped by the Office of the Massachusetts State Geologist. Image available online at: http://www.geo.umass.edu/stategeologist/frame_maps.htm



Some postglacial units mapped using 2005 orthophoto images.

enwood

Surficial Geologic Map of the Wrentham Quadrangle, Massachusetts Compiled by Byron D. Stone, Janet R. Stone, and Mary L. DiGiacomo-Cohen 2008



42°0'