


(200)
T67mm
no. 725

MF 144

Trace elements memorandum.
July, 1957.





UNITED STATES
DEPARTMENT OF THE INTERIOR
GEOLOGICAL SURVEY
WASHINGTON 25, D. C.

July 23, 1957

AEC - 511/7

Mr. Robert D. Nininger
Assistant Director for Exploration
Division of Raw Materials
U. S. Atomic Energy Commission
Washington 25, D. C.

Dear Bob:



Transmitted herewith is one copy of TEM-725, "Preliminary geologic map of the Mt. Peale-3 NW quadrangle, San Juan County, Utah," by Gordon W. Weir and Chester L. Dodson.

We plan to publish this map as a Geological Survey mineral investigations field studies map.

Sincerely yours,

Paul E. Slichter

for W. H. Bradley
Chief Geologist



USGS - TEM-725

GEOLOGY AND MINERALOGY

<u>Distribution</u>	<u>No. of copies</u>
Division of Raw Materials, Albuquerque	1
Division of Raw Materials, Austin	1
Division of Raw Materials, Casper	1
Division of Raw Materials, Denver	1
Division of Raw Materials, Ishpeming	1
Division of Raw Materials, Phoenix	1
Division of Raw Materials, Rapid City	1
Division of Raw Materials, Salt Lake City	1
Division of Raw Materials, Spokane	1
Division of Raw Materials, Washington	1
Exploration Division, Grand Junction Operations Office	6
Grand Junction Operations Office	1
U. S. Geological Survey:	
Fuels Branch, Washington	1
Geochemistry and Petrology Branch, Washington	1
Geophysics Branch, Washington	1
Mineral Classification Branch, Washington	1
Mineral Deposits Branch, Washington	2
P. C. Bateman, Menlo Park	1
A. L. Brokaw, Grand Junction	2
N. M. Denson, Denver	1
R. L. Griggs, Albuquerque	1
W. R. Keefer, Laramie	1
L. R. Page, Washington	1
P. K. Sims, Denver	1
Q. D. Singewald, Beltsville	1
A. E. Weissenborn, Spokane	1
TEPCO, Denver	2
TEPCO, RPS, Washington (including master)	2