


(200)
T67nm
no. 876

I-41

U. S. Geological Survey.
Trace elements memorandum report.



FEB - 2 2001
U. S. Geological Survey Library
Denver Branch

2



UNITED STATES
DEPARTMENT OF THE INTERIOR
GEOLOGICAL SURVEY
WASHINGTON 25, D. C.

(200)
T67mm

TEM-876

AEC-1037/5

MAY 27 1955

Mr. Robert D. Nininger
Assistant Director
Division of Raw Materials
U. S. Atomic Energy Commission
Washington 25, D. C.

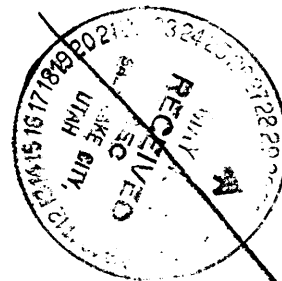
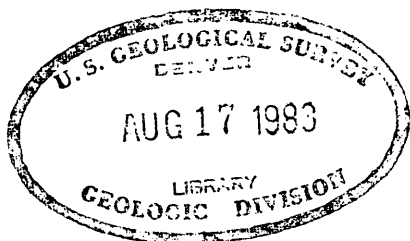
Dear Bob:

Transmitted herewith are two copies of TEM-876, "Photogeologic map, Short Creek NW quadrangle, Mohave County, Arizona," by C. H. Marshall and C. L. Pillmore. This map of part of the Colorado Plateau area is one of the series of $7\frac{1}{2}$ -minute photogeologic quadrangle maps that are being prepared.

We are asking Mr. Hosted to approve our plan to publish this map in the Miscellaneous Geologic Investigations series.

Sincerely yours,

for *John H. Eric*
W. H. Bradley
Chief Geologist



INDEX MAP OF PART OF
THE COLORADO PLATEAU AREA,
SHOWING LOCATION OF
PHOTOGEOLOGIC QUADRANGLE MAPS

