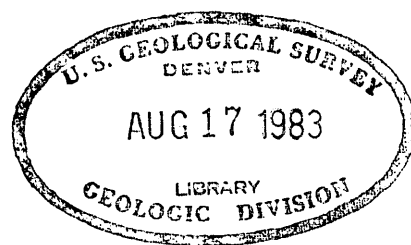


(200)
T67mm
no. 913

I-190

U. S. Geological Survey.
Trace elements memorandum report.

Jan. 1956



FEB - 2 2001

U. S. Geological Survey Library
Denver Branch



UNITED STATES
DEPARTMENT OF THE INTERIOR
GEOLOGICAL SURVEY
WASHINGTON 25, D. C.

TEM-

9/3 AEC - 597/6

MAR 12 1956

Mr. Robert D. Nininger, Assistant Director
Division of Raw Materials
U. S. Atomic Energy Commission
Washington 25, D. C.



Dear Bob:

Transmitted herewith are two copies of TEM-913, "Photogeologic map, Emmett Wash NE quadrangle, Coconino County, Arizona," by J. S. Detterman, January 1956. This map of part of the Colorado Plateau area is one of the series of 7½-minute photogeologic quadrangle maps that are being prepared.

We are asking Mr. Hosted to approve our plan to publish this map in the Miscellaneous Geologic Investigations series.

Sincerely yours,

for *John H. Eric*
W. H. Bradley
Chief Geologist



INDEX MAP OF PART OF
THE COLORADO PLATEAU AREA,
SHOWING LOCATION OF
PHOTOGEOLOGIC QUADRANGLE MAPS

