

(200)
T67rm
no. 933

I-170

TEM-933

PHOTOGEOLOGIC MAP, WHITE CANYON-4 QUADRANGLE,
GARFIELD AND SAN JUAN COUNTIES, UTAH

P. P. Orkild

February 1956



UNITED STATES
DEPARTMENT OF THE INTERIOR
GEOLOGICAL SURVEY
WASHINGTON 25, D. C.

Denver copy
IN REPLY REFER TO:

*ack
cm*

AEC - 767/6

APR 30 1956

Mr. Robert D. Nininger, Assistant Director
Division of Raw Materials
U. S. Atomic Energy Commission
Washington 25, D. C.

Dear Bob:



Transmitted herewith are two copies of TEM-933, "Photogeologic map, White Canyon-4 quadrangle, Garfield and San Juan Counties, Utah," by P. P. Orkild, February 1956. This map of part of the Colorado Plateau area is one of the series of 7½-minute photogeologic quadrangle maps that are being prepared.

We are asking Mr. Hosted to approve our plan to publish this map in the Miscellaneous Geologic Investigations series.

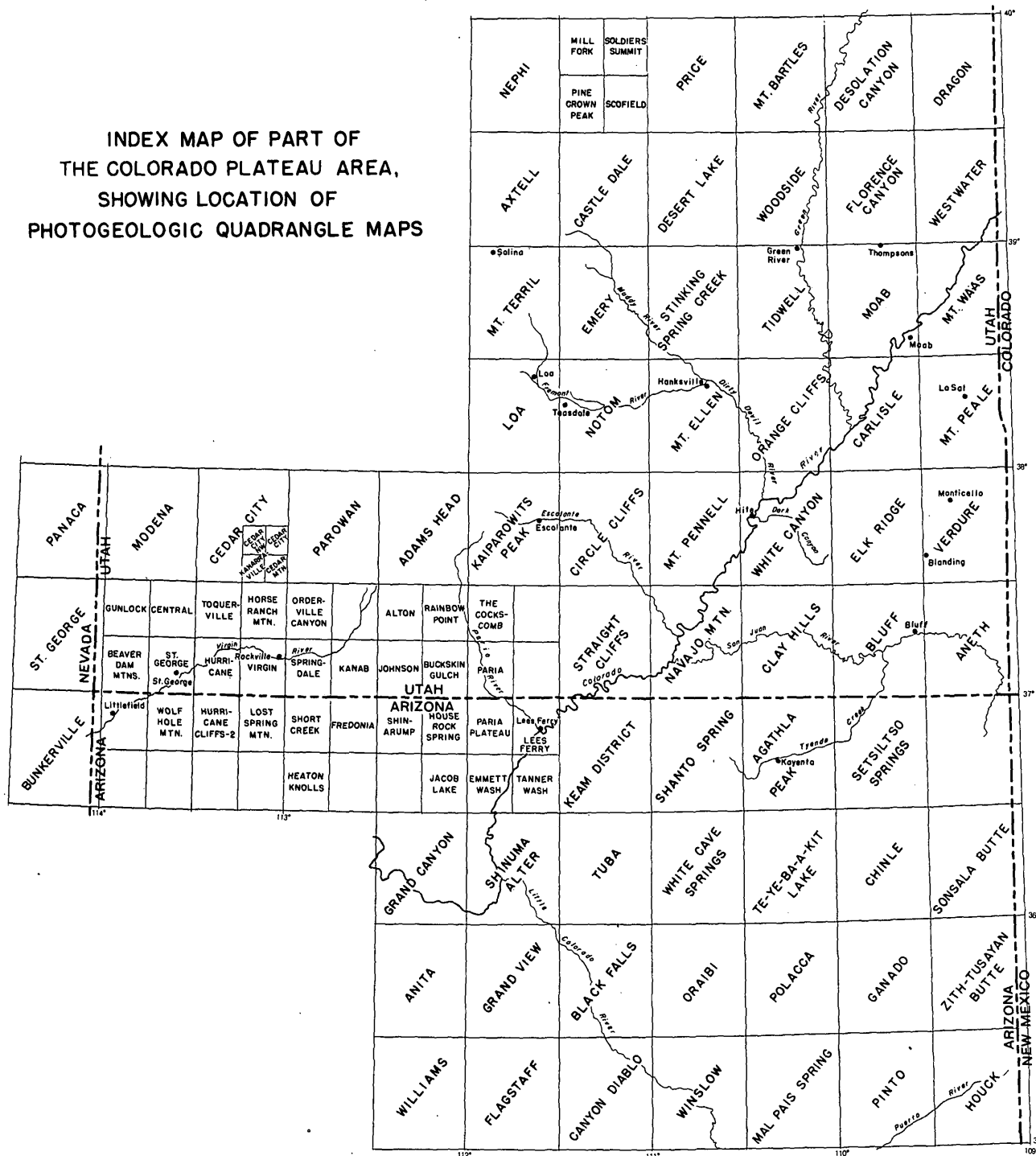
Sincerely yours,

W. H. Bradley

W. H. Bradley
Chief Geologist



INDEX MAP OF PART OF
THE COLORADO PLATEAU AREA,
SHOWING LOCATION OF
PHOTOGEOLOGIC QUADRANGLE MAPS



U.S. GEOLOGICAL SURVEY
BULLETIN 1000