



# Water Resources Data for Colorado

Volume 2. Colorado River Basin  
above Dolores River

U.S. GEOLOGICAL SURVEY WATER-DATA REPORT CO-80-2  
WATER YEAR 1980

Prepared in cooperation with the State of Colorado  
and with other agencies

# CALENDAR FOR WATER YEAR 1980

1 9 7 9

## OCTOBER

S	M	T	W	T	F	S
	1	2	3	4	5	6
7	8	9	10	11	12	13
14	15	16	17	18	19	20
21	22	23	24	25	26	27
28	29	30	31			

## NOVEMBER

S	M	T	W	T	F	S
				1	2	3
4	5	6	7	8	9	10
11	12	13	14	15	16	17
18	19	20	21	22	23	24
25	26	27	28	29	30	

## DECEMBER

S	M	T	W	T	F	S
						1
2	3	4	5	6	7	8
9	10	11	12	13	14	15
16	17	18	19	20	21	22
23	24	25	26	27	28	29
30	31					

1 9 8 0

## JANUARY

S	M	T	W	T	F	S
		1	2	3	4	5
6	7	8	9	10	11	12
13	14	15	16	17	18	19
20	21	22	23	24	25	26
27	28	29	30	31		

## FEBRUARY

S	M	T	W	T	F	S
					1	2
3	4	5	6	7	8	9
10	11	12	13	14	15	16
17	18	19	20	21	22	23
24	25	26	27	28	29	

## MARCH

S	M	T	W	T	F	S
						1
2	3	4	5	6	7	8
9	10	11	12	13	14	15
16	17	18	19	20	21	22
23	24	25	26	27	28	29
30	31					

## APRIL

S	M	T	W	T	F	S
		1	2	3	4	5
6	7	8	9	10	11	12
13	14	15	16	17	18	19
20	21	22	23	24	25	26
27	28	29	30			

## MAY

S	M	T	W	T	F	S
				1	2	3
4	5	6	7	8	9	10
11	12	13	14	15	16	17
18	19	20	21	22	23	24
25	26	27	28	29	30	31

## JUNE

S	M	T	W	T	F	S
	1	2	3	4	5	6
7	8	9	10	11	12	13
14	15	16	17	18	19	20
21	22	23	24	25	26	27
28	29	30				

## JULY

S	M	T	W	T	F	S
		1	2	3	4	5
6	7	8	9	10	11	12
13	14	15	16	17	18	19
20	21	22	23	24	25	26
27	28	29	30	31		

## AUGUST

S	M	T	W	T	F	S
				1	2	
3	4	5	6	7	8	9
10	11	12	13	14	15	16
17	18	19	20	21	22	23
24	25	26	27	28	29	30
31						

## SEPTEMBER

S	M	T	W	T	F	S
	1	2	3	4	5	6
7	8	9	10	11	12	13
14	15	16	17	18	19	20
21	22	23	24	25	26	27
28	29	30				





































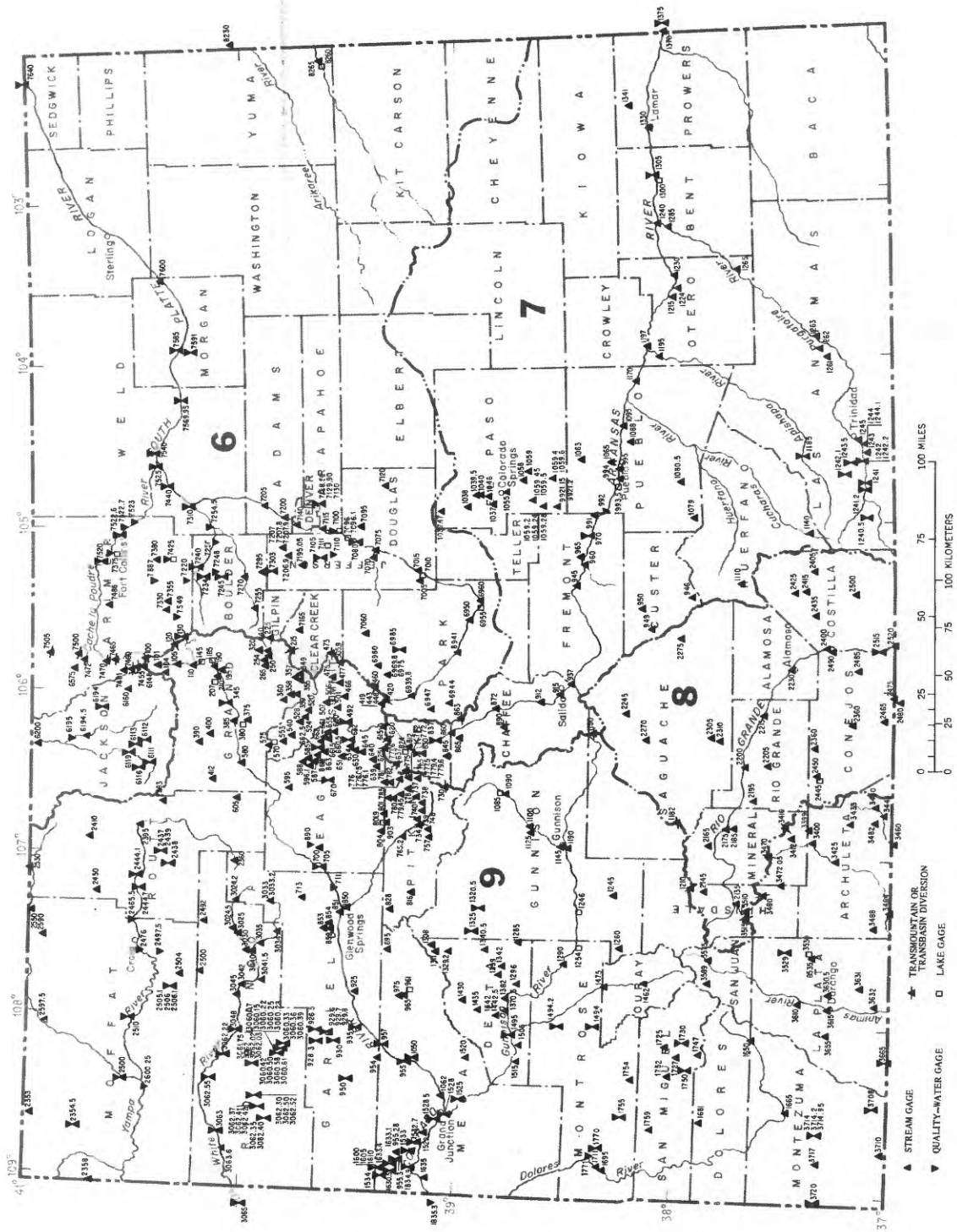


Figure 1.--Map showing locations of lake- and stream-gaging stations and water-quality stations in Colorado.

## WATER RESOURCES DATA FOR COLORADO

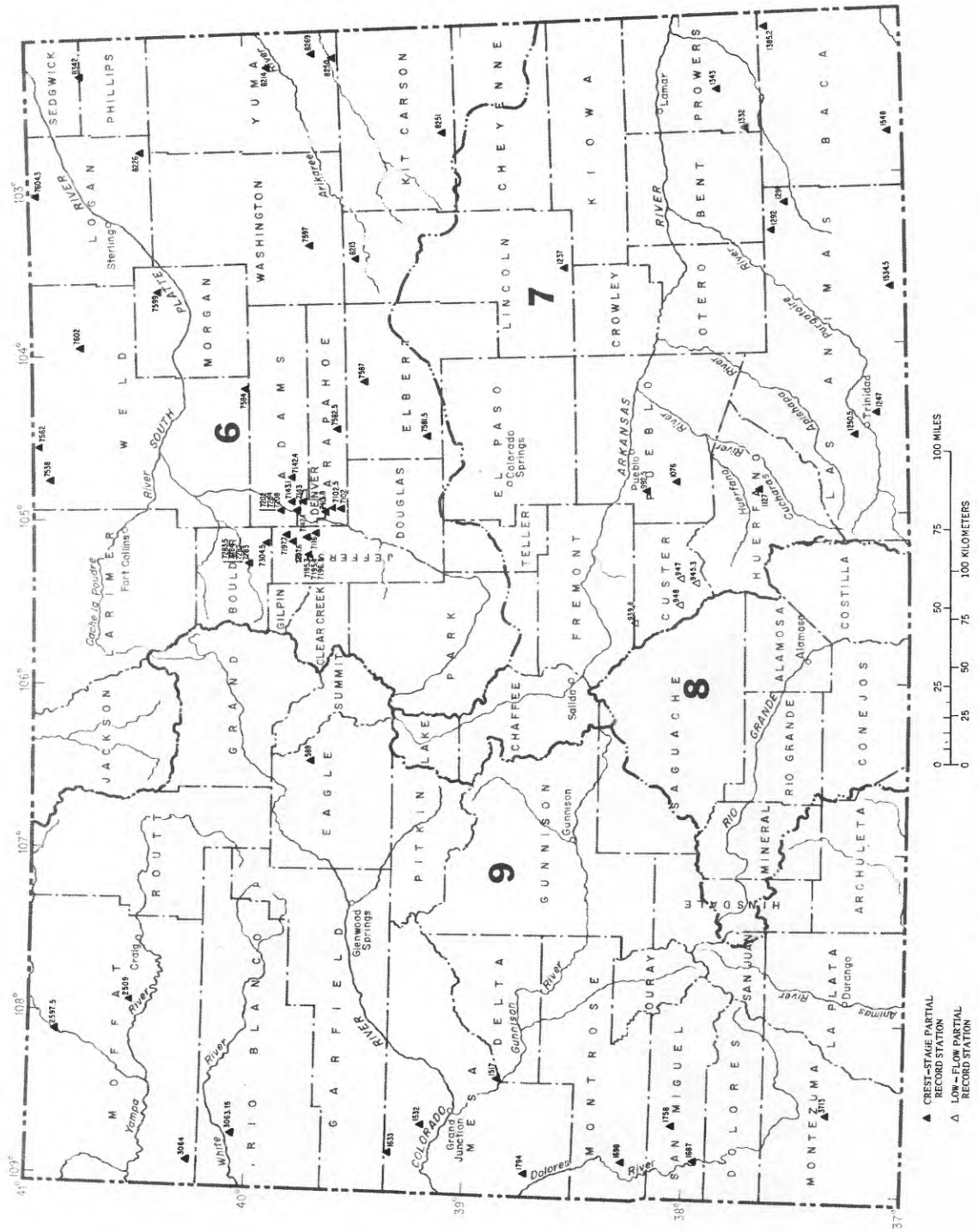
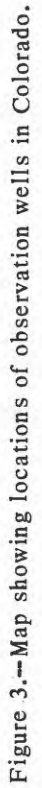


Figure 2.--Map showing locations of crest-stage partial-record stations in Colorado.





## COOPERATION

The U.S. Geological Survey and organizations of the State of Colorado have had cooperative agreements for the systematic collection of surface-water records since 1895, and for water-quality records since 1941. Organizations that assisted in collecting data for this report through cooperative agreement with the Survey are:

Colorado Division of Water Resources, 'J. A. Danielson, State Engineer.

Colorado Water Conservation Board, 'J. W. McDonald, Director.  
Colorado Department of Highways, 'Jack Kinstlinger, Executive Director.

Arkansas River Compact Administration, Frank G. Cooley, Chairman and Federal Representative.

Colorado River Water Conservation District, Roland C. Fischer, Secretary-Engineer.

Metropolitan Denver Sewage Disposal District No. 1, William E. Korbitz, Manager.

Northern Colorado Water Conservation District, E. F. Phipps, Secretary-Manager.

Purgatoire River Water Conservancy District, Clyde Dawn, President.

Southwestern Water Conservation District, Robert H. Tyner, Manager.

Southeastern Colorado Water Conservancy District, C. L. Thomson, General Manager.

St. Vrain and Left Hand Water Conservancy District, 'James A. Cinea, Executive Director.

City and County of Denver, Board of Water Commissioners, Charles F. Brannan, President.

Eagle County Commissioners, Dale F. Grant, Chairman.

Pitkin County Board of County Commissioners, George Ochs, County Manager.

City of Aspen, Phillip Mahoney, City Manager.

City of Aurora, C. A. Wemlinger, Director of Utilities.

Colorado City Water and Sanitation District, W. T. Hambric, District Administrator.

City of Colorado Springs, Department of Public Utilities, 'James D. Phillips, Director.

City of Fort Collins, Roger E. Krempel, Director of Utilities.

City of Glenwood Springs, 'John D. West, Manager.

Financial assistance was also provided by the U.S. Army, Corps of Engineers, U.S. Army; Bureau of Indian Affairs, Bureau of Land Management, Bureau of Mines, Water and Power Resources Service, and the National Park Service, U.S. Department of the Interior; and the U.S. Environmental Protection Agency. Organizations that supplied data are acknowledged in station descriptions.

























































































































































































































































































































































































































































































































































































































































































































































































































































































