GROUND-WATER LEVELS

ONSLOW COUNTY-Continued

343842077241501. County number, ON-294; Town Creek Well 1.

LOCATION.--Lat 34°38'42", long 77°24'29", Hydrologic Unit 03030001, 4 mi east of Verona, 0.4 mi north of Town Point Road, on dirt road. Owner: U.S. Geological Survey.

AQUIFER .-- Surficial Aquifer.

WELL CHARACTERISTICS .-- Drilled observation well, depth 23 ft, diameter 2 in., screened interval from 12 to 22 ft.

INSTRUMENTATION .-- Water-level recorder collecting data at 60-minute intervals.

DATUM.--Land-surface datum is 29.83 ft above North American Vertical Datum of 1988. Measuring point: Top of shelter floor, 2.43 ft above land-surface datum.

REMARKS .-- Well is part of U.S. Marine Corps Base, Camp Lejeune, North Carolina, Water Resources Network project.

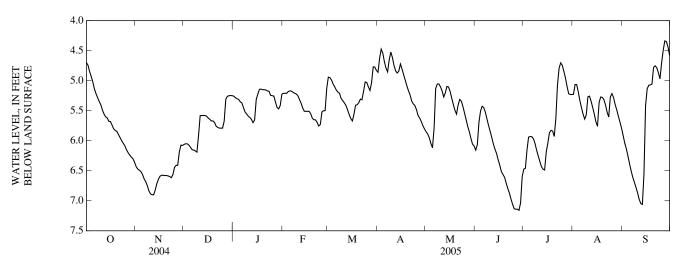
PERIOD OF RECORD.--October 1994 to October 2005 (discontinued).

EXTREMES FOR PERIOD OF RECORD.--Highest water level recorded, 3.55 ft below land-surface datum, Mar. 21, 22, 2003, Oct. 29, 2003; lowest water level recorded, 11.29 ft below land-surface datum, Dec. 10-13, 2002.

DEPTH TO WATER LEVEL, FEET BELOW LAND SURFACE WATER YEAR OCTOBER 2004 TO SEPTEMBER 2005 DAILY MEAN VALUES

DAY	OCT	NOV	DEC	JAN	FEB	MAR	APR	MAY	JUN	JUL	AUG	SEP
1	4.70	6.43	6.06	5.26	5.21	4.94	4.86	5.85	6.16	6.47	5.23	5.91
2	4.74	6.47	6.05	5.28	5.21	4.95	4.63	5.89	6.07	6.46	5.06	6.04
3	4.85	6.49	6.05	5.30	5.21	4.99	4.47	5.95	5.70	6.15	5.06	6.13
4	4.93	6.51	6.07	5.31	5.18	5.06	4.54	6.04	5.51	5.94	5.19	6.26
5	5.02	6.56	6.11	5.35	5.17	5.10	4.69	6.12	5.42	5.93	5.33	6.38
6	5.14	6.63	6.15	5.37	5.17	5.16	4.79	5.80	5.45	5.93	5.45	6.50
7	5.22	6.68	6.15	5.44	5.19	5.19	4.85	5.13	5.52	5.97	5.56	6.61
8	5.28	6.75	6.17	5.52	5.21	5.21	4.65	5.06	5.64	6.05	5.64	6.69
9	5.35	6.83	6.19	5.55	5.22	5.30	4.52	5.05	5.75	6.16	5.57	6.77
10	5.40	6.88	5.91	5.59	5.25	5.33	4.62	5.10	5.84	6.25	5.27	6.87
11 12 13 14 15	5.49 5.56 5.60 5.62 5.68	6.90 6.90 6.82 6.71 6.64	5.58 5.58 5.58 5.58 5.58 5.59	5.61 5.64 5.70 5.65 5.31	5.31 5.37 5.45 5.51 5.51	5.37 5.41 5.48 5.56 5.63	4.75 4.84 4.87 4.84 4.72	5.17 5.27 5.20 5.10 5.11	5.94 6.05 6.14 6.21 6.32	6.34 6.43 6.47 6.49 6.19	5.26 5.34 5.45 5.56 5.68	6.97 7.04 7.06 6.56 5.42
16	5.68	6.59	5.62	5.22	5.51	5.67	4.80	5.18	6.41	6.04	5.76	5.13
17	5.74	6.57	5.64	5.14	5.51	5.56	4.90	5.29	6.51	5.87	5.36	5.08
18	5.80	6.58	5.67	5.14	5.55	5.41	4.99	5.40	6.56	5.83	5.27	5.07
19	5.83	6.58	5.67	5.15	5.62	5.40	5.08	5.49	6.61	5.84	5.28	5.06
20	5.84	6.58	5.70	5.15	5.65	5.37	5.17	5.56	6.71	5.93	5.31	4.78
21	5.90	6.59	5.76	5.15	5.65	5.31	5.24	5.41	6.80	5.63	5.40	4.75
22	5.95	6.60	5.78	5.17	5.69	5.32	5.34	5.31	6.87	5.08	5.52	4.78
23	6.00	6.62	5.79	5.18	5.75	5.17	5.39	5.34	6.97	4.80	5.60	4.87
24	6.04	6.56	5.79	5.24	5.73	5.02	5.41	5.43	7.06	4.70	5.27	4.97
25	6.08	6.44	5.79	5.25	5.52	5.03	5.48	5.54	7.13	4.74	5.21	4.70
26 27 28 29 30 31	6.15 6.20 6.24 6.27 6.30 6.35	6.41 6.41 6.19 6.07 6.08	5.67 5.31 5.26 5.25 5.25 5.25 5.25	5.26 5.35 5.45 5.47 5.41 5.22	5.50 5.50 5.13 	5.10 5.16 5.03 4.77 4.77 4.83	5.58 5.62 5.68 5.75 5.80	5.65 5.76 5.85 5.96 6.06 6.09	7.14 7.14 7.16 7.03 6.60	4.84 4.95 5.10 5.22 5.23 5.23	5.28 5.39 5.48 5.59 5.69 5.79	4.50 4.34 4.35 4.44 4.58

WTR YR 2005 MEAN 5.63 HIGH 4.34 LOW 7.16



GROUND-WATER LEVELS

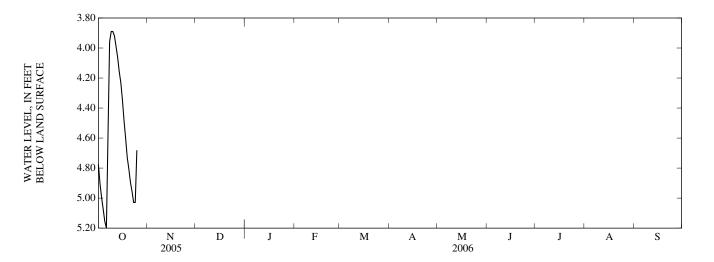
ONSLOW COUNTY-Continued

343842077241501. County number, ON-294; Town Creek Well 1.

DEPTH TO WATER LEVEL, FEET BELOW LAND SURFACE WATER YEAR OCTOBER 2005 TO SEPTEMBER 2006 DAILY MEAN VALUES

DAY	OCT	NOV	DEC	JAN	FEB	MAR	APR	MAY	JUN	JUL	AUG	SEP
1	4.78											
2	4.90											
$\frac{2}{3}$	5.00											
4	5.00											
5	5.16											
3	5.10											
6	5.20											
7	4.57											
8	3.96											
9	3.89											
10	3.89											
10	5.07											
11	3.92											
12	3.99											
13	4.06											
14	4.16											
15	4.23											
15	4.25											
16	4.35											
17	4.48											
18	4.60											
19	4.73											
20	4.81											
20	1.01											
21	4.89											
22	4.96											
22 23	5.03											
24	5.03											
25	4.68											
25	1.00											
26												
27												
28												
29												
30												
31												
		MEAN 457										

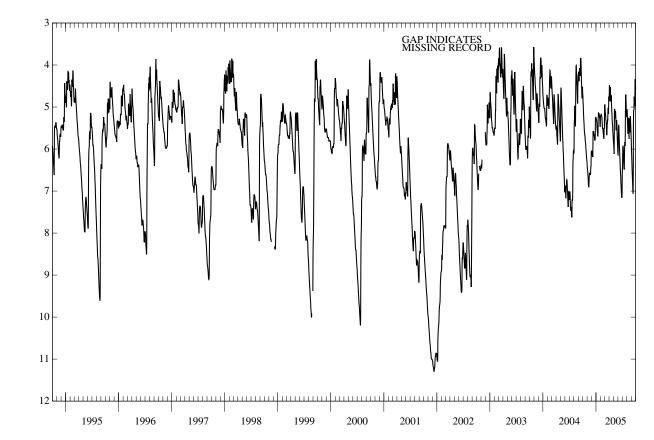
WTR YR 2006 MEAN 4.57 HIGH 3.89 LOW 5.20



GROUND-WATER LEVELS

ONSLOW COUNTY-Continued

343842077241501. County number, ON-294; Town Creek Well 1.



WATER LEVEL, IN FEET BELOW LAND SURFACE