### CAPE FEAR RIVER BASIN

## 02094412 REEDY FORK NEAR BROWNS SUMMIT, NC--Continued

### PRECIPITATION RECORDS

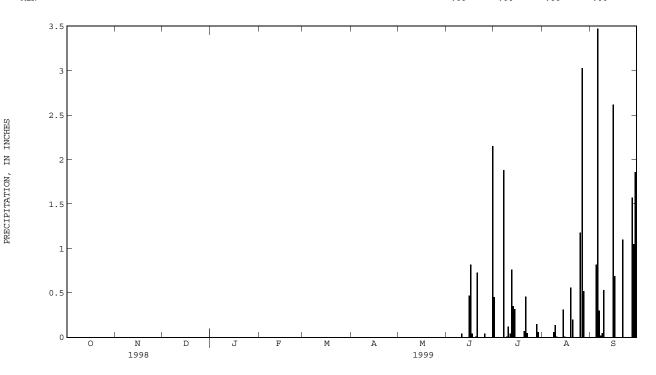
PERIOD OF RECORD.--June 1999 to September 2001 (discontinued).

INSTRUMENTATION.--Tipping bucket raingage and data collection platform.

REMARKS.--Precipitation data collected during freezing periods may not be accurately reflected in daily record; consequently, winter record is poor.

PRECIPITATION, TOTAL, INCHES, FOR PERIOD JUNE TO SEPTEMBER 1999 DAILY SUM VALUES

DAY	OCT	NOV	DEC	JAN	FEB	MAR	APR	MAY	JUN	JUL	AUG	SEP
1									.00	.45	.00	.00
2									.00	.00	.00	.00
3									.00	.00	.00	.00
4									.00	.00	.00	.82
5									.00	.00	.00	3.47
5									.00	.00	.00	5.17
6									.00	.00	.00	.30
7									.00	1.88	.00	.02
8									.00	.00	.06	.05
9									.00	.01	.14	.53
10									.04	.12	.01	.00
11									.00	.04	.00	.00
12									.00	.76	.00	.00
13									.00	.35	.00	.00
14									.00	.32	.31	.00
15									.47	.00	.01	2.62
16									.82	.00	.00	.69
17									.04	.00	.00	.00
18									.00	.00	.00	.00
19									.01	.00	.56	.00
20									.73	.07	.20	.00
21									.00	.46	.00	1.10
22									.00	.05	.00	.00
23									.00	.00	.00	.00
24									.00	.00	.00	.00
25									.04	.00	1.18	.00
26									0.0	0.0	2 02	0.0
26 27									.00	.00	3.03 .52	.00 1.57
27									.00	.00	.00	1.05
20									.00	.15	.00	1.05
30									2.15	.00	.00	1.86
30									2.15	.00	.00	.00
31										.00	.00	
TOTAL									4.30	4.72	6.02	14.08
MEAN									.14	.15	.19	.47
MAX									2.15	1.88	3.03	3.47
MIN									.00	.00	.00	.00



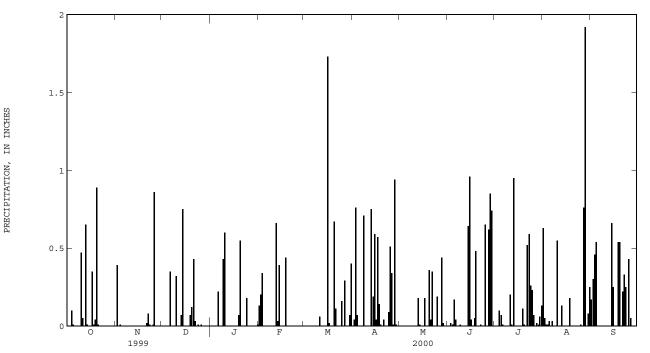
### CAPE FEAR RIVER BASIN

## 02094412 REEDY FORK NEAR BROWNS SUMMIT, NC--Continued

## PRECIPITATION RECORDS

# PRECIPITATION, TOTAL, INCHES, WATER YEAR OCTOBER 1999 TO SEPTEMBER 2000 DAILY SUM VALUES $% \left( \mathcal{A}_{1}^{\prime}\right) =\left( \mathcal{A}_{1}^{\prime}$

DALLI SUM VALUES												
DAY	OCT	NOV	DEC	JAN	FEB	MAR	APR	MAY	JUN	JUL	AUG	SEP
1	.00	.00	.00	.00	.13	.00	.00	.00	.00	.00	.63	.17
2	.00	.39	.00	.00	.20	.00	.04	.00	.00	.00	.05	.30
3	.00	.00	.00	.00	.34	.00	.76	.00	.02	.00	.01	.46
4	.10	.01	.00	.00	.00	.00	.07	.00	.01	.10	.01	.54
5	.01	.00	.00	.00	.00	.00	.00	.00	.17	.07	.03	.00
5	.01	.00	.00	.00	.00	.00	.00	.00	• ± /	.07	.05	.00
6	.00	.00	.35	.22	.00	.00	.00	.00	.04	.01	.00	.00
7	.00	.00	.00	.00	.00	.00	.00	.00	.00	.00	.03	.00
8	.00	.00	.00	.00	.00	.00	.71	.00	.00	.00	.00	.00
9	.00	.00	.00	.43	.00	.00	.00	.00	.01	.00	.00	.00
10	.47	.00	.32	.60	.00	.00	.00	.00	.00	.00	.55	.00
10			.55									
11	.05	.00	.00	.00	.00	.06	.00	.00	.00	.20	.00	.00
12	.00	.00	.00	.00	.66	.00	.00	.00	.00	.01	.00	.00
13	.65	.00	.07	.00	.03	.00	.75	.18	.00	.95	.13	.00
14	.01	.00	.75	.00	.39	.00	.19	.01	.64	.00	.00	.66
15	.00	.00	.00	.00	.00	.00	.59	.00	.96	.00	.00	.25
16	.00	.00	.00	.00	.00	1.73	.04	.00	.04	.00	.00	.00
17	.35	.00	.00	.00	.00	.02	.57	.18	.00	.00	.00	.00
18	.01	.00	.00	.00	.44	.00	.14	.00	.05	.00	.18	.54
19	.04	.00	.07	.07	.00	.00	.01	.00	.48	.11	.00	.54
20	.89	.00	.12	.55	.00	.67	.00	.36	.00	.01	.00	.00
21	.01	.02	.43	.00	.00	.11	.04	.04	.00	.00	.00	.22
22	.00	.08	.03	.00	.00	.00	.00	.35	.01	.52	.00	.33
23	.00	.01	.00	.00	.00	.00	.00	.00	.00	.59	.00	.25
24	.00	.00	.01	.18	.00	.00	.09	.00	.00	.26	.00	.00
25	.00	.01	.00	.00	.00	.16	.51	.19	.65	.23	.01	.43
26	.00	.86	.01	.00	.00	.00	.34	.00	.00	.07	.00	.05
27	.00	.00	.00	.00	.00	.29	.01	.00	.62	.00	.76	.00
28	.00	.00	.00	.00	.00	.00	.94	.44	.85	.02	1.92	.00
29	.00	.00	.00	.00	.00	.00	.01	.02	.74	.01	.00	.00
30	.00	.00	.00	.00		.00	.00	.00	.00	.01	.00	.00
31	.00	.00	.00	.00		.40		.00	.00	.08	.08	.00
31	.00		.00	.01		.40		.00		.15	.25	
TOTAL	2.59	1.38	2.16	2.06	2.19	3.51	5.81	1.77	5.29	3.35	4.64	4.74
MEAN	.08	.05	.07	.07	.08	.11	.19	.06	.18	.11	.15	.16
MAX	.89	.86	.75	.60	.66	1.73	.94	.44	.96	.95	1.92	.66
MIN	.00	.00	.00	.00	.00	.00	.00	.00	.00	.00	.00	.00



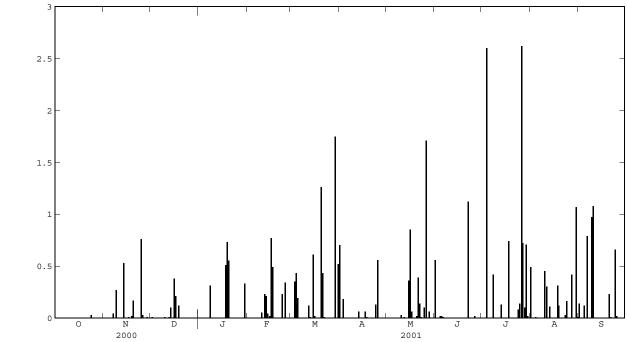
### CAPE FEAR RIVER BASIN

## 02094412 REEDY FORK NEAR BROWNS SUMMIT, NC--Continued

## PRECIPITATION RECORDS

# PRECIPITATION, TOTAL, INCHES, WATER YEAR OCTOBER 2000 TO SEPTEMBER 2001 DAILY SUM VALUES

DATUT SON VALUES												
DAY	OCT	NOV	DEC	JAN	FEB	MAR	APR	MAY	JUN	JUL	AUG	SEP
1	.00	.00	.00	.00	.00	.00	.70	.00	.56	.00	.49	.14
2	.00	.00	.01	.00	.00	.00	.00	.00	.00	.00	.00	.00
3	.00	.00	.00	.00	.00	.35	.18	.00	.00	.00	.00	.00
4	.00	.00	.00	.00	.00	.43	.00	.00	.02	2.60	.01	.12
5	.00	.00	.00	.00	.00	.19	.00	.00	.02	.00	.00	.00
5	.00	.00	.00	.00	.00	.15	.00	.00	.02	.00	.00	.00
6	.00	.00	.00	.00	.00	.00	.00	.00	.01	.00	.00	.79
7	.00	.04	.00	.00	.00	.00	.00	.00	.00	.00	.00	.00
8	.00	.00	.00	.31	.00	.00	.00	.00	.00	.42	.00	.00
9	.00	.27	.00	.00	.00	.00	.00	.00	.00	.00	.00	.97
10	.00	.00	.01	.00	.05	.00	.00	.03	.00	.00	.45	1.08
11	.00	.00	.00	.00	.00	.00	.00	.00	.00	.00	.30	.00
12	.00	.00	.00	.00	.23	.12	.00	.01	.00	.00	.00	.00
13	.00	.00	.01	.00	.21	.01	.06	.00	.00	.13	.11	.00
14	.00	.53	.10	.00	.04	.00	.00	.00	.00	.00	.00	.00
15	.00	.00	.00	.00	.02	.61	.00	.36	.00	.00	.00	.00
16	.00	.00	.38	.00	.77	.02	.00	.85	.00	.00	.00	.00
17	.00	.00	.21	.00	.49	.00	.06	.05	.00	.00	.00	.00
18	.00	.00	.00	.51	.00	.00	.00	.00	.00	.74	.31	.00
19	.00	.02	.12	.73	.00	.00	.00	.00	.00	.00	.12	.00
20	.00	.02	.00	.55	.00	1.26	.00	.02	.00	.00	.00	.23
20	.00	/	.00	. 55	.00	1.20	.00	.02	.00	.00	.00	.25
21	.00	.00	.00	.00	.00	.43	.00	.39	.00	.00	.00	.01
22	.00	.00	.00	.00	.00	.01	.00	.14	1.12	.00	.00	.00
23	.00	.00	.00	.00	.23	.00	.00	.01	.00	.00	.03	.00
24	.03	.00	.00	.00	.00	.00	.13	.00	.00	.08	.16	.66
25	.00	.76	.00	.00	.34	.00	.56	.10	.00	.14	.00	.02
26	.00	.03	.00	.00	.00	.00	.00	1.71	.02	2.62	.00	.00
27	.00	.00	.00	.00	.00	.00	.00	.00	.00	.72	.42	.00
28	.00	.00	.00	.00	.00	.00	.00	.06	.00	.10	.00	.00
29	.00	.00	.00	.00		1.75	.00	.00	.00	.10	.00	.00
30	.00	.00	.00	.33		.00	.00	.00	.00	.02	1.07	.00
31	.00		.00	.00		.52		.00		.02	.01	
TOTAL	0.03	1.84	0.84	2.43	2.38	5.70	1.70	3.74	1.75	8.28	3.48	4.02
MEAN	.00	.06	.03	.08	.09	.18	.06	.12	.06	.27	.11	.13
MAX	.03	.76	.38	.73	.77	1.75	.70	1.71	1.12	2.62	1.07	1.08
MIN	.00	.00	.00	.00	.00	.00	.00	.00	.00	.00	.00	.00



PRECIPITATION, IN INCHES