

Figure 8. Locations of wells in which water levels were measured in the Cave Springs area near Hixson, Tennessee.

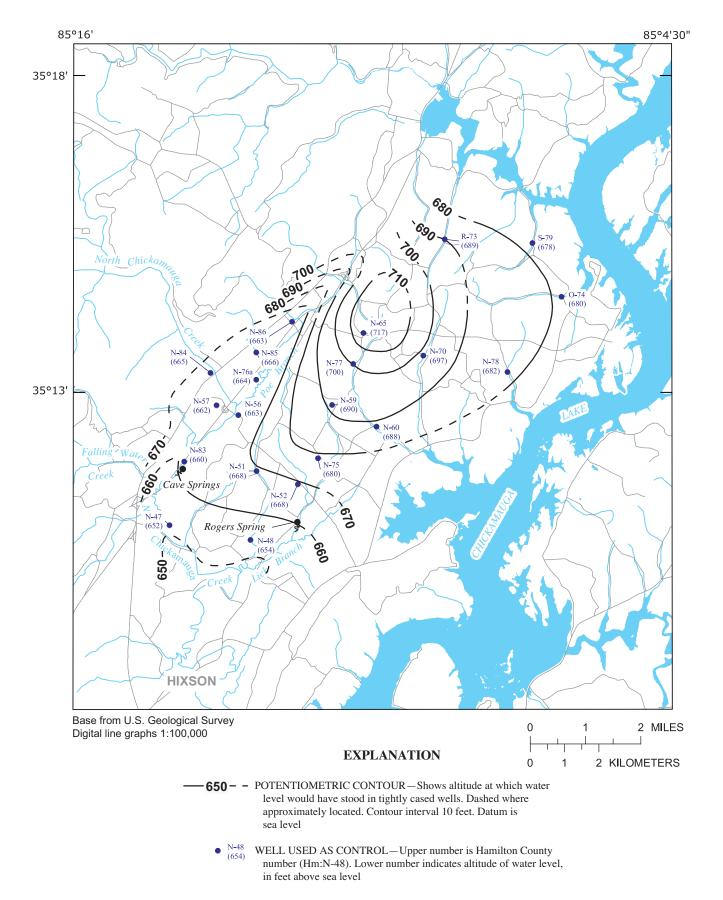


Figure 9. Potentiometric surface of the aquifer in the Cave Springs area near Hixson, Tennessee, November 1990.

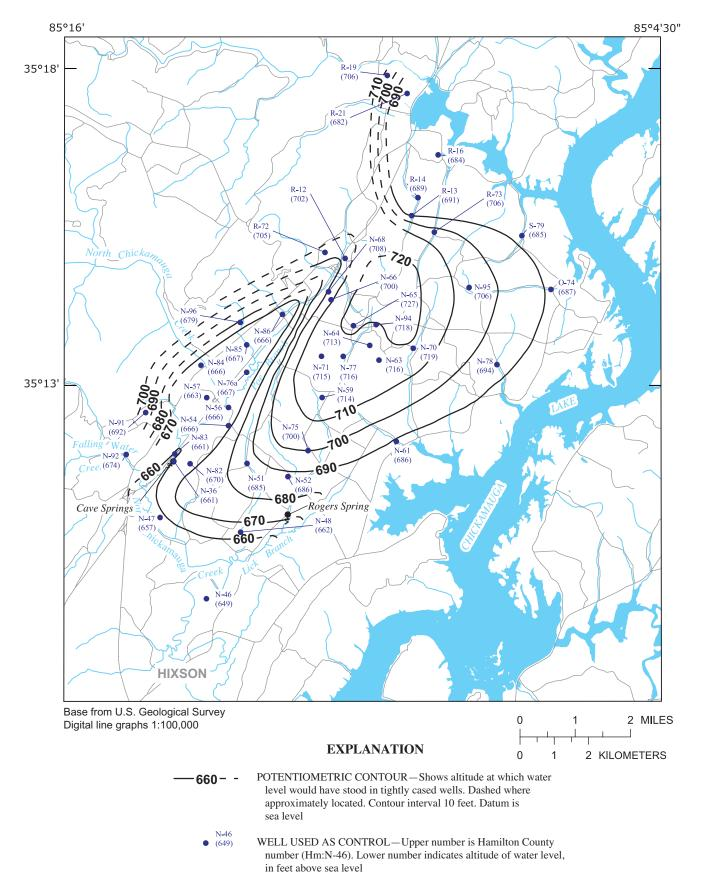


Figure 10. Potentiometric surface of the aquifer in the Cave Springs area near Hixson, Tennessee, May 1993.

22

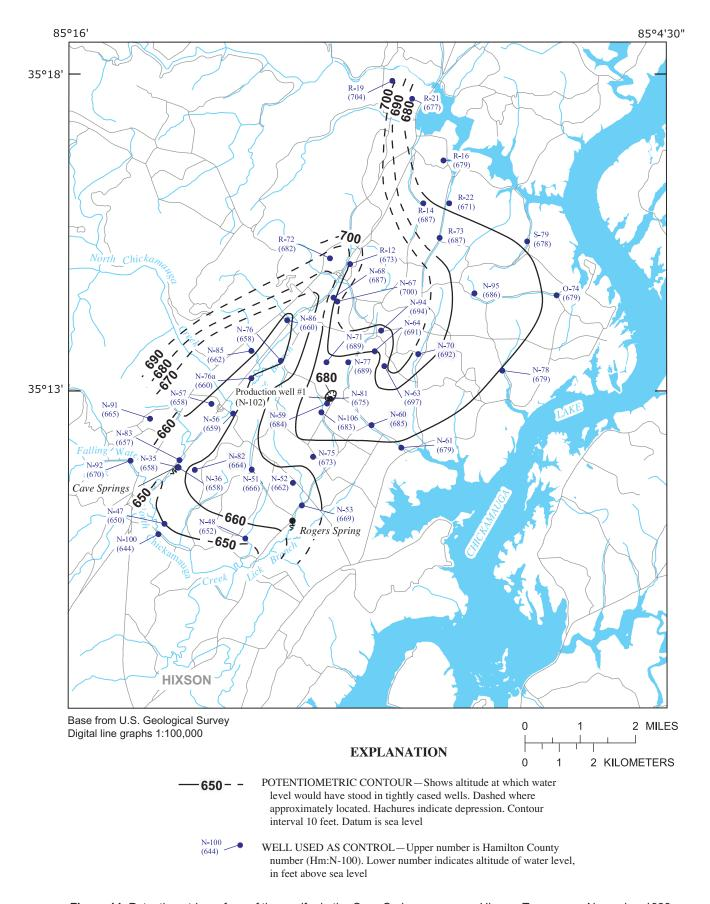


Figure 11. Potentiometric surface of the aquifer in the Cave Springs area near Hixson, Tennessee, November 1998.

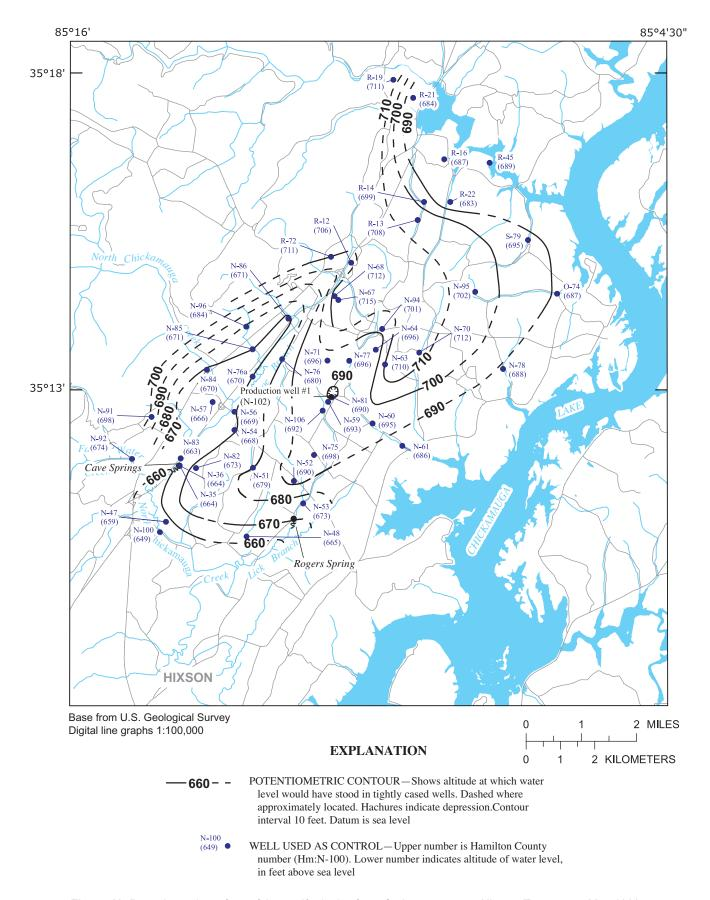


Figure 12. Potentiometric surface of the aquifer in the Cave Springs area near Hixson, Tennessee, May 1999.

24